

RICHLAND COUNTY TRANSPORTATION PENNY PROGRAM Monthly Progress Report



Joint-use duct bank installation on the N. Main St. Widening Project.



Construction of the boardwalk along the millrace rapids, part of the Three Rivers Greenway project, is 50% complete.



Farrow Road / Pisgah Church Road Intersection paving operations.

July 2018



TABLE OF CONTENTS

Program (Overview and Program Management Activities)	3
Widening	
Atlas Rd Widening	7
Bluff Road Phase 2 Improvements	8
Blythewood Rd Widening (Syrup Mill Road to I-77)	9
Blythewood Road Area Improvements	10
Broad River Rd Widening	11
Clemson Rd Widening	
Hardscrabble Rd Widening	13
Lower Richland Blvd Widening (Rabbit Run Rd to Garners Ferry Rd)	14
North Main Street (Phases IA2 & III; II & IV) Widening	
Pineview Rd Improvements	
Polo Rd Widening	
Shop Rd Widening	
Spears Creek Church Rd Widening	
Intersection	
Bull St. and Elmwood Ave. Intersection	20
Clemson Rd. and Sparkleberry Ln. (to Mallet Hill Rd.) Intersection	
Farrow Rd. and Pisgah Church Rd. Intersection	
Garners Ferry Rd. and Harmon Rd. Intersection	
North Springs Rd. and Harrington Rd. Intersection	
Screaming Eagle Rd. and Percival Rd. Intersection	
Special	23
Shop Road Extension Phase 1	26
Shop Road Extension Phase 2	
Innovista	
Innovista Transportation Related Projects 2 - Greene Street Phase 2	28
Neighborhood Improvement	20
Broad River Corridor Neighborhood Improvements	29
Broad River Neighborhood Improvements	
Candlewood Neighborhood Improvements	
Crane Creek Neighborhood Improvements	
Decker Blvd/Woodfield Park Neighborhood Improvements	
Southeast Richland Neighborhood Improvements	
Trenholm Acres / Newcastle Neighborhood Improvements	
Greenway	
Crane Creek Greenway Sections A, B, and C	26
Gills Creek A Greenway (Ft. Jackson Bvd to near Mikell Ave - previously Lake Katherine to Bluff Rd)	
Dutchman Blvd, Polo Rd/Windsor Lake, and Woodbury/Old Leesburg Greenways	
Smith/Rocky Branch Greenway Sections A, B, and C	
Three Rivers Greenway Extension Ph. 1	40
Sidewalk	11
2016 PDT Sidewalk Projects	
Alpine Rd Sidewalk (Two Notch Rd to Percival Rd)	
Harrison Road Sidewalk (Two Notch Rd. to Forest Dr.)	
Percival Road Sidewalk (Forest Dr to Northshore Rd, previously Decker Blvd)	44



	Polo Rd Sidewalk (Mallet Hill Rd to Alpine Rd)	45
	Sidewalk Package S6	46
	Sidewalk Package S7	47
	Sidewalk Package S8	48
	Sunset Sidewalk (Elmhurst Road to River Drive)	
Bikewa	ay	
	Bikeway Program	50
	Fort Jackson Blvd Multi-Use Path (Devine St. to N. Kings Grant Dr., previously Newell Rd)	
Pedest	rian Improvement	
	Pedestrian Improvement Projects	52
Dirt Ro	ad	
	Dirt Road Paving Package G	53
	Dirt Road Paving Package H	
	Dirt Road Paving Package I	
Resurf	acing	
	Resurfacing Package M	56
	Resurfacing Package O	
	Resurfacing Package P	
Progra	m	
_	Transportation Improvement Contract 1	59
Appen	dices	
	A. Completed Projects	60
	B. Right-of-Way Acquisition Summary	
	C. Construction Procurement Summary	
	·	



PROGRAM MANAGEMENT

Personnel				
Name	Role/Title			
David Beaty	Program Manager, Richland PDT			
Robert Pratt	Deputy Program Manager, Richland PDT			
Dr. John Thompson	Director of Transportation, Richland County			
Program Milestones				
The Referendum approving	sales tax approved by the voters	06-Nov-2012		
The Transportation Penny Advisory Committee (TPAC) appointed by Council 09-A				
Sales tax collections begin	01-May-2013			
Cooperative Intergovernmental Agreement (IGA) between the County and SCDOT approved 07-Feb-2014				
Program Development Team Notice of Intent to Award issued 02-Jul-2014				
		44.4 2044		

Program Development Team Notice of Intent to Award issued	02-Jul-2014
Richland Penny Office Established	11-Aug-2014
Project Rankings Approved by Council	07-Oct-2014
Program Development Team full contract approved	03-Nov-2014
The 2015 CTIP Approved by County Council	09-Dec-2014
Dirt Road Paving LNTP	23-Dec-2014
The "State of the Penny" for CY 2014 address by the TPAC was presented to the Public	26-Jan-2015
Five On-Call Engineering Team's (OET) Under Contract	02-Mar-2015
Contract and Service Agreement Process and Procedure for OET's approved by Council	21-Apr-2015
Richland Penny Program Releases 2015 Annual Report	27-Jan-2016
The 2016 CTIP Approved by County Council	15-Mar-2016

Program Management Summary

Program Planning and Project Development:

The Program Development Team (PDT) and County staff continue to coordinate with stakeholders to ensure an inclusive approach to the planning and development of the Richland Penny projects. These stakeholders include community leaders, other government entities, and special interest groups and organizations. The team is currently coordinating on active projects with the following: Central Midlands Transit (COMET), The River Alliance, University of South Carolina, Gills Creek Watershed Association, the City of Columbia, Sustainable Midlands, and the South Carolina Department of Transportation (SCDOT). In addition, numerous public information and community outreach meetings are being held to garner input from Richland County Citizens.

Approximately 555 miles of data was collected for the Pavement Management System and the final report was approved by Council on 7/21/2015. The Street Saver program and associated data was transferred to Public Works. The technical specifications for required hardware were also provided to Public Works.

Pre-construction:

The following projects are currently in design:

• Widenings: (1) Broad River Road Widening, (2) Blythewood Road Widening Phase 1, (3) Bluff Road Widening Phase 2, (4) Atlas Road Widening, (5) Clemson Road Widening, (6) Pineview Road Widening, and (7) Shop Road Widening.



- Intersections: (1) Bull St. and Elmwood Ave. Intersection, (2) Garners Ferry Rd. and Harmon Rd. Intersection, (3) North Springs Rd. and Harrington Rd. Intersection, (4) Screaming Eagle Rd. and Percival Rd. Intersection, (5) Clemson Road / Sparkleberry Lane Intersection.
- **Neighborhood Improvements**: (1) Southeast Richland Neighborhood Improvements, (2) Candlewood Neighborhood Improvements, (3) Crane Creek Neighborhood Improvements, (4) Decker Boulevard Neighborhood Improvements.
- **Special**: (1) Shop Road Extension Phase 2, (2) Innovista Greene Street Phase 2.
- **Greenways**: Gills Creek A Greenway
- Sidewalks and Bikeways: Clemson Road Sidewalk, Two Notch Road Sidewalk, Percival Road Sidewalk, Polo Road Sidewalk, Harrison Road Sidewalk, Alpine Road Sidewalk, Sunset Drive Sidewalk, Fort Jackson Boulevard Multi-Use Path, and 25 additional Bikeways.
- Dirt Roads Program: Design and right-of-way acquisition services continue for 72 Dirt Roads.

Contract negotiations are underway with the On-Call Engineering Teams (OET's), and design is anticipated to begin in late summer on the following projects:

- Widenings: (1) Lower Richland Boulevard Widening, (2) Spears Creek Church Road Widening, (3) Polo Road Widening, (4) Blythewood Area Improvements.
- **Greenways** (concept design only): (1) Crane Creek Greenway A, B, and C, (2) Smith/Rocky Branch Greenway A, B, and C, (3) Dutchman Boulevard Greenway, (4) Columbia Mall Greenway, (5) Polo/Windsor Lake Greenway, (6) Woodbury/Old Leesburg Greenway.
- **Neighborhood Improvements:** (1) Broad River Corridor Neighborhood Improvements, (2) Trenholm Acres / Newcastle Neighborhood Improvements.

Right-of-Way:

The Right-of-Way acquisition process continues on the following projects:

- Atlas Road has one hundred forty-seven (147) parcels and all have been acquired to-date with the exception of 2 railroad parcels that are pending construction agreements.
- Greene Street Ph. 2 has twenty-one (21) parcels and eleven parcels (11) have been acquired to-date.
- Polo Road Sidewalk has seven (7) parcels and seven (7) offers have been made; negotiations continue.
- Screaming Eagle/Percival Rd. Intersection has five (5) parcels and three (3) parcels have been acquired to date.
- Garners Ferry/Harmon Rd. Intersection has five (5) parcels and three (3) parcels have been secured to-date.
- N. Springs/Harrington Intersection has 11 parcels: title opinions received and preliminary letters have been mailed.

Utility:

The Final Utility Coordination meeting has been set for the Clemson Road Widening project. Clemson Road waterline design is complete and waiting on the City of Columbia Prior Rights and final review. Final Utility Reports/ Tech Memos are being completed for Harrison Road Sidewalk, Polo Road Sidewalk and Southeast Richland Neighborhood Improvements. Atlas Road Widening preliminary waterline alignment plans are scheduled for review by the City. The Atlas Road sewer lines recommendations are being reviewed by the SCDOT. Utility coordination of existing utility data and conflicts for the Preliminary Utility Report continues on Shop Road Widening and Blythewood Road Widening. The Sub-surface Utility Engineering (SUE) plans are being developed for submittal on the Broad River Road Widening project. Utility coordination continues for the Bull Street and Elmwood Avenue intersection and the 2016 Intersection improvement projects. Standard utility coordination efforts continue on all active projects.



Procurement:

Contracts were awarded on July 10, 2018 for the following projects: (1) Dirt Road Paving Package "G" (La Brew Drive and London Avenue), (2) Dirt Road Paving Package "H" (Bluff Oaks Road, S. Hask Jacobs Road, Sara Matthews Road, W. Miriam Avenue, Net Dean Road), (3) Sidewalk Package "S6" (Magnolia St and School House Rd), (4) Resurfacing Package "O" (39 roads), and (5) Sidewalk Package "S8" (Tryon and Pelham). Resurfacing Package "P" (80 roads) bid opening was held on July 11, 2018 and bids are under review. The Pedestrian Intersection Improvements Project (16 Intersections) will be re-advertised for bids in August 2018. Advertisement of the Broad River Neighborhood Improvements project (4 sidewalks) is pending the land disturbance permit. Bid Package development is underway for Dirt Road Paving Package "I" (12 Roads), Candlewood Neighborhood Improvements Phase 3, Clemson Road Widening, and Southeast Richland Neighborhood Improvements.

Construction:

The Farrow Rd/Pisgah Church Rd Intersection improvements project was substantially completed in July 2018. Construction on Candlewood Neighborhood Improvements Phase 2 (Harrington Drive Sidewalk, Athena Drive Sidewalk and Green Springs Drive Sidewalk) and Sidewalk Package "S7" (Bratton Street, Grand Street and Marion Street) is underway and completion is scheduled for September of 2018. Construction continues on the following projects: Three Rivers Greenway, North Main Street Widening, Shop Road Extension Phase 1, Hardscrabble Road Widening, Resurfacing Package "M" (57 roads), and Transportation Improvement Contract 1 (1 Sidewalk, 23 Resurfacing Roads and 19 Dirt Roads).

Internship Program:

The Richland Penny Internship program has awarded sixty-two (62) internship positions to Richland County high school and college students since the inception of the program. The program hosts student positions over spring, summer and fall sessions. Through the internship program, students receive hands-on experience while networking with professionals within several industries including Government, Engineering, Construction, Accounting/Finance, Public Relations, and Business. The program also provides outreach and career development services at local and statewide schools. An Intern Appreciation Day drop-in for the eight summer interns was held on July 27, 2018. The summer interns will conclude their session with a presentation of their group project to Richland County staff, County Council, and PDT staff on August 1, 2018. The program will host eight new internship positions for the Fall Session and applications are being accepted until August 6, 2018. Interviews will be held throughout August and the session begins on September 10, 2018.

Financial Management:

The PDT continues to coordinate with County staff on all financial matters and to track and report all program revenues, expenditures, and contracts. Finalization of the 2017 CTIP is pending coordination with County Finance Department and approval of the Master Financial Plan. The County Grants Department continues development of an application for a 2018 Federal BUILD Grant for the Shop Road Extension Phase 2 project and the final application is due on July 18, 2018. The Program Development Team continues to research grant opportunities for the program.



Program Financial Summary:

Revenues	Previous	Current Period	To-Date
Bond Proceeds	\$50,305,188.00	\$0.00	\$50,305,188.00
Federal Funds	\$8,239,464.86	\$0.00	\$8,239,464.86
State Funds	\$98,850.00	\$0.00	\$98,850.00
Sales Tax Collections	\$287,128,205.93	\$16,401,996.89	\$303,530,202.82
Other Sources	\$6,009,536.00	\$0.00	\$6,009,536.00
Total Revenue	\$351,781,244.79	\$16,401,996.89	\$368,183,241.68
Expenses	Previous	Current Period	To-Date
CMRTA (COMET)	\$75,458,162.24	\$0.00	\$75,458,162.24
Mitigation Bank	\$12,304,411.92	\$798.00	\$12,305,209.92
Bond Debt Service	\$50,405,582.00	\$0.00	\$50,405,582.00
County Transportation	\$3,431,567.25	\$113,915.02	\$3,545,482.27
County OSBO / SLBE	\$1,052,188.15	\$0.00	\$1,052,188.15
PDT LNTP	\$2,168,175.75	\$0.00	\$2,168,175.75
PDT Operations	\$6,824,981.96	\$0.00	\$6,824,981.96
Dirt Road Paving Management	\$3,512,240.46	\$0.00	\$3,512,240.46
Planning and Delivery	\$15,900,152.43	\$451,666.67	\$16,351,819.10
Design	\$18,519,674.94	\$403,968.79	\$18,923,643.73
Right-of-Way	\$9,002,357.89	\$77,780.00	\$9,080,137.89
Utilities	\$19,240,357.67	\$372,395.51	\$19,612,753.18
Construction	\$117,986,741.08	\$2,273,915.36	\$120,260,656.44
Total Expenses	\$335,806,593.74	\$3,694,439.35	\$339,501,033.09

Note on project "Cost Status" data within the Monthly Progress Report: Referendum amounts are based on 2012 prices and planning level assumptions. 2018 Estimates are based on 2018 prices and detailed estimates are based on design completion.



PROJECT: 271 ATLAS RD WIDENING District(s): 10, 11



SCHEDULE:

	2015	2016	2017	2018	2019	2020	2021
Design							
Right of Way							
Utilities							
Construction							

FUNDING:

Phase	Referendum	*2018 Q2 Estimate
Planning & Delivery		\$1,763,951.65
Design	\$1,000,000.00	\$2,262,208.84
Right of Way	\$1,900,000.00	\$2,810,468.28
Utilities	\$1,500,000.00	\$6,707,025.43
Construction	\$13,200,000.00	\$29,141,883.00
Total:	\$17,600,000.00	\$42,685,537.20

SCOPE: The proposed scope recommends a 3-lane (2 travel lanes with a center turn lane) widened roadway from Bluff Road to Shop Road and then a 5-lane (4 travel lanes with a center turn lane) roadway from Shop Road to Garners Ferry Road. These improvements will accommodate bicyclists through the use of 4-foot on-street bike lanes and provide for pedestrians through the use of 5-foot sidewalks constructed behind the curb.

PHASE: ROW Phase

STATUS: Right-of-Way acquisition is nearing completion and railroad coordination is continuing. City of Columbia utility relocation design services are underway. Final roadway design and plan development are on-going with construction anticipated to begin in 2019.



PROJECT: 272 BLUFF ROAD PHASE 2 IMPROVEMENTS District(s): 10



SCHEDULE:

	2015	2016	2017	2018	2019	2020	2021	2022
Design								
Right of Way								
Utilities								
Construction					[

* Note: A new schedule will be developed upon execution of the revised scope.

FUNDING:

Phase	Referendum	Current Estimate
Planning & Delivery		\$703,809.37
Design		\$2,028,858.47
Right of Way		\$2,910,493.75
Utilities		\$1,075,167.61
Construction	\$9,800,000.00	\$5,507,634.66
Total:	\$9,800,000.00	\$12,225,963.86

Note: 16.7M listed in Referendum for Phases 1 & 2. Currently allocated: 6.9M to Phase 1 (which includes an additional 2.4M in outside funding) and remaining 9.8M to Phase 2.

SCOPE: The proposed scope recommends resurfacing and constructing shared-used paths on both sides of the roadway from National Guard Rd/Berea Rd to South Beltline Blvd.

PHASE: ROW Phase

STATUS: Richland County Council approved to revise the project scope from a five-lane widening with bicycle and pedestrian accommodations to shared-use paths on both sides of the roadway with resurfacing on June 5, 2018. Preliminary field reviews and scoping discussions are underway.



PROJECT: 273 BLYTHEWOOD RD WIDENING (SYRUP MILL ROAD TO I-77) District(s): 02



SCHEDULE:

	2016	2017	2018	2019	2020	2021
Design						
Right of Way						
Utilities						
Construction						

FUNDING:

Phase	Referendum	*2018 Q2 Estimate
Planning & Delivery		\$510,685.25
Design	\$500,000.00	\$924,419.36
Right of Way	\$900,000.00	\$2,477,303.75
Utilities	\$700,000.00	\$1,087,061.52
Construction	\$5,900,000.00	\$10,056,696.13
Total:	\$8,000,000.00	\$15,056,166.01

SCOPE: The proposed scope recommends a 5-lane (4 travel lanes with a center turn lane) improvement from I-77 west to Syrup Mill Road. Provisions for bicycle and pedestrian accommodation are proposed through the construction of offset, shared-use paths. This project also includes the Phase 2 roundabout at the intersection of Community Rd and Cobblestone.

PHASE: Design Phase

STATUS: The On-Call Engineering Team (OET) design services continues for development of Final Right-of-Way Plans. Responsibility of shared-use path maintenance to be resolved via a maintenance agreement between the County and the South Carolina Department of Transportation (SCDOT).



PROJECT: 274 BLYTHEWOOD ROAD AREA IMPROVEMENTS District(s): 02



FUNDING:

Phase	Referendum	*2018 Q2 Estimate
Planning & Delivery		\$918,763.28
Design	\$1,200,000.00	\$1,558,400.00
Right of Way	\$2,300,000.00	\$3,116,800.00
Utilities	\$1,700,000.00	\$2,337,600.00
Construction	\$15,800,000.00	\$17,921,600.00
Total:	\$21,000,000.00	\$25,853,163.28

SCOPE: The proposed scope recommends roadway improvements in the Blythewood Road area specific to a prioritized listing as provided by the Town of Blythewood.

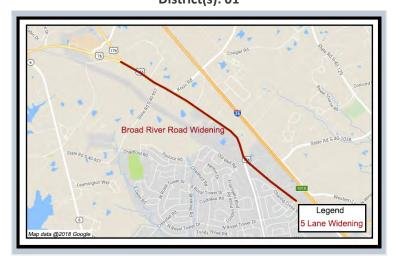
- Priority #1 McNulty Street from Main Street to Blythewood Road
- Priority #2 Blythewood Road from I-77 to Main Street
- Priority #3 Traffic Circle at Blythewood Road and Creech Road
- Priority #4 Creech Road extension to Main Street
- Priority #5 Blythewood Road from Syrup Mill Road to Fulmer Road

PHASE: Design Phase

STATUS: The On-Call Engineering Team (OET) coordination for design services contract is underway.



PROJECT: 275 BROAD RIVER RD WIDENING District(s): 01



SCHEDULE:

	2016	2017	2018	2019	2020	2021	2022	2023	2024
Design									
Right of Way									
Utilities									
Construction									

FUNDING:

Phase	Referendum	*2018 Q2 Estimate
Planning & Delivery		\$2,278,484.84
Design	\$1,600,000.00	\$2,373,939.85
Right of Way	\$3,200,000.00	\$5,194,601.75
Utilities	\$2,400,000.00	\$8,390,157.08
Construction	\$21,800,000.00	\$21,830,579.91
Total:	\$29,000,000.00	\$40,067,763.43

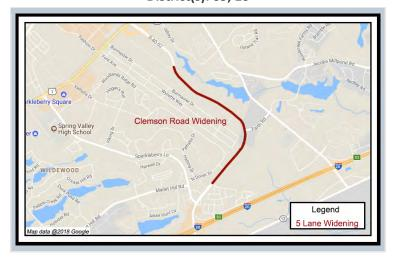
SCOPE: The proposed scope recommends a 5-lane section (4 travel lanes and a center turn lane) between Royal Tower Drive and Dutch Fork Road. Bicycle and pedestrian accommodations shall include on-street bike lanes and sidewalks.

PHASE: Design Phase

STATUS: The On-Call Engineering Team (OET) design services are underway, to include data collection services and design verification studies.



PROJECT: 276 CLEMSON RD WIDENING District(s): 09, 10



SCHEDULE:

	2015	2016	2017	2018	2019	2020	2021	2022
Design								
Right of Way								
Utilities								
Construction								

FUNDING:

Phase	Referendum	*2018 Q2 Estimate
Planning & Delivery		\$898,445.19
Design	\$1,300,000.00	\$1,470,436.63
Right of Way	\$2,600,000.00	\$598,055.00
Utilities	\$1,900,000.00	\$1,468,760.33
Construction	\$17,600,000.00	\$15,937,382.63
Total:	\$23,400,000.00	\$20,373,079.78

Note: Funding for this project includes \$800K in Federal Safety funds, per agreement with SCDOT (IGA-25-14(2)) and a \$180K Federal TAP Grant.

SCOPE: The proposed scope recommends a 5-lane section (4 travel lanes and a center turn lane) from Old Clemson Rd. to Sparkleberry Crossing with shared-use paths for bicyclists and pedestrians between Old Clemson Road and Chimneyridge Drive.

PHASE: ROW Phase

STATUS: Final plans have been submitted to the South Carolina Department of Transportation (SCDOT) and all comments have been addressed. Right-of-Way acquisition was certified on September 29, 2017. The City of Columbia waterline relocation is complete with the exception of the City's determination of prior rights.



PROJECT: 277 HARDSCRABBLE RD WIDENING District(s): 02, 07, 08, 09



FUNDING:

Phase	Referendum	*2018 Q2 Estimate
Construction	\$29,860,800.00	\$29,860,800.00
Total:	\$29,860,800.00	\$29,860,800.00
Note: The Richland Penny Program is	funding \$29,86M for t	this project. SCDOT/COATS

Note: The Richland Penny Program is funding \$29.86M for this project. SCDOT/COATS is funding the remaining cost.

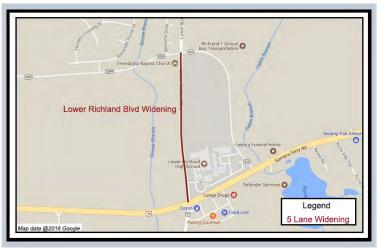
SCOPE: The proposed scope includes widening Hard Scrabble Road to four travel lanes and adding a center merge/turn lane. The project will extend from Farrow Road to Kelly Mill Road. Sidewalks, bicycle lanes, and intersection improvements are included. The Richland Penny Program is funding \$29.86M for this project. SCDOT/COATS is funding the remaining costs. This project is being managed by the South Carolina Department of Transportation (SCDOT).

PHASE: Construction Phase

STATUS: Construction of the Hardscrabble Road project is being managed by SCDOT and is underway. Richland Penny Program will provide limited CEI services. SCDOT awarded the Hardscrabble Road Widening project to Palmetto Corp. of Conway. Richland County is providing \$29.86 million in transportation sales tax funds towards this \$90 million construction contract.



PROJECT: 279 LOWER RICHLAND BLVD WIDENING (RABBIT RUN RD TO GARNERS FERRY RD) District(s): 11



FUNDING:

Phase	Referendum	*2018 Q2 Estimate
Planning & Delivery		\$242,671.05
Design	\$400,000.00	\$420,000.00
Right of Way	\$700,000.00	\$840,000.00
Utilities	\$500,000.00	\$630,000.00
Construction	\$4,500,000.00	\$4,830,000.00
Total:	\$6,100,000.00	\$6,962,671.05

SCOPE: The proposed scope recommends a 5-lane section (4 travel lanes and a center turn lane) between Rabbit Run and Garners Ferry Road and will include bicycle and pedestrian accommodations.

PHASE: Design Phase


STATUS: The On-Call Engineering Team (OET) coordination for design services contract is underway.



PROJECT: 280 NORTH MAIN STREET (PHASES IA2 & III; II & IV) WIDENING District(s): 04



SCHEDULE:



FUNDING:

Phase	Referendum	*2018 Q2 Estimate
Planning & Delivery		\$3,555,357.83
Design		\$920,941.04
Right of Way		\$2,076,626.85
Utilities		\$10,631,635.69
Construction	\$30,000,000.00	\$43,941,492.38
Total:	\$30,000,000.00	\$61,126,053.79

Note: Funding for this project includes \$16.7M Tiger Grant, a \$1.3M Earmark, \$5.8M from City of Columbia for water and sewer work, and \$5.4M from Richland Penny Intersections.

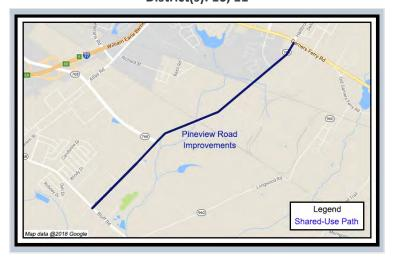
SCOPE: The proposed scope recommends improving the existing deteriorating roadway surface by repaving, improving roadway aesthetics by using imprinted and textured pavement stamping for designated crosswalks and landscape improvements where appropriate, improving night safety with street lighting, and improving pedestrian routes and crosswalks. Other proposed improvements include relocating overhead utilities to underground. In addition to \$35.4M in funding from the Richland Transportation Penny program (\$5.4M from Intersections), this project is also being funded with a \$16.7M Tiger Grant, a \$1.3M Federal Earmark and \$5.8M from the City of Columbia for water and sewer work.

PHASE: Construction Phase

STATUS: The project is entering the final stages of utility relocation with SCE&G's power duct bank at 95% complete, the water line relocation at 97% complete, the sewer rehabilitation at 87% complete, and the joint use duct bank (JUDB) construction at 75% complete. Utilities have already relocated into the joint use duct bank from Anthony St. to Sunset Dr. and plan to begin moving into the joint used duct bank from Sunset Dr. to Monticello Rd. in August. Roadway construction has begun with the installation of storm drainage in Phase 1A2 between the railroad trestle and Anthony St. Daily lane closures along N. Main Street should be expected for construction between Anthony Street and Fuller Avenue.



PROJECT: 281 PINEVIEW RD IMPROVEMENTS District(s): 10, 11



SCHEDULE:

	2015	2016	2017	2018	2019	2020	2021
Design							
Right of Way							
Utilities							
Construction							

* Note: A new schedule will be developed upon execution of the revised scope.

FUNDING:

Phase	Referendum	*2018 Q2 Estimate
Planning & Delivery		\$537,573.45
Design	\$1,000,000.00	\$2,080,909.65
Right of Way	\$2,000,000.00	\$1,831,744.69
Utilities	\$1,500,000.00	\$1,418,707.72
Construction	\$13,700,000.00	\$6,460,290.80
Total:	\$18,200,000.00	\$12,329,226.31

SCOPE: The proposed scope recommends constructing a shared-used path on one side of the roadway, from Bluff Rd to Garners Ferry Rd.

PHASE: Design Phase

STATUS: Richland County has provided direction to modify the project design to provide only bike/pedestrian accommodations along the project corridor, via a shared-use path on one side of the road. Responsibility of shared-use path maintenance to be resolved via a maintenance agreement between the County and South Carolina Department of Transportation (SCDOT).



PROJECT: 282 POLO RD WIDENING District(s): 08, 09, 10



FUNDING:

Phase	Referendum	*2018 Q2 Estimate
Planning & Delivery		\$567,284.08
Design	\$700,000.00	\$960,000.00
Right of Way	\$1,400,000.00	\$1,920,000.00
Utilities	\$1,100,000.00	\$1,440,000.00
Construction	\$9,600,000.00	\$11,040,000.00
Total:	\$12,800,000.00	\$15,927,284.08

SCOPE: The proposed scope recommends a three-lane (two lanes with center turn lane) widened roadway from Two Notch Road to Mallet Hill Road with bicycle and pedestrian accommodations.

PHASE: Design Phase

STATUS: Scope and fee negotiations for preliminary plan development are underway with the On-Call Engineering Team (OET).



PROJECT: 283 SHOP RD WIDENING District(s): 10



SCHEDULE:

	2015	2016	2017	2018	2019	2020	2021	2022	2023
Design									
Right of Way									
Utilities									
Construction									

FUNDING:

Phase	Referendum	*2018 Q2 Estimate
Planning & Delivery		\$2,245,091.51
Design	\$1,800,000.00	\$2,625,089.57
Right of Way	\$3,600,000.00	\$12,565,716.31
Utilities	\$2,700,000.00	\$18,126,414.29
Construction	\$25,000,000.00	\$24,683,148.01
Total:	\$33,100,000.00	\$60,245,459.69

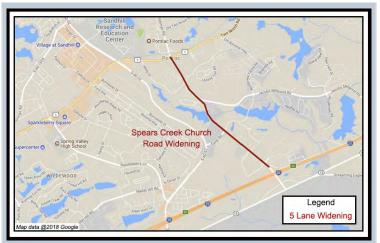
SCOPE: The proposed scope recommends a 5-lane (4 travel lanes with a center turn lane) widened roadway with offset, shared use paths along both sides of the road (for bicycle and pedestrian accommodations) on Shop Road from George Rogers Boulevard to South Beltline Boulevard. The project will include an intersection realignment and reconstruction at George Rogers Blvd.

PHASE: Design Phase

STATUS: Right-of-Way plans are currently being revised per South Carolina Department of Transportation (SCDOT) and County review comments. Responsibility of shared-use path maintenance to be resolved via a maintenance agreement between the County and SCDOT.



PROJECT: 284 SPEARS CREEK CHURCH RD WIDENING District(s): 09, 10



FUNDING:

Phase	Referendum	*2018 Q2 Estimate
Planning & Delivery		\$1,562,648.95
Design	\$1,500,000.00	\$2,250,000.00
Right of Way	\$2,900,000.00	\$4,500,000.00
Utilities	\$2,200,000.00	\$3,375,000.00
Construction	\$20,000,000.00	\$25,875,000.00
Total:	\$26,600,000.00	\$37,562,648.95

SCOPE: The proposed scope recommends a 5-lane (4 travel lanes and a center turn lane) section to accommodate the traffic between Two Notch Road and Jacobs Millpond Road (just north of I-20).

PHASE: Design Phase

STATUS: The On-Call Engineering Team (OET) coordination for design services contract is underway.



PROJECT: 293 BULL ST. AND ELMWOOD AVE. INTERSECTION District(s): 04



SCHEDULE:

	2017	2018	2019	2020
Design				
Right of Way				
Utilities				
Construction				

FUNDING:

Phase	Referendum	*2018 Q2 Estimate
Planning & Delivery		\$123,302.64
Design	\$100,000.00	\$385,486.81
Right of Way	\$200,000.00	\$123,664.00
Utilities	\$200,000.00	\$629,129.49
Construction	\$1,500,000.00	\$1,969,270.29
Total:	\$2,000,000.00	\$3,230,853.23

SCOPE: The proposed scope recommends that Elmwood Avenue have an additional lane constructed on the south side of Elmwood Avenue beginning at Marion Street and ending at the Bull Street intersection to provide eight lanes and a raised concrete median. The existing southbound right-turn lane from Bull Street to Elmwood Avenue is proposed to be converted to a channelized free flow movement. Bull Street is proposed to be restriped to add an additional northbound through lane and remove the southbound dedicated right turn onto Calhoun Street. The leg of Elmwood Avenue that is used as the entrance to the old Department of Mental Health Facility will retain the existing lane configurations.

PHASE: Design Phase

STATUS: Right-of-Way plans are being revised per South Carolina Department of Transportation (SCDOT) comments. Right-of-Way acquisition is anticipated to begin in Summer/Fall 2018.



PROJECT: 295 CLEMSON RD. AND SPARKLEBERRY LN. (TO MALLET HILL RD.) INTERSECTION District(s): 09, 10



SCHEDULE:

	2015	2016	2017	2018	2019	2020	2021
Design							
Right of Way							
Utilities							
Construction							

FUNDING:

Phase	Referendum	*2018 Q2 Estimate
Planning & Delivery		\$504,179.59
Design	\$300,000.00	\$1,368,773.90
Right of Way	\$600,000.00	\$5,887,572.60
Utilities	\$400,000.00	\$1,082,023.58
Construction	\$3,800,000.00	\$7,546,558.01
Total:	\$5,100,000.00	\$16,389,107.68

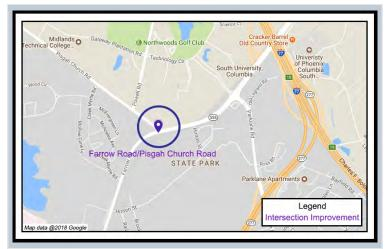
SCOPE: The proposed scope recommends improvements to the Clemson Road and Sparkleberry Lane intersection to increase intersection capacity. The project limits along Clemson Road begin at the Corporate Park Drive/Frontage Road intersection and end at Sparkleberry Crossing Road intersection and the limits along Sparkleberry Lane begin at Clemson Road and end at Mallet Hill Drive.

PHASE: Design Phase

STATUS: Final Right-of-Way plans (70% complete) were submitted to SCDOT on June 12, 2018 for review. Responsibility of shared-use path maintenance to be resolved via a maintenance agreement between the County and South Carolina Department of Transportation (SCDOT).



PROJECT: 296 FARROW RD. AND PISGAH CHURCH RD. INTERSECTION District(s): 07



SCHEDULE:

	2015	2016	2017	2018
Design				
Right of Way				
Utilities				
Construction				

FUNDING:

Phase	Referendum	*2018 Q2 Estimate
Planning & Delivery		\$229,567.48
Design	\$200,000.00	\$87,470.56
Right of Way	\$400,000.00	\$41,633.51
Utilities	\$300,000.00	\$210,722.03
Construction	\$2,700,000.00	\$1,687,110.00
Total:	\$3,600,000.00	\$2,256,503.58

SCOPE: The proposed scope recommends that Pisgah Church Road be realigned with Farrow Road to improve the intersection angle and it be designed to provide left and right turn lanes. The left turn lane on Farrow Road will be adjusted for the new intersection location and the storage length increased. Modifications to the existing traffic signal would be required to revise signal timings and installation of new equipment.

PHASE: Construction Phase

STATUS: Construction of the intersection reached substantial completion July 26, 2018.



PROJECT: 297 GARNERS FERRY RD. AND HARMON RD. INTERSECTION District(s): 11



SCHEDULE:

	2017	2018	2019	2020
Design				
Right of Way				
Utilities				
Construction				

FUNDING:

Phase	Referendum	*2018 Q2 Estimate
Planning & Delivery		\$46,208.45
Design	\$200,000.00	\$163,637.71
Right of Way	\$300,000.00	\$209,199.00
Utilities	\$200,000.00	\$91,134.01
Construction	\$1,900,000.00	\$614,046.51
Total:	\$2,600,000.00	\$1,124,225.68

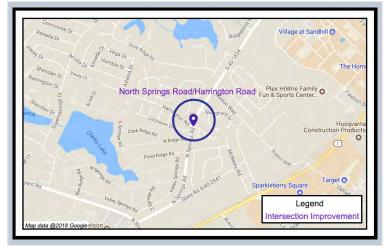
SCOPE: The proposed scope recommends that Garners Ferry Road be widened to provide a dedicated right turn lane onto Harmon Road. It is also proposed to provide widening along Harmon Road to provide turn lanes. No modifications to Horrell Hill Road are proposed with this project. Modifications to the existing traffic signal would be required to revise signal timing and phasing and installation of new signal equipment.

PHASE: ROW Phase

STATUS: Right-of-Way Acquisitions services currently underway.



PROJECT: 301 NORTH SPRINGS RD. AND HARRINGTON RD. INTERSECTION District(s): 08, 09



SCHEDULE:

	2017	2018	2019	2020
Design				
Right of Way				
Utilities				
Construction				

FUNDING:

Phase	Referendum	*2018 Q2 Estimate
Planning & Delivery		\$46,088.22
Design	\$100,000.00	\$175,353.51
Right of Way	\$200,000.00	\$102,386.50
Utilities	\$200,000.00	\$92,158.83
Construction	\$1,500,000.00	\$598,653.34
Total:	\$2,000,000.00	\$1,014,640.40

SCOPE: The proposed scope recommends that North Springs Road be widened to provide a left turn lane for both the northbound and southbound directions while providing additional widening along Harrington Road to increase turning storage.

PHASE: ROW Phase

STATUS: Right-of-Way Acquisitions services currently underway.



PROJECT: 303 SCREAMING EAGLE RD. AND PERCIVAL RD. INTERSECTION District(s): 09, 10



SCHEDULE:

	2017	2018	2019	2020
Design				
Right of Way				
Utilities				
Construction				

FUNDING:

Phase	Referendum	*2018 Q2 Estimate
Planning & Delivery		\$89,358.95
Design	\$100,000.00	\$311,788.36
Right of Way	\$100,000.00	\$155,709.50
Utilities	\$100,000.00	\$229,058.38
Construction	\$700,000.00	\$1,554,782.70
Total:	\$1,000,000.00	\$2,340,697.89

SCOPE: The proposed scope recommends realigning Screaming Eagle Road to bring the angle of the intersection closer to 90 degrees which will improve safety as well as widening Screaming Eagle Road to provide left and right turn lanes to improve capacity. Percival Road will also be widened to provide a left turn lane onto Screaming Eagle Road.

PHASE: ROW Phase

STATUS: Right-of-Way Acquisitions services currently underway.



PROJECT: 290 SHOP ROAD EXTENSION PHASE 1 District(s): 10



SCHEDULE:

	2015	2016	2017	2018	2019
Design					
Right of Way					
Utilities					
Construction					

FUNDING:

Phase	Referendum	*2018 Q2 Estimate
Planning & Delivery		\$2,175,107.89
Design	\$4,000,000.00	\$670,714.01
Right of Way	\$8,000,000.00	\$214,415.31
Utilities	\$6,000,000.00	\$1,557,537.94
Construction	\$53,800,000.00	\$29,012,864.81
Total:	\$71,800,000.00	\$33,630,639.96

Note: Funding for this project includes \$282K from city of Columbia and \$3.5M Economic Development for Utility work. \$71.8M in Referendum for Phases 1 & 2. Funds remaining at completion of Phase 1 will be allocated to Phase 2.

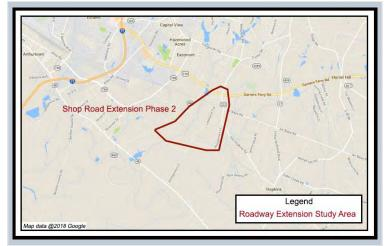
SCOPE: Extend Shop Road from Pineview Road to Longwood Road for approximately 1 mile. This is a 4-lane divided highway and will include a structure over Reeder Point Branch.

PHASE: Construction Phase

STATUS: 2' shoulder widening of the existing section of Shop Road and the associated asphalt overlay along Pineview and the North Bound side of Shop Road has begun. Ditch installation and building of sediment ponds continues throughout the project. The placement of concrete pavement continues.



PROJECT: 324 SHOP ROAD EXTENSION PHASE 2 District(s): 10, 11



SCHEDULE:

	2018	2019	2020
Design			

* Note: Project is only scoped to 30% under current service order. Final design services to be contracted upon completion of preliminary design services.

FUNDING:

Phase	Referendum	*2018 Q2 Estimate		
Planning & Delivery		\$1,754,908.22		
Design		\$2,850,000.00		
Right of Way		\$3,160,000.00		
Utilities		\$3,103,500.00		
Construction		\$30,777,627.07		
Total:		\$41,646,035.29		
Note: \$71.8M was identified in the Referendum for Shop Road Extension Phases 1 & 2.				

Funds remaining at completion of Phase 1 will be allocated to Phase 2.

SCOPE: The proposed scope recommends extending Shop Road, from its Phase 1 terminus at S-960 (Longwood Road), east and north easterly to its future terminus at the intersection of US Route 378 (Garners Ferry Road) / S-222 (Trotter Road / Old Hopkins Road). The proposed new location roadway will consist of a two-lane with four-foot shoulder and ditch section. The project also includes three new location bridges.

PHASE: Design Phase

STATUS: Preliminary design services are underway. Field studies will begin in August 2018.



PROJECT: 321 INNOVISTA TRANSPORTATION RELATED PROJECTS 2 - GREENE STREET PHASE 2 District(s): 05



SCHEDULE:

	2015	2016	2017	2018	2019	2020	2021
Design							
Right of Way							
Utilities							
Construction							

FUNDING:

Referendum	*2018 Q2 Estimate
	\$1,092,233.00
	\$1,322,534.00
	\$3,023,795.13
	\$3,073,700.03
\$31,000,000.00	\$19,069,820.20
\$31,000,000.00	\$27,582,082.36
	\$31,000,000.00

Note: \$50M in Referendum for Phases 1, 2 and 3. Currently allocated: \$19M to Phase 1 and \$31M to Phase 2. Funds remaining at completion of Phases 1 and 2 will be allocated to Phase 3.

SCOPE: This project consists of converting Greene Street from a 4-lane and 2-lane roadway to a 3-lane curb and gutter roadway with sidewalks and dedicated bike lanes from Huger Street to Gadsden Street. Additionally, this project includes a new bridge over the Norfolk Southern and CSX railroads to reconnect Greene Street.

PHASE: ROW Phase

STATUS: The design and plan development are approximately 98% complete. Right-of-Way acquisition and railroad coordination is on-going. The Inter-Governmental Agreement (IGA) between the City of Columbia and the County remains outstanding.



PROJECT: 330 BROAD RIVER CORRIDOR NEIGHBORHOOD IMPROVEMENTS District(s): 02, 04, 05



FUNDING:

Phase	Referendum	*2018 Q2 Estimate
Planning & Delivery	\$1,006,780.44	\$760,584.06
Design	\$2,800,000.00	\$2,800,000.00
Right of Way	\$5,600,000.00	\$5,600,000.00
Utilities	\$1,500,000.00	\$1,500,000.00
Construction	\$9,528,719.56	\$9,774,915.94
Total:	\$20,435,500.00	\$20,435,500.00

SCOPE: The scope of the proposed neighborhood improvement project(s) will be determined in Phase 1 (concept phase) of this project. Project(s) and scope options will be selected directly from the approved Richland County Neighborhood Master Plan and refined based upon public and stakeholder input and available funding.

PHASE: Design Phase

STATUS: The On-Call Engineering Team (OET) coordination for concept phase design services contract is currently in negotiations.



PROJECT: 325 BROAD RIVER NEIGHBORHOOD IMPROVEMENTS



SCHEDULE:

	2015	2016	2017	2018	2019
Design					
Construction					

FUNDING:

Phase	Referendum	*2018 Q2 Estimate
Planning & Delivery		\$110,431.27
Design		\$268,709.85
Right of Way		\$6,000.00
Utilities		\$77,315.00
Construction	\$1,607,000.00	\$1,324,543.88
Total:	\$1,607,000.00	\$1,787,000.00

Note: Funding includes \$180K Federal TAP Grant.

SCOPE: The Broad River Neighborhood Master Plan includes four projects that are included in the Transportation Penny Program. The four projects, selected through a process of public input, include sidewalks and some street-scape enhancements. The projects included are: McRae Street Sidewalk, Gibson Street Sidewalk, Pearl Street Sidewalk and Hart Street Sidewalk. The design of this project was delivered in two phases: Phase 1 consisted of developing a conceptual report outlining proposed scope of work based on stakeholder and public input. Phase 2 consisted of implementation and development of final design according to the recommendations from Phase 1.

Sub-Projects	District(s)	Status
1 McRae Street Sidewalk (Wellesley Dr. to Gibson St.)	04	Construction Phase
2 Gibson Street Sidewalk (McRae St. to Hart St.)	04	Construction Phase
3 Pearl Street Sidewalk (McRae St. to Broad River Rd.)	04	Construction Phase
4 Hart Street Sidewalk (Gibson St. to Pearl St.)	04	Construction Phase

STATUS: Bid package has been sent to the County for approval.



PROJECT: 327 CANDLEWOOD NEIGHBORHOOD IMPROVEMENTS



SCHEDULE:

	2016	2017	2018	2019		
Design						
Utilities						
Construction						

*Note: The schedule dates are for completion of Phase 2 and Phase 3.

FUNDING:

Phase	Referendum	*2018 Q2 Estimate
Planning & Delivery		\$83,218.89
Design		\$175,860.83
Right of Way		\$10,000.00
Utilities		\$139,505.15
Construction	\$1,850,000.00	\$1,441,415.13
Total:	\$1,850,000.00	\$1,850,000.00

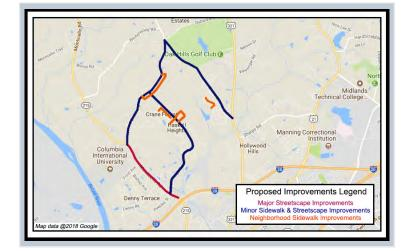
SCOPE: The scope of the proposed neighborhood improvement project was determined in Phase 1 (concept phase) of this project. The project scope was selected directly from the approved Richland County Neighborhood Master Plan and refined based on public and stakeholder input and available funding. Phase 2 includes design and construction of the following: 1) Harrington Drive Sidewalk, 2) Athena Drive Sidewalk, and 3) Green Springs Drive Sidewalk. Phase 3 includes design and construction of the following: 1) Arcola Drive Sidewalk, 2) Concourse Drive Sidewalk, and 3) N. Chateau Drive Sidewalk.

Sub-Projects	District(s)	Status
1 Arcola Drive Sidewalk (Athena Dr. to Inway Dr.)	08	Design Phase
2 Athena Drive Sidewalk (Harrington Dr. to Arcola Dr.)	08	Construction Phase
3 Concourse Drive Sidewalk (Green Springs Dr. to Sommerset Dr.)	08	Design Phase
4 Green Springs Drive Sidewalk (Arcola Dr. to Seton Hall Dr.)	08	Construction Phase
5 Harrington Drive Sidewalk (North Springs Rd. to Athena Dr.	08	Construction Phase
6 North Chateau Drive Sidewalk (Green Springs Dr. to Cane Brake Cir.)	08	Design Phase

STATUS: Construction began on Phase 2 on July 16, 2018 with sidewalk construction on Harrington Road. Approximately 700 linear feet of 5-foot-wide concrete sidewalk has been placed.



PROJECT: 328 CRANE CREEK NEIGHBORHOOD IMPROVEMENTS



SCHEDULE:

	2018	2019	2020
Design			

FUNDING:

Phase	Referendum	*2018 Q2 Estimate
Planning & Delivery	\$466,888.11	\$448,988.79
Design	\$2,076,000.00	\$2,076,000.00
Right of Way	\$14,000.00	\$14,000.00
Utilities	\$1,550,000.00	\$1,550,000.00
Construction	\$10,278,111.89	\$10,296,011.21
Total:	\$14,385,000.00	\$14,385,000.00

SCOPE: The scope of the proposed neighborhood improvement project was determined in Phase 1 (concept phase) of this project. The project scope was selected directly from the approved Richland County Neighborhood Master Plan and refined based public and stakeholder input and available funding.

Sub-Projects	District(s)	Status
1 Blue Ridge Terrace Sidewalk and Streetscape	07	Design Phase
2 Heyward Brockington Road Sidewalk and Streetscape	07	Design Phase
3 Crane Church Road Sidewalk and Streetscape	07	Design Phase
4 Dakota Drive Sidewalk	07	Design Phase
5 Seagull Lane Sidewalk	07	Design Phase
6 Roberson Street Sidewalk	07	Design Phase
7 Lincoln Shire North Drive Sidewalk	07	Design Phase
8 Monticello Road Streetscape	04	Design Phase

STATUS: The Executive Summary was approved by County Council on 7/10/18. Scope and fee negotiations with the On-Call Engineering Team (OET) are underway for Phase 2 design.




PROJECT: 326 DECKER BLVD/WOODFIELD PARK NEIGHBORHOOD IMPROVEMENTS



FUNDING:

Phase	Referendum	*2018 Q2 Estimate	
Planning & Delivery		\$458,164.47	
Design		\$1,024,869.40	
Right of Way		\$963,300.00	
Utilities		\$1,677,158.85	
Construction	\$12,343,000.00	\$9,032,507.28	
Total:	\$12,343,000.00	\$13,156,000.00	
Note: Funding includes \$813K in CTC Resurfacing funds.			

SCHEDULE:



SCOPE:

The scope of the proposed neighborhood improvement project was determined in Phase 1 (concept phase) of this project. The project scope was selected directly from the approved Richland County Neighborhood Master Plan and refined based on public and stakeholder input and available funding. The project will be further broken down into two phases. Phase 2 will include design and plan development for Brookfield Sidewalk, Faraway Sidewalk and the Chatsworth Pedestrian Connector. Phase 3 will include Decker Blvd Streetscape improvements including intersection improvements along Decker Blvd.

Sub-Projects	District(s)	Status
1 Brookfield Sidewalk (Decker Blvd. to Richland Northeast High School)	08	Design Phase
2 Faraway Drive Sidewalk (Decker Blvd. to Willowby St.)	08	Design Phase
3 Chatsworth Pedestrian Connector (Chatsworth Rd. to Brookfield Rd.)	08	Design Phase
4 Decker Boulevard Streetscape (Trenholm Rd. to Brookfield Rd.)	03, 08	Design Phase
5 Decker Boulevard Streetscape (Brookfield Rd. to Percival Rd.)	08, 10	Design Phase
6 Decker Blvd/Trenholm Rd Pedestrian Intersection Improvement	03, 08	Design Phase
7 Decker Blvd/O'Neil Ct Pedestrian Intersection Improvements	08	Design Phase
8 Decker Blvd/Brookfield Rd Pedestrian Intersection Improvements	08	Design Phase
9 Decker Blvd/Faraway Dr Pedestrian Intersection Improvements	08	Design Phase
10 Decker Blvd/Percival Rd Pedestrian Intersection Improvements	08, 10	Design Phase

STATUS: Field studies and preliminary plan development is on-going for both phases of the project. Phase 2 includes Brookfield Sidewalk, Faraway Sidewalk and Chatsworth Connector. Phase 3 includes Decker Blvd Streetscape and Decker Blvd Intersection Improvements.



PROJECT: 318 SOUTHEAST RICHLAND NEIGHBORHOOD IMPROVEMENTS District(s): 11



SCHEDULE:

	2015	2016	2017	2018	2019	2020
Design						
Right of Way						
Utilities						
Construction						

FUNDING:

Phase	Referendum	*2018 Q2 Estimate
Planning & Delivery		\$278,712.11
Design		\$576,370.04
Right of Way		\$301,860.00
Utilities		\$947,818.93
Construction	\$6,696,000.00	\$4,591,238.92
Total:	\$6,696,000.00	\$6,696,000.00

SCOPE: The Southeast Richland Neighborhood Master Plan includes three projects that are included in the Transportation Penny Program. The three projects are: (1) Multi-use path on Rabbit Run from Garners Park Road to Lower Richland Blvd; (2) Multi-use path on Lower Richland Blvd from Rabbit Run to the High School; (3) Garners Park Road: 2-lane road on new location from US 76/378 (Garners Ferry Road)/Garners Ferry Sports Complex to S-2089 (Rabbit Run), approximately 0.5 miles. A fourth project was included to correct an existing drainage problem with Rabbit Run.

PHASE: ROW Phase

STATUS: Design is 99% complete. Utility relocation coordination is underway.



PROJECT: 329 TRENHOLM ACRES / NEWCASTLE NEIGHBORHOOD IMPROVEMENTS District(s): 03



FUNDING:

Phase	Referendum	*2018 Q2 Estimate
Planning & Delivery	\$215,679.76	\$180,306.10
Design	\$697,000.00	\$697,000.00
Right of Way	\$14,000.00	\$14,000.00
Utilities	\$590,000.00	\$590,000.00
Construction	\$3,873,978.24	\$3,909,351.90
Total:	\$5,390,658.00	\$5,390,658.00

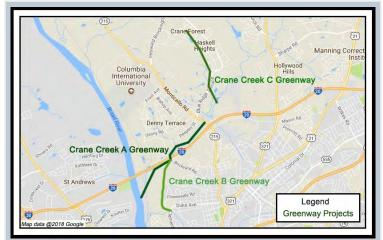
SCOPE: The scope of the proposed neighborhood improvement project(s) will be determined in Phase 1 (concept phase) of this project. Project(s) and scope options will be selected directly from the approved Richland County Neighborhood Master Plan and refined based upon public and stakeholder input and available funding.

PHASE: Design Phase

STATUS: Scope and fee negotiations continue with the On-Call Engineering Team (OET) for Phase 1 (concept phase) design.



PROJECT: 133 CRANE CREEK GREENWAY SECTIONS A, B, AND C District(s): 04, 07



FUNDING:

Phase	Referendum	*2018 Q2 Estimate		
Planning & Delivery	\$143,489.37	\$143,489.37		
Design	\$395,000.00	\$395,000.00		
Right of Way	\$176,000.00	\$176,000.00		
Utilities	\$95,000.00	\$95,000.00		
Construction	\$1,986,549.63	\$1,986,549.63		
Total:	\$2,796,039.00	\$2,796,039.00		
*Neter Tetel east constructioned to referre during the sector to be refined upon				

*Note: Total cost constrained to referendum; phase costs to be refined upon finalization of scope.

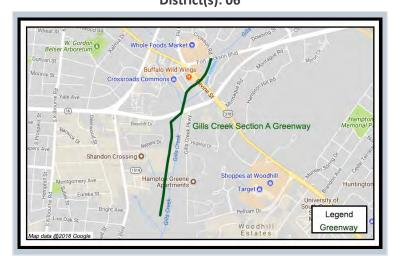
SCOPE: The scope of the proposed Greenway(s) will be determined in Phase 1 (concept phase) of this project and refined based on public and stakeholder input and available funding. Proposed project sections include: 1) Section A: Monticello Road to Broad River Road; 2) Section B: I-20 to Mountain Drive; 3) Section C: Peachwood Drive to Sunbelt Boulevard.

PHASE: Design Phase

STATUS: Scope and fee negations with the On-Call Engineering Team (OET) are underway for the Phase 1 (concept phase) design.



PROJECT: 136 GILLS CREEK A GREENWAY (FT. JACKSON BVD TO NEAR MIKELL AVE - PREVIOUSLY LAKE KATHERINE TO BLUFF RD) District(s): 06



SCHEDULE:

	2015	2016	2017	2018
Design				

FUNDING:

Phase	Referendum	*2018 Q2 Estimate
Planning & Delivery		\$95,545.46
Design		\$1,037,080.78
Right of Way		
Utilities		\$151,070.00
Construction	\$2,246,160.00	\$962,463.76
Total:	\$2,246,160.00	\$2,246,160.00

SCOPE: The scope of this project includes a pathway, with boardwalks and concrete sidewalks, extending from Fort Jackson Boulevard along Crowson Road and terminating near Mikell Lane. The final location, termini, and other scope details were identified in Phase 1 (concept phase) of this project, and were based on public and stakeholder input, impact studies, and costs.

PHASE: Design Phase

STATUS: Phase 2 field alignment is complete. Alignment needs to be surveyed and foundation modification assessed for the new span length.



PROJECT: 140 DUTCHMAN BLVD, POLO RD/WINDSOR LAKE, AND WOODBURY/ OLD LEESBURG GREENWAYS District(s): 02,08,11



FUNDING:

Phase	Referendum	*2018 Q2 Estimate
Planning & Delivery	\$35,941.49	\$35,941.49
Design	\$110,000.00	\$110,000.00
Right of Way	\$35,000.00	\$35,000.00
Utilities	\$19,900.00	\$19,900.00
Construction	\$406,116.51	\$406,116.51
Total:	\$606,958.00	\$606,958.00

*Note: Total cost constrained to referendum; phase costs to be refined upon finalization of scope.

SCOPE: The scope of the proposed Greenway(s) will be determined in Phase 1 (concept phase) of this project and refined based on public and stakeholder input and available funding. Proposed projects include: 1) Dutchman Boulevard Connector Greenway: Dutchman Boulevard to Lake Murray Boulevard; 2) Polo Road/Windsor Lake Boulevard Greenway: Windsor Lake Boulevard to the intersection of Alpine Road and Polo Road; 3) Woodbury/Old Leesburg Greenway project: Woodbury Drive to Old Leesburg Road.

PHASE: Design Phase

STATUS: Scope and fee negations with the On-Call Engineering Team (OET) are underway for the Phase 1 (concept phase) design.



PROJECT: 143 SMITH/ROCKY BRANCH GREENWAY SECTIONS A, B, AND C District(s): 04, 05



FUNDING:

Phase	Referendum	*2018 Q2 Estimate
Planning & Delivery	\$89,884.99	\$89,884.99
Design	\$520,000.00	\$520,000.00
Right of Way	\$320,000.00	\$320,000.00
Utilities	\$86,000.00	\$86,000.00
Construction	\$1,731,736.01	\$1,731,736.01
Total:	\$2,747,621.00	\$2,747,621.00

*Note: Total cost constrained to referendum; phase costs to be refined upon finalization of scope.

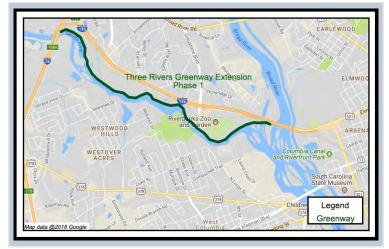
SCOPE: The scope of the proposed Greenway(s) will be determined in Phase 1 (concept phase) of this project and refined based on public and stakeholder input and available funding. Proposed project sections include: 1) Section A: Northern Three Rivers to Clement Road; 2) Section B: Clement Road to Colonial Drive; 3) Section C: Granby Park to Gervais Street.

PHASE: Design Phase

STATUS: Scope and fee negations with the On-Call Engineering Team (OET) are underway for the Phase 1 (concept phase) design.



PROJECT: 144 THREE RIVERS GREENWAY EXTENSION PH. 1 District(s): 05



SCHEDULE:

	2015	2016	2017	2018
Design				
Right of Way				
Utilities				
Construction				

FUNDING:

Phase	Referendum	*2018 Q2 Estimate
Planning & Delivery		\$477,931.46
Design		\$99,194.00
Right of Way		\$71,040.00
Utilities		\$342,742.43
Construction	\$7,902,242.00	\$6,911,334.01
Total:	\$7,902,242.00	\$7,902,241.90

SCOPE: The proposed Three Rivers Greenway Extension Ph. 1 project incorporates an 8 foot wide concrete trail that undulates from I-26 along the Saluda River, and continues past River Banks Zoo to the confluence of the Saluda and Broad Rivers. Features of the greenway will include boardwalks, a maintenance building, security lighting, renovated boat ramp, parking lot, environmentally-friendly public restrooms, signage and information kiosks.

PHASE: Construction Phase

STATUS: Twenty-four boardwalks and bridges have been completed throughout the project. Installation of the eight-foot-wide concrete sidewalk is 95% complete. Construction of the boardwalk along the millrace area is approximately 50% complete. Construction continues on the electrical installation, bathrooms, ranger station and parking lot.



PROJECT: 595 2016 PDT SIDEWALK PROJECTS



SCHEDULE:

	2016	2017	2018
Design			

FUNDING:

Phase	Referendum	*2018 Q2 Estimate
Planning & Delivery		\$142,980.03
Design		\$39,593.20
Right of Way		\$2,859.18
Utilities		\$67,814.90
Construction	\$1,719,643.00	\$592,705.63
Total:	\$1,719,643.00	\$845,952.94

SCOPE: Project scope includes the design and construction of 5-foot concrete sidewalks along the following roads: Clemson Road Phase 1 (Frontage Rd to Percival), and Koon Road (Malinda Road to Farmview Street

Sub-Projects	District(s)	Status
1 Clemson Rd Sidewalk Ph. 1 (Frontage Rd to Percival of Two Notch Rd to Percival Rd)	09, 10	Construction Phase
2 Koon Road Sidewalk (Malinda Road to Farmview Street)	03	Construction Phase

STATUS: Koon Road Sidewalk will be advertised for construction bids in August 2018. Advertisement of Clemson Road Sidewalk is pending receipt of Land Disturbance permit from the County.



PROJECT: 146 ALPINE RD SIDEWALK (TWO NOTCH RD TO PERCIVAL RD) District(s): 03, 08, 10



SCHEDULE:

	2015	2016	2017	2018	2019	2020	2021
Design							
Right of Way							
Utilities							
Construction							

FUNDING:

Phase	Referendum	*2018 Q2 Estimate
Planning & Delivery		\$87,881.02
Design		\$600,000.00
Right of Way		\$15,000.00
Utilities		\$228,839.07
Construction	\$1,988,175.00	\$2,223,812.55
Total:	\$1,988,175.00	\$3,155,532.64

Note: Funding includes \$803K in Federal Resurfacing funds and a \$180K Federal TAP Grant. Note: Referendum amount includes Sidewalk and Bikeway project funds.

SCOPE: Scope includes resurfacing of Alpine Rd from Two Notch Rd to Percival Rd and a sidewalk will be constructed on one side. Project includes SCDOT resurfacing funds.

PHASE: Design Phase

STATUS: Awaiting responses from the South Carolina Department of Transportation (SCDOT) on 70% Final Right-of-Way plan review.



PROJECT: 164 HARRISON ROAD SIDEWALK (TWO NOTCH RD. TO FOREST DR.) District(s): 03



SCHEDULE:

	2015	2016	2017	2018	2019	2020
Design						
Right of Way						
Utilities						
Construction						

FUNDING:

Phase	Referendum	*2018 Q2 Estimate
Planning & Delivery		\$72,807.13
Design		\$250,000.00
Right of Way		\$93,640.00
Utilities		\$235,425.52
Construction	\$600,000.00	\$1,163,605.13
Total:	\$600,000.00	\$1,815,477.78

SCOPE: Project consists of a 5 ft. wide sidewalk on one side of Harrison Rd from Two Notch Rd to Forest Dr.

PHASE: ROW Phase

STATUS: Design is 99% complete. Awaiting approval on Final Construction plans by South Carolina Department of Transportation (SCDOT).



PROJECT: 178 PERCIVAL ROAD SIDEWALK (FOREST DR TO NORTHSHORE RD, PREVIOUSLY DECKER BLVD) District(s): 06, 08, 10



SCHEDULE:

	2016	2017	2018	2019	2020
Design					
Right of Way					
Utilities					
Construction					

FUNDING:

Phase	Referendum	*2018 Q2 Estimate
Planning & Delivery		\$134,770.16
Design		\$262,105.20
Right of Way		\$7,140.00
Utilities		\$366,550.26
Construction	\$700,000.00	\$2,631,698.36
Total:	\$700,000.00	\$3,402,263.98

Note: Funding for this project includes \$2.5M in CTC funds.

SCOPE: Project consists of a 5 ft. wide concrete sidewalk on one side along Percival Road from Forest Drive to Decker Boulevard.

PHASE: Design Phase

STATUS: Coordination with the South Carolina Department of Transportation (SCDOT) in regard to Gills Creek Crossing area is ongoing.



PROJECT: 180 POLO RD SIDEWALK (MALLET HILL RD TO ALPINE RD) District(s): 08, 09, 10



SCHEDULE:

	2015	2016	2017	2018	2019	2020
Design						
Right of Way						
Utilities						
Construction						

FUNDING:

Phase	Referendum	*2018 Q2 Estimate
Planning & Delivery		\$104,845.47
Design		\$220,000.00
Right of Way		\$391,885.00
Utilities		\$182,981.64
Construction	\$403,444.00	\$1,798,540.72
Total:	\$403,444.00	\$2,698,252.83

SCOPE: Project consists of a shared-use path along the north side of Polo Rd. from Alpine Rd. to Mallet Hill Rd.

PHASE: ROW Phase

STATUS: The On-Call Engineering Team (OET) continues development of 99% Final Construction Plans.



PROJECT: 589 SIDEWALK PACKAGE "S6"



SCHEDULE:

	2015	2016	2017	2018
Design				
Utilities				
Construction				

FUNDING:

Phase	Referendum	*2018 Q2 Estimate
Planning & Delivery		\$71,186.70
Design		\$124,427.01
Right of Way		\$8,300.00
Utilities		\$42,923.83
Construction	\$1,311,340.00	\$705,758.37
Total:	\$1,311,340.00	\$952,595.91

SCOPE: The scope of work for Sidewalk Package "S6" includes the construction of a sidewalk along one side of Magnolia Street (from Pinehurst Road to Two Notch Road) and School House Road (from Two Notch Rd to Ervin St).

Sub-Projects	District(s)	Status
1 Magnolia St Sidewalk (Two Notch Rd to Pinehurst Rd)	03	Construction Phase
2 School House Rd Sidewalk (Two Notch Rd to Ervin St)	03	Construction Phase

STATUS: County Council awarded the construction contract on July 10, 2018.



PROJECT: 718 SIDEWALK PACKAGE "S7"



SCHEDULE:

	2015	2016	2017	2018
Design				
Utilities				
Construction				

FUNDING:

Phase	Referendum	*2018 Q2 Estimate
Planning & Delivery		\$23,941.75
Design		\$24,415.04
Utilities		\$12,481.69
Construction	\$1,110,972.00	\$197,753.12
Total:	\$1,110,972.00	\$258,591.60

SCOPE: The scope of Sidewalk "S7" includes the construction of sidewalks on Bratton Street, Grand Street and Marion Street.

Sub-Projects	District(s)	Status
1 Bratton St Sidewalk (King St to Fairview (previously to Maple))	05	Construction Phase
2 Grand St Sidewalk (Shealy St to Hydrick St)	04	Construction Phase
3 Marion St Sidewalk (Dreher to Crestwood - previously Heyward/Marion/Superior/Holt)	05, 10	Construction Phase

STATUS: Construction began on July 13, 2018 with sidewalk construction on S. Marion Street. Approx. 750 linear feet of 5-foot-wide concrete sidewalk has been placed.



PROJECT: 745 SIDEWALK PACKAGE "S8"



FUNDING:

Phase	Referendum	*2018 Q2 Estimate
Design		\$6,681.05
Right of Way		\$900.00
Utilities		\$6,465.77
Construction		\$130,786.34
Total:	\$0.00	\$144,833.16

SCOPE: Project scope includes the design and construction of 5-foot concrete sidewalks along the following roads: Pelham Drive and Tryon Street.

Sub-Projects	District(s)	Status
1 Pelham Dr Sidewalk (Gills Creek Parkway to Garners Ferry Rd)	06	Construction Phase
2 Tryon St Sidewalk (Catawba St to Heyward St)	05	Construction Phase

STATUS: County Council awarded the construction contract on July 10, 2018.



PROJECT: 187 SUNSET SIDEWALK (ELMHURST ROAD TO RIVER DRIVE) District(s): 04



SCHEDULE:

	2015	2016	2017	2018	2019	2020	2021
Design							
Right of Way							
Utilities							
Construction							

FUNDING:

Phase	Referendum	*2018 Q2 Estimate
Planning & Delivery		\$79,346.94
Design		\$336,155.83
Right of Way		\$80,233.00
Utilities		\$344,573.31
Construction	\$364,522.00	\$1,266,087.96
Total:	\$364,522.00	\$2,106,397.04

SCOPE: Project consists of a 5 ft. wide sidewalk along the north side of Sunset Dr. from River Dr. to Elmhurst Rd.

PHASE: Design Phase

STATUS: 70% Final Right-of-Way plans were submitted to the South Carolina Department of Transportation (SCDOT) for approval on July 19, 2018.



PROJECT: 411 BIKEWAY PROGRAM

SCOPE: The 2016 PDT Bikeway projects are currently scoped as restriping projects and will be coordinated with the SCDOT and City of Columbia; some projects may qualify to be constructed as part of the SCDOT Resurfacing program.

Beltline Blvd Bikeways (Rosewood Dr to Devine St)06Design PhaseBeltline Blvd/Colonial Dr/Farrow Rd Bikeways (Harden St to Academy St)04Design PhaseBlossom St Bikeways (Assembly St to Sumter St)05Design PhaseBroad River Rd Bike Lanes (Greystone Blvd to Broad River Bridge)04, 05Design PhaseBull St Bikeways (Elmwood Ave to Victoria St)04Design PhaseCalhoun St Bikeways (Brook Hollow Dr to Summit Pky)04Design PhaseClemson Rd Bikeways (Longtown Rd to Brook Hollow Dr)07, 08Design Phase1 College St Bikeways (Lincoln St to Sumter St)04, 05Design Phase2 Cloumbiana Dr Bikeways (Longtown Rd to Brook Hollow Dr)07, 08Design Phase3 Garners Ferry Rd Bikeways (Rosewood Dr to True St)06, 11Design Phase4 Hampton St Bikeways (Blossom St to Gervais St)05Design Phase5 Huger St Bikeways (Blossom St to Lady St)05Design Phase6 Leesburg Rd Bikeways (Blossom St to Lady St)05Design Phase9 Pickens St Bikeways (Blossom St to Rosewood Dr)04, 05Design Phase9 Pickens St Bikeways (Blossom St to Rosewood Dr)04, 05Design Phase9 Pickens St Bikeways (Bustom St to Someres Ferry Rd)05Design Phase9 Pickens St Bikeways (Bustom St to Someres Ferry Rd)05Design Phase9 Pickens St Bikeways (Bustom St to Rosewood Dr)04, 05Design Phase9 Pickens St Bikeways (Bustom St to Rosewood Dr)04, 05Design Phase9 Pickens St Bikeways (Bustom St to Someres St)05Design	Sub-Projects	District(s)	Phase
Beltline Blvd/Colonial Dr/Farrow Rd Bikeways (Harden St to Academy St)04Design PhaseBlossom St Bikeways (Assembly St to Sumter St)05Design PhaseBroad River Rd Bikeways (Bush River Rd to Greystone Blvd)04, 05Design PhaseBroad River Rd Bike Lanes (Greystone Blvd to Broad River Bridge)04, 05Design PhaseBull St Bikeways (Elmwood Ave to Victoria St)04Design PhaseCalhoun St Bikeways (Wayne St to Harden St)04Design PhaseClemson Rd Bikeways (Brook Hollow Dr to Summit Pky)08Design Phase0 Clemson Rd Bikeways (Longtown Rd to Brook Hollow Dr)07, 08Design Phase1 College St Bikeways (Lincoln St to Sumter St)04, 05Design Phase2 Columbiana Dr Bikeways (Lake Murray Blvd to Lexington County Line)02Design Phase3 Garners Ferry Rd Bikeways (Rosewood Dr to True St)06, 11Design Phase5 Huger St Bikeways (Blossom St to Gervais St)05Design Phase6 Leesburg Rd Bikeways (Blossom St to Lady St)05Design Phase7 Lincoln St Bikeways (Blossom St to Lady St)05Design Phase9 Pickens St Bikeways (Waynington St to Senate Str)04, 05Design Phase9 Pickens St Bikeways (Bustom St to Senate Str)04, 05Design Phase10 Dictor St Bikeways (Blossom St to Senate Str)04, 05Design Phase2 Columbian Dr St Bikeways (Barners Ferry Rd)04, 05Design Phase3 Funct St Bikeways (Blossom St to Lady St)05Design Phase9 Pickens St Bikeways (Blossom St to Senate Str)04, 05Desi	1 Beltline Blvd Bikeways (Forest Dr to Valley Rd)	03	Design Phase
Blossom St Bikeways (Assembly St to Sumter St)05Design PhaseBroad River Rd Bikeways (Bush River Rd to Greystone Blvd)04, 05Design PhaseBroad River Rd Bike Lanes (Greystone Blvd to Broad River Bridge)04, 05Design PhaseBull St Bikeways (Elmwood Ave to Victoria St)04Design PhaseCalhoun St Bikeways (Wayne St to Harden St)04Design PhaseClemson Rd Bikeways (Brook Hollow Dr to Summit Pky)08Design Phase0 Clemson Rd Bikeways (Longtown Rd to Brook Hollow Dr)07, 08Design Phase1 College St Bikeways (Lincoln St to Sumter St)04, 05Design Phase2 Columbiana Dr Bikeways (Lake Murray Blvd to Lexington County Line)02Design Phase3 Garners Ferry Rd Bikeways (Rosewood Dr to True St)06, 11Design Phase5 Huger St Bikeways (Blossom St to Gervais St)05Design Phase6 Leesburg Rd Bikeways (Blossom St to Lady St)05Design Phase7 Lincoln St Bikeways (Blossom St to Rosewood Dr)04, 05Design Phase9 Pickens St Bikeways (Ulcoln St to Marion St)04, 05Design Phase9 Pickens St Bikeways (Blossom St to Rosewood Dr)04, 05Design Phase9 Pickens St Bikeways (Bluff Rd to Garners Ferry Rd)05, 06, 10Design Phase1 Rosewood Dr Bikeways (Bluff Rd to Garners Ferry Rd)05, 06, 10Design Phase2 Sumter St Bikeways (Bluff Rd to Sarners Ferry Rd)04, 05Design Phase2 Sumter St Bikeways (Head St to Albritton Rd - previously Beltline to03Construction Phase3 Two Notch Rd Bikeways (Head St	2 Beltline Blvd Bikeways (Rosewood Dr to Devine St)	06	Design Phase
Broad River Rd Bikeways (Bush River Rd to Greystone Blvd)04, 05Design PhaseBroad River Rd Bike Lanes (Greystone Blvd to Broad River Bridge)04, 05Design PhaseBull St Bikeways (Elmwood Ave to Victoria St)04Design PhaseCalhoun St Bikeways (Wayne St to Harden St)04Design PhaseClemson Rd Bikeways (Brook Hollow Dr to Summit Pky)08Design Phase0 Clemson Rd Bikeways (Longtown Rd to Brook Hollow Dr)07, 08Design Phase1 College St Bikeways (Lincoln St to Sumter St)04, 05Design Phase2 Columbiana Dr Bikeways (Lake Murray Blvd to Lexington County Line)02Design Phase3 Garners Ferry Rd Bikeways (Rosewood Dr to True St)06, 11Design Phase4 Hampton St Bikeways (Blossom St to Gervais St)05Design Phase5 Huger St Bikeways (Blossom St to Gervais St)05Design Phase7 Lincoln St Bikeways (Blossom St to Lady St)05Design Phase9 Pickens St Bikeways (Lincoln St to Marion St)04, 05Design Phase9 Pickens St Jikeways (Washington St to Rosewood Dr)04, 05Design Phase9 Pickens St Jikeways (Blossom St to Gervais St)05Design Phase9 Pickens St Jikeways (Washington St to Rosewood Dr)04, 05Design Phase9 Pickens St Jikeways (Blossom St to Garners Ferry Rd)05, 06, 10Design Phase9 Pickens St Jikeways (Bluff Rd to Garners Ferry Rd)05, 06, 10Design Phase1 Rosewood Dr Bikeways (Washington St to Senate St)04Design Phase1 Rosewood Dr Bikeways (Head St to Albritton Rd - previo	3 Beltline Blvd/Colonial Dr/Farrow Rd Bikeways (Harden St to Academy St)	04	Design Phase
Broad River Rd Bike Lanes (Greystone Blvd to Broad River Bridge)04, 05Design PhaseBull St Bikeways (Elmwood Ave to Victoria St)04Design PhaseCalhoun St Bikeways (Wayne St to Harden St)04Design PhaseClemson Rd Bikeways (Brook Hollow Dr to Summit Pky)08Design Phase0 Clemson Rd Bikeways (Longtown Rd to Brook Hollow Dr)07, 08Design Phase1 College St Bikeways (Lincoln St to Sumter St)04, 05Design Phase2 Columbiana Dr Bikeways (Lake Murray Blvd to Lexington County Line)02Design Phase3 Garners Ferry Rd Bikeways (Rosewood Dr to True St)06, 11Design Phase4 Hampton St Bikeways (Blossom St to Gervais St)05Design Phase5 Huger St Bikeways (Blossom St to Gervais St)05Design Phase7 Lincoln St Bikeways (Bossom St to Lady St)05Design Phase9 Pickens St Bikeways (Washington St to Rosewood Dr)04, 05Design Phase9 Pickens St Washington St to Rosewood Dr)04, 05Design Phase9 Pickens St Bikeways (Bluff Rd to Garners Ferry Rd)05, 06, 10Design Phase2 Sumter St Bikeways (Bugt Rd to Garners Ferry Rd)05, 06, 10Design Phase3 Two Notch Rd Bikeways (Head St to Albritton Rd - previously Beltline to03Construction Phase3 Two Notch Rd Bikeways (Head St to Pickens St)05Design Phase4 Whaley St Bike Lanes (Lincoln St to Pickens St)05Design Phase	4 Blossom St Bikeways (Assembly St to Sumter St)	05	Design Phase
Bull St Bikeways (Elmwood Ave to Victoria St)04Design PhaseCalhoun St Bikeways (Wayne St to Harden St)04Design PhaseClemson Rd Bikeways (Brook Hollow Dr to Summit Pky)08Design Phase0 Clemson Rd Bikeways (Longtown Rd to Brook Hollow Dr)07, 08Design Phase1 College St Bikeways (Lincoln St to Sumter St)04, 05Design Phase2 Columbiana Dr Bikeways (Lake Murray Blvd to Lexington County Line)02Design Phase3 Garners Ferry Rd Bikeways (Rosewood Dr to True St)06, 11Design Phase5 Huger St Bikeways (Pickens St to Harden St)04Design Phase5 Huger St Bikeways (Bossom St to Gervais St)05Design Phase6 Leesburg Rd Bikeways (Blossom St to Lady St)05Design Phase9 Pickens St Bikeways (Lincoln St to Narion St)04, 05Design Phase9 Pickens St Jikeways (Bluff Rd to Garners Ferry Rd)05, 06, 10Design Phase1 Rosewood Dr Bikeways (Bluff Rd to Garners Ferry Rd)05, 06, 10Design Phase2 Sumter St Bikeways (Bushington St to Albritton Rd - previously Beltline to03Construction Phase3 Two Notch Rd Bikeways (Head St to Albritton Rd - previously Beltline to03Construction Phase4 Whaley St Bike Lanes (Lincoln St to Pickens St)05Design Phase	5 Broad River Rd Bikeways (Bush River Rd to Greystone Blvd)	04, 05	Design Phase
Calhoun St Bikeways (Wayne St to Harden St)04Design PhaseClemson Rd Bikeways (Brook Hollow Dr to Summit Pky)08Design Phase0 Clemson Rd Bikeways (Longtown Rd to Brook Hollow Dr)07, 08Design Phase1 College St Bikeways (Lincoln St to Sumter St)04, 05Design Phase2 Columbiana Dr Bikeways (Lake Murray Blvd to Lexington County Line)02Design Phase3 Garners Ferry Rd Bikeways (Rosewood Dr to True St)06, 11Design Phase4 Hampton St Bikeways (Pickens St to Harden St)04Design Phase5 Huger St Bikeways (Blossom St to Gervais St)05Design Phase6 Leesburg Rd Bikeways (Bossom St to Lady St)05Design Phase9 Pickens St Bikeways (Lincoln St to Marion St)04, 05Design Phase9 Pickens St Bikeways (Washington St to Rosewood Dr)04, 05Design Phase1 Rosewood Dr Bikeways (Bluff Rd to Garners Ferry Rd)05, 06, 10Design Phase2 Sumter St Bikeways (Washington St to Senate St)04Design Phase9 Pickens St Bikeways (Washington St to Rosewood Dr)04, 05Design Phase1 Rosewood Dr Bikeways (Bluff Rd to Garners Ferry Rd)05, 06, 10Design Phase2 Sumter St Bikeways (Head St to Albritton Rd - previously Beltline to03Construction Phase4 Whaley St Bike Lanes (Lincoln St to Pickens St)05Design Phase	6 Broad River Rd Bike Lanes (Greystone Blvd to Broad River Bridge)	04, 05	Design Phase
Clemson Rd Bikeways (Brook Hollow Dr to Summit Pky)08Design Phase0 Clemson Rd Bikeways (Longtown Rd to Brook Hollow Dr)07, 08Design Phase1 College St Bikeways (Lincoln St to Sumter St)04, 05Design Phase2 Columbiana Dr Bikeways (Lake Murray Blvd to Lexington County Line)02Design Phase3 Garners Ferry Rd Bikeways (Rosewood Dr to True St)06, 11Design Phase4 Hampton St Bikeways (Pickens St to Harden St)04Design Phase5 Huger St Bikeways (Blossom St to Gervais St)05Design Phase6 Leesburg Rd Bikeways (Garners Ferry Rd to Semmes Rd)10, 11Design Phase7 Lincoln St Bikeways (Blossom St to Lady St)05Design Phase9 Pickens St Bikeways (Washington St to Rosewood Dr)04, 05Design Phase0 Pickens St/Washington St to Garners Ferry Rd)04, 05Design Phase1 Rosewood Dr Bikeways (Bluff Rd to Garners Ferry Rd)04, 05Design Phase2 Sumter St Bikeways (Washington St to Senate St)04Design Phase3 Two Notch Rd Bikeways (Head St to Albritton Rd - previously Beltline to03Construction Phase3 Two Nath Rd Bikeways (Head St to Pickens St)05Design Phase4 Whaley St Bike Lanes (Lincoln St to Pickens St)05Design Phase	7 Bull St Bikeways (Elmwood Ave to Victoria St)	04	Design Phase
0 Clemson Rd Bikeways (Longtown Rd to Brook Hollow Dr)07, 08Design Phase1 College St Bikeways (Lincoln St to Sumter St)04, 05Design Phase2 Columbiana Dr Bikeways (Lake Murray Blvd to Lexington County Line)02Design Phase3 Garners Ferry Rd Bikeways (Rosewood Dr to True St)06, 11Design Phase4 Hampton St Bikeways (Pickens St to Harden St)04Design Phase5 Huger St Bikeways (Blossom St to Gervais St)05Design Phase6 Leesburg Rd Bikeways (Garners Ferry Rd to Semmes Rd)10, 11Design Phase7 Lincoln St Bikeways (Blossom St to Lady St)05Design Phase9 Pickens St Bikeways (Washington St to Rosewood Dr)04, 05Design Phase0 Pickens St Jikeways (Bluff Rd to Garners Ferry Rd)05, 06, 10Design Phase2 Sumter St Bikeways (Busington St to Senate St)04Design Phase3 Two Notch Rd Bikeways (Head St to Albritton Rd - previously Beltline to03Construction Phase4 Whaley St Bike Lanes (Lincoln St to Pickens St)05Design Phase	8 Calhoun St Bikeways (Wayne St to Harden St)	04	Design Phase
1 College St Bikeways (Lincoln St to Sumter St)04, 05Design Phase2 Columbiana Dr Bikeways (Lake Murray Blvd to Lexington County Line)02Design Phase3 Garners Ferry Rd Bikeways (Rosewood Dr to True St)06, 11Design Phase4 Hampton St Bikeways (Pickens St to Harden St)04Design Phase5 Huger St Bikeways (Blossom St to Gervais St)05Design Phase6 Leesburg Rd Bikeways (Garners Ferry Rd to Semmes Rd)10, 11Design Phase7 Lincoln St Bikeways (Blossom St to Lady St)05Design Phase9 Pickens St Bikeways (Washington St to Rosewood Dr)04, 05Design Phase9 Pickens St Bikeways (Buff Rd to Garners Ferry Rd)05, 06, 10Design Phase1 Rosewood Dr Bikeways (Bluff Rd to Garners Ferry Rd)05, 06, 10Design Phase2 Sumter St Bikeways (Head St to Albritton Rd - previously Beltline to03Construction Phase3 Two Notch Rd Bikeways (Head St to Pickens St)05Design Phase4 Whaley St Bike Lanes (Lincoln St to Pickens St)05Design Phase	9 Clemson Rd Bikeways (Brook Hollow Dr to Summit Pky)	08	Design Phase
2 Columbiana Dr Bikeways (Lake Murray Blvd to Lexington County Line)02Design Phase3 Garners Ferry Rd Bikeways (Rosewood Dr to True St)06, 11Design Phase4 Hampton St Bikeways (Pickens St to Harden St)04Design Phase5 Huger St Bikeways (Blossom St to Gervais St)05Design Phase6 Leesburg Rd Bikeways (Garners Ferry Rd to Semmes Rd)10, 11Design Phase7 Lincoln St Bikeways (Blossom St to Lady St)05Design Phase9 Pickens St Bikeways (Lincoln St to Marion St)04, 05Design Phase9 Pickens St Bikeways (Washington St to Rosewood Dr)04, 05Design Phase1 Rosewood Dr Bikeways (Bluff Rd to Garners Ferry Rd)05, 06, 10Design Phase2 Sumter St Bikeways (Washington St to Senate St)04Design Phase3 Two Notch Rd Bikeways (Head St to Albritton Rd - previously Beltline to03Construction Phase4 Whaley St Bike Lanes (Lincoln St to Pickens St)05Design Phase	10 Clemson Rd Bikeways (Longtown Rd to Brook Hollow Dr)	07, 08	Design Phase
3 Garners Ferry Rd Bikeways (Rosewood Dr to True St)06, 11Design Phase4 Hampton St Bikeways (Pickens St to Harden St)04Design Phase5 Huger St Bikeways (Blossom St to Gervais St)05Design Phase6 Leesburg Rd Bikeways (Garners Ferry Rd to Semmes Rd)10, 11Design Phase7 Lincoln St Bikeways (Blossom St to Lady St)05Design Phase8 Pendleton St Bikeways (Lincoln St to Marion St)04, 05Design Phase9 Pickens St Bikeways (Washington St to Rosewood Dr)04, 05Design Phase1 Rosewood Dr Bikeways (Bluff Rd to Garners Ferry Rd)05, 06, 10Design Phase2 Sumter St Bikeways (Washington St to Senate St)04Design Phase3 Two Notch Rd Bikeways (Head St to Albritton Rd - previously Beltline to03Construction Phase4 Whaley St Bike Lanes (Lincoln St to Pickens St)05Design Phase	11 College St Bikeways (Lincoln St to Sumter St)	04, 05	Design Phase
4 Hampton St Bikeways (Pickens St to Harden St)04Design Phase5 Huger St Bikeways (Blossom St to Gervais St)05Design Phase6 Leesburg Rd Bikeways (Garners Ferry Rd to Semmes Rd)10, 11Design Phase7 Lincoln St Bikeways (Blossom St to Lady St)05Design Phase8 Pendleton St Bikeways (Lincoln St to Marion St)04, 05Design Phase9 Pickens St Bikeways (Washington St to Rosewood Dr)04, 05Design Phase0 Pickens St/Washington St/Wayne St Bikeways (Hampton St (W) to Hampton St (I)04, 05Design Phase1 Rosewood Dr Bikeways (Bluff Rd to Garners Ferry Rd)05, 06, 10Design Phase2 Sumter St Bikeways (Washington St to Senate St)04Design Phase3 Two Notch Rd Bikeways (Head St to Albritton Rd - previously Beltline to03Construction Phase4 Whaley St Bike Lanes (Lincoln St to Pickens St)05Design Phase	12 Columbiana Dr Bikeways (Lake Murray Blvd to Lexington County Line)	02	Design Phase
5 Huger St Bikeways (Blossom St to Gervais St)05Design Phase6 Leesburg Rd Bikeways (Garners Ferry Rd to Semmes Rd)10, 11Design Phase7 Lincoln St Bikeways (Blossom St to Lady St)05Design Phase8 Pendleton St Bikeways (Lincoln St to Marion St)04, 05Design Phase9 Pickens St Bikeways (Washington St to Rosewood Dr)04, 05Design Phase0 Pickens St/Washington St/Wayne St Bikeways (Hampton St (W) to Hampton St (I)04, 05Design Phase1 Rosewood Dr Bikeways (Bluff Rd to Garners Ferry Rd)05, 06, 10Design Phase2 Sumter St Bikeways (Washington St to Senate St)04Design Phase3 Two Notch Rd Bikeways (Head St to Albritton Rd - previously Beltline to03Construction Phase4 Whaley St Bike Lanes (Lincoln St to Pickens St)05Design Phase	13 Garners Ferry Rd Bikeways (Rosewood Dr to True St)	06, 11	Design Phase
6 Leesburg Rd Bikeways (Garners Ferry Rd to Semmes Rd)10, 11Design Phase7 Lincoln St Bikeways (Blossom St to Lady St)05Design Phase8 Pendleton St Bikeways (Lincoln St to Marion St)04, 05Design Phase9 Pickens St Bikeways (Washington St to Rosewood Dr)04, 05Design Phase0 Pickens St/Washington St/Wayne St Bikeways (Hampton St (W) to Hampton St (I)04, 05Design Phase1 Rosewood Dr Bikeways (Bluff Rd to Garners Ferry Rd)05, 06, 10Design Phase2 Sumter St Bikeways (Washington St to Senate St)04Design Phase3 Two Notch Rd Bikeways (Head St to Albritton Rd - previously Beltline to03Construction Phase4 Whaley St Bike Lanes (Lincoln St to Pickens St)05Design Phase	14 Hampton St Bikeways (Pickens St to Harden St)	04	Design Phase
7 Lincoln St Bikeways (Blossom St to Lady St)05Design Phase8 Pendleton St Bikeways (Lincoln St to Marion St)04, 05Design Phase9 Pickens St Bikeways (Washington St to Rosewood Dr)04, 05Design Phase0 Pickens St/Washington St/Wayne St Bikeways (Hampton St (W) to Hampton St (I)04, 05Design Phase1 Rosewood Dr Bikeways (Bluff Rd to Garners Ferry Rd)05, 06, 10Design Phase2 Sumter St Bikeways (Washington St to Senate St)04Design Phase3 Two Notch Rd Bikeways (Head St to Albritton Rd - previously Beltline to03Construction Phase4 Whaley St Bike Lanes (Lincoln St to Pickens St)05Design Phase	15 Huger St Bikeways (Blossom St to Gervais St)	05	Design Phase
8 Pendleton St Bikeways (Lincoln St to Marion St)04, 05Design Phase9 Pickens St Bikeways (Washington St to Rosewood Dr)04, 05Design Phase0 Pickens St/Washington St/Wayne St Bikeways (Hampton St (W) to Hampton St (I)04, 05Design Phase1 Rosewood Dr Bikeways (Bluff Rd to Garners Ferry Rd)05, 06, 10Design Phase2 Sumter St Bikeways (Washington St to Senate St)04Design Phase3 Two Notch Rd Bikeways (Head St to Albritton Rd - previously Beltline to03Construction Phase4 Whaley St Bike Lanes (Lincoln St to Pickens St)05Design Phase	16 Leesburg Rd Bikeways (Garners Ferry Rd to Semmes Rd)	10, 11	Design Phase
9 Pickens St Bikeways (Washington St to Rosewood Dr)04, 05Design Phase0 Pickens St/Washington St/Wayne St Bikeways (Hampton St (W) to Hampton St (I)04, 05Design Phase1 Rosewood Dr Bikeways (Bluff Rd to Garners Ferry Rd)05, 06, 10Design Phase2 Sumter St Bikeways (Washington St to Senate St)04Design Phase3 Two Notch Rd Bikeways (Head St to Albritton Rd - previously Beltline to03Construction Phase4 Whaley St Bike Lanes (Lincoln St to Pickens St)05Design Phase	17 Lincoln St Bikeways (Blossom St to Lady St)	05	Design Phase
0 Pickens St/Washington St/Wayne St Bikeways (Hampton St (W) to Hampton St (I)04, 05Design Phase1 Rosewood Dr Bikeways (Bluff Rd to Garners Ferry Rd)05, 06, 10Design Phase2 Sumter St Bikeways (Washington St to Senate St)04Design Phase3 Two Notch Rd Bikeways (Head St to Albritton Rd - previously Beltline to03Construction Phase4 Whaley St Bike Lanes (Lincoln St to Pickens St)05Design Phase	18 Pendleton St Bikeways (Lincoln St to Marion St)	04, 05	Design Phase
1 Rosewood Dr Bikeways (Bluff Rd to Garners Ferry Rd)05, 06, 10Design Phase2 Sumter St Bikeways (Washington St to Senate St)04Design Phase3 Two Notch Rd Bikeways (Head St to Albritton Rd - previously Beltline to varklane)03Construction Phase4 Whaley St Bike Lanes (Lincoln St to Pickens St)05Design Phase	19 Pickens St Bikeways (Washington St to Rosewood Dr)	04, 05	Design Phase
2 Sumter St Bikeways (Washington St to Senate St)04Design Phase3 Two Notch Rd Bikeways (Head St to Albritton Rd - previously Beltline to03Construction Phasearklane)4Whaley St Bike Lanes (Lincoln St to Pickens St)05Design Phase	20 Pickens St/Washington St/Wayne St Bikeways (Hampton St (W) to Hampton St (I)	04, 05	Design Phase
3 Two Notch Rd Bikeways (Head St to Albritton Rd - previously Beltline to03Construction Phase'arklane)	21 Rosewood Dr Bikeways (Bluff Rd to Garners Ferry Rd)	05, 06, 10	Design Phase
Yarklane)O5Design Phase4 Whaley St Bike Lanes (Lincoln St to Pickens St)05Design Phase	22 Sumter St Bikeways (Washington St to Senate St)	04	Design Phase
4 Whaley St Bike Lanes (Lincoln St to Pickens St) 05 Design Phase	23 Two Notch Rd Bikeways (Head St to Albritton Rd - previously Beltline to	03	Construction Phase
	Parklane)		
5 Wheat St Bikeways (Harden St to King St) 05 Design Phase	24 Whaley St Bike Lanes (Lincoln St to Pickens St)	05	Design Phase
	25 Wheat St Bikeways (Harden St to King St)	05	Design Phase

STATUS: Coordination with the South Carolina Department of Transportation (SCDOT) and the City of Columbia to evaluate restriping and road diet plans for bike accommodations continues.



PROJECT: 232 FORT JACKSON BLVD MULTI-USE PATH (DEVINE ST. TO N. KINGS GRANT DR., PREVIOUSLY NEWELL RD) District(s): 06



SCHEDULE:

	2016	2017	2018
Design			

FUNDING:

Phase	Referendum	*2018 Q2 Estimate
Planning & Delivery		\$49,976.11
Design		\$224,199.75
Right of Way		\$51,964.61
Utilities		\$121,634.79
Construction	\$427,767.00	\$580,809.13
Total:	\$427,767.00	\$1,028,584.39

Note: Referendum amount includes Sidewalk and Bikeway project funds.

SCOPE: Scope consists of construction of a multi-use path along Fort Jackson Boulevard from Devine Street to N. Kings Grants Drive (formerly to Newell Road).

PHASE: Design Phase

STATUS: This project is on hold pending final scope determination.



PROJECT: 767 PEDESTRIAN IMPROVEMENT PROJECTS



SCOPE: The following improvements are proposed to be made to these intersections: (1) Installation of ADA compliant handicap ramps where none currently exist and replacement of existing handicap ramps which are in a state of disrepair and/or do not meet standards; (2) Installation of pedestrian signal appurtenances with push buttons; (3) Installation or replacement of detectable warning surfaces; and (4) Installation or replacement of crosswalks.

STATUS: Project will be re-advertised with an updated scope and cost estimate. Construction is anticipated to begin in 2018.

SCHEDULE:

	2016	2017	2018	2019
Design				
Utilities				
Construction				

FUNDING:

Phase	Referendum	*2018 Q2 Estimate
Planning & Delivery		\$75,893.63
Design		\$38,282.87
Right of Way		
Utilities		\$43,735.50
Construction	\$1,607,112.00	\$996,790.52
Total:	\$1,607,112.00	\$1,154,702.52

Sub-Projects	District(s)	Status
1 Assembly St and Calhoun St Pedestrian Improvements	04	Construction Phase
2 Assembly St and Gervais St Pedestrian Improvements	04, 05	Construction Phase
3 Assembly St and Laurel St Pedestrian Improvements	04	Construction Phase
4 Assembly St and Washington St Pedestrian Improvements	04, 05	Construction Phase
5 Blossom St and Saluda Ave Pedestrian Improvements	05	Construction Phase
6 Elmwood Ave and Park St Pedestrian Improvements	04	Construction Phase
7 Main St and Calhoun St Pedestrian Improvements	04	Construction Phase
8 Rosewood Dr and Beltline Blvd Pedestrian Improvements	05,06	Construction Phase
9 Rosewood Dr and Harden St Pedestrian Improvements	05	Construction Phase
10 Rosewood Dr and Holly St Pedestrian Improvements	05	Construction Phase
11 Rosewood Dr and Kilbourne Rd Pedestrian Improvements	05,06	Construction Phase
12 Rosewood Dr and Marion St Pedestrian Improvements	05,10	Construction Phase
13 Rosewood Dr and Ott Rd Pedestrian Improvements	05	Construction Phase
14 Rosewood Dr and Pickens St Pedestrian Improvements	05, 10	Construction Phase
15 Two Notch Rd and Brickyard Rd Pedestrian Improvements	08, 09	Construction Phase
16 Two Notch Rd and Maingate Dr/Windsor Lake Blvd Pedestrian Improvements	03	Construction Phase
17 Two Notch Rd and Sparkleberry Ln Pedestrian Improvements	09	Construction Phase



PROJECT: 588 DIRT ROAD PAVING PACKAGE "G"



FUNDING:

Phase	Referendum	*2018 Q2 Estimate
Planning & Delivery		
Utilities		
Construction		\$777,898.55
Total:	\$0.00	\$777,898.55

SCOPE: The work consists of complete sitework and traffic control including, but not limited to: clearing and grubbing, demolition, unclassified excavation, borrow excavation, sub-base, earth base and aggregate base courses, hot mix asphalt, pavement markings, signage, storm drainage piping and structures, grassing and erosion control measures located within Richland County.

Sub-Projects	District(s)	Status
1 Della Mae Ct Dirt Road Paving	02	Construction Phase
2 La Brew Drive	02	Construction Phase
3 London Avenue	02	Construction Phase

STATUS: County Council awarded the construction contract on July 10, 2018.



PROJECT: 719 DIRT ROAD PAVING PACKAGE "H"



FUNDING:

Phase	Referendum	*2018 Q2 Estimate
Planning & Delivery		
Utilities		
Construction		\$1,777,008.95
Total:	\$0.00	\$1,777,008.95

SCOPE: The work consists of complete sitework and traffic control including, but not limited to: clearing and grubbing, demolition, unclassified excavation, borrow excavation, sub-base, cement stabilized earth base, hot mix asphalt, pavement markings, signage, storm drainage piping and structures, grassing and erosion control measures located within Richland County.

Sub-Projects	District(s)	Status
1 Ashbury St Dirt Road Paving	07	Construction Phase
2 Minger Rd Dirt Road Paving	02	Construction Phase
3 Bluff Oaks Road	10	Construction Phase
4 W Miriam Avenue	04	Construction Phase
5 S Hask Jacobs Road	07	Construction Phase
6 Net Dean Road	02	Construction Phase
7 Sara Matthews Road	07	Construction Phase

STATUS: County Council awarded the construction contract on July 10, 2018.



PROJECT: 747 DIRT ROAD PAVING PACKAGE "I"



SCOPE: The work consists of complete sitework and traffic control including, but not limited to: clearing and grubbing, demolition, unclassified excavation, borrow excavation, sub-base, earth base and aggregate base courses, hot mix asphalt, pavement markings, signage, storm drainage piping and structures, grassing and erosion control measures located within Richland County.

Sub-Projects	District(s)	Status
1 Amick Dr	01	Construction Phase
2 Cadia Dr	03	Construction Phase
3 Hall St	03	Construction Phase
4 Julian Addy Cir	01	Construction Phase
5 Summer Haven Dr	01	Construction Phase
6 Youngs Chapel Church Rd	05	Construction Phase
7 Ehrlich St	10	Construction Phase
8 Billie Jacobs Rd	11	Construction Phase
9 Manus Rd	01	Construction Phase
10 Meadow Ln	11	Construction Phase
11 Mrs Mack's Rd	01	Construction Phase
12 SE Sedgewood Rd	11	Construction Phase

STATUS: Dirt Road Package "I" will be advertised for bids in August 2018 and construction is anticipated to begin in late 2018.



PROJECT: 596 RESURFACING PACKAGE "M"

SCOPE: Scope includes milling, full depth patching, and/or resurfacing of approximately 10.28 miles of roadway located with Richland County.

STATUS: Resurfacing of Aiken Hunt Cir., Avenel Ct., Brafield Pl., Brookline Ct., Bucktail Dr., Darcy Ct., Den Hague Ct, Doral Ct., Firestone Ct., Glen Ridge Ct., Gleneagle Cir., Glenhawk Loop, Kenmure Ct., North Crossing Ct., North Crossing Dr., Persimmon Wood Ct., Pintail Lane, Sawgrass Ct., Staffwood Dr., Tipton Cir, Toms Chase Rd., Ultra Way, and Woodlands Ridge Rd is underway. Milling and full depth patching have begun on Marway Ct., Misty Glen Ct., Riverwalk Way, Spyglass Ct., and Teal Way. The anticipated project completion is in late 2018.

SCHEDULE:	2017	2018	2019
Construction			

FUNDING:	*2018 Q2 Estimate
Planning & Delivery	\$272,356.38
Construction	\$3,257,237.26
Total:	\$3,529,593.64

Note: Referendum included \$40M for Resurfacing Program. An additional \$1.4M has been added from CTC funds.

Sub-Projects	District(s)	Sub-Projects	District(s)
1 Addy Court	07	30 Misty Glen Court	01
2 Aiken Hunt Circle	09	31 Newcourt Place	07
3 Avenel Court	09	32 North Crossing Court	09
4 Balfour Court	07	33 North Crossing Drive	09
5 Brafield Place	01, 02	34 Persimmon Wood Court	01
6 Brookline Court	09	35 Pintail Lane	09
7 Bucktail Drive	01	36 Pond Edge Lane	01
8 Chasewood Court	07	37 Racket Road	01
9 Clay Court	01	38 Riverwalk Way	01, 02
10 Clearidge Court	07	39 Ruthberry Court	07
11 Clearwell Court	07	40 Sagamare Road	07
12 Darcy Court	02	41 Sawgrass Court	09
13 Den Hague Court	09	42 Set Point Court	01
14 Deuce Court	01	43 Spyglass Court	09
15 Doral Court	09	44 Staffwood Drive	01
16 Elton Court	07	45 Stamhope Court	07
17 Fawnwood Court	07	46 Teal Way	09
18 Firestone Court	09	47 Tennis Court	01
19 Forty Love Point	01	48 Tillbury Drive	07
20 Glen Ridge Court	01	49 Tipton Circle	01
21 Gleneagle Circle	01	50 Toms Chase Road	09
22 Glenhawk Loop	01	51 Torwood Drive	07
23 Green Rose Road	07	52 Touchfield Court	07
24 Kenmure Court	09	53 Ultra Way	01
25 Lancer Court	07	54 Willowood Parkway	01
26 Lionburg Court	07	55 Windward Court	07
27 Marway Court	01	56 Woodlands Ridge Road	09
28 Match Point Drive	01	57 Yorkton Court	07
29 Meadow Creek	07		

PROJECT: 764 RESURFACING PACKAGE "O"



FUNDING:

Phase	Referendum	*2018 Q2 Estimate
Construction		\$1,333,461.71
Total:	\$0.00	\$1,333,461.71

SCOPE: Scope includes milling, full depth patching, and/or resurfacing of approximately 4.97 miles of roadway located with Richland County.

Sub-Projects	District(s)	Sub-Projects	District(s)
1 Baying Hound Way	09	21 Pembury Court	07
2 Berry Ridge Court	08	22 Portchester Court	07
3 Brook Hollow Drive	08	23 Radcot Court	08
4 Carty Drive	07	24 Salusbury Lane	08
5 Charring Drive	07	25 Sly Fox Run	09
6 Coland Court	07	26 Springtree Road	07
7 Fair Oaks Drive	07	27 Sprucewood Lane	07
8 Fenwick Court	08	28 Staffort Court	10
9 Firebrick Lane	10	29 Summer Vale Drive	07
10 Fonthill Court	09	30 Surrey Lane	08
11 Gateway Corporate Blvd	07	31 Sutter Mills Court	10
12 Gyle Court	07	32 Twin Eagles Drive	07
13 Harwell Drive	09	33 Ventura Court	08
14 Joye Circle	08	34 Ward Court	03
15 Larry Court	07	35 Wheatridge Court	08
16 Loblolly Drive	07	36 Whiteoak Ridge Lane	07
17 Lost Trees Court	08	37 Whitfield Court	07
18 Maple Ridge Road	07	38 Winding Creek Lane	08
19 Muirfield Court West	09	39 Woodlands Ridge Lane	09
20 Oak Forest Circle	07		

STATUS: County Council awarded the construction contract on July 10, 2018.



PROJECT: 765 RESURFACING PACKAGE "P"

SCOPE: Scope includes milling, full depth patching, and/or resurfacing of roadway located with Richland County.

Sub-Projects

1 Anna B Lane - District(s) 01	28 Gowham Court - District(s) 01	55 Warly Court - District(s) 07
2 Arborgate Court - District(s) 02	29 Gratham Circle - District(s) 01	56 Wheatstone - District(s) 08
3 Arborland Court - District(s) 02	30 Grayside Road - District(s) 01	
4 Ashleys Place - District(s) 11	31 Grey Oak Lane - District(s) 02	1 Billsdale Ct - District(s) 01
5 Azalea Circle - District(s) 02	32 Greys Court - District(s) 11	2 Billsdale Rd - District(s) 01
6 Ballentine Point Road - District(s) 01	33 Hawks Ridge Lane - District(s) 01	3 Bradford Ln - District(s) 09
7 Battery Road - District(s) 01	34 Jadetree Court - District(s) 11	4 Chadford Rd - District(s) 01
8 Bedford Way - District(s) 11	35 Key Road - District(s) 10	5 Crossthorn Rd - District(s) 01
9 Bent Oak Court - District(s) 07	36 Kristyben Court - District(s) 01	6 Dowgate HI - District(s) 08
10 Berkeley Forest Road - District(s) 11	37 Lely Court - District(s) 01	7 Falmouth Rise Rd - District 08
11 Birchbark Court - District(s) 08	38 Maid Lynn Court - District(s) 01	8 Hampstead Ct - District(s) 08
12 Blackburn Road East - District(s) 01	39 North Palace Court - District(s) 02	9 Ixworth Grn - District(s) 08
13 Blue Bird Trail - District(s) 01	40 Oak Knoll Drive - District(s) 02	10 Lambeth Walk - District(s) 08
14 Bonbon Lane - District(s) 07	41 Oakleaf Circle - District(s) 02	11 Lyne Cove Ct District(s) 01
15 Boulters Lock Road - District(s) 01	42 Old Garners Ferry Road - District(s) 11	12 Newgate End - District(s) 08
16 Bronlow Drive - District(s) 01	43 Old Tree Court - District(s) 02	13 Oak Hampton Rd - District 01
17 Brook Hollow Drive - District(s) 08	44 Padgett Woods Blvd - District(s) 11	14 Polo Ridge Cr- District(s) 08,09
18 Carolee Court - District(s) 01	45 Penningail Court - District(s) 01	15 Rainsborough Way- District 08
19 Cavendish Court - District(s) 01	46 Raintree Drive - District(s) 01	16 Ramsbury Ct - District(s) 01
20 Clouser Drive - District(s) 01	47 Ramblewood Drive - District(s) 11	17 S Brick Rd - District(s) 08
21 Craven Arms Court - District(s) 01	48 Regents Court - District(s) 11	18 Trinity Three Cir - District(s) 01
22 Evelyn Court - District(s) 02	49 Ridgetop Court - District(s) 09	19 Trinity Three Ct - District(s) 01
23 Exton Shore Drive - District(s) 11	50 Riverwalk Court - District(s) 02	20 Trinity Three Rd - District(s) 01
24 Falbrook Court - District(s) 01	51 Southhampton Drive - District(s) 01	21 Upton Grey Ct - District(s) 01
25 Fincastle Avenue - District(s) 10	52 Spring Hope Road - District(s) 10	22 Upton Grey Rd - District(s) 01
26 Garland Street - District(s) 10	53 Sugar Pine Court - District(s) 09	23 Wells Garden Ct - District(s) 01
27 Gidding Court - District(s) 01	54 Sutton Way - District(s) 01	24 Westport Dr - District(s) 09

STATUS: Bids were received on July 11, 2018 and are being evaluated.



PROJECT: 658 TRANSPORTATION IMPROVEMENT CONTRACT 1



SCOPE: The Transportation Improvement Contract 1 includes Resurfacing, Dirt Road Paving and Sidewalk projects. Resurfacing scope: milling, full depth cement stabilization, and/or resurfacing of 23 roads. Sidewalk scope: installation of a 5-foot-wide concrete sidewalk along Capers Avenue. Dirt Roads scope: asphalt paving of 16 dirt roads.

FUNDING:

Phase	*2018 Q1 Estimate
Planning & Delivery	\$440,000.00
Utilities	\$124,000.00
Construction	\$6,679,245.33
Total:	\$7,243,245.33

Note: Referendum included \$40M for Resurfacing Program, \$45M for Dirt Road Program, and \$95K for Capers Sidewalk. An additional \$1.4M was added to Resurfacing Program from CTC funds.

SCHEDULE:	2017	2018	2019
Construction			

STATUS: Fifteen of the sixteen Dirt Roads have been paved to-date. Paving of Westchester Avenue will complete the Dirt Road portion of the contract. Construction and full depth patching of the Resurfacing roads continues. Capers Avenue Sidewalk is complete.

Sub-Projects	District(s)	Sub-Projects	District(s)
1 Arborgate Circle Resurfacing	02	1 Amenity Ct Dirt Road Paving	01
2 Beatty Downs Road	02	2 Archer Ave Dirt Road Paving	09
3 Bentwood Court Resurfacing	09	3 Cabin Cove Rd Dirt Road Paving	01
4 Calico Circle Resurfacing	02	4 Deloach Dr Dirt Road Paving	11
5 Calico Lane Resurfacing	02	5 Hattie Rd Dirt Road Paving	07
6 Cedar Lake Road Resurfacing	07	6 Jeter St Dirt Road Paving	07
7 Cooper Road Resurfacing	02	7 Miller Rd Dirt Road Paving	01
8 Frontier Road Resurfacing	02	8 Nassau Dr Dirt Road Paving	09
9 Gatlin Court Resurfacing	11	9 Normandy Rd Dirt Road Paving	05
10 Gatlin Drive Resurfacing	11	10 Paul Rd Dirt Road Paving	02
11 Harwood Drive Resurfacing	11	11 Pringle Rd Dirt Road Paving	11
12 Hickory Ridge Drive	10	12 Robert James Rd Dirt Road	10
13 Irish Court Resurfacing	07	13 Shady Grove Church Rd Dirt	01
14 Montreat Court Resurfacing	11	14 Tuck Ct Dirt Road Paving	09
15 Old Well Road Resurfacing	01	15 Tucker Town Ct Dirt Road	10
16 Padgett Road Resurfacing	11	16 Westchester Ave Dirt Road	09
17 Parkingson Drive Resurfacing	03		
18 Powers Court Resurfacing	11	1 Capers Avenue Sidewalk	05
19 Sherry Court Resurfacing	03		
20 Stoopwood Court	02		
21 Summit Parkway Resurfacing	08		
22 W Ashford Court Resurfacing	01		
23 W Ashford Way Resurfacing	01		

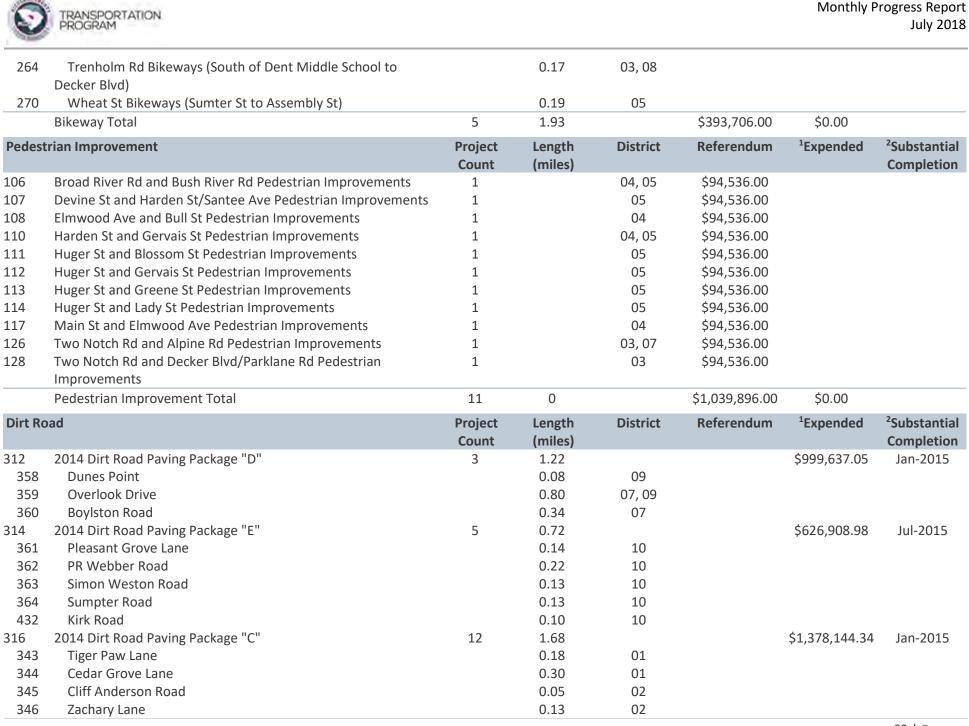


COMPLETED PROJECTS

Widen	ing	Project Count	Length (miles)	District	Referendum	¹ Expended	² Substantial Completion
425	Bluff Rd Widening Phase 1	1	0.50	10		\$9,344,883.20	Aug-2017
	Widening Total	1	0.50		\$0.00	\$9,344,883.20	
Interse	ction	Project Count	Length (miles)	District	Referendum	¹ Expended	² Substantial Completion
292	Broad River Rd. and Rushmore Rd. Intersection	1		02	\$3,700,000.00	\$1,212,667.04	Jul-2016
294	Clemson Rd. and Rhame Rd./North Springs Rd. Intersection	1		08, 09		\$3,500,642.08	Aug-2017
296	Farrow Rd. and Pisgah Church Rd. Intersection	1		07		\$1,692,298.95	Jul-2018
299	Kennerly Rd. and Coogler Rd./Steeple Ridge Rd. Intersection	1		01		\$2,497,166.38	Dec-2016
302	North Springs Rd. and Risdon Way Intersection	1		08, 09		\$1,833,699.34	Dec-2016
304	Summit Pkwy and Summit Ridge Dr Intersection	1		08, 09	\$500,000.00		Jul-2016
305	Wilson Blvd. and Killian Rd. Intersection	1		07	\$2,600,000.00	\$404.80	
306	Wilson Blvd. and Pisgah Church Rd. Intersection	1		07	\$3,600,000.00	\$404.81	
	Intersection Total	8	0		\$21,200,000.00	\$12,126,889.03	
Special		Project Count	Length (miles)	District	Referendum	¹ Expended	² Substantial Completion
289	Riverbanks Zoo Transportation-Related Projects 1	1		05	\$4,000,000.00	\$3,345,525.21	Aug-2016
	Special Total	1	0		\$4,000,000.00	\$3,345,525.21	
Innovis	sta	Project Count	Length (miles)	District	Referendum	¹ Expended	² Substantial Completion
319	Innovista Transportation Related Projects 1 - Greene Street Phase 1	1	0.70	05	\$19,000,000.00	\$18,249,133.03	Dec-2016
	Innovista Total	1	0.70		\$19,000,000.00	\$18,249,133.03	
Green	way	Project Count	Length (miles)	District	Referendum	¹ Expended	² Substantial Completion
139	Lincoln Tunnel Greenway	1	0.60	04, 05	\$892,739.00	\$1,547,941.04	Jul-2016
	Greenway Total	1	0.60		\$892,739.00	\$1,547,941.04	
Sidewa	lk	Project Count	Length (miles)	District	Referendum	¹ Expended	² Substantial Completion
413	2015 Sidewalk Package "S1"	2	0.24		\$452,391.00	\$145,244.75	May-2016
194	Wildwood Ave Sidewalk (Monticello Rd to Ridgewood Ave)		0.14	04			
196	Windover St Sidewalk (Two Notch Rd to Belvedere Dr)		0.10	03			



414	2015 Sidewalk Package "S2"	2	0.14		\$284,038.00	\$196,980.59	Aug-2016
175	Mildred Ave Sidewalk (Westwood Ave to Duke Ave)		0.08	04			-
174	Maple St Sidewalk (Kirby St to Gervais St)		0.06	06			
415	2015 Sidewalk Package "S3"	2	0.43		\$1,166,827.00	\$314,670.33	Jul-2017
166	Jefferson St Sidewalk (Bull St to Marion St)		0.13	04			
160	Franklin St Sidewalk (Bull St to N. Main St)		0.30	04			
420	Previously Completed Sidewalk Projects	15	4.63		\$4,840,750.00		
162	Gervais St Sidewalk (Gist St to Huger St)		0.19	05			
179	Pinehurst Sidewalk (Harrison Road to Forest Drive)		0.70	03			
192	Veterans Sidewalk (Garners Ferry Rd to Wormwood Dr)		0.34	11			
191	Veterans Sidewalk (Coachmaker Road to Coatsdale Road)		0.06	06, 11			
193	Wayne St Sidewalk (Calhoun St to Laurel St)		0.20	04, 05			
172	Lyon St Sidewalk (Gervais St to Washington St)		0.21	05			
170	Lincoln St Sidewalk (Heyward St to Whaley St)		0.11	05			
168	Laurel St Sidewalk (Gadsden St to Pulaski St)		0.20	04, 05			
161	Gervais St Sidewalk (450' west of Gist St to Gist St)		0.05	05			
148	Blossom St Sidewalk (Williams St to Huger St)		0.10	05			
149	Blythewood Rd Sidewalk (I-77 to Main St)		0.54	02			
151	Broad River Rd Sidewalk (Greystone Blvd to Broad River		0.48	04, 05			
	Bridge)						
154	Calhoun St Sidewalk (Gadsden St to Wayne St)		0.10	04			
157	Colonial Dr Sidewalk (Harden St to Academy St)		0.37	04			
158	Columbiana Dr Sidewalk (Lexington County Line to Lake		0.98	02			
	Murray Blvd)						
441	2015 Sidewalk Package "S4"	1	0.16		\$280,896.00	\$98,513.37	Aug-2016
195	Wiley St Sidewalk (Superior St to Edisto Ave)		0.16	10			
442	Sidewalk Package "S5"	1	0.26		\$476,230.00	\$134,241.25	Mar-2017
184	Senate St Sidewalk (Gladden St to Kings St)		0.26	05,06			
	Sidewalk Total	23	5.86		\$7,501,132.00	\$889,650.29	
Bikewa	ау	Project	Length	District	Referendum	¹ Expended	² Substantial
		Count	(miles)				Completion
421	Previously Completed Bikeway Projects	5	1.93		\$393,706.00		
206	Blossom St Bikeways (Williams St to Huger St)		0.10	05			
238	Greene St Bikeways (Assembly St to 350' west of Lincoln St)		0.27	05			
250	Main St Bikeways (Elmwood Ave to Sunset Dr)		1.20	04			





347 Winterwood Court 0.25 02		
348Annie Entzminger Court0.1302		
349 Christy Creek Court 0.15 11		
350 Cheek Street 0.07 09		
351 Clayton Street 0.14 09		
352 Griggs Street 0.07 09		
353 Polk Street 0.07 09		
354 Sarah Road 0.14 09		
355 Alley Road (removed) 01		
356 Jim Eleazer Road (removed) 01		
357 Cherry Lane (removed) 11		
317 2014 Dirt Road Paving Package "B" 10 2.51 5	\$1,192,901.01	Nov-2014
333 Ethels Avenue 0.20 07		
334 Harold Street 0.26 07		
335 India Street 0.25 07		
336 Pilgrim Road 0.47 07		
337 Peafowl Road 0.19 07		
338Prestley Drive0.2407		
339 Tammy Drive 0.09 07		
340 Ted Street 0.17 07		
341Townsend Street0.0407		
342William Duffie Road0.6007		
431 2015 Dirt Road Paving Package "F" (Jouster St.) 1 0.12	\$170,667.37	Jun-2016
795 Jouster St 0.12 09		
Dirt Road Total 31 6.25 \$0.00 \$	\$4,368,258.75	
Resurfacing Project Length District Referendum	¹ Expended	² Substantial
Count (miles)		Completion
	\$1,402,647.11	Jun-2015
365South Royal Tower Drive0.2701		
366 Muskrat Run 0.52 01		
367 Silver Fox Lane 0.64 01		
368 Cheryse Court 0.16 01		
369Murray Point Lane0.1401		
370Brookview Lane0.2001		
371 St. Albans Road 0.60 01		
372 St. Stephens East 0.05 01		



373	St. Stephens West		0.06	01		
374	Concord Place Road		0.76	01		
375	Sweet Thorne Road		1.06	01		
376	Market Hall Court		0.08	01		
377	Chelveston Drive		0.11	02		
378	Southern Drive		0.18	10		
315	2014 Resurfacing Package "B"	16	6.10		\$1,704,584.02	Jun-2015
379	Windmill Orchard Road		0.19	09		
380	Windridge Road		0.19	09		
381	Harvest Hill Avenue		0.07	10		
382	Harrington Drive		0.44	08		
383	Splendora Drive		0.13	08		
384	Arcola Drive		0.56	08		
385	Inway Drive		0.43	08		
386	Constable Lane		0.08	08		
387	Hibernia Street		0.07	08		
388	Wotan Road		1.24	09		
389	American Italian Way		0.85	10		
390	Quaker Road		0.24	10		
391	Sagemont Drive		0.46	10		
392	Beaver Dam Road		0.73	09		
437	Roundtree Road		0.40	07		
587	Valhalla Court		0.02	09		
320	2014 Resurfacing Package "C"	15	2.36		\$1,523,708.85	Dec-2015
393	Trader Mill Road		0.43	07		
394	Great North Road		0.71	07		
395	Firebridge Road		0.21	07		
396	Gale River Road		0.14	07		
397	Finn Court		0.04	07		
398	Claey Court		0.02	07		
399	Great North Court		0.02	07		
400	King Maker Court		0.06	07		
401	Baker House Road		0.17	07		
402	Halton Court		0.11	07		
403	South Shields Road		0.20	07		
404	Blakesmoor Road		0.17	07		



405	Calley Court		0.03	07		
406	Tweed Court		0.02	07		
407	Baker House Court		0.03	07		
408	Pavement Management System	1		01, 02, 03, 04,	\$473,079.92	Jul-2015
				05, 06, 07, 08,		
				09, 10, 11		
586	2016 Resurfacing Package "H"	115	19.96		\$5,482,213.20	Nov-2017
546	Pioneers Point Court		0.09	02		
556	Sheridan Drive		0.34	08		
557	Shetford Road		0.25	01		
547	Pond Ridge Road E		0.21	09		
548	Ralph Court		0.07	07		
549	Roxann Drive		0.05	03		
550	Runneymede Court		0.03	09		
552	Saddleback Ledge Court		0.09	02		
553	Saddletrail Road		0.32	07		
551	Runneymede Drive		0.07	09		
555	Settlers Way		0.10	02		
558	Smithfield Road		0.23	03		
559	Split Rock Court		0.08	02		
560	Springwoods Lake Drive		0.17	07		
561	Springwoods Lake Point		0.14	07		
562	Stanford Ridge Court		0.07	01		
563	Stockport Road		0.16	07		
564	Surfwood Drive		0.24	10		
565	Sweet Thorne Circle		0.48	01		
566	Sweet Thorne Court		0.09	01		
567	Tea Rose Court		0.06	08		
568	Thornfield Court		0.03	07		
569	Thornfield Road		0.35	07		
570	Thornridge Road		0.06	09		
571	Timber Knoll Drive		0.40	01		
572	Tomafield Court		0.04	07		
573	Valley End Court		0.03	07		
574	Wallbrook Court		0.06	01		
576	Wayland Court		0.05	09		



579	Willow Bend Court	0.03	09
575	Watts Lane	0.23	07
577	Whiteoak Ridge Road	0.17	07
578	Wildewood Club Court	0.11	09
580	Winslow Court	0.16	07
581	Winslow Way	0.79	07
582	Woodshore Circle	0.06	08
583	Woodshore Court	0.04	08
584	Woodshore Drive	0.41	08
472	Baldur Court	0.10	09
473	Beckton Court	0.07	07
540	Oakleaf Road	0.24	08
541	Odin Court	0.05	09
542	Ola Street	0.05	07
543	Ouida Street	0.10	03
544	Paddock Place	0.03	09
545	Penelope Lane	0.12	07
515	Lee Hills Drive	0.29	11
516	Leila Lane	0.11	07
517	Lindevon Lane	0.07	07
518	Locklier Road	0.17	07
519	Lowescroft Circle	0.15	01
520	Midgard Court	0.02	09
521	Millhouse Circle	0.02	07
522	Millhouse Court	0.16	07
523	Millstone Court	0.09	07
525	Millwood Drive	0.62	11
526	Moss Field Court	0.03	07
527	Moss Field Road	0.23	07
528	Mountain Laurel Court	0.13	08
529	Mountain Laurel Lane.	0.16	08
530	N Cross Court	0.04	08
531	N Donar Court	0.05	09
532	N Donar Drive	0.96	09
533	N Highland Forest Drive	0.47	07
534	Newworth Court	0.08	07



535	Northbrown Court	0.03	10
536	Northbrown Road	0.09	10
537	Northfield Court	0.07	07
539	Oak Brook Drive	0.66	09
487	Cowdray Park	0.20	09
488	Craigwood Drive	0.42	09
489	Cranley Court	0.02	07
490	Cranley Road	0.25	07
491	Creekfield Court	0.06	07
492	Crown Point Court	0.12	02
493	Denbeck Road	0.24	01
494	Doncaster Drive	0.56	01
495	Durham Creek Court	0.14	07
496	Esther Circle	0.02	07
497	Fairfield Park Road	0.09	07
498	Finley Road	0.21	07
499	Flagbury Road	0.06	01
500	Fontaine Center Drive	0.30	03
501	Foxwood Knl	0.08	09
502	Freya Court	0.03	09
504	Green Springs Circle	0.04	08
503	Green Rose Road	0.12	07
505	Green Springs Court	0.18	08
506	Grinders Mill Road	0.25	07
507	Gristmill Court	0.09	07
508	Halling Court	0.04	09
509	Halling Drive	0.34	09
510	Hamilton Drive	0.36	07
524	Millwood Court	0.08	11
538	Oak Brook Court	0.04	09
554	Saint Albans Court	0.07	01
511	Hexham Circle	0.17	01
512	Hurlingham Drive	0.16	09
513	Kelly Court	0.04	07
514	Lansing Circle	0.26	07
470	Abberton Court	0.04	07



471	Ashbourne Road		0.17	01		
474	Brookwood Drive		0.40	10		
475	Business Park Boulevard		0.37	07		
476	Camino Court		0.08	10		
477	Cape Lookout Court		0.08	02		
479	Chanwood Drive		0.44	11		
482	Chukker Hill Court		0.02	09		
478	Chanwood Court		0.27	11		
480	Charles Towne Court		0.36	11		
481	Chimneyridge Drive		0.17	10		
483	Cockspur Road		0.22	01		
484	Columbia Ave		0.21	02		
485	Commerce Drive NE		0.24	03		
486	Corby Court		0.03	07		
597	Resurfacing Package "I"	9	1.73		\$944,031.91	Nov-2017
469	Wychwood Road		0.36	01		
468	Wells Point Drive		0.19	01		
465	Shell Cracker Court		0.04	01		
452	Hayburg Drive		0.14	01		
453	Headwater Circle		0.27	01		
444	Brickling Road		0.46	01		
446	Cotswold Court		0.04	01		
447	Cove Court		0.07	01		
448	Cove View Drive		0.16	01		
598	Resurfacing Package "J"	8	1.04		\$508,228.68	Nov-2017
464	Plover Court		0.07	02		
467	Swallow Court		0.07	02		
460	Merganser Court		0.05	02		
463	Peregrine Court		0.06	02		
454	Heron Court		0.01	02		
455	Heron Drive		0.62	02		
449	Egret Court		0.06	02		
443	Avocet Court		0.10	02		
599	Resurfacing Package "K"	8	0.98		\$511,220.86	Nov-2017
466	Silver Oak Circle		0.02	07		
450	Golden Court		0.02	07		



451	Golden Oak Circle		0.03	07		
456	Leaf Circle		0.04	07		
459	Meadowlake Drive		0.65	07		
457	Lincolnshire Boulevard		0.12	07		
458	Lincolnshire Court		0.07	07		
462	Oak Timber Circle		0.03	07		
	Resurfacing Total	186	37.00		\$0.00	\$12,549,714.55
Program	n Summary	Project	Length		Referendum	¹ Expended
		Count	(miles)			
	Completed Projects	268	52.84		\$54 <i>,</i> 027 <i>,</i> 473.00) \$62,421,995.10

¹"Expended" amounts are expenditures to date and may not indicate final cost at project close-out. ²The contractor may continue to finalize minor project details beyond the date of substantial completion.



RIGHT-OF-WAY ACQUISITION SUMMARY

				Tracts	Condem-		
Project		Total Tracts	Offers Made	Acquired	nations	Relocations	% Complete
Widening							
271	Atlas Rd Widening	147	110	147	30	0	99%
425	Bluff Rd Widening Phase 1	12	9	8	4	0	100%
276	Clemson Rd Widening	27	25	25	2	0	100%
280	North Main Street (Phases IA2 & III; II & IV) Widening	97	69	76	20	1	100%
Intersectio	n						
297	Garners Ferry Rd. and Harmon Rd. Intersection	4	2	0	0	0	0%
301	N. Spring/Harrington Rd Intersection	11	0	0	0	0	0%
303	Screaming Eagle Rd. and Percival Rd. Intersection	5	2	4	0	0	80%
Special							
290	Shop Road Extension Phase 1	10	8	9	1	0	100%
Innovista							
321	Innovista Transportation Related Projects 2 - Greene Street Phase 2	21	6	11	0	1	52%
Neighborh	ood Improvement						
318	Southeast Richland Neighborhood Improvements	19	18	19	0	0	100%
Greenway							
144	Three Rivers Greenway Extension Ph. 1	1	1	1	0	0	100%
Sidewalk							
167	Koon Road & Farmview Street Sidewalk Projects	2	0	2	0	0	100%
164	Harrison Road Sidewalk (Two Notch Rd. to Forest Dr.)	20	14	20	0	0	100%
180	Polo Rd Sidewalk (Mallet Hill Rd. to Alpine Rd.)	7	7	0	0	0	0%
595	Two Notch Road Sidewalk (Lionsgate to Pine Springs)	5	0	5	0	0	100%
595	Clemson Road Sidewalk (Frontage Rd. to Percival Rd.)	1	0	1	0	0	100%
	Total	389	271	328	57	2	



CONSTRUCTION PROCUREMENT SUMMARY

Project Name	Project Type	Procurement Advertisement Date	Contractor	ontract Amount (includes change orders)	Notice-to- Proceed Date	Construction Status
¹ 2014 Dirt Road Paving Package "A"	Dirt Road	13-Mar-2014	-	-	-	No Award
¹ 2014 Dirt Road Paving Package "B"	Dirt Road	31-Mar-2014	Lane Construction	\$ 1,174,078.40	10-Jun-2014	Complete
¹ 2014 Dirt Road Paving Package "C"	Dirt Road	1-May-2014	Eagle Construction	\$ 1,079,265.46	27-Jun-2014	Complete
¹ 2014 Dirt Road Paving Package "D"	Dirt Road	19-Jun-2014	Lane Construction	\$ 760,547.74	13-Aug-2014	Complete
2014 Dirt Road Paving Package "E"	Dirt Road	2-Oct-2014	C.R. Jackson, Inc.	\$ 494,521.47	22-Jan-2015	Complete
2014 Resurfacing Package "A"	Resurfacing	23-Oct-2014	Sloan Construction Company	\$ 966,171.65	23-Feb-2015	Complete
2014 Resurfacing Package "B"	Resurfacing	23-Oct-2014	Sloan Construction Company	\$ 1,204,393.90	12-Mar-2015	Complete
2014 Resurfacing Package "C"	Resurfacing	18-Dec-2014	Carolina Bridge Company, Inc.	\$ 1,182,876.63	1-Jun-2015	Complete
Innovista - Greene Street Ph 1	Special	18-Dec-2014	LAD Corp.	\$ 13,014,182.98	11-May-2015	Complete
Broad River Rd. and Rushmore Rd. Intersection	Intersection	8-May-2015	C.R. Jackson, Inc.	\$ 879,200.00	28-Sep-2015	Complete
Clemson Rd./Rhame Rd./North Springs Rd. Intersection	Intersection	8-May-2015	C.R. Jackson, Inc.	\$ 2,660,860.00	28-Sep-2015	Complete
Farrow Rd. and Pisgah Church Rd. Intersection	Intersection	8-May-2015	C.R. Jackson, Inc.	\$ 1,469,740.00	28-Sep-2015	Complete
Kennerly Rd./Coogler Rd./Steeple Ridge Rd. Intersection	Intersection	8-May-2015	C.R. Jackson, Inc.	\$ 1,971,536.50	28-Sep-2015	Complete
North Springs Rd. and Risdon Way Intersection	Intersection	8-May-2015	C.R. Jackson, Inc.	\$ 1,370,700.00	28-Sep-2015	Complete
Summit Pkwy and Summit Ridge Dr Intersection	Intersection	8-May-2015	C.R. Jackson, Inc.	\$ 1,049,104.94	28-Sep-2015	Complete
Lincoln Tunnel Greenway	Greenway	31-Jul-2015	AOS Specialty Contractors, Inc.	\$ 1,177,129.96	23-Nov-2015	Complete
2015 Dirt Road Paving Package "F" (Jouster St.)	Dirt Road	21-Oct-2015	Armstrong Contractors, LLC	\$ 127,504.15	21-Mar-2016	Complete
2015 Sidewalk Package "S1"	Sidewalk	23-Oct-2015	Armstrong Contractors, LLC	\$ 98,548.72	29-Feb-2016	Complete
2015 Sidewalk Package "S2"	Sidewalk	18-Nov-2015	CBD Inc.	\$ 148,257.31	28-Apr-2016	Complete
2016 Resurfacing Package "D"	Resurfacing	18-Nov-2015	-	-	-	No Award
2015 Sidewalk Package "S4"	Sidewalk	15-Dec-2015	Orion Construction Co.	\$ 69,797.69	2-May-2016	Complete
2016 Resurfacing Package "E"	Resurfacing	22-Jan-2016	-	-	-	No Award
2016 Resurfacing Package "F"	Resurfacing	22-Jan-2016	-	-	-	No Award
2016 Resurfacing Package "G"	Resurfacing	1-Mar-2016	-	-	-	No Award
2016 Resurfacing Package "H"	Resurfacing	1-Mar-2016	Lane Construction	\$ 5,606,237.69	13-Oct-2016	Complete
² Riverbanks Zoo Transportation-Related Projects 1	Special	-	Rodgers Builders, Inc.	\$ 2,976,495.00	-	Complete
³ Hardscrabble Road Widening	Widening		Palmetto Corporation	\$ 29,860,800.00	-	Underway
North Main Street Widening	Widening	3-Jun-2016	-	-	-	No Award
Sidewalk Package "S5"	Sidewalk	19-Jul-2016	Armstrong Contractors, LLC	\$ 104,789.76	16-Jan-2017	Complete
Shop Road Extension Phase 1	Special	20-Jul-2016	McClam and Associates	\$ 24,981,713.95	12-Feb-2017	Underway
Bluff Road Widening Phase 1	Widening	8-Aug-2016	Cherokee, Inc.	\$ 5,594,406.93	5-Dec-2016	Complete
Sidewalk Package "S3"	Sidewalk	15-Aug-2016	Orion Construction Co.	\$ 252,931.80	30-Jan-2017	Complete
North Main Street Widening (re-advertise)	Widening	26-Sep-2016	L-J Incorporated	\$ 36,772,698.57	9-Feb-2017	Underway
	_		· ·			



Project Name	Project Type	Procurement Advertisement Date	Contractor	Cont	ract Amount (includes change orders)	Notice-to- Proceed Date	Construction Status
Three Rivers Greenway	Greenway	13-Jan-2017	AOS Specialty Contractors, Inc.	\$	6,088,881.00	24-Jul-2017	Underway
Resurfacing Package I	Resurfacing	8-Feb-2017	LCI-Lineberger Construction Inc.	\$	855,329.74	31-Jul-2017	Complete
Resurfacing Package J	Resurfacing	8-Feb-2017	LCI-Lineberger Construction Inc.	\$	452,081.83	31-Jul-2017	Complete
Resurfacing Package K	Resurfacing	8-Feb-2017	LCI-Lineberger Construction Inc.	\$	460,472.72	31-Jul-2017	Complete
Resurfacing Package L	Resurfacing	8-Feb-2017	-		-	-	No Award
Resurfacing Package M	Resurfacing	15-Feb-2017	C.R. Jackson, Inc.	\$	2,745,111.60	24-Jul-2017	Underway
Transportation Improvement Contract 1	Multi	5-May-2017	Palmetto Corporation	\$	5,762,753.75	28-Aug-2017	Underway
Sidewalk Package "S7"	Sidewalk	13-Oct-2017	AOS Specialties, Inc.	\$	166,562.50	15-Jun-2018	Underway
Resurfacing Package "N"	Resurfacing	14-Nov-2017	-		-	-	No Award
Candlewood Neighborhood Improvements Ph. 2	Neighborhood	15-Dec-2017	AOS Specialties, Inc.	\$	399,662.00	15-Jun-2018	Underway
Pedestrian Intersection Improvements Projects	Ped	11-Apr-2018	-		-	-	No Award
Sidewalk Package "S6"	Sidewalk	11-Apr-2018	Armstrong Contractors, LLC	\$	589,675.50	Pending	Pending
Dirt Road Package "H"	Dirt Road	18-Apr-2018	McClam and Associates	\$	1,518,811.07	Pending	Pending
Dirt Road Package "G"	Dirt Road	19-Apr-2018	McClam and Associates	\$	664,870.55	Pending	Pending
Sidewalk Package "S8"	Sidewalk	9-May-2018	Corley Construction	\$	92,847.00	Pending	Pending
Resurfacing Package "O"	Resurfacing	11-May-2018	C.R. Jackson, Inc.	\$	1,139,710.86	Pending	Pending
Resurfacing Package "P"	Resurfacing	4-Jun-2018	Pending		Pending	Pending	Pending
Total Contract To-Date				\$	\$157,985,261.32		

¹ Project procured by Richland County.

² Project procured and managed by Riverbanks Zoo. Value in Contract Amount column is Richland Penny funding commitment to-date.

³ Project procured and managed by South Carolina Department of Transportation (SCDOT). Value in Contract Amount column is Richland Penny funding commitment to-date.