

RICHLAND COUNTY TRANSPORTATION PENNY PROGRAM Monthly Progress Report



Utility relocations - Hardscrabble Road Widening project.



Paving operations continue on the Shop Road Extension Phase 1 project.



Storm drainage installation.

November 2018



TABLE OF CONTENTS

Atlas Rd Widening 7 Bluff Road Phase 2 Improvements. 8 Blythewood Rd Widening (Srup Mill Road to I-77) 9 Blythewood Rd Widening 10 Broad River Rd Widening 11 Clemson Rd Widening 11 Clemson Rd Widening 12 Hardscrabble Rd Widening 13 Lower Richland Blvd Widening (Rabbit Run Rd to Garners Ferry Rd) 14 North Main Street (Phases IA2 & III; I & IV) Widening 15 Pineview Rd Improvements 16 Polo Rd Widening 17 Shop Rd Widening 18 Spears Creek Church Rd Widening 19 Intersection 20 Bull St. and Elmwood Ave. Intersection 21 Garners Ferry Rd. and Harrington Rd. Intersection 22 North Springs Rd. and Harrington Rd. Intersection 24 Special 25 Shop Road Extension Phase 2 26 Innovista Transportation Related Projects 2 - Greene Street Phase 2 27 Neighborhood Improvements 28 Broad River Corridor Neighborhood Improvements 30 Crane Creek Neighborhood Improvements 33	Program (Overview and Program Management Activities) ACTIVE PROJECTS	3
Bluff Road Phase 2 Improvements. 8 Blythewood Road Area Improvements. 10 Broad River Rd Widening (Syrup Mill Road to I-77) 9 Blythewood Road Area Improvements. 10 Broad River Rd Widening 11 Clemson Rd Widening (Rabbit Run Rd to Garners Ferry Rd) 14 North Main Street (Phases IA2 & III; II & IV) Widening. 15 Pineview Rd Improvements. 16 Polo Rd Widening. 17 Spears Creek Church Rd Widening 19 Intersection 20 Bull St. and Elmwood Ave. Intersection. 20 Clemson Rd. and Sparkleberry Ln. (to Mallet Hill Rd.) Intersection 21 Garners Ferry Rd. and Harrington Rd. Intersection. 22 North Springs Rd. and Harrington Rd. Intersection. 22 Streaming Eagle Rd. and Percival Rd. Intersection. 24 Special 25 Shop Road Extension Phase 1 25 Shop Road Extension Phase 2 26 Innovista 28 Broad River Coridor Neighborhood Improvements 29 Candlewood Neighborhood Improvements 32 Southeast Richiand Neighborhood Improvements 32	Widening	
Blythewood Rd Widening (Syrup Mill Road to I-77) 9 Blythewood Road Area Improvements 10 Broad River Rd Widening 11 Clemson Rd Widening 12 Hardscrabble Rd Widening (Rabbit Run Rd to Garners Ferry Rd) 14 North Main Street (Phases IA2 & III; II & IV) Widening 15 Pineview Rd Improvements 16 Polo Rd Widening 17 Shop Rd Widening 17 Shop Rd Widening 17 Shop Rd Widening 17 Shop Rd Widening 18 Spears Creek Church Rd Widening 19 Intersection 20 Bull St. and Elmwood Ave. Intersection 21 Garners Ferry Rd. and Harmon Rd. Intersection 22 North Springs Rd. and Harrington Rd. Intersection 23 Screaming Eagle Rd. and Percival Rd. Intersection 24 Shop Road Extension Phase 1 25 Shop Road Extension Phase 1 25 Shop Road Extension Phase 2 26 Innovista Transportation Related Projects 2 - Greene Street Phase 2 27 Neighborhood Improvements 30 Grane Creek Neighborhood Improvements 30 <td>Atlas Rd Widening</td> <td>7</td>	Atlas Rd Widening	7
Blythewood Road Area Improvements 10 Broad River Rd Widening 11 Clemson Rd Widening 12 Hardscrabble Rd Widening 13 Lower Richland Blvd Widening (Rabbit Run Rd to Garners Ferry Rd) 14 North Main Street (Phases IA2 & III; II & IV) Widening 15 Pineview Rd Improvements 16 Polo Rd Widening 17 Shop Rd Widening 19 Intersection 20 Clemson Rd. and Sparkleberry Ln. (to Mallet Hill Rd.) Intersection 20 Garners Ferry Rd. and Harmon Rd. Intersection 21 Spears Creek Church Rd Widening Rd. Intersection 22 North Springs Rd. and Harmon Rd. Intersection 23 Screaming Eagle Rd. and Parcival Rd. Intersection 24 Spedial 25 Shop Road Extension Phase 1 25 Shop Road Extension Phase 2 2 - Greene Street Phase 2 27 Neighborhood Improvements 28 Broad River Coridor Neighborhood Improvements 30 Crane Creek Neighborhood Improvements 33 Decker Blvd/Woodfield Park Neighborhood Improvements 33 Southeast Richland Neighborhood Improvements	Bluff Road Phase 2 Improvements	8
Broad River Rd Widening 11 Clemson Rd Widening 12 Hardscrabble Rd Widening (Rabbit Run Rd to Garners Ferry Rd) 13 Lower Richland Blvd Widening (Rabbit Run Rd to Garners Ferry Rd) 14 North Main Street (Phases IA2 & III; II & IV) Widening 15 Pineview Rd Improvements 16 Polo Rd Widening 17 Shop Rd Widening 18 Spears Creek Church Rd Widening 19 Intersection 20 Clemson Rd. and Sparkleberry Ln. (tot Mallet Hill Rd.) Intersection 21 Garners Ferry Rd. and Harrington Rd. Intersection 22 North Springs Rd. and Harrington Rd. Intersection 24 Special 25 Shop Road Extension Phase 1 25 Shop Road Extension Phase 2 26 Innovista 1nnovista Transportation Related Projects 2 - Greene Street Phase 2 27 Neighborhood Improvements 28 Broad River Corridor Neighborhood Improvements 30 Crane Creek Neighborhood Improvements 32 Southeast Richland Neighborhood Improvements 33 Trenholm Acres / Newcastle Neighborhood Improvements 33 Grane Cr	Blythewood Rd Widening (Syrup Mill Road to I-77)	9
Clemson Rd Widening.12Hardscrabble Rd Widening13Lower Richland Blvd Widening (Rabbit Run Rd to Garners Ferry Rd).14North Main Street (Phases IA2 & III; II & IV) Widening.15Pineview Rd Improvements16Polo Rd Widening.17Shop Rd Widening.17Shop Rd Widening.17Bull St. and Elmwood Ave. Intersection20Clemson Rd. and Sparkleberry Ln. (to Mallet Hill Rd.) Intersection21Garners Ferry Rd. and Harrington Rd. Intersection21Garners Ferry Rd. and Harrington Rd. Intersection23Screaming Eagle Rd. and Percival Rd. Intersection24Special25Shop Road Extension Phase 125Shop Road Extension Phase 226Innovista25Innovista Transportation Related Projects 2 - Greene Street Phase 227Neighborhood Improvements28Broad River Neighborhood Improvements32Southeast Richland Neighborhood Improvements32Southeast Richland Neighborhood Improvements32Southeast Richland Neighborhood Improvements32Southeast Richland Neighborhood Improvements33Trenholm Acres / Newcastle Neighborhood Improvements34GreenwayCrane Creek Greenway Sections A, B, and C.35Gills Creek A Greenway Extension Ph. 135Sinth/Rocky Branch Greenway Sections A, B, and C.38Three Rivers Greenway Extension Ph. 139SidewalkMoorbury/Old Leesburg Greenways.37Simit/Rocky	Blythewood Road Area Improvements	
Hardscrabble Rd Widening13Lower Richland Blvd Widening (Rabbit Run Rd to Garners Ferry Rd)14North Main Street (Phases IA2 & III; II & IV) Widening15Pineview Rd Improvements16Polo Rd Widening17Shop Rd Widening18Spears Creek Church Rd Widening19Intersection20Bull St. and Elmwood Ave. Intersection20Clemson Rd. and Sparkleberry Ln. (to Mallet Hill Rd.) Intersection21Garners Ferry Rd. and Harmon Rd. Intersection23Screaming Eagle Rd. and Percival Rd. Intersection23Screaming Eagle Rd. and Percival Rd. Intersection24SpecialShop Road Extension Phase 1Shop Road Extension Phase 125Shop Road Extension Phase 226Innovista Innovista Transportation Related Projects 2 - Greene Street Phase 227Neighborhood Improvements29Gandlewood Neighborhood Improvements29Gandlewood Neighborhood Improvements30Crane Creek Neighborhood Improvements32Southeast Richland Neighborhood Improvements32Southeast Richland Neighborhood Improvements33Trenholm Acres / Newcastle Neighborhood Improvements34Greenway35Crane Creek Greenway Sections A, B, and C.35Gills Creek A Greenway Sections A, B, and C.35Gills Creek A Greenway Sections A, B, and C.38Three Rivers Greenway Extension Ph. 139SidewalkAlpiner Rd).40Harrison Road Sidewalk (Two	Broad River Rd Widening	11
Lower Richland Blvd Widening (Rabbit Run Rd to Garners Ferry Rd)	Clemson Rd Widening	
North Main Street (Phases IA2 & III; II & IV) Widening. 15 Pineview Rd Improvements 16 Polo Rd Widening. 17 Shop Rd Widening. 18 Spears Creek Church Rd Widening. 19 Intersection 20 Clemson Rd. and Sparkleberry Ln. (to Mallet Hill Rd.) Intersection 21 Garners Ferry Rd. and Harrington Rd. Intersection 23 Screaming Eagle Rd. and Percival Rd. Intersection 23 Screaming Eagle Rd. and Percival Rd. Intersection 24 Shop Road Extension Phase 1 25 Shop Road Extension Phase 2 26 Innovista 27 Neighborhood Improvement 28 Broad River Corridor Neighborhood Improvements 28 Broad River Corridor Neighborhood Improvements 30 Crane Creek Neighborhood Improvements 32 Southeast Richland Neighborhood Improvements 33 Trenholm Acres / Newcastle Neighborhood Improvements 33 Southeast Richland Neighborhood Imp	Hardscrabble Rd Widening	
Pineview Rd Improvements 16 Polo Rd Widening 17 Shop Rd Widening 18 Spears Creek Church Rd Widening 19 Intersection 20 Clemson Rd. and Sparkleberry Ln. (to Mallet Hill Rd.) Intersection 21 Garners Ferry Rd. and Harmon Rd. Intersection 22 North Springs Rd. and Harrington Rd. Intersection 23 Screaming Eagle Rd. and Percival Rd. Intersection 24 Shop Road Extension Phase 1 25 Shop Road Extension Phase 1 25 Shop Road Extension Phase 2 26 Innovista 29 Candlewood Neighborhood Improvements 29 Candlewood Neighborhood Improvements 30 Crane Creek Neighborhood Improvements 31 Decker Blvd/Woodfield Park Neighborhood Improvements 32 Southeast Richland Neighborhood Improvements 32 Southeast Richland Neighborhood Improvements 32 Grane Creek Neighborhood Improvements 32 Southeast Richland Neighborhood Improvements 33 Trenholm Acres / Newcastle Neighborhood Improvements 32 Southeast Richland Neighborhood Improvements 33	Lower Richland Blvd Widening (Rabbit Run Rd to Garners Ferry Rd)	
Polo Rd Widening. 17 Shop Rd Widening. 18 Spears Creek Church Rd Widening 19 Intersection 20 Clemson Rd. and Sparkleberry Ln. (to Mallet Hill Rd.) Intersection 21 Garners Ferry Rd. and Harmon Rd. Intersection 22 North Springs Rd. and Harmon Rd. Intersection 23 Screaming Eagle Rd. and Percival Rd. Intersection 24 Special Shop Road Extension Phase 1 25 Shop Road Extension Phase 1 25 Shop Road Extension Phase 2 26 Innovista Innovista Transportation Related Projects 2 - Greene Street Phase 2 27 Neighborhood Improvement 28 Broad River Corridor Neighborhood Improvements 28 Broad River Neighborhood Improvements 30 Crane Creek Neighborhood Improvements 31 Decker Bivd/Woodfield Park Neighborhood Improvements 32 Southeast Richland Neighborhood Improvements 33 Trenholm Acres / Newcastle Neighborhood Improvements 32 Southeast Richland Neighborhood Improvements 33 Trenholm Acres / Newcastle Neighborhood Improvements 34 Greenway Greenway <td>North Main Street (Phases IA2 & III; II & IV) Widening</td> <td></td>	North Main Street (Phases IA2 & III; II & IV) Widening	
Shop Rd Widening 18 Spears Creek Church Rd Widening 19 Intersection 20 Clemson Rd. and Sparkleberry Ln. (to Mallet Hill Rd.) Intersection 21 Garners Ferry Rd. and Harrington Rd. Intersection 22 North Springs Rd. and Harrington Rd. Intersection 23 Streaming Eagle Rd. and Percival Rd. Intersection 23 Shop Road Extension Phase 1 25 Shop Road Extension Phase 2 26 Innovista 25 Innovista Transportation Related Projects 2 - Greene Street Phase 2 27 Neighborhood Improvement 28 Broad River Neighborhood Improvements 29 Candlewood Neighborhood Improvements 30 Crane Creek Neighborhood Improvements 31 Decker Blvd/Woodfield Park Neighborhood Improvements 33 Trenholm Acres / Newcastle Neighborhood Improvements 33 Greanway 35 Crane Creek Greenway Sections A, B, and C 35 Gills Creek A Greenway Sections A, B, and C 38 Three Rivers Greenway Sections A, B, and C 38 Trane Creek Greenway Sections A, B, and C 38 Sidewalk Alpine Rd	Pineview Rd Improvements	16
Spears Creek Church Rd Widening 19 Intersection 20 Clemson Rd. and Sparkleberry Ln. (to Mallet Hill Rd.) Intersection 21 Garners Ferry Rd. and Harmon Rd. Intersection 22 North Springs Rd. and Harrington Rd. Intersection 23 Screaming Eagle Rd. and Percival Rd. Intersection 23 Screaming Eagle Rd. and Percival Rd. Intersection 24 Special 25 Shop Road Extension Phase 1 25 Shop Road Extension Phase 2 26 Innovista Transportation Related Projects 2 - Greene Street Phase 2 27 Neighborhood Improvement 28 Broad River Corridor Neighborhood Improvements 29 Candlewood Neighborhood Improvements 30 Crane Creek Neighborhood Improvements 31 Decker Blvd/Woodfield Park Neighborhood Improvements 33 Trenholm Acres / Newcastle Neighborhood Improvements 33 Grieenway 35 Grane Creek A Greenway Sections A, B, and C 35 Gills Creek A Greenway Sections A, B, and C 35 Gills Creek A Greenway Sections A, B, and C 35 Gills Creek A Greenway Sections A, B, and C 35	Polo Rd Widening	
Intersection 20 Bull St. and Elmwood Ave. Intersection	Shop Rd Widening	
Bull St. and Elmwood Ave. Intersection 20 Clemson Rd. and Sparkleberry Ln. (to Mallet Hill Rd.) Intersection 21 Garners Ferry Rd. and Harmon Rd. Intersection 22 North Springs Rd. and Harrington Rd. Intersection 23 Screaming Eagle Rd. and Percival Rd. Intersection 23 Shop Road Extension Phase 1 24 Shop Road Extension Phase 2 25 Shop Road Extension Phase 2 26 Innovista 26 Innovista Transportation Related Projects 2 - Greene Street Phase 2 27 Neighborhood Improvement 28 Broad River Corridor Neighborhood Improvements 29 Candlewood Neighborhood Improvements 29 Candlewood Neighborhood Improvements 30 Decker Blvd/Woodfield Park Neighborhood Improvements 32 Southeast Richland Neighborhood Improvements 33 Trenholm Acres / Newcastle Neighborhood Improvements 33 Gills Creek Greenway Sections A, B, and C 35 Gills Creek A Greenway (Ft. Jackson Bvd to near Mikell Ave - previously Lake Katherine to Bluff Rd) 36 Dutchman Blvd, Polo Rd/Windsor Lake, and Woodbury/Old Leesburg Greenways 37 Smith/Rocky Branch Greenway Sections A, B, and C<	Spears Creek Church Rd Widening	
Clemson Rd. and Sparkleberry Ln. (to Mallet Hill Rd.) Intersection 21 Garners Ferry Rd. and Harrington Rd. Intersection 22 North Springs Rd. and Harrington Rd. Intersection 23 Screaming Eagle Rd. and Percival Rd. Intersection 24 Special 25 Shop Road Extension Phase 1 25 Shop Road Extension Phase 2 26 Innovista Transportation Related Projects 2 - Greene Street Phase 2 27 Neighborhood Improvement 28 Broad River Corridor Neighborhood Improvements 29 Candlewood Neighborhood Improvements 30 Crane Creek Neighborhood Improvements 31 Decker Blvd/Woodfield Park Neighborhood Improvements 32 Southeast Richland Neighborhood Improvements 32 Southeast Richland Neighborhood Improvements 33 Trenholm Acres / Newcastle Neighborhood Improvements 33 Greenway 35 Gills Creek A Greenway (Ft. Jackson Bvd to near Mikell Ave - previously Lake Katherine to Bluff Rd) 36 Dutchman Blvd, Polo Rd/Windsor Lake, and Woodbury/Old Leesburg Greenways 37 Smith/Rocky Branch Greenway Extension Ph. 1 38 Three Rivers Greenway Extension A, B, and C <t< td=""><td>Intersection</td><td></td></t<>	Intersection	
Garners Ferry Rd. and Harmon Rd. Intersection 22 North Springs Rd. and Harrington Rd. Intersection 23 Screaming Eagle Rd. and Percival Rd. Intersection 24 Special 24 Shop Road Extension Phase 1 25 Shop Road Extension Phase 2 26 Innovista 26 Innovista 27 Neighborhood Improvement 28 Broad River Corridor Neighborhood Improvements 29 Candlewood Neighborhood Improvements 29 Candlewood Neighborhood Improvements 30 Crane Creek Neighborhood Improvements 31 Decker Blvd/Woodfield Park Neighborhood Improvements 32 Southeast Richland Neighborhood Improvements 33 Trenholm Acres / Newcastle Neighborhood Improvements 34 Greenway Crane Creek Greenway Sections A, B, and C 35 Gills Creek A Greenway Sections A, B, and C 38 38 Three Rivers Greenway Extension Ph. 1 39 39 Sidewalk Moodbury/Old Leesburg Greenways 37 Sidewalk Alpine Rd Sidewalk (Two Notch Rd to Percival Rd) 40 Harrison Road Sidewalk (Two Notch Rd, to Fore	Bull St. and Elmwood Ave. Intersection	
North Springs Rd. and Harrington Rd. Intersection 23 Screaming Eagle Rd. and Percival Rd. Intersection 24 Special 25 Shop Road Extension Phase 1 25 Innovista 26 Innovista Transportation Related Projects 2 - Greene Street Phase 2 27 Neighborhood Improvement 28 Broad River Corridor Neighborhood Improvements 28 Broad River Neighborhood Improvements 29 Candlewood Neighborhood Improvements 30 Crane Creek Neighborhood Improvements 30 Crane Creek Neighborhood Improvements 31 Decker Blvd/Woodfield Park Neighborhood Improvements 32 Southeast Richland Neighborhood Improvements 33 Trenholm Acres / Newcastle Neighborhood Improvements 33 Greenway 34 Greenway Crane Creek Greenway Sections A, B, and C 35 Gills Creek A Greenway Sections A, B, and C 38 Three Rivers Greenway Extension Ph. 1 39 Sidewalk Alpine Rd Sidewalk (Two Notch Rd to Percival Rd) 40 Harrison Road Sidewalk (Two Notch Rd, to Forest Dr.) 41 Percival Road Sidewalk (Malet Hill Rd to Alpine Rd)<	Clemson Rd. and Sparkleberry Ln. (to Mallet Hill Rd.) Intersection	21
Screaming Eagle Rd. and Percival Rd. Intersection 24 Special 25 Shop Road Extension Phase 1 25 Shop Road Extension Phase 2 26 Innovista 26 Innovista Transportation Related Projects 2 - Greene Street Phase 2 27 Neighborhood Improvement 28 Broad River Corridor Neighborhood Improvements 29 Candlewood Neighborhood Improvements 30 Crane Creek Neighborhood Improvements 30 Crane Creek Neighborhood Improvements 31 Decker Blvd/Woodfield Park Neighborhood Improvements 32 Southeast Richland Neighborhood Improvements 33 Trenholm Acres / Newcastle Neighborhood Improvements 33 Greenway Crane Creek Greenway Sections A, B, and C Crane Creek Greenway Sections A, B, and C 35 Gills Creek A Greenway (Ft. Jackson Bvd to near Mikell Ave - previously Lake Katherine to Bluff Rd) 36 Dutchman Blvd, Polo Rd/Windsor Lake, and Woodbury/Old Leesburg Greenways 37 Smith/Rocky Branch Greenway Sections A, B, and C 38 Three Rivers Greenway Extension Ph. 1 39 Sidewalk Alpine Rd Sidewalk (Two Notch Rd to Percival Rd) 40	Garners Ferry Rd. and Harmon Rd. Intersection	
Special Shop Road Extension Phase 1 25 Shop Road Extension Phase 2 26 Innovista 1nnovista Innovista Transportation Related Projects 2 - Greene Street Phase 2 27 Neighborhood Improvement 28 Broad River Corridor Neighborhood Improvements 28 Broad River Neighborhood Improvements 29 Candlewood Neighborhood Improvements 30 Crane Creek Neighborhood Improvements 30 Decker Blvd/Woodfield Park Neighborhood Improvements 31 Decker Blvd/Woodfield Park Neighborhood Improvements 33 Trenholm Acres / Newcastle Neighborhood Improvements 33 Greenway Crane Creek Greenway Sections A, B, and C 35 Gills Creek A Greenway (Ft. Jackson Bvd to near Mikell Ave - previously Lake Katherine to Bluff Rd) 36 Dutchman Blvd, Polo Rd/Windsor Lake, and Woodbury/Old Leesburg Greenways 37 Smith/Rocky Branch Greenway Sections A, B, and C 38 Three Rivers Greenway Extension Ph. 1 39 Sidewalk 40 Alpine Rd Sidewalk (Two Notch Rd to Percival Rd) 40 Harrison Road Sidewalk (Two Notch Rd. to Forest Dr.) 41 Polo Rd Sidewalk (Mallet Hill	North Springs Rd. and Harrington Rd. Intersection	
Shop Road Extension Phase 1 25 Shop Road Extension Phase 2 26 Innovista Innovista Transportation Related Projects 2 - Greene Street Phase 2 27 Neighborhood Improvement 28 Broad River Corridor Neighborhood Improvements 28 Broad River Neighborhood Improvements 29 Candlewood Neighborhood Improvements 30 Crane Creek Neighborhood Improvements 31 Decker Blvd/Woodfield Park Neighborhood Improvements 32 Southeast Richland Neighborhood Improvements 33 Trenholm Acres / Newcastle Neighborhood Improvements 33 Greenway 35 Gills Creek A Greenway Sections A, B, and C 35 Gills Creek A Greenway (Ft. Jackson Bvd to near Mikell Ave - previously Lake Katherine to Bluff Rd) 36 Dutchman Blvd, Polo Rd/Windsor Lake, and Woodbury/Old Leesburg Greenways 37 Smith/Rocky Branch Greenway Sections A, B, and C 38 Three Rivers Greenway Extension Ph. 1 39 Sidewalk Alpine Rd Sidewalk (Two Notch Rd to Percival Rd) 40 Harrison Road Sidewalk (Forest Dr to Northshore Rd, previously Decker Blvd) 42 Polo Rd Sidewalk (Mallet Hill Rd to Alpine Rd) 43	Screaming Eagle Rd. and Percival Rd. Intersection	
Shop Road Extension Phase 2 26 Innovista Innovista Transportation Related Projects 2 - Greene Street Phase 2 27 Neighborhood Improvement 8 Broad River Corridor Neighborhood Improvements 28 Broad River Neighborhood Improvements 29 Candlewood Neighborhood Improvements 30 Crane Creek Neighborhood Improvements 30 Crane Creek Neighborhood Improvements 31 Decker Blvd/Woodfield Park Neighborhood Improvements 32 Southeast Richland Neighborhood Improvements 33 Trenholm Acres / Newcastle Neighborhood Improvements 33 Greenway 34 Greenway Crane Creek Greenway Sections A, B, and C 35 Gills Creek A Greenway (Ft. Jackson Bvd to near Mikell Ave - previously Lake Katherine to Bluff Rd) 36 Dutchman Blvd, Polo Rd/Windsor Lake, and Woodbury/Old Leesburg Greenways 37 Smith/Rocky Branch Greenway Sections A, B, and C 38 Three Rivers Greenway Extension Ph. 1 39 Sidewalk Alpine Rd Sidewalk (Two Notch Rd to Percival Rd) 40 Harrison Road Sidewalk (Two Notch Rd. to Forest Dr.) 41 Percival Road Sidewalk (Forest Dr to Northshore Rd, previously Decker Bl	Special	
Innovista Innovista Transportation Related Projects 2 - Greene Street Phase 2 27 Neighborhood Improvement 28 Broad River Corridor Neighborhood Improvements 28 Broad River Neighborhood Improvements 29 Candlewood Neighborhood Improvements 30 Crane Creek Neighborhood Improvements 30 Crane Creek Neighborhood Improvements 31 Decker Blvd/Woodfield Park Neighborhood Improvements 32 Southeast Richland Neighborhood Improvements 33 Trenholm Acres / Newcastle Neighborhood Improvements 34 Greenway Crane Creek Greenway Sections A, B, and C 35 Gills Creek A Greenway (Ft. Jackson Bvd to near Mikell Ave - previously Lake Katherine to Bluff Rd) 36 Dutchman Blvd, Polo Rd/Windsor Lake, and Woodbury/Old Leesburg Greenways 37 Smith/Rocky Branch Greenway Sections A, B, and C 38 Three Rivers Greenway Extension Ph. 1 39 Sidewalk Alpine Rd Sidewalk (Two Notch Rd to Percival Rd) 40 Harrison Road Sidewalk (Two Notch Rd, to Forest Dr.) 41 Percival Road Sidewalk (Forest Dr to Northshore Rd, previously Decker Blvd) 42 Polo Rd Sidewalk (Mallet Hilll Rd to Alpine Rd) 43 <	Shop Road Extension Phase 1	25
Innovista Transportation Related Projects 2 - Greene Street Phase 2	Shop Road Extension Phase 2	
Neighborhood Improvement 28 Broad River Corridor Neighborhood Improvements 29 Candlewood Neighborhood Improvements 30 Crane Creek Neighborhood Improvements 30 Crane Creek Neighborhood Improvements 31 Decker Blvd/Woodfield Park Neighborhood Improvements 32 Southeast Richland Neighborhood Improvements 33 Trenholm Acres / Newcastle Neighborhood Improvements 33 Greenway Crane Creek Greenway Sections A, B, and C Crane Creek Greenway Sections A, B, and C 35 Gills Creek A Greenway (Ft. Jackson Bvd to near Mikell Ave - previously Lake Katherine to Bluff Rd) 36 Dutchman Blvd, Polo Rd/Windsor Lake, and Woodbury/Old Leesburg Greenways 37 Smith/Rocky Branch Greenway Sections A, B, and C 38 Three Rivers Greenway Extension Ph. 1 39 Sidewalk Alpine Rd Sidewalk (Two Notch Rd to Percival Rd) 40 Harrison Road Sidewalk (Two Notch Rd. to Forest Dr.) 41 Percival Road Sidewalk (Mallet Hill Rd to Alpine Rd) 42 Polo Rd Sidewalk (Mallet Hill Rd to Alpine Rd) 43	Innovista	
Broad River Corridor Neighborhood Improvements 28 Broad River Neighborhood Improvements 29 Candlewood Neighborhood Improvements 30 Crane Creek Neighborhood Improvements 31 Decker Blvd/Woodfield Park Neighborhood Improvements 32 Southeast Richland Neighborhood Improvements 33 Trenholm Acres / Newcastle Neighborhood Improvements 33 Greenway Crane Creek Greenway Sections A, B, and C Crane Creek Greenway Sections A, B, and C 35 Gills Creek A Greenway (Ft. Jackson Bvd to near Mikell Ave - previously Lake Katherine to Bluff Rd) 36 Dutchman Blvd, Polo Rd/Windsor Lake, and Woodbury/Old Leesburg Greenways 37 Smith/Rocky Branch Greenway Sections A, B, and C 38 Three Rivers Greenway Extension Ph. 1 39 Sidewalk Alpine Rd Sidewalk (Two Notch Rd to Percival Rd) 40 Harrison Road Sidewalk (Forest Dr to Northshore Rd, previously Decker Blvd) 42 Polo Rd Sidewalk (Mallet Hill Rd to Alpine Rd) 43	Innovista Transportation Related Projects 2 - Greene Street Phase 2	
Broad River Neighborhood Improvements 29 Candlewood Neighborhood Improvements 30 Crane Creek Neighborhood Improvements 31 Decker Blvd/Woodfield Park Neighborhood Improvements 32 Southeast Richland Neighborhood Improvements 33 Trenholm Acres / Newcastle Neighborhood Improvements 33 Greenway Crane Creek Greenway Sections A, B, and C Gills Creek A Greenway (Ft. Jackson Bvd to near Mikell Ave - previously Lake Katherine to Bluff Rd) 36 Dutchman Blvd, Polo Rd/Windsor Lake, and Woodbury/Old Leesburg Greenways 37 Smith/Rocky Branch Greenway Sections A, B, and C 38 Three Rivers Greenway Extension Ph. 1 39 Sidewalk Alpine Rd Sidewalk (Two Notch Rd to Percival Rd) 40 Harrison Road Sidewalk (Forest Dr to Northshore Rd, previously Decker Blvd) 42 Polo Rd Sidewalk (Mallet Hill Rd to Alpine Rd) 43	Neighborhood Improvement	
Candlewood Neighborhood Improvements30Crane Creek Neighborhood Improvements31Decker Blvd/Woodfield Park Neighborhood Improvements32Southeast Richland Neighborhood Improvements33Trenholm Acres / Newcastle Neighborhood Improvements34GreenwayCrane Creek Greenway Sections A, B, and C.Gills Creek A Greenway (Ft. Jackson Bvd to near Mikell Ave - previously Lake Katherine to Bluff Rd)36Dutchman Blvd, Polo Rd/Windsor Lake, and Woodbury/Old Leesburg Greenways37Smith/Rocky Branch Greenway Sections A, B, and C.38Three Rivers Greenway Extension Ph. 139SidewalkAlpine Rd Sidewalk (Two Notch Rd to Percival Rd)40Harrison Road Sidewalk (Forest Dr to Northshore Rd, previously Decker Blvd)42Polo Rd Sidewalk (Mallet Hill Rd to Alpine Rd)43	Broad River Corridor Neighborhood Improvements	
Crane Creek Neighborhood Improvements 31 Decker Blvd/Woodfield Park Neighborhood Improvements 32 Southeast Richland Neighborhood Improvements 33 Trenholm Acres / Newcastle Neighborhood Improvements 34 Greenway 34 Crane Creek Greenway Sections A, B, and C. 35 Gills Creek A Greenway (Ft. Jackson Bvd to near Mikell Ave - previously Lake Katherine to Bluff Rd) 36 Dutchman Blvd, Polo Rd/Windsor Lake, and Woodbury/Old Leesburg Greenways 37 Smith/Rocky Branch Greenway Sections A, B, and C. 38 Three Rivers Greenway Extension Ph. 1 39 Sidewalk Alpine Rd Sidewalk (Two Notch Rd to Percival Rd). 40 Harrison Road Sidewalk (Forest Dr to Northshore Rd, previously Decker Blvd) 42 Polo Rd Sidewalk (Mallet Hill Rd to Alpine Rd) 43	Broad River Neighborhood Improvements	
Decker Blvd/Woodfield Park Neighborhood Improvements. 32 Southeast Richland Neighborhood Improvements 33 Trenholm Acres / Newcastle Neighborhood Improvements 34 Greenway 35 Gills Creek Greenway Sections A, B, and C. 35 Gills Creek A Greenway (Ft. Jackson Bvd to near Mikell Ave - previously Lake Katherine to Bluff Rd) 36 Dutchman Blvd, Polo Rd/Windsor Lake, and Woodbury/Old Leesburg Greenways 37 Smith/Rocky Branch Greenway Sections A, B, and C. 38 Three Rivers Greenway Extension Ph. 1 39 Sidewalk Alpine Rd Sidewalk (Two Notch Rd to Percival Rd) 40 Harrison Road Sidewalk (Forest Dr to Northshore Rd, previously Decker Blvd) 42 Polo Rd Sidewalk (Mallet Hill Rd to Alpine Rd) 43	Candlewood Neighborhood Improvements	
Southeast Richland Neighborhood Improvements 33 Trenholm Acres / Newcastle Neighborhood Improvements 34 Greenway Crane Creek Greenway Sections A, B, and C	Crane Creek Neighborhood Improvements	
Trenholm Acres / Newcastle Neighborhood Improvements 34 Greenway Crane Creek Greenway Sections A, B, and C	Decker Blvd/Woodfield Park Neighborhood Improvements	
Greenway Crane Creek Greenway Sections A, B, and C	Southeast Richland Neighborhood Improvements	
Crane Creek Greenway Sections A, B, and C	Trenholm Acres / Newcastle Neighborhood Improvements	
Gills Creek A Greenway (Ft. Jackson Bvd to near Mikell Ave - previously Lake Katherine to Bluff Rd) 36 Dutchman Blvd, Polo Rd/Windsor Lake, and Woodbury/Old Leesburg Greenways 37 Smith/Rocky Branch Greenway Sections A, B, and C 38 Three Rivers Greenway Extension Ph. 1 39 Sidewalk Alpine Rd Sidewalk (Two Notch Rd to Percival Rd) 40 Harrison Road Sidewalk (Two Notch Rd. to Forest Dr.) 41 Percival Road Sidewalk (Forest Dr to Northshore Rd, previously Decker Blvd) 42 Polo Rd Sidewalk (Mallet Hill Rd to Alpine Rd) 43	Greenway	
Dutchman Blvd, Polo Rd/Windsor Lake, and Woodbury/Old Leesburg Greenways 37 Smith/Rocky Branch Greenway Sections A, B, and C	Crane Creek Greenway Sections A, B, and C	
Smith/Rocky Branch Greenway Sections A, B, and C	Gills Creek A Greenway (Ft. Jackson Bvd to near Mikell Ave - previously Lake Katherine to Bluff Rd)	
Three Rivers Greenway Extension Ph. 1 39 Sidewalk Alpine Rd Sidewalk (Two Notch Rd to Percival Rd)	Dutchman Blvd, Polo Rd/Windsor Lake, and Woodbury/Old Leesburg Greenways	
Sidewalk Alpine Rd Sidewalk (Two Notch Rd to Percival Rd)	Smith/Rocky Branch Greenway Sections A, B, and C	
Alpine Rd Sidewalk (Two Notch Rd to Percival Rd)	Three Rivers Greenway Extension Ph. 1	
Harrison Road Sidewalk (Two Notch Rd. to Forest Dr.)	Sidewalk	
Percival Road Sidewalk (Forest Dr to Northshore Rd, previously Decker Blvd)	Alpine Rd Sidewalk (Two Notch Rd to Percival Rd)	
Percival Road Sidewalk (Forest Dr to Northshore Rd, previously Decker Blvd)	Harrison Road Sidewalk (Two Notch Rd. to Forest Dr.)	
Polo Rd Sidewalk (Mallet Hill Rd to Alpine Rd)43		



	Sidewalk Package S8	
	Sidewalk Package S9	
	Sidewalk Package S10	
	Sunset Sidewalk (Elmhurst Road to River Drive)	
Bikeway	<i>y</i>	
	Bikeway Program	
Pedestri	ian Improvement	
	Pedestrian Improvement Projects	
Dirt Roa	ad	
	Dirt Road Paving Package G	51
	Dirt Road Paving Package H	
	Dirt Road Paving Package I	
	Dirt Road Paving Projects Years 1 & 2	
	Dirt Road Paving Projects Years 3 & 4	
Resurfac	cing	
	Resurfacing Package M	
	Resurfacing Package O	
	Resurfacing Package P	
Program		
	Transportation Improvement Contract 1	59
Appendi	ices	
	A. Completed Projects	60
	B. Right-of-Way Acquisition Summary	
	E. Construction Procurement Summary	



PROGRAM MANAGEMENT

Personnel	
Name	Role/Title
Dr. John Thompson	Director of Transportation
David Beaty	Program Manager, Richland PDT

Program Milestones	
The Referendum approving sales tax approved by the voters	06-Nov-2012
The Transportation Penny Advisory Committee (TPAC) appointed by Council	09-Apr-2013
Sales tax collections begin	01-May-2013
Cooperative Intergovernmental Agreement (IGA) between the County and SCDOT approved	07-Feb-2014
Program Development Team Notice of Intent to Award issued	02-Jul-2014
Richland Penny Office Established	11-Aug-2014
Project Rankings Approved by Council	07-Oct-2014
Program Development Team full contract approved	03-Nov-2014
The 2015 CTIP Approved by County Council	09-Dec-2014
Dirt Road Paving LNTP	23-Dec-2014
The "State of the Penny" for CY 2014 address by the TPAC was presented to the Public	26-Jan-2015
Five On-Call Engineering Team's (OET) Under Contract	02-Mar-2015
Contract and Service Agreement Process and Procedure for OET's approved by Council	21-Apr-2015
Richland Penny Program Releases 2015 Annual Report	27-Jan-2016
The 2016 CTIP Approved by County Council	15-Mar-2016

Program Management Summary

Program Planning and Project Development:

The Program Development Team (PDT) and County staff continue to coordinate with stakeholders to ensure an inclusive approach to the planning and development of the Richland Penny projects. These stakeholders include community leaders, other government entities, and special interest groups and organizations. The team is currently coordinating on active projects with the following: Central Midlands Transit (COMET), The River Alliance, University of South Carolina, Gills Creek Watershed Association, the City of Columbia, Sustainable Midlands, and the South Carolina Department of Transportation (SCDOT). In addition, numerous public information and community outreach meetings are being held to garner input from Richland County Citizens.

Approximately 555 miles of data was collected for the Pavement Management System and the final report was approved by Council on 7/21/2015. The Street Saver program and associated data was transferred to Public Works. The technical specifications for required hardware were also provided to Public Works.

Pre-construction:

Design continues on the following projects:

- Widenings: (1) Broad River Road Widening, (2) Blythewood Road Widening Phase 1, (3) Bluff Road Phase 2 Improvements, (4) Atlas Road Widening, (5) Pineview Road Improvements, (6) Shop Road Widening, (7) Polo Road Widening, (8) Lower Richland Boulevard Widening, and (9) Blythewood Road Area Improvements.
- Intersections: (1) Bull St. and Elmwood Ave. Intersection, (2) Garners Ferry Rd. and Harmon Rd. Intersection, (3) North Springs Rd. and Harrington Rd. Intersection, (4) Screaming Eagle Rd. and Percival Rd. Intersection, and (5) Clemson Road / Sparkleberry Lane Intersection.



- Neighborhood Improvements: (1) Southeast Richland, (2) Crane Creek, (3) Decker Boulevard / Woodfield Park, (4) Broad River Corridor, and (5) Trenholm Acres / Newcastle.
- **Special**: (1) Shop Road Extension Phase 2 and (2) Innovista Greene Street Phase 2.
- **Greenways**: (1) Gills Creek A Greenway, (2) Crane Creek Sections A, B, and C, and (3) Smith / Rocky Branch Sections A, B, and C.
- Sidewalks and Bikeways: (1) Percival Road Sidewalk, (2) Polo Road Sidewalk, (3) Harrison Road Sidewalk, (4) Alpine Road Sidewalk, (5) Sunset Drive Sidewalk, (6) Fort Jackson Boulevard Multi-Use Path, and 25 Bikeways.
- **Dirt Roads Program:** Management of over 100 dirt roads continues with roads being in various stages of planning, design and right-of-way acquisition services.

Upcoming design contracts include (1) Spears Creek Church Road Widening and (2) Concept phase design for Dutchman Boulevard, Polo/Windsor Lake and Woodbury/Old Leesburg Greenways.

Right-of-Way:

The Right-of-Way acquisition process continues on the following projects:

- Atlas Road Widening has one hundred forty-seven (147) parcels and all have been acquired to-date with the exception of 2 railroad parcels that are pending construction agreements.
- Greene Street Phase 2 has twenty-one (21) parcels and eleven parcels (11) have been acquired to-date.
- Polo Road Sidewalk has seven (7) parcels and (seven) 7 parcels have been secured.
- Screaming Eagle/Percival Road Intersection has six (6) parcels and five (5) parcels have been acquired to date including one (1) right-of-entry.
- Garners Ferry/Harmon Road Intersection has four (4) parcels and four (4) parcels have been secured to-date.
- North Springs/Harrington Intersection has eleven (11) parcels and eleven (11) parcels have been secured.
- Bull Street/Elmwood Avenue Intersection has eight (8) parcels; preliminary contacts have been made and one appraisal has been requested.
- Blythewood Road Widening has twenty-one (21) parcels; preliminary contacts have been made with all but two parcels on hold.
- Alpine Road Sidewalk has six (6) permission parcels and title opinions have been received.
- Percival Road Sidewalk has three (3) permission parcels and title opinions have been received.

Utility:

SCE&G started their utility relocations on Southeast Richland Neighborhood Improvements. Utility Reports and Utility Specifications were submitted for Southeast Richland Neighborhood Improvements. Utility Reports are being completed for Harrison Road Sidewalk, Polo Road Sidewalk, Alpine Road Sidewalk and North Springs and Harrington Road Intersection. The Atlas Road Widening sewer lines recommendations were received from the SCDOT. Subsurface Utility Engineering (SUE) for Screaming Eagle and Percival Road Intersection was received and SUE survey was completed for Garners Ferry and Harmon Road Intersection. Standard utility coordination efforts continue on all other active projects.

Procurement:

The Clemson Road Widening project was advertised for bids on November 5, 2018 and the bid opening will be held on December 5, 2018. Recommendations of award for Candlewood Neighborhood Improvements Phase 3 (3 sidewalks) and the Pedestrian Intersection Improvements Project (16 Intersections) will be presented to the Transportation Ad-hoc committee on December 4, 2018 for review.



Upcoming advertisements for bids include:

- 1) Dirt Road Paving Package "I" (7 Roads)
- 2) Broad River Neighborhood Improvements project (4 sidewalks)
- 3) Southeast Richland Neighborhood Improvements
- 4) Clemson Road Sidewalk

Construction:

Substantial completion of Candlewood Neighborhood Improvements Phase 2 (Harrington Drive Sidewalk, Athena Drive Sidewalk and Green Springs Drive Sidewalk) was issued on November 19, 2018.

Construction continues on the following projects:

- 1) Three Rivers Greenway
- 2) North Main Street Widening
- 3) Shop Road Extension Phase 1
- 4) Hardscrabble Road Widening
- 5) Dirt Road Paving Package "G" (La Brew Drive and London Avenue)
- 6) Dirt Road Paving Package "H" (Bluff Oaks Road, S. Hask Jacobs Road, Sara Matthews Road, W. Miriam Avenue, Net Dean Road)
- 7) Sidewalk Package "S6" (Magnolia Street and School House Road)
- 8) Sidewalk Package "S8" (Pelham Drive and Tryon Street)
- 9) Sidewalk Package "S9" (Koon Road)
- 10) Resurfacing Package "M" (57 roads)
- 11) Resurfacing Package "O" (39 roads)
- 12) Resurfacing Package "P" (80 roads)
- 13) Transportation Improvement Contract 1 (1 Sidewalk, 23 Resurfacing Roads and 19 Dirt Roads)

Internship Program:

The program's Fall Session began on September 10, 2018 and five (5) interns were hosted for this session. Applications are currently being accepted until January 4, 2019 for the Spring 2019 Session. The Richland Penny Internship program has awarded sixty-six (66) internship positions to Richland County high school and college students since the inception of the program. The program hosts student positions over spring, summer and fall sessions. Through the internship program, students receive hands-on experience while networking with professionals within several industries including Government, Engineering, Construction, Accounting/Finance, Public Relations, and Business. The program also provides outreach and career development services at local and statewide schools.

Financial Management:

The Program Development Team continues to coordinate with County staff on all financial matters and to track and report all program revenues, expenditures, and contracts. Finalization of the 2017 Richland County Transportation Improvement Program (CTIP) and planning and development of the 2018 CTIP is pending coordination with County Finance Department and approval of the Master Financial Plan. The 2018 Federal BUILD Grant for the Shop Road Extension Phase 2 project was submitted in July 2018 and announcement of award is pending. The Program Development Team continues to research grant opportunities for the program.



Program Financial Summary:

Revenues	Previous	Current Period	To-Date
Bond Proceeds	\$50,305,188.00	\$0.00	\$50,305,188.00
Federal Funds	\$10,079,290.64	\$0.00	\$10,079,290.64
State Funds	\$98,850.00	\$0.00	\$98,850.00
Sales Tax Collections	\$303,530,202.82	\$16,828,893.41	\$320,359,096.23
Other Sources	\$6,009,536.00	\$0.00	\$6,009,536.00
Total Revenue	\$370,023,067.46	\$16,828,893.41	\$386,851,960.87
Expenses	Previous	Current Period	To-Date
CMRTA (COMET)	\$80,055,192.62	\$9,832,757.68	\$89,887,950.30
Mitigation Bank	\$12,311,670.92	\$10,465.00	\$12,322,135.92
Bond Debt Service	\$50,405,582.00	\$0.00	\$50,405,582.00
County Transportation	\$3,575,724.68	\$147,783.55	\$3,723,508.23
County OSBO / SLBE	\$1,052,188.15	\$0.00	\$1,052,188.15
PDT LNTP	\$2,168,175.75	\$0.00	\$2,168,175.75
PDT Operations	\$6,824,981.96	\$0.00	\$6,824,981.96
Dirt Road Paving Management	\$3,512,240.46	\$0.00	\$3,512,240.46
Planning and Delivery	\$17,706,819.11	\$451,666.67	\$18,158,485.78
Design	\$20,545,553.89	\$884,556.66	\$21,430,110.55
Right-of-Way	\$9,744,169.21	-\$13,925.00	\$9,730,244.21
Utilities	\$19,798,956.72	\$72,715.42	\$19,871,672.14
Construction	\$128,363,538.20	\$3,242,578.47	\$131,606,116.67
Total Expenses	\$356,064,793.67	\$14,628,598.45	\$370,693,392.12

Note on project "Cost Status" data within the Monthly Progress Report: Referendum amounts are based on 2012 prices and planning level assumptions. 2018 Estimates are based on 2018 prices and detailed estimates are based on design completion.



PROJECT: 271 ATLAS RD WIDENING District(s): 10, 11



SCHEDULE:

	2015	2016	2017	2018	2019	2020	2021
Design				-			
Right of Way							
Utilities							
Construction							

FUNDING:

Phase	Referendum	*2018 Q3 Estimate
Planning & Delivery		\$2,175,227.97
Design	\$1,000,000.00	\$2,262,208.84
Right of Way	\$1,900,000.00	\$2,810,468.28
Utilities	\$1,500,000.00	\$6,707,025.43
Construction	\$13,200,000.00	\$29,141,883.00
Total:	\$17,600,000.00	\$43,096,813.52

SCOPE: The proposed scope recommends a 3-lane (2 travel lanes with a center turn lane) widened roadway from Bluff Road to Shop Road and then a 5-lane (4 travel lanes with a center turn lane) roadway from Shop Road to Garners Ferry Road. These improvements will accommodate bicyclists through the use of 4-foot on-street bike lanes and provide for pedestrians through the use of 5-foot sidewalks constructed behind the curb.

PHASE: Right of Way Phase

STATUS: Right-of-Way acquisition is nearing completion. Both railroads have approved the project and construction agreements are being finalized. City of Columbia utility relocation design services are underway. The roadway plans are 95% complete. Construction is anticipated to begin in 2019.



PROJECT: 272 BLUFF ROAD PHASE 2 IMPROVEMENTS District(s): 10



SCHEDULE:

	2015	2016	2017	2018	2019	2020	2021	2022
Design				-				
Right of Way								
Utilities								
Construction								

* Note: A new schedule will be developed upon execution of the revised scope.

FUNDING:

Phase	Referendum	*2018 Q3 Estimate
Planning & Delivery		\$857,805.90
Design		\$2,062,358.47
Right of Way		\$518,760.00
Utilities		\$689,305.92
Construction	\$9,800,000.00	\$5,473,605.41
Total:	\$9,800,000.00	\$9,601,835.70

Note: 16.7M listed in Referendum for Phases 1 & 2. Currently allocated: 6.9M to Phase 1 (which includes an additional 2.4M in outside funding) and remaining 9.8M to Phase 2.

SCOPE: The proposed scope recommends resurfacing and constructing shared-used paths on both sides of the roadway from National Guard Rd/Berea Rd to South Beltline Blvd.

PHASE: Design Phase

STATUS: Richland County Council approved to revise the project scope from a five-lane widening with bicycle and pedestrian accommodations to shared-use paths on both sides of the roadway with resurfacing on June 5, 2018. Preliminary field reviews and scoping discussions are on-going.



PROJECT: 273 BLYTHEWOOD RD WIDENING (SYRUP MILL ROAD TO I-77) District(s): 02



SCHEDULE:

	2016	2017	2018	2019	2020	2021
Design				-		
Right of Way						
Utilities						
Construction						

FUNDING:

Phase	Referendum	*2018 Q3 Estimate
Planning & Delivery		\$704,215.58
Design	\$500,000.00	\$924,419.36
Right of Way	\$900,000.00	\$2,477,303.75
Utilities	\$700,000.00	\$1,087,061.52
Construction	\$5,900,000.00	\$10,056,696.13
Total:	\$8,000,000.00	\$15,249,696.34

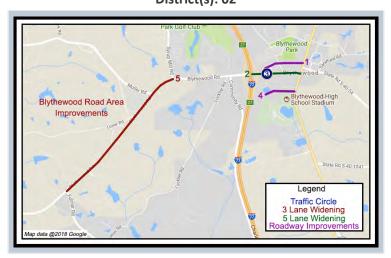
SCOPE: The proposed scope recommends a 5-lane (4 travel lanes with a center turn lane) improvement from I-77 west to Syrup Mill Road. Provisions for bicycle and pedestrian accommodation are proposed through the construction of offset, shared-use paths. This project also includes the Phase 2 roundabout at the intersection of Community Rd and Cobblestone.

PHASE: Right of Way Phase

STATUS: The On-Call Engineering Team (OET) design services continues for development of Construction Plans. Rightof-Way Authorization was received on October 22, 2018. Responsibility of shared-use path maintenance to be resolved via a maintenance agreement between the County and the South Carolina Department of Transportation (SCDOT).



PROJECT: 274 BLYTHEWOOD ROAD AREA IMPROVEMENTS District(s): 02



SCHEDULE:

	2018	2019	2020
Design			

FUNDING:

Phase	Referendum	*2018 Q3 Estimate
Planning & Delivery		\$1,450,714.84
Design	\$1,200,000.00	\$682,026.47
Right of Way	\$2,300,000.00	\$2,337,600.00
Utilities	\$1,700,000.00	\$2,337,600.00
Construction	\$15,800,000.00	\$19,378,708.70
Total:	\$21,000,000.00	\$26,186,650.01

SCOPE: The proposed scope recommends roadway improvements in the Blythewood Road area specific to a prioritized listing as provided by the Town of Blythewood.

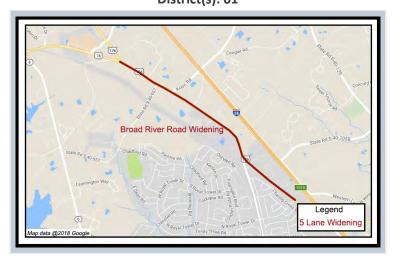
- Priority #1 McNulty Street from Main Street to Blythewood Road;
- Priority #2 Blythewood Road from I-77 to Main Street;
- Priority #3 Traffic Circle at Blythewood Road and Creech Road;
- Priority #4 Creech Road extension to Main Street;
- Priority #5 Blythewood Road from Syrup Mill Road to Fulmer Road.

PHASE: Design Phase

STATUS: The On-Call Engineering Team (OET) design services are underway for the development of preliminary design and plans. A public meeting is scheduled for January 24, 2018 from 5-7 pm at Doko Manor in Blythewood, SC.



PROJECT: 275 BROAD RIVER RD WIDENING District(s): 01



SCHEDULE:

	2016	2017	2018	2019	2020	2021	2022	2023	2024
Design									
Right of Way									
Utilities									
Construction									

FUNDING:

Phase	Referendum	*2018 Q3 Estimate
Planning & Delivery		\$6,678,452.17
Design	\$1,600,000.00	\$2,373,939.85
Right of Way	\$3,200,000.00	\$5,220,601.75
Utilities	\$2,400,000.00	\$9,636,107.08
Construction	\$21,800,000.00	\$23,198,709.71
Total:	\$29,000,000.00	\$47,107,810.56

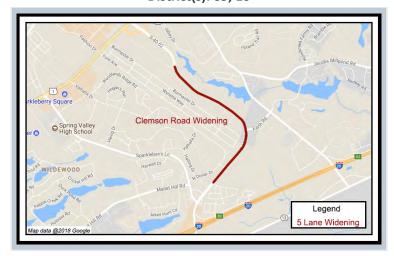
SCOPE: The proposed scope recommends a 5-lane section (4 travel lanes and a center turn lane) between Royal Tower Drive and Dutch Fork Road. Bicycle and pedestrian accommodations shall include on-street bike lanes and sidewalks.

PHASE: Design Phase

STATUS: The On-Call Engineering Team (OET) design services are underway, to include design modifications and additional project data collections. OET / County continued negotiations for contract modification to conduct necessary design modifications.



PROJECT: 276 CLEMSON RD WIDENING District(s): 09, 10



SCHEDULE:

	2015	2016	2017	2018	2019	2020	2021	2022
Design			-	-				
Right of Way								
Utilities								
Construction								

FUNDING:

Phase	Referendum	*2018 Q3 Estimate
Planning & Delivery		\$1,220,351.26
Design	\$1,300,000.00	\$1,470,436.63
Right of Way	\$2,600,000.00	\$598,055.00
Utilities	\$1,900,000.00	\$1,582,732.11
Construction	\$17,600,000.00	\$18,376,551.13
Total:	\$23,400,000.00	\$23,248,126.13

Note: Funding for this project includes \$800K in Federal Safety funds, per agreement with SCDOT (IGA-25-14(2)) and a \$180K Federal TAP Grant.

SCOPE: The proposed scope recommends a 5-lane section (4 travel lanes and a center turn lane) from Old Clemson Road to Sparkleberry Crossing with shared-use paths for bicyclists and pedestrians between Old Clemson Road and Chimneyridge Drive.

PHASE: Construction Phase

STATUS: SCDOT provided the Notice-to-Proceed for the project advertisement on October 31, 2018. The project was advertised for construction on November 5, 2018. The bid opening will be December 5, 2018.



PROJECT: 277 HARDSCRABBLE RD WIDENING District(s): 02, 07, 08, 09



FUNDING:

Phase	Referendum	*2018 Q3 Estimate			
Construction	\$29,860,800.00	\$29,860,800.00			
Total:	\$29,860,800.00	\$29,860,800.00			
Note: The Richland Penny Program is funding \$29,86M for this project, SCDOT/COATS					

Note: The Richland Penny Program is funding \$29.86M for this project. SCDOT/COATS is funding the remaining cost.

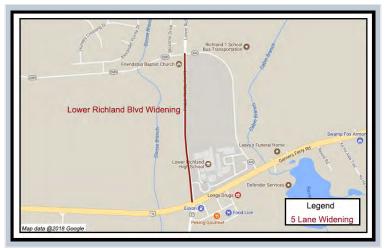
SCOPE: The proposed scope includes widening Hard Scrabble Road to four travel lanes and adding a center merge/turn lane. The project will extend from Farrow Road to Kelly Mill Road. Sidewalks, bicycle lanes, and intersection improvements are included. The Richland Penny Program is funding \$29.86 million towards this \$90 million construction contract. SCDOT/COATS is funding the remaining costs. This project is being managed by the South Carolina Department of Transportation (SCDOT) and the Richland Penny Program is providing limited CEI services.

PHASE: Construction Phase

STATUS: Utility relocation work continues throughout the project. Roadwork is progressing throughout the project in areas free of utility conflicts. Asphalt work will begin late 2018 and bridge work is anticipated to begin this Winter if utility conflicts are resolved.



PROJECT: 279 LOWER RICHLAND BLVD WIDENING (RABBIT RUN RD TO GARNERS FERRY RD) District(s): 11



SCHEDULE:

	2018	2019	2020
Design			

* Note: Project is only scoped to 30% under current service order. Final design services to be contracted upon completion of preliminary design services.

FUNDING:

Phase	Referendum	*2018 Q3 Estimate
Planning & Delivery		\$366,399.16
Design	\$400,000.00	\$1,122,239.83
Right of Way	\$700,000.00	\$630,000.00
Utilities	\$500,000.00	\$630,000.00
Construction	\$4,500,000.00	\$4,216,126.83
Total:	\$6,100,000.00	\$6,964,765.82

SCOPE: The proposed scope recommends a 5-lane section (4 travel lanes and a center turn lane) between Rabbit Run and Garners Ferry Road and will include bicycle and pedestrian accommodations.

PHASE: Design Phase

STATUS: Preliminary design continues. A Public Meeting is scheduled for February 28, 2019 at Lower Richland High School Sherriff's Annex.



PROJECT: 280 NORTH MAIN STREET (PHASES IA2 & III; II & IV) WIDENING District(s): 04



SCHEDULE:

	2015	2016	2017	2018	2019	2020
Right of Way						
Utilities						
Construction						

FUNDING:

Phase	Referendum	*2018 Q3 Estimate
Planning & Delivery		\$4,597,766.77
Design		\$920,941.04
Right of Way		\$2,076,626.85
Utilities		\$10,631,635.69
Construction	\$30,000,000.00	\$43,941,492.38
Total:	\$30,000,000.00	\$62,168,462.73

Note: Additional funding for this project includes a \$16.7M Tiger Grant, a \$1.3M Earmark, \$5.8M from City of Columbia for water and sewer work, and \$5.4M from Richland Penny Intersections.

SCOPE: The proposed scope recommends improving the existing deteriorating roadway surface by repaving, improving roadway aesthetics by using imprinted and textured pavement stamping for designated crosswalks and landscape improvements where appropriate, improving night safety with street lighting, and improving pedestrian routes and crosswalks. Other proposed improvements include relocating overhead utilities to underground. In addition to \$35.4M in funding from the Richland Transportation Penny program (\$5.4M from Intersections), this project is also being funded with a \$16.7M Tiger Grant, a \$1.3M Federal Earmark and \$5.8M from the City of Columbia for water and sewer work.

PHASE: Construction Phase

STATUS: The project is in the final stages of utility relocation with SCE&G's power duct bank at 95% complete, the water line relocation at 99% complete, the sewer rehabilitation at 90% complete, and the joint use duct bank (JUDB) construction at 95% complete. Utilities continued to move into the JUDB between Sunset Drive and Monticello Road and are expected to complete relocation by the end of December. Underground power conversions continue in Phase 2 & Phase 4. Storm drainage installation continues near the N. Main Street and Sunset Drive intersection. Build up of sidewalks has begun between Anthony Street and the railroad trestle. Daily lane closures along N. Main St. should be expected for construction, specifically north and south bound from Anthony St. to Miller Ave. and north bound from Monticello Rd. to Fuller Ave.



PROJECT: 281 PINEVIEW RD IMPROVEMENTS District(s): 10, 11



SCHEDULE:

	2015	2016	2017	2018	2019	2020	2021
Design							
Right of Way							
Utilities							
Construction							

* Note: A new schedule will be developed upon execution of the revised scope.

FUNDING:

Phase	Referendum	*2018 Q3 Estimate
Planning & Delivery		\$591,598.22
Design	\$1,000,000.00	\$2,178,714.95
Right of Way	\$2,000,000.00	\$954,220.50
Utilities	\$1,500,000.00	\$687,721.77
Construction	\$13,700,000.00	\$4,644,710.48
Total:	\$18,200,000.00	\$9,056,965.92

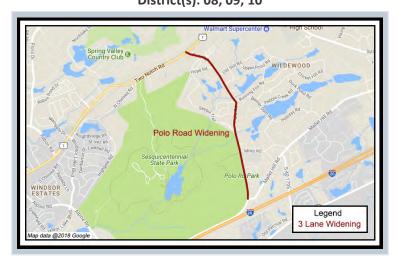
SCOPE: The proposed scope recommends constructing a shared-used path on one side of the roadway, from Bluff Rd to Garners Ferry Rd.

PHASE: Design Phase

STATUS: Preliminary plans have been developed per direction from Richland County to modify the project design to provide only bike/pedestrian accommodations along the project corridor, via a shared-use path on one side of the road. Responsibility of shared-use path maintenance to be resolved via a maintenance agreement between the County and South Carolina Department of Transportation (SCDOT). Project currently on-hold pending direction of project scope of work.



PROJECT: 282 POLO RD WIDENING District(s): 08, 09, 10



SCHEDULE:

	2018	2019	2020			
Design						

* Note: Project is only scoped to 30% under current service order. Final design services to be contracted upon completion of preliminary design services.

FUNDING:

Phase	Referendum	*2018 Q3 Estimate
Planning & Delivery		\$868,408.16
Design	\$700,000.00	\$1,163,223.33
Right of Way	\$1,400,000.00	\$1,440,000.00
Utilities	\$1,100,000.00	\$1,440,000.00
Construction	\$9,600,000.00	\$11,026,658.54
Total:	\$12,800,000.00	\$15,938,290.03

SCOPE: The proposed scope recommends a three-lane (two lanes with center turn lane) widened roadway from Two Notch Road to Mallet Hill Road with bicycle and pedestrian accommodations.

PHASE: Design Phase

STATUS: Preliminary design continues. A Public Meeting will be held January 31, 2019 at Northeast Presbyterian Church from 5-7 pm.



PROJECT: 283 SHOP RD WIDENING District(s): 10



SCHEDULE:

	2015	2016	2017	2018	2019	2020	2021	2022	2023
Design		-			•	-			
Right of Way									
Utilities									
Construction									

FUNDING:

Phase	Referendum	*2018 Q3 Estimate
Planning & Delivery		\$3,565,230.16
Design	\$1,800,000.00	\$2,625,089.57
Right of Way	\$3,600,000.00	\$12,565,716.31
Utilities	\$2,700,000.00	\$18,126,414.29
Construction	\$25,000,000.00	\$24,683,148.01
Total:	\$33,100,000.00	\$61,565,598.34

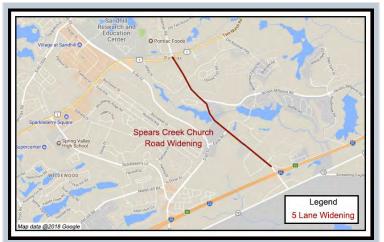
SCOPE: The proposed scope recommends a 5-lane (4 travel lanes with a center turn lane) widened roadway with offset, shared use paths along both sides of the road (for bicycle and pedestrian accommodations) on Shop Road from George Rogers Boulevard to South Beltline Boulevard. The project will include an intersection realignment and reconstruction at George Rogers Blvd.

PHASE: Design Phase

STATUS: Final Right-of-Way plans were submitted to South Carolina Department of Transportation (SCDOT) on October 30, 2018, requesting Right-of-Way Authorization. Responsibility of shared-use path maintenance to be resolved via a maintenance agreement between the County and SCDOT.



PROJECT: 284 SPEARS CREEK CHURCH RD WIDENING District(s): 09, 10



FUNDING:

Phase	Referendum	*2018 Q3 Estimate
Planning & Delivery		\$2,871,756.15
Design	\$1,500,000.00	\$1,673,126.10
Right of Way	\$2,900,000.00	\$3,375,000.00
Utilities	\$2,200,000.00	\$3,375,000.00
Construction	\$20,000,000.00	\$24,705,117.75
Total:	\$26,600,000.00	\$36,000,000.00

SCOPE: The proposed scope recommends a 5-lane (4 travel lanes and a center turn lane) section to accommodate the traffic between Two Notch Road and Jacobs Millpond Road (just north of I-20).

PHASE: Design Phase

STATUS: The On-Call Engineering Team (OET) contract for design services awaits County execution. Per County direction, the contract will require (3) readings and a public hearing prior to execution due to change in project termini from referendum.



PROJECT: 293 BULL ST. AND ELMWOOD AVE. INTERSECTION District(s): 04



SCHEDULE:

	2017	2018	2019	2020
Design	[
Right of Way				
Utilities				
Construction				

FUNDING:

Phase	Referendum	*2018 Q3 Estimate
Planning & Delivery		\$161,277.52
Design	\$100,000.00	\$385,486.81
Right of Way	\$200,000.00	\$123,664.00
Utilities	\$200,000.00	\$629,129.49
Construction	\$1,500,000.00	\$1,969,270.29
Total:	\$2,000,000.00	\$3,268,828.11

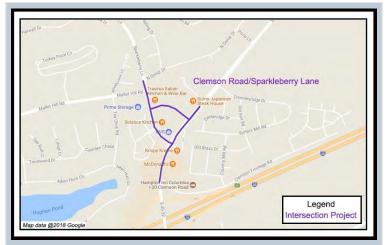
SCOPE: The proposed scope recommends that Elmwood Avenue have an additional lane constructed on the south side of Elmwood Avenue beginning at Marion Street and ending at the Bull Street intersection to provide eight lanes and a raised concrete median. The existing southbound right-turn lane from Bull Street to Elmwood Avenue is proposed to be converted to a channelized free flow movement. Bull Street is proposed to be restriped to add an additional northbound through lane and remove the southbound dedicated right turn onto Calhoun Street. The leg of Elmwood Avenue that is used as the entrance to the old Department of Mental Health Facility will retain the existing lane configurations.

PHASE: Right of Way Phase

STATUS: Right-of-Way acquisition is underway. Design is approximately 95% complete. Construction is anticipated in 2019.



PROJECT: 295 CLEMSON RD. AND SPARKLEBERRY LN. (TO MALLET HILL RD.) INTERSECTION District(s): 09, 10



SCHEDULE:

	2015	2016	2017	2018	2019	2020	2021
Design							
Right of Way							
Utilities							
Construction							

FUNDING:

Phase	Referendum	*2018 Q3 Estimate
Planning & Delivery		\$716,282.37
Design	\$300,000.00	\$1,368,773.90
Right of Way	\$600,000.00	\$5,887,572.60
Utilities	\$400,000.00	\$1,266,167.33
Construction	\$3,800,000.00	\$7,558,834.26
Total:	\$5,100,000.00	\$16,797,630.46

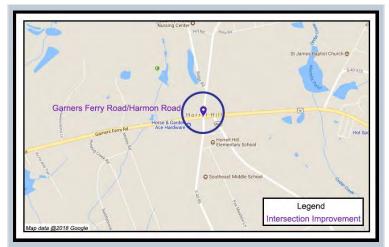
SCOPE: The proposed scope recommends improvements to the Clemson Road and Sparkleberry Lane intersection to increase intersection capacity. The project limits along Clemson Road begin at the Corporate Park Drive/Frontage Road intersection and end at Sparkleberry Crossing Road intersection and the limits along Sparkleberry Lane begin at Clemson Road and end at Mallet Hill Drive.

PHASE: Design Phase

STATUS: The South Carolina Department of Transportation (SCDOT) provided comments on October 24, 2018 regarding the previously submitted Final Right-of-Way Plans. SCDOT has stated Right-of-Way Authorization will be provided upon clarification of one comment related to signage. Responsibility of shared-use path maintenance to be resolved via a maintenance agreement between the County and South Carolina Department of Transportation (SCDOT).



PROJECT: 297 GARNERS FERRY RD. AND HARMON RD. INTERSECTION District(s): 11



SCHEDULE:

	2017	2018	2019	2020
Design				
Right of Way				
Utilities				
Construction				

FUNDING:

Phase	Referendum	*2018 Q3 Estimate
Planning & Delivery		\$73,957.99
Design	\$200,000.00	\$163,637.71
Right of Way	\$300,000.00	\$73,993.00
Utilities	\$200,000.00	\$179,236.92
Construction	\$1,900,000.00	\$908,734.64
Total:	\$2,600,000.00	\$1,399,560.26

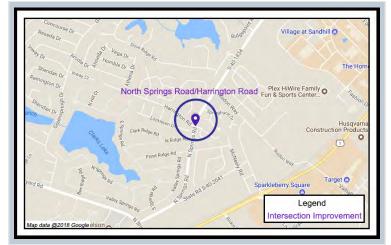
SCOPE: The proposed scope recommends that Garners Ferry Road be widened to provide a dedicated right turn lane onto Harmon Road. It is also proposed to provide widening along Harmon Road to provide turn lanes. No modifications to Horrell Hill Road are proposed with this project. Modifications to the existing traffic signal would be required to revise signal timing and phasing and installation of new signal equipment.

PHASE: Right of Way Phase

STATUS: Right-of-Way Acquisitions services are currently underway. Preliminary Construction (95% complete) plan comments were provided on October 4, 2018 per South Carolina Department of Transportation (SCDOT) review of the plans.



PROJECT: 301 NORTH SPRINGS RD. AND HARRINGTON RD. INTERSECTION District(s): 08, 09



SCHEDULE:

	2017	2018	2019	2020
Design				
Right of Way				
Utilities				
Construction				

FUNDING:

Phase	Referendum	*2018 Q3 Estimate
Planning & Delivery		\$72,419.91
Design	\$100,000.00	\$174,924.37
Right of Way	\$200,000.00	\$99,954.90
Utilities	\$200,000.00	\$97,466.36
Construction	\$1,500,000.00	\$938,630.30
Total:	\$2,000,000.00	\$1,383,395.84

SCOPE: The proposed scope recommends that North Springs Road be widened to provide a left turn lane for both the northbound and southbound directions while providing additional widening along Harrington Road to increase turning storage.

PHASE: Right of Way Phase

STATUS: Right-of-Way Acquisitions services are currently underway. Preliminary Construction (95% complete) plan comments were provided on October 4, 2018 per South Carolina Department of Transportation (SCDOT) review of the plans.



PROJECT: 303 SCREAMING EAGLE RD. AND PERCIVAL RD. INTERSECTION District(s): 09, 10



SCHEDULE:

	2017	2018	2019	2020
Design				
Right of Way				
Utilities				
Construction				

FUNDING:

Phase	Referendum	*2018 Q3 Estimate
Planning & Delivery		\$150,368.04
Design	\$100,000.00	\$312,217.50
Right of Way	\$100,000.00	\$29,700.00
Utilities	\$100,000.00	\$235,065.46
Construction	\$700,000.00	\$2,417,544.36
Total:	\$1,000,000.00	\$3,144,895.36

SCOPE: The proposed scope recommends realigning Screaming Eagle Road to bring the angle of the intersection closer to 90 degrees which will improve safety as well as widening Screaming Eagle Road to provide left and right turn lanes to improve capacity. Percival Road will also be widened to provide a left turn lane onto Screaming Eagle Road.

PHASE: Right of Way Phase

STATUS: Right-of-Way Acquisitions services are currently underway. Preliminary Construction (95% complete) plan comments were provided on October 4, 2018 per South Carolina Department of Transportation (SCDOT) review of the plans.



PROJECT: 290 SHOP ROAD EXTENSION PHASE 1 District(s): 10



SCHEDULE:

	2015	2016	2017	2018	2019
Design					
Right of Way					
Utilities					
Construction					

FUNDING:

Phase	Referendum	*2018 Q3 Estimate
Planning & Delivery		\$2,507,905.14
Design	\$4,000,000.00	\$670,714.01
Right of Way	\$8,000,000.00	\$214,415.31
Utilities	\$6,000,000.00	\$1,557,537.94
Construction	\$53,800,000.00	\$29,012,864.81
Total:	\$71,800,000.00	\$33,963,437.21

Note: Funding for this project includes \$282K from city of Columbia and \$3.5M Economic Development for Utility work. \$71.8M in Referendum for Phases 1 & 2. Funds remaining at completion of Phase 1 will be allocated to Phase 2.

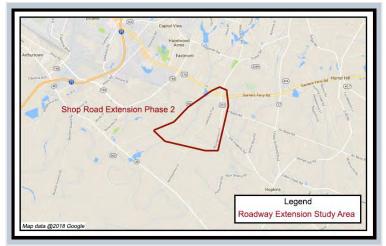
SCOPE: Extend Shop Road from Pineview Road to Longwood Road for approximately 1 mile. This is a 4-lane divided highway and will include a structure over Reeder Point Branch.

PHASE: Construction Phase

STATUS: 2' shoulder widening of the existing section of Shop Road and the associated asphalt overlay along Pineview and the North Bound side of Shop Road has now been completed. Ditch installation and building of sediment ponds continues throughout the project. The placement of concrete pavement has resumed on the westbound lane approaching Longwood.



PROJECT: 324 SHOP ROAD EXTENSION PHASE 2 District(s): 10, 11



SCHEDULE:

	2018	2019	2020
Design		- 	
* Noto: Drojact is an	ly scanad to 20% under current of	sonvice order. Final design convice	s to be contracted upon

* Note: Project is only scoped to 30% under current service order. Final design services to be contracted upon completion of preliminary design services

FUNDING:

Phase	Referendum	*2018 Q3 Estimate			
Planning & Delivery		\$2,442,330.13			
Design		\$2,861,024.00			
Right of Way		\$3,160,000.00			
Utilities		\$5,953,500.00			
Construction		\$26,896,383.91			
Total:	\$0.00	\$41,313,238.04			
Note: \$71.8M was identified in the Referendum for Shop Road Extension Phases 1 & 2.					

Funds remaining at completion of Phase 1 will be allocated to Phase 2.

SCOPE: The proposed scope recommends extending Shop Road, from its Phase 1 terminus at S-960 (Longwood Road), east and north easterly to its future terminus at the intersection of US Route 378 (Garners Ferry Road) / S-222 (Trotter Road / Old Hopkins Road). The proposed new location roadway will consist of a two-lane with four-foot shoulder and ditch section. The project also includes three new location bridges.

PHASE: Design Phase

STATUS: Preliminary design services continues. A Public Meeting is scheduled for December 6, 2018 at Bluff Road Park from 5 - 7 pm.



PROJECT: 321 INNOVISTA TRANSPORTATION RELATED PROJECTS 2 - GREENE STREET PHASE 2 District(s): 05



SCHEDULE:

	2015	2016	2017	2018	2019	2020	2021
Design							
Right of Way							
Utilities							
Construction							

FUNDING:

Referendum	*2018 Q3 Estimate
	\$1,527,601.51
	\$1,322,534.00
	\$3,023,795.13
	\$3,073,700.03
\$31,000,000.00	\$19,069,820.20
\$31,000,000.00	\$28,017,450.87
	\$31,000,000.00

Note: \$50M in Referendum for Phases 1, 2 and 3. Currently allocated: \$19M to Phase 1 and \$31M to Phase 2. Funds remaining at completion of Phases 1 and 2 will be allocated to Phase 3.

SCOPE: This project consists of converting Greene Street from a 4-lane and 2-lane roadway to a 3-lane curb and gutter roadway with sidewalks and dedicated bike lanes from Huger Street to Gadsden Street. Additionally, this project includes a new bridge over the Norfolk Southern and CSX railroads to reconnect Greene Street.

PHASE: Right of Way Phase

STATUS: The design and plan development are approximately 98% complete. Right-of-Way acquisition and railroad coordination is on-going. City of Columbia and the County are developing an Inter-Governmental Agreement (IGA) for the project.



PROJECT: 330 BROAD RIVER CORRIDOR NEIGHBORHOOD IMPROVEMENTS District(s): 02, 04, 05



SCHEDULE:

	2018	2019	2020
Design			·

Note: Schedule dates are for completion of Phase 1 (concept design) only.

FUNDING:

Phase	Referendum	*2018 Q3 Estimate
Planning & Delivery	\$1,006,780.44	\$1,139,862.99
Design	\$2,800,000.00	\$2,800,000.00
Right of Way	\$5,600,000.00	\$5,600,000.00
Utilities	\$1,500,000.00	\$1,500,000.00
Construction	\$9,528,719.56	\$9,395,637.01
Total:	\$20,435,500.00	\$20,435,500.00

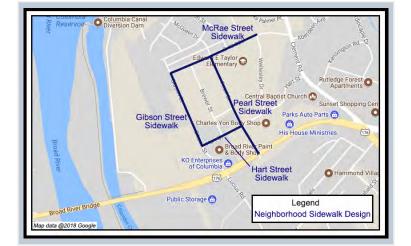
SCOPE: The scope of the proposed neighborhood improvement project(s) will be determined in Phase 1 (concept phase) of this project. Project(s) and scope options will be selected directly from the approved Richland County Neighborhood Master Plan and refined based upon public and stakeholder input and available funding.

PHASE: Design Phase

STATUS: Phase 1 concept design continues. A Public Meeting is being scheduled for March 7, 2019.



PROJECT: 325 BROAD RIVER NEIGHBORHOOD IMPROVEMENTS



SCHEDULE:

	2015	2016	2017	2018	2019
Design					
Construction					

FUNDING:

Phase	Referendum	*2018 Q3 Estimate
Planning & Delivery		\$146,483.90
Design		\$268,709.85
Right of Way		\$3,360.00
Utilities		\$72,315.00
Construction	\$1,607,000.00	\$1,296,131.26
Total:	\$1,607,000.00	\$1,787,000.01

Note: Funding includes \$180K Federal TAP Grant.

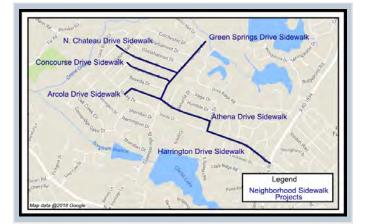
SCOPE: The Broad River Neighborhood Master Plan includes four projects that are included in the Transportation Penny Program. The four projects, selected through a process of public input, include sidewalks and some street-scape enhancements. The projects included are: McRae Street Sidewalk, Gibson Street Sidewalk, Pearl Street Sidewalk and Hart Street Sidewalk. The design of this project was delivered in two phases: Phase 1 consisted of developing a conceptual report outlining proposed scope of work based on stakeholder and public input. Phase 2 consisted of implementation and development of final design according to the recommendations from Phase 1.

Sub-Projects	District(s)	Status
1 McRae Street Sidewalk (Wellesley Dr. to Gibson St.)	04	Construction Phase
2 Gibson Street Sidewalk (McRae St. to Hart St.)	04	Construction Phase
3 Pearl Street Sidewalk (McRae St. to Broad River Rd.)	04	Construction Phase
4 Hart Street Sidewalk (Gibson St. to Pearl St.)	04	Construction Phase

STATUS: Project to be advertised for bids in early December 2018.



PROJECT: 327 CANDLEWOOD NEIGHBORHOOD IMPROVEMENTS



SCHEDULE:

	2016	2017	2018	2019
Design				
Utilities				
Construction				

*Note: The schedule dates are for completion of Phase 2 and Phase 3.

FUNDING:

Phase	Referendum	*2018 Q3 Estimate
Planning & Delivery		\$121,413.52
Design		\$175,860.83
Right of Way		\$10,000.00
Utilities		\$82,786.39
Construction	\$1,850,000.00	\$1,459,939.26
Total:	\$1,850,000.00	\$1,850,000.00

SCOPE:

The scope of the proposed neighborhood improvement project was determined in Phase 1 (concept phase) of this project. The project scope was selected directly from the approved Richland County Neighborhood Master Plan and refined based on public and stakeholder input and available funding. Phase 2 includes design and construction of the following: 1) Harrington Drive Sidewalk, 2) Athena Drive Sidewalk, and 3) Green Springs Drive Sidewalk. Phase 3 includes design and construction of the following: 1) Arcola Drive Sidewalk, 2) Concourse Drive Sidewalk, and 3) N. Chateau Drive Sidewalk.

Sub-Projects	District(s)	Status
1 Arcola Drive Sidewalk (Athena Dr. to Inway Dr.)	08	Construction Phase
2 Athena Drive Sidewalk (Harrington Dr. to Arcola Dr.)	08	Construction Complete
3 Concourse Drive Sidewalk (Green Springs Dr. to Sommerset Dr.)	08	Construction Phase
4 Green Springs Drive Sidewalk (Arcola Dr. to Seton Hall Dr.)	08	Construction Complete
5 Harrington Drive Sidewalk (North Springs Rd. to Athena Dr.	08	Construction Complete
6 North Chateau Drive Sidewalk (Green Springs Dr. to Cane Brake Cir.)	08	Construction Phase

STATUS: Phase 2 Construction is considered substantially complete as of November 19, 2018. Phase 3 bids were opened on October 17, 2018. A recommendation to award will be presented to Council for approval on December 4, 2018.

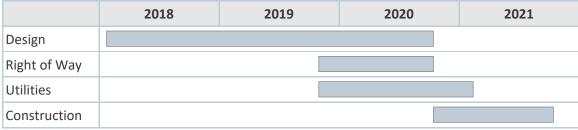


PROJECT: 328 CRANE CREEK NEIGHBORHOOD IMPROVEMENTS



SCOPE: The scope of this project was determined in Phase 1 (concept phase) and was selected directly from the approved Richland County Neighborhood Master Plan and refined based public and stakeholder input and available funding. The project will be further broken down into two phases. Phase 2 will include (1) new sidewalk and streetscape improvements along Blue Ridge Terrace, Heyward Brockington Road, and Crane Church Road; and (2) streetscape improvements along Monticello Road. Phase 3 will include new sidewalks along Dakota Drive, Seagull Lane, Roberson Street, and Lincolnshire North Drive.

SCHEDULE:



Note: The schedule dates are for completion of Phase 1 and Phase 2.

FUNDING:

Phase	Referendum	*2018 Q3 Estimate
Planning & Delivery	\$466,888.11	\$619,118.60
Design	\$2,076,000.00	\$2,076,000.00
Right of Way	\$14,000.00	\$100,000.00
Utilities	\$1,550,000.00	\$1,550,000.00
Construction	\$10,278,111.89	\$10,039,881.40
Total:	\$14,385,000.00	\$14,385,000.00

Sub-Projects	District(s)	Status
1 Blue Ridge Terrace Sidewalk and Streetscape	07	Design Phase
2 Heyward Brockington Road Sidewalk and Streetscape	07	Design Phase
3 Crane Church Road Sidewalk and Streetscape	07	Design Phase
4 Dakota Drive Sidewalk	07	Design Phase
5 Seagull Lane Sidewalk	07	Design Phase
6 Roberson Street Sidewalk	07	Design Phase
7 Lincolnshire North Drive Sidewalk	07	Design Phase
8 Monticello Road Streetscape	04	Design Phase

STATUS: The Notice to Proceed was issued to the On-Call Engineering Team (OET) on October 25, 2018 for Phase 2 design services. Preliminary design is underway.

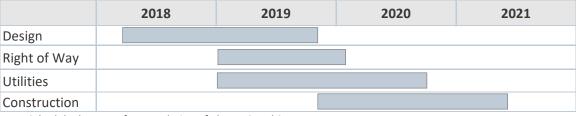


PROJECT: 326 DECKER BLVD/WOODFIELD PARK NEIGHBORHOOD IMPROVEMENTS



SCOPE: The scope of the proposed neighborhood improvement project was determined in Phase 1 (concept phase) of this project. The project scope was selected directly from the approved Richland County Neighborhood Master Plan and refined based on public and stakeholder input and available funding. The project will be further broken down into two phases. Phase 2 will include design and plan development for Brookfield Sidewalk, Faraway Sidewalk and the Chatsworth Pedestrian Connector. Phase 3 will include Decker Blvd Streetscape improvements including intersection improvements along Decker Blvd.

SCHEDULE:



Note: Schedule dates are for completion of Phases 2 and 3.

FUNDING:

Phase	Referendum	*2018 Q3 Estimate
Planning & Delivery		\$608,383.00
Design		\$1,024,869.40
Right of Way		\$963,300.00
Utilities		\$1,166,098.35
Construction	\$12,343,000.00	\$9,393,349.25
Total:	\$12,343,000.00	\$13,156,000.00

Note: Funding includes \$813K in CTC Resurfacing funds.

Sub-Projects	District(s)	Status
1 Brookfield Sidewalk (Decker Blvd. to Richland Northeast High School)	08	Design Phase
2 Faraway Drive Sidewalk (Decker Blvd. to Willowby St.)	08	Design Phase
3 Chatsworth Pedestrian Connector (Chatsworth Rd. to Brookfield Rd.)	08	Design Phase
4 Decker Boulevard Streetscape (Trenholm Rd. to Brookfield Rd.)	03, 08	Design Phase
5 Decker Boulevard Streetscape (Brookfield Rd. to Percival Rd.)	08, 10	Design Phase
6 Decker Blvd/Trenholm Rd Pedestrian Intersection Improvement	03, 08	Design Phase
7 Decker Blvd/O'Neil Ct Pedestrian Intersection Improvements	08	Design Phase
8 Decker Blvd/Brookfield Rd Pedestrian Intersection Improvements	08	Design Phase
9 Decker Blvd/Faraway Dr Pedestrian Intersection Improvements	08	Design Phase
10 Decker Blvd/Percival Rd Pedestrian Intersection Improvements	08, 10	Design Phase

STATUS: Plan development is on-going for both phases of the project. Phase 2 design is approximately 95% complete and includes Brookfield Sidewalk, Faraway Sidewalk and Chatsworth Connector. Phase 3 design is approximately 30% complete and includes Decker Blvd Streetscape and Decker Blvd Intersection Improvements.



PROJECT: 318 SOUTHEAST RICHLAND NEIGHBORHOOD IMPROVEMENTS District(s): 11



SCHEDULE:

	2015	2016	2017	2018	2019	2020
Design						
Right of Way						
Utilities						
Construction						

FUNDING:

Phase	Referendum	*2018 Q3 Estimate
Planning & Delivery		\$375,178.90
Design		\$577,944.21
Right of Way		\$265,680.00
Utilities		\$943,996.95
Construction	\$6,696,000.00	\$4,533,199.94
Total:	\$6,696,000.00	\$6,696,000.00

SCOPE: The Southeast Richland Neighborhood Master Plan includes three projects that are included in the Transportation Penny Program. The three projects are: (1) Multi-use path on Rabbit Run from Garners Park Road to Lower Richland Blvd; (2) Multi-use path on Lower Richland Blvd from Rabbit Run to the High School; (3) Garners Park Road: 2-lane road on new location from US 76/378 (Garners Ferry Road)/Garners Ferry Sports Complex to S-2089 (Rabbit Run), approximately 0.5 miles. A fourth project was included to correct an existing drainage problem with Rabbit Run.

PHASE: Right of Way Phase

STATUS: Design is 99% complete and completion of final Utility reports is underway. Development of bid documents continues in anticipation of a late 2018 advertisement. Construction is anticipated to begin in early 2019.



PROJECT: 329 TRENHOLM ACRES / NEWCASTLE NEIGHBORHOOD IMPROVEMENTS District(s): 03



SCHEDULE:

	2018	2019	2020
Design			

Note: Schedule dates are for completion of Phase 1 (concept design) only.

FUNDING:

Phase	Referendum	*2018 Q3 Estimate
Planning & Delivery	\$215,679.76	\$272,053.23
Design	\$697,000.00	\$697,000.00
Right of Way	\$14,000.00	\$14,000.00
Utilities	\$590,000.00	\$590,000.00
Construction	\$3,873,978.24	\$3,817,604.77
Total:	\$5,390,658.00	\$5,390,658.00

SCOPE: The scope of the proposed neighborhood improvement project(s) will be determined in Phase 1 (concept phase) of this project. Project(s) and scope options will be selected directly from the approved Richland County Neighborhood Master Plan and refined based upon public and stakeholder input and available funding.

PHASE: Design Phase

STATUS: The Notice to Proceed was issued on August 21, 2018 to the On-Call Engineering Team (OET). Phase 1 design services (concept phase) are on-going. A Public Meeting was held on November 15, 2018 at the Trenholm Acres/Newcastle Community Center from 5-7 pm.



PROJECT: 133 CRANE CREEK GREENWAY SECTIONS A, B, AND C District(s): 04



SCHEDULE:

	2018	2019	2020
Design			

Note: Schedule dates are for completion of Phase 1 (concept design) only.

FUNDING:

Phase	Referendum	*2018 Q3 Estimate
Planning & Delivery	\$143,489.37	\$143,489.37
Design	\$395,000.00	\$395,000.00
Right of Way	\$176,000.00	\$176,000.00
Utilities	\$95,000.00	\$95,000.00
Construction	\$1,986,549.63	\$1,986,549.63
Total:	\$2,796,039.00	\$2,796,039.00

Note: Cost estimate constrained to the Referendum and to be refined upon finalization of scope during concept phase.

SCOPE: The scope of the proposed Greenway(s) will be determined in Phase 1 (concept phase) of this project and refined based on public and stakeholder input and available funding. Proposed project sections include: 1) Section A: Monticello Road to Broad River Road; 2) Section B: I-20 to Mountain Drive; 3) Section C: Peachwood Drive to Sunbelt Boulevard.

PHASE: Design Phase

STATUS: The Notice to Proceed was issued on August 30, 2018 to the On-Call Engineering Team (OET). Phase 1 design services (concept phase) are on-going. A public meeting will be held on January 15, 2019 (tentatively to be held at Eau Claire High School from 5-7 pm) to present scope options.



PROJECT: 136 GILLS CREEK A GREENWAY (FT. JACKSON BVD TO NEAR MIKELL AVE - PREVIOUSLY LAKE KATHERINE TO BLUFF RD) District(s): 06



SCHEDULE:

	2018	2019	2020
Design			
Right of Way			
Utilities			
Construction			

Note: The baseline schedule was updated to reflect Phase 2 and Phase 3 Design Services.

FUNDING:

Phase	Referendum	*2018 Q3 Estimate
Planning & Delivery		\$128,198.90
Design		\$1,037,080.78
Right of Way		
Utilities		\$151,070.00
Construction	\$2,246,160.00	\$929,810.32
Total:	\$2,246,160.00	\$2,246,160.00

SCOPE: The scope of this project was identified in Phase 1 (concept phase) of this project, and was based on public and stakeholder input, impact studies, and costs. Phase 2 scope includes approximately two thousand five hundred (2,500) linear feet of a greenway and trail with boardwalks and supporting facilities that extend along Gills Creek from S-2205 (Beecliff Drive) to S-407 (Mikell Lane). Phase 3 scope includes approximately two thousand four hundred fifty (2,450) linear feet of a greenway and trail with boardwalks and supporting facilities that extend along Gills Creek from SC 760 (Fort Jackson Boulevard) to S-2205 (Beecliff Drive).

PHASE: Design Phase

STATUS: Phase 2 and 3 design continues. Phase 2 surveys have been completed and 70% plans submitted. Phase 3 surveys are underway.



PROJECT: 140 DUTCHMAN BLVD, POLO RD/WINDSOR LAKE, AND WOODBURY/ OLD LEESBURG GREENWAYS District(s): 08



FUNDING:

Phase	Referendum	*2018 Q3 Estimate
Planning & Delivery	\$35,941.49	\$35,941.49
Design	\$110,000.00	\$110,000.00
Right of Way	\$35,000.00	\$35,000.00
Utilities	\$19,900.00	\$19,900.00
Construction	\$406,116.51	\$406,116.51
Total:	\$606,958.00	\$606,958.00
New States Transformer and the second second second	a familia de construir de la seconda de la	- Is a supficient constraint from the strain.

Note: Total cost constrained to referendum; phase costs to be refined upon finalization of scope.

SCOPE: The scope of the proposed Greenway(s) will be determined in Phase 1 (concept phase) of this project and refined based on public and stakeholder input and available funding. Proposed projects include: 1) Dutchman Boulevard Connector Greenway: Dutchman Boulevard to Lake Murray Boulevard; 2) Polo Road/Windsor Lake Boulevard Greenway: Windsor Lake Boulevard to the intersection of Alpine Road and Polo Road; 3) Woodbury/Old Leesburg Greenway project: Woodbury Drive to Old Leesburg Road.

PHASE: Design Phase

STATUS: Notice to Proceed and Service Order are pending County approval.



PROJECT: 143 SMITH/ROCKY BRANCH GREENWAY SECTIONS A, B, AND C District(s): 04



SCHEDULE:

	2018	2019	2020
Design			

Note: Schedule dates are for completion of Phase 1 (concept design) only.

FUNDING:

Phase	Referendum	*2018 Q3 Estimate
Planning & Delivery	\$89,884.99	\$89,884.99
Design	\$520,000.00	\$520,000.00
Right of Way	\$320,000.00	\$320,000.00
Utilities	\$86,000.00	\$86,000.00
Construction	\$1,731,736.01	\$1,731,736.01
Total:	\$2,747,621.00	\$2,747,621.00

Note: Cost estimate constrained to the Referendum and to be refined upon finalization of scope during concept phase.

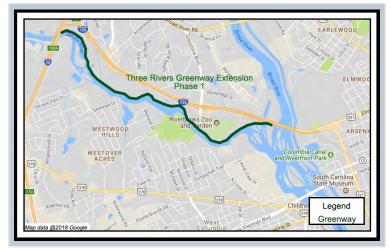
SCOPE: The scope of the proposed Greenway(s) will be determined in Phase 1 (concept phase) of this project and refined based on public and stakeholder input and available funding. Proposed project sections include: 1) Section A: Northern Three Rivers to Clement Road; 2) Section B: Clement Road to Colonial Drive;
3) Section C: Granby Park to Gervais Street.

PHASE: Design Phase

STATUS: The Public meetings are set to be held February 13, 2019 at 701 Whaley Street, and February 21, 2019 at Earlewood Center.



PROJECT: 144 THREE RIVERS GREENWAY EXTENSION PH. 1 District(s): 05



SCHEDULE:

	2015	2016	2017	2018	2018
Design		·			-
Right of Way					
Utilities					
Construction					-

FUNDING:

Phase	Referendum	*2018 Q3 Estimate
Planning & Delivery		\$723,991.87
Design		\$99,194.00
Right of Way		\$71,040.00
Utilities		\$342,742.43
Construction	\$7,902,242.00	\$6,665,273.70
Total:	\$7,902,242.00	\$7,902,242.00

SCOPE: The proposed Three Rivers Greenway Extension Ph. 1 project incorporates an 8 foot wide concrete trail that undulates from I-26 along the Saluda River, and continues past River Banks Zoo to the confluence of the Saluda and Broad Rivers. Features of the greenway will include boardwalks, a maintenance building, security lighting, renovated boat ramp, parking lot, environmentally-friendly public restrooms, signage and information kiosks.

PHASE: Construction Phase

STATUS: Twenty-six boardwalks and 95% of the concrete sidewalk is complete. The contractor is finishing the interior of Bathroom B and the Park Ranger maintenance building. Construction of the boardwalk along the millrace area is approximately 80% complete. Installation of park furniture and appurtenances is underway. The electrical and lighting installation continues.



PROJECT: 146 ALPINE RD SIDEWALK (TWO NOTCH RD TO PERCIVAL RD) District(s): 03, 08, 10



SCHEDULE:

	2015	2016	2017	2018	2019	2020	2021
Design							
Right of Way							
Utilities							
Construction							

FUNDING:

Phase	Referendum	*2018 Q3 Estimate
Planning & Delivery		\$206,717.32
Design		\$600,000.00
Right of Way		\$15,000.00
Utilities		\$324,487.09
Construction	\$1,988,175.00	\$3,276,207.67
Total:	\$1,988,175.00	\$4,422,412.08

Note: Funding includes \$803K in Federal Resurfacing funds and a \$180K Federal TAP Grant. Note: Referendum amount includes Sidewalk and Bikeway project funds.

SCOPE: Scope includes resurfacing of Alpine Rd from Two Notch Rd to Percival Rd and a sidewalk will be constructed on one side. Project includes SCDOT resurfacing funds.

PHASE: Design Phase

STATUS: On-Call Engineering Team (OET) responded to comments from South Carolina Department of Transportation (SCDOT) and were resubmitted.



PROJECT: 164 HARRISON ROAD SIDEWALK (TWO NOTCH RD. TO FOREST DR.) District(s): 03



SCHEDULE:

	2015	2016	2017	2018	2019	2020
Design				-	-	
Right of Way						
Utilities						
Construction						

FUNDING:

Phase	Referendum	*2018 Q3 Estimate
Planning & Delivery		\$122,598.03
Design		\$250,000.00
Right of Way		\$93,640.00
Utilities		\$230,574.64
Construction	\$600,000.00	\$1,138,291.71
Total:	\$600,000.00	\$1,835,104.38

SCOPE: Project consists of a 5 ft. wide sidewalk on one side of Harrison Road from Two Notch Road to Forest Drive.

PHASE: Right of Way Phase

STATUS: Comments from South Carolina Department of Transportation (SCDOT) regarding the 100% complete plans were received on 11/19/2018 and are under review.



PROJECT: 178 PERCIVAL ROAD SIDEWALK (FOREST DR TO NORTHSHORE RD, PREVIOUSLY DECKER BLVD) District(s): 06, 08, 10



SCHEDULE:

	2016	2017	2018	2019	2020
Design			-	-	
Right of Way					
Utilities					
Construction					

FUNDING:

Phase	Referendum	*2018 Q3 Estimate
Planning & Delivery		\$141,726.12
Design		\$262,105.20
Right of Way		\$7,140.00
Utilities		\$255,702.26
Construction	\$700,000.00	\$1,811,423.16
Total:	\$700,000.00	\$2,478,096.74

Note: Funding for this project includes \$2.5M in CTC funds.

SCOPE: Project consists of a 5 ft. wide concrete sidewalk on one side along Percival Road from Forest Drive to Decker Boulevard.

PHASE: Right of Way Phase

STATUS: The On-Call Engineering Team (OET) is working on responses to South Carolina Department of Transportation (SCDOT) plan review comments.



PROJECT: 180 POLO RD SIDEWALK (MALLET HILL RD TO ALPINE RD) District(s): 08, 09, 10



SCHEDULE:

	2015	2016	2017	2018	2019	2020
Design				-		
Right of Way						
Utilities						
Construction						

FUNDING:

Phase	Referendum	*2018 Q3 Estimate
Planning & Delivery		\$160,296.37
Design		\$220,000.00
Right of Way		\$352,760.00
Utilities		\$186,509.44
Construction	\$403,444.00	\$1,913,301.75
Total:	\$403,444.00	\$2,832,867.56

SCOPE: Project consists of a shared-use path along the north side of Polo Rd. from Alpine Rd. to Mallet Hill Rd.

PHASE: Right of Way Phase

STATUS: Awaiting the South Carolina Department of Transportation (SCDOT) to grant Construction Authorization.



PROJECT: 589 SIDEWALK PACKAGE "S6"



SCHEDULE:

	2015	2016	2017	2018	2019
Design					
Utilities					
Construction					

FUNDING:

Phase	Referendum	*2018 Q3 Estimate
Planning & Delivery		\$54,988.28
Design		\$124,427.01
Right of Way		\$8,300.00
Utilities		\$42,923.83
Construction	\$1,311,340.00	\$705,758.37
Total:	\$1,311,340.00	\$936,397.49

SCOPE: The scope of work for Sidewalk Package "S6" includes the construction of a sidewalk along one side of Magnolia Street (from Pinehurst Road to Two Notch Road) and School House Road (from Two Notch Rd to Ervin St).

Sub-Projects	District(s)	Status
1 Magnolia St Sidewalk (Two Notch Rd to Pinehurst Rd)	03	Construction Phase
2 School House Rd Sidewalk (Two Notch Rd to Ervin St)	03	Construction Phase

STATUS: Permanent construction signs were installed on October 29, 2018. Construction is scheduled to be completed in early 2019.



PROJECT: 745 SIDEWALK PACKAGE "S8"



SCHEDULE:

	2018	2019	2020
Construction			

FUNDING:

Phase	Referendum	*2018 Q3 Estimate
Planning & Delivery		\$7,951.89
Design		\$6,681.05
Right of Way		\$900.00
Utilities		\$5,485.64
Construction	\$701,220.00	\$109,811.59
Total:	\$701,220.00	\$130,830.17

SCOPE: Project scope includes the design and construction of 5-foot concrete sidewalks along the following roads: Pelham Drive and Tryon Street.

Sub-Projects	District(s)	Status
1 Pelham Dr Sidewalk (Gills Creek Parkway to Garners Ferry Rd)	06	Construction Phase
2 Tryon St Sidewalk (Catawba St to Heyward St)	05	Construction Phase

STATUS: Permanent construction signs were installed and clearing & grubbing was initiated on Pelham Drive.



PROJECT: 766 SIDEWALK PACKAGE "S9"



FUNDING:

Phase	Referendum	*2018 Q3 Estimate
Planning & Delivery		\$27,591.33
Design		\$5,228.11
Right of Way		\$6,390.00
Utilities		\$16,563.19
Construction	\$92,891.00	\$342,834.17
Total:	\$92,891.00	\$398,606.80

SCOPE: Project scope includes the design and construction of a 5-foot concrete sidewalk along the following road: Koon Road (Malinda Road and Farmview Street).

Sub-Projects	District(s)	Status
1 Koon Road Sidewalk (Malinda Road to Farmview Street)	03	Construction Phase

STATUS: Contract was awarded on October 2, 2018. Notice to proceed with construction will be issued following the pre-construction conference.



PROJECT: 769 SIDEWALK PACKAGE "S10"



FUNDING:

Phase	*2018 Q3 Estimate
Planning & Delivery	\$56,340.34
Design	\$39,593.20
Right of Way	\$2,859.18
Utilities	\$53,683.81
Construction	\$301,116.06
Total:	\$453,592.59

SCOPE: Project scope includes the design and construction of 5-foot concrete sidewalks along the following road: Clemson Road Phase 1 (Frontage Rd to Percival).

Sub-Projects	District(s)	Status
1 Clemson Rd Sidewalk Ph. 1 (Frontage Rd to Percival of Two Notch Rd to	09, 10	Construction Phase
Percival Rd)		

STATUS: Project Manual has been completed and sent to the County for approval. Bid advertisement is anticipated for December 2018.



PROJECT: 187 SUNSET SIDEWALK (ELMHURST ROAD TO RIVER DRIVE) District(s): 04



SCHEDULE:

	2015	2016	2017	2018	2019	2020	2021
Design				-			
Right of Way							
Utilities							
Construction							

FUNDING:

Phase	Referendum	*2018 Q3 Estimate
Planning & Delivery		\$133,165.72
Design		\$336,155.83
Right of Way		\$80,233.00
Utilities		\$360,348.46
Construction	\$364,522.00	\$1,603,676.29
Total:	\$364,522.00	\$2,513,579.30

SCOPE: Project consists of a 5 ft. wide sidewalk along the north side of Sunset Dr. from River Dr. to Elmhurst Rd.

PHASE: Design Phase

STATUS: The On-Call Engineering Team (OET) is completing Final 70% Right-of-Way plans.



PROJECT: 411 BIKEWAY PROGRAM

SCOPE: The 2016 PDT Bikeway projects are currently scoped as restriping projects and will be coordinated with the SCDOT and City of Columbia; some projects may qualify to be constructed as part of the SCDOT Resurfacing program.

Sub-Projects	District(s)	Phase
1 Beltline Blvd Bikeways (Forest Dr to Valley Rd)	03	Design Phase
2 Beltline Blvd Bikeways (Rosewood Dr to Devine St)	06	Design Phase
3 Beltline Blvd/Colonial Dr/Farrow Rd Bikeways (Harden St to Academy St)	04	Design Phase
4 Blossom St Bikeways (Assembly St to Sumter St)	05	Design Phase
5 Broad River Rd Bikeways (Bush River Rd to Greystone Blvd)	04, 05	Design Phase
6 Broad River Rd Bike Lanes (Greystone Blvd to Broad River Bridge)	04, 05	Design Phase
7 Bull St Bikeways (Elmwood Ave to Victoria St)	04	Design Phase
8 Calhoun St Bikeways (Wayne St to Harden St)	04	Design Phase
9 Clemson Rd Bikeways (Brook Hollow Dr to Summit Pky)	08	Design Phase
10 Clemson Rd Bikeways (Longtown Rd to Brook Hollow Dr)	07,08	Design Phase
11 College St Bikeways (Lincoln St to Sumter St)	04, 05	Design Phase
12 Columbiana Dr Bikeways (Lake Murray Blvd to Lexington County Line)	02	Design Phase
13 Garners Ferry Rd Bikeways (Rosewood Dr to True St)	06,11	Design Phase
14 Hampton St Bikeways (Pickens St to Harden St)	04	Design Phase
15 Huger St Bikeways (Blossom St to Gervais St)	05	Design Phase
16 Leesburg Rd Bikeways (Garners Ferry Rd to Semmes Rd)	10, 11	Design Phase
17 Lincoln St Bikeways (Blossom St to Lady St)	05	Design Phase
18 Pendleton St Bikeways (Lincoln St to Marion St)	04, 05	Design Phase
19 Pickens St Bikeways (Washington St to Rosewood Dr)	04, 05	Design Phase
20 Pickens St/Washington St/Wayne St Bikeways (Hampton St (W) to Hampton St (I)	04, 05	Design Phase
21 Rosewood Dr Bikeways (Bluff Rd to Garners Ferry Rd)	05, 06, 10	Design Phase
22 Sumter St Bikeways (Washington St to Senate St)	04	Design Phase
23 Two Notch Rd Bikeways (Head St to Albritton Rd - previously Beltline to	03	Construction Phase
Parklane)		
24 Whaley St Bike Lanes (Lincoln St to Pickens St)	05	Design Phase
25 Wheat St Bikeways (Harden St to King St)	05	Design Phase

STATUS: Coordination with the South Carolina Department of Transportation (SCDOT) and the City of Columbia to evaluate restriping and road diet plans for bike accommodations continues. A Public Meeting was held on November 7, 2018.



PROJECT: 767 PEDESTRIAN IMPROVEMENT PROJECTS



SCOPE: The following improvements are proposed to be made to these intersections: (1) Installation of ADA compliant handicap ramps where none currently exist and replacement of existing handicap ramps which are in a state of disrepair and/or do not meet standards; (2) Installation of pedestrian signal appurtenances with push buttons; (3) Installation or replacement of detectable warning surfaces; and (4) Installation or replacement of crosswalks.

SCHEDULE:

	2016	2017	2018	2019
Design				
Utilities				
Construction				

FUNDING:

Phase	Referendum	*2018 Q2 Estimate
Planning & Delivery		\$78,085.94
Design		\$38,282.87
Utilities		\$43,735.50
Construction	\$1,607,112.00	\$1,185,862.52
Total:	\$1,607,112.00	\$1,345,966.83

Sub-Projects	District(s)	Status
1 Assembly St and Calhoun St Pedestrian Improvements	04	Construction Phase
2 Assembly St and Gervais St Pedestrian Improvements	04, 05	Construction Phase
3 Assembly St and Laurel St Pedestrian Improvements	04	Construction Phase
4 Assembly St and Washington St Pedestrian Improvements	04, 05	Construction Phase
5 Blossom St and Saluda Ave Pedestrian Improvements	05	Construction Phase
6 Elmwood Ave and Park St Pedestrian Improvements	04	Construction Phase
7 Main St and Calhoun St Pedestrian Improvements	04	Construction Phase
8 Rosewood Dr and Beltline Blvd Pedestrian Improvements	05,06	Construction Phase
9 Rosewood Dr and Harden St Pedestrian Improvements	05	Construction Phase
10 Rosewood Dr and Holly St Pedestrian Improvements	05	Construction Phase
11 Rosewood Dr and Kilbourne Rd Pedestrian Improvements	05,06	Construction Phase
12 Rosewood Dr and Marion St Pedestrian Improvements	05, 10	Construction Phase
13 Rosewood Dr and Ott Rd Pedestrian Improvements	05	Construction Phase
14 Rosewood Dr and Pickens St Pedestrian Improvements	05, 10	Construction Phase
15 Two Notch Rd and Brickyard Rd Pedestrian Improvements	08, 09	Construction Phase
16 Two Notch Rd and Maingate Dr/Windsor Lake Blvd Pedestrian Improvements	03	Construction Phase
17 Two Notch Rd and Sparkleberry Ln Pedestrian Improvements	09	Construction Phase

STATUS: Project was re-advertised with an updated scope and cost estimate on August 29, 2018. Bids were received on October 3, 3018. A recommendation to award will be presented to County Council on December 4, 2018.



PROJECT: 588 DIRT ROAD PAVING PACKAGE "G"



SCHEDULE:

	2018	2019	2020
Construction			

FUNDING:

Phase	*2018 Q3 Estimate
Planning & Delivery	\$80,000.00
Utilities	\$53,372.60
Construction	\$782,482.34
Total:	\$915,854.94

Note: The referendum designated \$45M to the Dirt Roads Program.

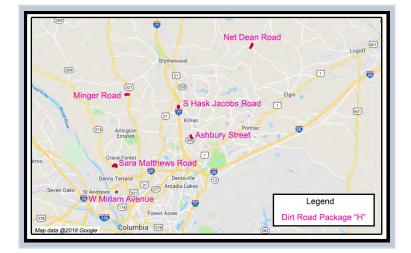
SCOPE: The work consists of complete sitework and traffic control including, but not limited to: clearing and grubbing, demolition, unclassified excavation, borrow excavation, sub-base, earth base and aggregate base courses, hot mix asphalt, pavement markings, signage, storm drainage piping and structures, grassing and erosion control measures located within Richland County.

Sub-Projects	District(s)	Status
1 Della Mae Court	02	Construction Phase
2 La Brew Drive	02	Construction Phase
3 London Avenue	02	Construction Phase

STATUS: The Notice to Proceed was issued on October 1, 2018. The contractor has begun staking the limits of the construction.



PROJECT: 719 DIRT ROAD PAVING PACKAGE "H"



SCHEDULE:

	2018	2019	2020
Construction			

FUNDING:

Phase	*2018 Q3 Estimate
Planning & Delivery	\$180,000.00
Utilities	\$154,108.71
Construction	\$1,784,183.35
Total:	\$2,118,292.06

Note: The referendum designated \$45M to the Dirt Roads Program.

SCOPE:

The work consists of complete sitework and traffic control including, but not limited to: clearing and grubbing, demolition, unclassified excavation, borrow excavation, sub-base, cement stabilized earth base, hot mix asphalt, pavement markings, signage, storm drainage piping and structures, grassing and erosion control measures located within Richland County.

Sub-Projects	District(s)	Status
1 Ashbury St Dirt Road Paving	07	Construction Phase
2 Minger Rd Dirt Road Paving	02	Construction Phase
3 W Miriam Avenue	04	Construction Phase
4 S Hask Jacobs Road	07	Construction Phase
5 Net Dean Road	02	Construction Phase
6 Sara Matthews Road	07	Construction Phase

STATUS: The Notice to Proceed with construction was issued on October 1, 2018. The contractor has begun staking the limits of construction.



PROJECT: 747 DIRT ROAD PAVING PACKAGE "I"



SCOPE: The work consists of complete sitework and traffic control including, but not limited to: clearing and grubbing, demolition, unclassified excavation, borrow excavation, sub-base, earth base and aggregate base courses, hot mix asphalt, pavement markings, signage, storm drainage piping and structures, grassing and erosion control measures located within Richland County.

Sub-Projects	District(s)	Status
1 Amick Dr	01	Construction Phase
2 Cadia Dr	03	Construction Phase
3 Julian Addy Cir	01	Construction Phase
4 Howard Coogler Rd	01	Construction Phase
5 Manus Rd	01	Construction Phase
6 Meadow Ln	11	Construction Phase
7 SE Sedgewood Rd	11	Construction Phase

STATUS: Dirt Road Package "I" is anticipated to be advertised for bid in November 2018 and notice to proceed to be issued in early 2019.



PROJECT: 331 DIRT ROAD PAVING PROJECTS YEARS 1 & 2

SCOPE: The proposed scope recommends the paving of existing dirt roads maintained by Richland County, accomplished in priority order at a rate permitted by available funding. The associated work includes public involvement, field surveys, design, rights of way acquisitions and permitting.

Sub-Projects	District(s)	Status	Sub-Projects	District(s)	Status
1 Anderson Street	10	Right of Way Phase	35 Nathan Ridge Ln	10	Design Phase
2 Barberville Loop	10	Right of Way Phase	36 New Hope Dr	7	Right of Way Phase
3 Bettys Ln	2	Right of Way Phase	37 Old Creek Rd	10	Right of Way Phase
4 Billie Jacobs Rd	11	Design Phase	38 Old Palmetto Cir	10	Right of Way Phase
5 Calvin Mays Rd	10	Right of Way Phase	39 Ollie Dailey Rd	1	Right of Way Phase
6 Country Place Ln	10	Right of Way Phase	40 Peachtree Dr	1	Right of Way Phase
7 Cyrus Weston Rd	11	Right of Way Phase	41 Pebble Shore Rd	1	Right of Way Phase
8 Dawning Ln	7	Right of Way Phase	42 Ravenbrook Rd	10	Right of Way Phase
9 Doretha Ln	10	Right of Way Phase	43 Robert McKenzie Rd	10	Right of Way Phase
10 Dry Branch Way	10	Right of Way Phase	44 Rockerfella Ln	7	Right of Way Phase
11 Eastview Dr	1	Right of Way Phase	45 Rocky Rd	11	Design Phase
12 Ehrlich St	10	Design Phase	46 Roosevelt Rd	7	Right of Way Phase
13 Elton Walker Rd	2	Right of Way Phase	47 Rosa Wilson Rd	11	Right of Way Phase
14 Entzminger Rd	2	Right of Way Phase	48 Saddlemount Dr	11	Right of Way Phase
15 Frasier St	10	Right of Way Phase	49 Sandhill Estates Rd	10	Right of Way Phase
16 Gene Dr	10	Right of Way Phase	50 Sassafras Rd	7	Design Phase
17 Goffman Rd	10	Right of Way Phase	51 Shadow Mist Ln	2	Right of Way Phase
18 Goodwin Way	10	Right of Way Phase	52 Sid Eargle Rd	1	Right of Way Phase
19 Grant Rd	11	Design Phase	53 Smith Myers Rd	10	Right of Way Phase
20 Hall St	3	Design Phase	54 Smithcreek Rd	10	Right of Way Phase
21 Haven Cir	1	Right of Way Phase	55 South Perkins Rd	10	Design Phase
22 House Rd	10	Right of Way Phase	56 South Scott Rd	10	Right of Way Phase
23 Jackson Rd	10	Right of Way Phase	57 Spring Creek Rd	10	Design Phase
24 Jasper Lykes Ln	2	Right of Way Phase	58 Suber Rd	2	Right of Way Phase
25 Jim Addy Rd	1	Right of Way Phase	59 Sulton Johnson Rd	10	Right of Way Phase
26 Ken Webber Rd	1	Design Phase	60 Summer Haven Dr	1	Design Phase
27 Kingsman Rd	10	Right of Way Phase	61 Taylor Arch Rd	10	Right of Way Phase
28 Lacaya Rd	2	Right of Way Phase	62 Thelma Hicks Rd	1	Right of Way Phase
29 Larger St	7	Right of Way Phase	63 Twin Ponds Rd	2	Right of Way Phase
30 Lincoln Rd	7	Right of Way Phase	64 Valarie Rd	7	Design Phase
31 Mary St	10	Right of Way Phase	65 Wages Rd	2	Design Phase
32 Medlins Dr	10	Right of Way Phase	66 Wood Cone Trl	10	Right of Way Phase
33 Mickens Road	10	Right of Way Phase	67 Youngs Chapel	5	Design Phase
34 Mrs Mack's Rd	1	Planning Phase	Church Rd		

STATUS: Design and Rights of Way Acquisition services continue for the Years 1 & 2 Dirt Roads. Projects are moved to the construction stage in order of completion.



PROJECT: 417 DIRT ROAD PAVING PROJECTS YEARS 3 & 4

SCOPE: The proposed scope recommends the paving of existing dirt roads maintained by Richland County, accomplished in priority order at a rate permitted by available funding. The associated work includes public involvement, field surveys, design, rights of way acquisitions and permitting.

Sub-Projects	District(s)	Status	Sub-Projects	District (s)	Status
1 Adams Pond Rd	09	Right of Way Phase	22 Melton Rd	09	Design Phase
2 Barbara Dr	07	Design Phase	23 Mount Pilgrim Church Rd	07	Right of Way Phase
3 Barkley Rd	11	Right of Way Phase	24 N Hask Jacobs Rd	02	Design Phase
4 Barney Ln	08	Right of Way Phase	25 Nature Trail	09	Design Phase
5 Bisbane Rd	07	Design Phase	26 Pineview Rd	11	Right of Way Phase
6 Bow String Rd	09	Right of Way Phase	27 Poe St	10	Design Phase
7 Breazio Rd	02	Design Phase	28 Prioleau Rd	10	Design Phase
8 Cornell Adams Run	11	Design Phase	29 Ravenbrook Rd	10	Design Phase
9 Davis Smith Rd	07	Design Phase	30 Rosa Dowdy Ln	10	Design Phase
10 Dogwood Shores Ln	11	Right of Way Phase	31 Saddlemont Ln	11	Design Phase
11 Faust St	03	Design Phase	32 Sam Dubard Rd	07	Design Phase
12 Flatrock Arch	10	Design Phase	33 Sandy St	09	Right of Way Phase
13 Friend Way Rd	10	Design Phase	34 Snow Rd	07	Design Phase
14 George Robertson Rd	02	Design Phase	35 South Dr	10	Design Phase
15 Goff Field Ln	11	Right of Way Phase	36 Stone House Rd	01	Design Phase
16 Governor Pond Rd	07	Design Phase	37 Tall Oaks Dr	01	Design Phase
17 H L Clarkson Rd	10	Right of Way Phase	38 Vallenga Rd	09	Right of Way Phase
18 Hampton Williams Rd	10	Design Phase	39 Wessinger Ln	07	Design Phase
19 High Valley Trl	07	Design Phase	40 Wider Rd	11	Right of Way Phase
20 Lake Dogwood Cir S	11	Right of Way Phase	41 Wilson McCoy Rd	10	Design Phase
21 Maggie Hipp Rd	02	Right of Way Phase			

STATUS: Design and Rights of Way Acquisition services continue for the Years 3 & 4 Dirt Roads. Projects are moved to the construction stage in order of completion.



PROJECT: 596 RESURFACING PACKAGE "M"



SCOPE: Scope includes milling, full depth patching, and/or resurfacing of approximately 10.28 miles of roadway located within Richland County.

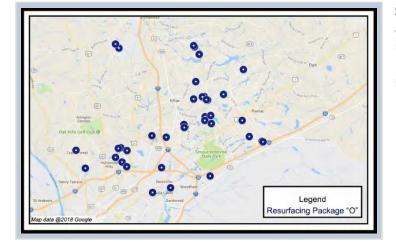
STATUS: The resurfacing is completed. Final clean up and punch list items will be performed next. The anticipated project completion is in late 2018.

SCHEDULE:	2017	2018	2019
Construction			

		FUNDING:	Phase	*2018 Q3 Estimate
			Planning & Delivery	\$320,000.00
* = Resurfacing is complete			Construction	\$3,257,237.26
			Total:	\$3,557,237.26
Sub-Projects	District(s)	Sul	b-Projects	District(s)
*1 Addy Court	07	*3(0 Misty Glen Court	01
*2 Aiken Hunt Circle	09	*33	1 Newcourt Place	07
*3 Avenel Court	09	*32	2 North Crossing Court	09
*4 Balfour Court	07	*33	3 North Crossing Drive	09
*5 Brafield Place	01, 02	*34	4 Persimmon Wood Court	01
*6 Brookline Court	09	*3	5 Pintail Lane	09
*7 Bucktail Drive	01	*36	6 Pond Edge Lane	01
*8 Chasewood Court	07	*37	7 Racket Road	01
*9 Clay Court	01	*38	8 Riverwalk Way	01, 02
*10 Clearidge Court	07	*39	9 Ruthberry Court	07
*11 Clearwell Court	07	*4(0 Sagamare Road	07
*12 Darcy Court	02	*41	1 Sawgrass Court	09
*13 Den Hague	09	*42	2 Set Point Court	01
*14 Deuce Court	01	*43	3 Spyglass Court	09
*15 Doral Court	09	*44	4 Staffwood Drive	01
*16 Elton Court	07	*45	5 Stamhope Court	07
*17 Fawnwood	07	*46	6 Teal Way	09
*18 Firestone Court	09	*47	7 Tennis Court	01
*19 Forty Love Point	01	*48	8 Tillbury Drive	07
*20 Glen Ridge Court	01	*49	9 Tipton Circle	01
*21 Gleneagle Circle	01	*5(0 Toms Chase Road	09
*22 Glenhawk Loop	01	*5:	1 Torwood Drive	07
*23 Green Rose	07	*52	2 Touchfield Court	07
*24 Kenmure Court	09	*53	3 Ultra Way	01
*25 Lancer Court	07	*54	4 Willowood Parkway	01
*26 Lionburg Court	07	*55	5 Windward Court	07
*27 Marway Court	01	*56	6 Woodlands Ridge Road	09
*28 Match Point	01	*57	7 Yorkton Court	07
*29 Meadow Creek	07			



PROJECT: 764 RESURFACING PACKAGE "O"



SCHEDULE:

SCOPE: Scope includes milling, full depth patching, and/or resurfacing of approximately 4.97 miles of roadway located within Richland County.

FUNDING:

Phase	*2018 Q2 Estimate
Planning & Delivery	\$140,000.00
Construction	\$1,333,461.71
Total:	\$1,473,461.71

Note: The referendum designated \$40M for the Resurfacing Program. The CTC added an additional \$1.4M.

	2018	2019	2020
Construction			

Sub-Projects	District(s)	Sub-Projects	District(s)
1 Baying Hound Way	09	21 Pembury Court	07
2 Berry Ridge Court	08	22 Portchester Court	07
3 Brook Hollow Drive	08	23 Radcot Court	08
4 Carty Drive	07	24 Salusbury Lane	08
5 Charring Drive	07	25 Sly Fox Run	09
6 Coland Court	07	26 Springtree Road	07
7 Fair Oaks Drive	07	27 Sprucewood Lane	07
8 Fenwick Court	08	28 Staffort Court	10
9 Firebrick Lane	10	29 Summer Vale Drive	07
10 Fonthill Court	09	30 Surrey Lane	08
11 Gateway Corporate Blvd	07	31 Sutter Mills Court	10
12 Gyle Court	07	32 Twin Eagles Drive	07
13 Harwell Drive	09	33 Ventura Court	08
14 Joye Circle	08	34 Ward Court	03
15 Larry Court	07	35 Wheatridge Court	08
16 Loblolly Drive	07	36 Whiteoak Ridge Lane	07
17 Lost Trees Court	08	37 Whitfield Court	07
18 Maple Ridge Road	07	38 Winding Creek Lane	08
19 Muirfield Court West	09	39 Woodlands Ridge Lane	09
20 Oak Forest Circle	07		

STATUS: The Preconstruction meeting was held on September 5, 2018 and Notice to Proceed with construction was issued. Full depth patching, milling and resurfacing are underway.

* = Resurfacing is complete



Construction Sub-Projects

PROJECT: 765 RESURFACING PACKAGE "P"



SCOPE: Scope includes concrete pavement patching, cleaning and resealing of joints in concrete pavement, and routing, cleaning and sealing of random cracks in pavements of approximately 3.05 miles of roadway located within Richland County (24 roads) and the milling, full depth patching, and/or resurfacing of approximately 9.4 miles of asphalt roadway located within Richland County (56 roads). **FUNDING:**

	Phase	*2018 Q3 Estimate
	Planning & Delivery	\$380,000.00
	Construction	\$3,797,754.97
Total: \$4,177,75		\$4,177,754.97
2020	Note: The referendum designated \$40M for the Resurfacing	

Program. The CTC added an additional \$1.4M.

1 Anna B Lane - District(s) 01 2 Arborgate Court - District(s) 02 3 Arborland Court - District(s) 02 4 Ashleys Place - District(s) 11 5 Azalea Circle - District(s) 02 6 Ballentine Point Road - District(s) 01 7 Battery Road - District(s) 01 8 Bedford Way - District(s) 11 9 Bent Oak Court - District(s) 07 10 Berkeley Forest Road - District(s) 11 11 Birchbark Court - District(s) 08 12 Blackburn Road East - District(s) 01 13 Blue Bird Trail - District(s) 01 14 Bonbon Lane - District(s) 07 15 Boulters Lock Road - District(s) 01 16 Bronlow Drive - District(s) 01 17 Brook Hollow Drive - District(s) 08 18 Carolee Court - District(s) 01 19 Cavendish Court - District(s) 01 20 Clouser Drive - District(s) 01 21 Craven Arms Court - District(s) 01 22 Evelyn Court - District(s) 02 23 Exton Shore Drive - District(s) 11 24 Falbrook Court - District(s) 01 25 Fincastle Avenue - District(s) 10 26 Garland Street - District(s) 10 27 Gidding Court - District(s) 01

28 Gowham Court - District(s) 01 29 Gratham Circle - District(s) 01 30 Grayside Road - District(s) 01 31 Grey Oak Lane - District(s) 02 32 Greys Court - District(s) 11 33 Hawks Ridge Lane - District(s) 01 34 Jadetree Court - District(s) 11 35 Key Road - District(s) 10 36 Kristyben Court - District(s) 01 37 Lely Court - District(s) 01 38 Maid Lynn Court - District(s) 01 39 North Palace Court - District(s) 02 40 Oak Knoll Drive - District(s) 02 41 Oakleaf Circle - District(s) 02 42 Old Garners Ferry Road - District(s) 11 43 Old Tree Court - District(s) 02 44 Padgett Woods Blvd - District(s) 11 45 Penningail Court - District(s) 01 46 Raintree Drive - District(s) 01 47 Ramblewood Drive - District(s) 11 48 Regents Court - District(s) 11 49 Ridgetop Court - District(s) 09 50 Riverwalk Court - District(s) 02 51 Southhampton Drive - District(s) 01 52 Spring Hope Road - District(s) 10 53 Sugar Pine Court - District(s) 09 54 Sutton Way - District(s) 01

55 Warly Court - District(s) 07 56 Wheatstone - District(s) 08

1 Billsdale Ct - District(s) 01 2 Billsdale Rd - District(s) 01 3 Bradford Ln - District(s) 09 4 Chadford Rd - District(s) 01 5 Crossthorn Rd - District(s) 01 6 Dowgate HI - District(s) 08 7 Falmouth Rise Rd - District 08 8 Hampstead Ct - District(s) 08 9 Ixworth Grn - District(s) 08 10 Lambeth Walk - District(s) 08 11 Lyne Cove Ct. - District(s) 01 12 Newgate End - District(s) 08 13 Oak Hampton Rd - District 01 14 Polo Ridge Cr- District(s) 08,09 15 Rainsborough Way- District 08 16 Ramsbury Ct - District(s) 01 17 S Brick Rd - District(s) 08 18 Trinity Three Cir - District(s) 01 19 Trinity Three Ct - District(s) 01 20 Trinity Three Rd - District(s) 01 21 Upton Grey Ct - District(s) 01 22 Upton Grey Rd - District(s) 01 23 Wells Garden Ct - District(s) 01 24 Westport Dr - District(s) 09

STATUS: The construction contract was executed and notice to proceed was issued on November 19, 2018.



PROJECT: 658 TRANSPORTATION IMPROVEMENT CONTRACT 1



SCHEDULE:	2017	2018	2019
Construction			

SCOPE: The Transportation Improvement Contract 1 includes Resurfacing, Dirt Road Paving and Sidewalk projects. Resurfacing scope: milling, full depth cement stabilization, and/or resurfacing of 23 roads. Sidewalk scope: installation of a 5-foot-wide concrete sidewalk along Capers Avenue. Dirt Roads scope: asphalt paving of 16 dirt roads.

FUNDING:

Phase	*2018 Q1 Estimate
Planning & Delivery	\$440,000.00
Utilities	\$130,000.00
Construction	\$6,679,245.33
Total:	\$7,249,245.33

Note: Referendum included \$40M for Resurfacing Program, \$45M for Dirt Road Program, and \$95K for Capers Sidewalk. An additional \$1.4M was added to Resurfacing Program from CTC funds.

Sub-Projects	District(s)	Sub-Projects	District(s)
*1 Arborgate Circle Resurfacing	02	*1 Amenity Ct Dirt Road Paving	01
*2 Beatty Downs Road	02	*2 Archer Ave Dirt Road Paving	09
3 Bentwood Court Resurfacing	09	*3 Cabin Cove Rd Dirt Road	01
*4 Calico Circle Resurfacing	02	*4 Deloach Dr Dirt Road Paving	11
*5 Calico Lane Resurfacing	02	*5 Hattie Rd Dirt Road Paving	07
*6 Cedar Lake Road Resurfacing	07	*6 Jeter St Dirt Road Paving	07
*7 Frontier Road Resurfacing	02	*7 Miller Rd Dirt Road Paving	01
*8 Gatlin Court Resurfacing	11	*8 Nassau Dr Dirt Road Paving	09
*9 Gatlin Drive Resurfacing	11	*9 Normandy Rd Dirt Road Paving	05
*10 Harwood Drive Resurfacing	11	*10 Paul Rd Dirt Road Paving	02
*11 Hickory Ridge Drive	10	*11 Pringle Rd Dirt Road Paving	11
*12 Irish Court Resurfacing	07	*12 Robert James Rd Dirt Road	10
*13 Montreat Court Resurfacing	11	*13 Shady Grove Church Rd Dirt	01
*14 Old Well Road Resurfacing	01	*14 Tuck Ct Dirt Road Paving	09
*15 Padgett Road Resurfacing	11	*15 Tucker Town Ct Dirt Road	10
*16 Parkingson Dr Resurfacing	03	*16 Westchester Ave Dirt Road	09
*17 Powers Court Resurfacing	11		
*18 Sherry Court Resurfacing	03	*1 Capers Avenue Sidewalk	05
*19 Stoopwood Court	02		
20 Summit Parkway Resurfacing	08		
*21 W Ashford Ct Resurfacing	01	* = Roadway	is Paved

STATUS: All sixteen of the Dirt Roads have been paved to-date. Capers Avenue Sidewalk is complete. The milling, full depth patching and resurfacing work has been completed on all roads except Bentwood Court and Summit Parkway. The contractor is removing the old concrete and brick crosswalks to prepare for the upcoming patching, milling and resurfacing on Summit Parkway from Clemson Road to Summit Ridge Road.



COMPLETED PROJECTS

Widen	ing	Project Count	Length (miles)	District	Referendum	¹ Expended	² Substantial Completion
425	Bluff Rd Widening Phase 1	1	0.50	10		\$9,416,205.48	Aug-2017
	Widening Total	1	0.50		\$0.00	\$9,416,205.48	
Interse	ection	Project Count	Length (miles)	District	Referendum	¹ Expended	² Substantial Completion
292	Broad River Rd. and Rushmore Rd. Intersection	1		02	\$3,700,000.00	\$1,212,667.04	Jul-2016
294	Clemson Rd. and Rhame Rd./North Springs Rd. Intersection	1		08, 09	\$3,500,000.00	\$3,541,569.49	Aug-2017
296	Farrow Rd. and Pisgah Church Rd. Intersection	1		07	\$3,600,000.00	\$1,747,224.75	Jul-2018
299	Kennerly Rd. and Coogler Rd./Steeple Ridge Rd. Intersection	1		01	\$1,900,000.00	\$2,547,354.33	Dec-2016
302	North Springs Rd. and Risdon Way Intersection	1		08, 09	\$1,800,000.00	\$1,833,839.34	Dec-2016
304	Summit Pkwy and Summit Ridge Dr Intersection	1		08, 09	\$500,000.00	\$1,389,605.63	Jul-2016
305	Wilson Blvd. and Killian Rd. Intersection	1		07	\$2,600,000.00	\$404.80	
306	Wilson Blvd. and Pisgah Church Rd. Intersection	1		07	\$3,600,000.00	\$404.81	
	Intersection Total	8	0		\$21,200,000.00 \$12,273,070.19		
Specia	I	Project Count	Length (miles)	District	Referendum	¹ Expended	² Substantial Completion
289	Riverbanks Zoo Transportation-Related Projects 1	1		05	\$4,000,000.00	\$3,345,525.21	Aug-2016
	Special Total	1	0		\$4,000,000.00	\$3,345,525.21	
Innovi	sta	Project Count	Length (miles)	District	Referendum	¹ Expended	² Substantial Completion
319	Innovista Transportation Related Projects 1 - Greene Street Phase 1	1	0.70	05	\$19,000,000.00	\$18,249,133.03	Dec-2016
	Innovista Total	1	0.70		\$19,000,000.00	\$18,249,133.03	
Green	way	Project Count	Length (miles)	District	Referendum	¹ Expended	² Substantial Completion
139	Lincoln Tunnel Greenway	1	0.60	04, 05	\$892,739.00	\$1,547,941.04	Jul-2016
	Greenway Total	1	0.60		\$892,739.00	\$1,547,941.04	
Sidewa	alk	Project Count	Length (miles)	District	Referendum	¹ Expended	² Substantial Completion
413	2015 Sidewalk Package "S1"	2	0.24		\$452,391.00	\$145,244.75	May-2016



194	Wildwood Ave Sidewalk (Monticello Rd to Ridgewood Ave)		0.14	04			
196	Windover St Sidewalk (Two Notch Rd to Belvedere Dr)		0.10	03			
414	2015 Sidewalk Package "S2"	2	0.14		\$284,038.00	\$196,980.59	Aug-2016
174	Maple St Sidewalk (Kirby St to Gervais St)		0.06	06			
175	Mildred Ave Sidewalk (Westwood Ave to Duke Ave)		0.08	04			
415	2015 Sidewalk Package "S3"	2	0.43		\$1,166,827.00	\$318,170.33	Jul-2017
160	Franklin St Sidewalk (Bull St to N. Main St)		0.30	04			
166	Jefferson St Sidewalk (Bull St to Marion St)		0.13	04			
441	2015 Sidewalk Package "S4"	1	0.16		\$280,896.00	\$98,513.37	Aug-2016
195	Wiley St Sidewalk (Superior St to Edisto Ave)		0.16	10			
420	Previously Completed Sidewalk Projects	15	4.63		\$4,840,750.00		
148	Blossom St Sidewalk (Williams St to Huger St)		0.10	05			
149	Blythewood Rd Sidewalk (I-77 to Main St)		0.54	02			
151	Broad River Rd Sidewalk (Greystone Blvd to Broad River		0.48	04, 05			
	Bridge)						
154	Calhoun St Sidewalk (Gadsden St to Wayne St)		0.10	04			
157	Colonial Dr Sidewalk (Harden St to Academy St)		0.37	04			
158	Columbiana Dr Sidewalk (Lexington County Line to Lake		0.98	02			
	Murray Blvd)						
161	Gervais St Sidewalk (450' west of Gist St to Gist St)		0.05	05			
162	Gervais St Sidewalk (Gist St to Huger St)		0.19	05			
168	Laurel St Sidewalk (Gadsden St to Pulaski St)		0.20	04, 05			
170	Lincoln St Sidewalk (Heyward St to Whaley St)		0.11	05			
172	Lyon St Sidewalk (Gervais St to Washington St)		0.21	05			
179	Pinehurst Sidewalk (Harrison Road to Forest Drive)		0.70	03			
191	Veterans Sidewalk (Coachmaker Road to Coatsdale Road)		0.06	06, 11			
192	Veterans Sidewalk (Garners Ferry Rd to Wormwood Dr)		0.34	11			
193	Wayne St Sidewalk (Calhoun St to Laurel St)		0.20	04, 05			
442	Sidewalk Package "S5"	1	0.26		\$476,230.00	\$134,241.25	Mar-2017
184	Senate St Sidewalk (Gladden St to Kings St)		0.26	05,06			
718	Sidewalk Package "S7"	3	0.75		\$1,880,076.00	\$165,524.08	Nov-2018
150	Bratton St Sidewalk (King St to Fairview (previously to Maple))		0.15	05			
163	Grand St Sidewalk (Shealy St to Hydrick St)		0.46	04			



188	Marion St Sidewalk (Dreher to Crestwood - previously Heyward/Marion/Superior/Holt)		0.14	05, 10			
	Sidewalk Total	26	6.61		\$9,381,208.00	\$1,058,674.37	
Bikewa	ау	Project Count	Length (miles)	District	Referendum	¹ Expended	² Substantial Completion
421	Previously Completed Bikeway Projects	5	1.93		\$393 <i>,</i> 706.00		
206	Blossom St Bikeways (Williams St to Huger St)		0.10	05			
238	Greene St Bikeways (Assembly St to 350' west of Lincoln St)		0.27	05			
250	Main St Bikeways (Elmwood Ave to Sunset Dr)		1.20	04			
264	Trenholm Rd Bikeways (South of Dent Middle School to Decker Blvd)		0.17	03, 08			
270	Wheat St Bikeways (Sumter St to Assembly St)		0.19	05			
	Bikeway Total	5	1.93		\$393,706.00	\$0.00	
Pedest	rian Improvement	Project Count	Length (miles)	District	Referendum	¹ Expended	² Substantial Completion
106	Broad River Rd and Bush River Rd Pedestrian Improvements	1		04, 05	\$94,536.00		-
107	Devine St and Harden St/Santee Ave Pedestrian Improvements	1		05	\$94,536.00		
108	Elmwood Ave and Bull St Pedestrian Improvements	1		04	\$94,536.00		
110	Harden St and Gervais St Pedestrian Improvements	1		04, 05	\$94,536.00		
111	Huger St and Blossom St Pedestrian Improvements	1		05	\$94,536.00		
112	Huger St and Gervais St Pedestrian Improvements	1		05	\$94,536.00		
113	Huger St and Greene St Pedestrian Improvements	1		05	\$94,536.00		
114	Huger St and Lady St Pedestrian Improvements	1		05	\$94,536.00		
117	Main St and Elmwood Ave Pedestrian Improvements	1		04	\$94,536.00		
126	Two Notch Rd and Alpine Rd Pedestrian Improvements	1		03, 07	\$94,536.00		
128	Two Notch Rd and Decker Blvd/Parklane Rd Pedestrian Improvements	1		03	\$94,536.00		
	Pedestrian Improvement Total	11	0		\$1,039,896.00	\$0.00	
Dirt Ro	bad	Project Count	Length (miles)	District	Referendum	¹ Expended	² Substantial Completion
317	2014 Dirt Road Paving Package "B"	10	2.51			\$1,192,901.01	Nov-2014
333	Ethels Avenue		0.20	07			
334	Harold Street		0.26	07			



India Street Peafowl Road Pilgrim Road		0.25 0.19	07		
		0.10			
Pilgrim Road		0.19	07		
rigini Nodu		0.47	07		
Prestley Drive		0.24	07		
Tammy Drive		0.09	07		
Ted Street		0.17	07		
Townsend Street		0.04	07		
William Duffie Road		0.60	07		
014 Dirt Road Paving Package "C"	12	1.68		\$1,378,144.34	Jan-2015
Alley Road (removed)			01		
Annie Entzminger Court		0.13	02		
Cedar Grove Lane		0.30	01		
Cheek Street		0.07	09		
Cherry Lane (removed)			11		
Christy Creek Court		0.15	11		
Clayton Street		0.14	09		
Cliff Anderson Road		0.05	02		
Griggs Street		0.07	09		
Jim Eleazer Road (removed)			01		
Polk Street		0.07	09		
Sarah Road		0.14	09		
Tiger Paw Lane		0.18	01		
Winterwood Court		0.25	02		
Zachary Lane		0.13	02		
014 Dirt Road Paving Package "D"	3	1.22		\$999,637.05	Jan-2015
Boylston Road		0.34	07		
Dunes Point		0.08	09		
Overlook Drive		0.80	07,09		
014 Dirt Road Paving Package "E"	5	0.72		\$626,908.98	Jul-2015
Kirk Road		0.10	10		
Pleasant Grove Lane		0.14	10		
PR Webber Road		0.22	10		
Simon Weston Road		0.13	10		
Sumpter Road		0.13	10		
	Ted Street Townsend Street William Duffie Road 14 Dirt Road Paving Package "C" Alley Road (removed) Annie Entzminger Court Cedar Grove Lane Cheek Street Cherry Lane (removed) Christy Creek Court Clayton Street Cliff Anderson Road Griggs Street Jim Eleazer Road (removed) Polk Street Sarah Road Tiger Paw Lane Winterwood Court Zachary Lane 14 Dirt Road Paving Package "D" Boylston Road Dunes Point Overlook Drive 14 Dirt Road Paving Package "E" Kirk Road Pleasant Grove Lane PR Webber Road Simon Weston Road	Ted Street Townsend Street William Duffie Road 14 Dirt Road Paving Package "C" 12 Alley Road (removed) Annie Entzminger Court Cedar Grove Lane Cheek Street Cherry Lane (removed) Christy Creek Court Clayton Street Cliff Anderson Road Griggs Street Jim Eleazer Road (removed) Polk Street Sarah Road Tiger Paw Lane Winterwood Court Zachary Lane 14 Dirt Road Paving Package "D" 3 Boylston Road Dunes Point Overlook Drive 14 Dirt Road Paving Package "E" 5 Kirk Road Pleasant Grove Lane PR Webber Road Simon Weston Road	Ted Street0.17Townsend Street0.04William Duffie Road0.6014 Dirt Road Paving Package "C"12121.68Alley Road (removed)12Annie Entzminger Court0.13Cedar Grove Lane0.30Cheek Street0.07Christy Creek Court0.15Clayton Street0.14Cliff Anderson Road0.05Griggs Street0.07Iberet Road (removed)0.07Polk Street0.07Vinterwood Court0.14Tiger Paw Lane0.13Winterwood Court0.25Zachary Lane0.1314 Dirt Road Paving Package "D"331.22Boylston Road0.34Dunes Point0.08Overlook Drive0.8014 Dirt Road Paving Package "E"550.72Kirk Road0.10Pleasant Grove Lane0.14PR Webber Road0.22Simon Weston Road0.13	Ted Street 0.17 07 Townsend Street 0.04 07 William Duffie Road 0.60 07 14 Dirt Road Paving Package "C" 12 1.68 Alley Road (removed) 01 01 Annie Entzminger Court 0.30 01 Cedar Grove Lane 0.30 01 Cheek Street 0.07 09 Cherry Lane (removed) 11 01 Chard Street 0.15 11 Clayton Street 0.07 09 Cliff Anderson Road 0.15 02 Griggs Street 0.07 09 Uim Eleazer Road (removed) 01 01 Polk Street 0.07 09 Sarah Road 0.14 09 Tiger Paw Lane 0.18 01 Winterwood Court 0.25 02 Zachary Lane 0.34 07 Dures Point 0.80 07, 09 Dures Point 0.80 07 Dures Point 0.80 07, 09 Cachary Lane 0.33 0.22	Ted Street 0.17 07 Townsend Street 0.04 07 Willam Duffie Road 0.60 07 Willam Duffie Road 0.60 07 Alley Road (removed) 01 \$1,378,144.34 Alley Road (removed) 0.13 02 Cedar Grove Lane 0.30 01 Cherk Street 0.30 01 Christy Creek Court 0.15 11 Christy Creek Court 0.15 11 Cliff Anderson Road 0.07 09 Cliff Anderson Road (removed) 01 01 Polk Street 0.07 09 Time Teazer Road (removed) 01 01 Vinterwood Court 0.25 02 Street Road (removed) 0.13 02 Tiger Paw Lane 0.13 02 Vinterwood Court 0.25 02 Zachary Lane 0.34 07 Dunes Point 0.88 09 Overlook Drive 0.80 07 Dunes Point 0.80 07 Overlook Drive 0.80



431	2015 Dirt Road Paving Package "F" (Jouster St.)	1	0.12	00		\$170,667.37	Jun-2016
795	Jouster St	24	0.12	09	<u> </u>	44.000.000.75	
	Dirt Road Total	31	6.25		\$0.00	\$4,368,258.75	
Resurf	acing	Project Count	Length (miles)	District	Referendum	¹ Expended	² Substantial Completion
313	2014 Resurfacing Package "A"	14	4.83			\$1,402,647.11	Jun-2015
370	Brookview Lane		0.20	01			
377	Chelveston Drive		0.11	02			
368	Cheryse Court		0.16	01			
374	Concord Place Road		0.76	01			
376	Market Hall Court		0.08	01			
369	Murray Point Lane		0.14	01			
366	Muskrat Run		0.52	01			
367	Silver Fox Lane		0.64	01			
365	South Royal Tower Drive		0.27	01			
378	Southern Drive		0.18	10			
371	St. Albans Road		0.60	01			
372	St. Stephens East		0.05	01			
373	St. Stephens West		0.06	01			
375	Sweet Thorne Road		1.06	01			
315	2014 Resurfacing Package "B"	16	6.10			\$1,704,584.02	Jun-2015
389	American Italian Way		0.85	10			
384	Arcola Drive		0.56	08			
392	Beaver Dam Road		0.73	09			
386	Constable Lane		0.08	08			
382	Harrington Drive		0.44	08			
381	Harvest Hill Avenue		0.07	10			
387	Hibernia Street		0.07	08			
385	Inway Drive		0.43	08			
390	Quaker Road		0.24	10			
437	Roundtree Road		0.40	07			
391	Sagemont Drive		0.46	10			
383	Splendora Drive		0.13	08			
587	Valhalla Court		0.02	09			



379	Windmill Orchard Road		0.19	09		
380	Windridge Road		0.19	09		
388	Wotan Road		1.24	09		
320	2014 Resurfacing Package "C"	15	2.36		\$1,523,708.85	Dec-2015
407	Baker House Court		0.03	07		
401	Baker House Road		0.17	07		
404	Blakesmoor Road		0.17	07		
405	Calley Court		0.03	07		
398	Claey Court		0.02	07		
397	Finn Court		0.04	07		
395	Firebridge Road		0.21	07		
396	Gale River Road		0.14	07		
399	Great North Court		0.02	07		
394	Great North Road		0.71	07		
402	Halton Court		0.11	07		
400	King Maker Court		0.06	07		
403	South Shields Road		0.20	07		
393	Trader Mill Road		0.43	07		
406	Tweed Court		0.02	07		
586	2016 Resurfacing Package "H"	125	23.41		\$5,482,213.20	Nov-2017
470	Abberton Court		0.04	07		
471	Ashbourne Road		0.17	01		
472	Baldur Court		0.10	09		
473	Beckton Court		0.07	07		
474	Brookwood Drive		0.40	10		
475	Business Park Boulevard		0.37	07		
476	Camino Court		0.08	10		
477	Cape Lookout Court		0.08	02		
478	Chanwood Court		0.27	11		
479	Chanwood Drive		0.44	11		
480	Charles Towne Court		0.36	11		
481	Chimneyridge Drive		0.17	10		
	, 8					
482	Chukker Hill Court		0.02	09		



484	Columbia Ave	0.21	02
485	Commerce Drive NE	0.24	03
486	Corby Court	0.03	07
487	Cowdray Park	0.20	09
488	Craigwood Drive	0.42	09
489	Cranley Court	0.02	07
490	Cranley Road	0.25	07
491	Creekfield Court	0.06	07
492	Crown Point Court	0.12	02
493	Denbeck Road	0.24	01
494	Doncaster Drive	0.56	01
495	Durham Creek Court	0.14	07
496	Esther Circle	0.02	07
497	Fairfield Park Road	0.09	07
498	Finley Road	0.21	07
499	Flagbury Road	0.06	01
500	Fontaine Center Drive	0.30	03
501	Foxwood Knl	0.08	09
502	Freya Court	0.03	09
503	Green Rose Road	0.12	07
504	Green Springs Circle	0.04	08
505	Green Springs Court	0.18	08
585	Greengate Court	0.02	03
586	Greengate Drive	0.31	03
506	Grinders Mill Road	0.25	07
507	Gristmill Court	0.09	07
508	Halling Court	0.04	09
509	Halling Drive	0.34	09
510	Hamilton Drive	0.36	07
511	Hexham Circle	0.17	01
512	Hurlingham Drive	0.16	09
513	Kelly Court	0.04	07
514	Lansing Circle	0.26	07
515	Lee Hills Drive	0.29	11



516	Leila Lane	0.11	07
517	Lindevon Lane	0.07	07
518	Locklier Road	0.17	07
590	Loki Court	0.05	09
519	Lowescroft Circle	0.15	01
587	Maingate Drive	0.25	03
520	Midgard Court	0.02	09
521	Millhouse Circle	0.02	07
522	Millhouse Court	0.16	07
523	Millstone Court	0.09	07
524	Millwood Court	0.08	11
525	Millwood Drive	0.62	11
526	Moss Field Court	0.03	07
527	Moss Field Road	0.23	07
528	Mountain Laurel Court	0.13	08
529	Mountain Laurel Lane.	0.16	08
530	N Cross Court	0.04	08
531	N Donar Court	0.05	09
532	N Donar Drive	0.96	09
533	N Highland Forest Drive	0.47	07
534	Newworth Court	0.08	07
591	Norse Drive	0.17	09
535	Northbrown Court	0.03	10
536	Northbrown Road	0.09	10
537	Northfield Court	0.07	07
538	Oak Brook Court	0.04	09
539	Oak Brook Drive	0.66	09
540	Oakleaf Road	0.24	08
541	Odin Court	0.05	09
542	Ola Street	0.05	07
543	Ouida Street	0.10	03
544	Paddock Place	0.03	09
545	Penelope Lane	0.12	07
546	Pioneers Point Court	0.09	02



547	Pond Ridge Road E	0.21	09
548	Ralph Court	0.07	07
549	Roxann Drive	0.05	03
550	Runneymede Court	0.03	09
551	Runneymede Drive	0.07	09
552	Saddleback Ledge Court	0.09	02
553	Saddletrail Road	0.32	07
554	Saint Albans Court	0.07	01
555	Settlers Way	0.10	02
556	Sheridan Drive	0.34	08
557	Shetford Road	0.25	01
558	Smithfield Road	0.23	03
559	Split Rock Court	0.08	02
560	Springwoods Lake Drive	0.17	07
561	Springwoods Lake Point	0.14	07
562	Stanford Ridge Court	0.07	01
563	Stockport Road	0.16	07
588	Stonegate Drive	0.36	03
564	Surfwood Drive	0.24	10
565	Sweet Thorne Circle	0.48	01
566	Sweet Thorne Court	0.09	01
567	Tea Rose Court	0.06	08
568	Thornfield Court	0.03	07
569	Thornfield Road	0.35	07
570	Thornridge Road	0.06	09
571	Timber Knoll Drive	0.40	01
572	Tomafield Court	0.04	07
593	Valhalla Circle	0.25	09
594	Valhalla Drive	1.66	09
592	Valkyrie Blvd	0.27	09
573	Valley End Court	0.03	07
574	Wallbrook Court	0.06	01
575	Watts Lane	0.23	07
576	Wayland Court	0.05	09



577	Whiteoak Ridge Road		0.17	07		
578	Wildewood Club Court		0.11	09		
579	Willow Bend Court		0.03	09		
580	Winslow Court		0.16	07		
581	Winslow Way		0.79	07		
589	Woodgate Drive		0.11	03		
582	Woodshore Circle		0.06	08		
583	Woodshore Court		0.04	08		
584	Woodshore Drive		0.41	08		
408	Pavement Management System	1		ALL	\$473,079.92	Jul-2015
597	Resurfacing Package "I"	9	1.73		\$944,031.91	Nov-2017
444	Brickling Road		0.46	01		
446	Cotswold Court		0.04	01		
447	Cove Court		0.07	01		
448	Cove View Drive		0.16	01		
452	Hayburg Drive		0.14	01		
453	Headwater Circle		0.27	01		
465	Shell Cracker Court		0.04	01		
468	Wells Point Drive		0.19	01		
469	Wychwood Road		0.36	01		
598	Resurfacing Package "J"	8	1.04		\$508,228.68	Nov-2017
443	Avocet Court		0.10	02		
449	Egret Court		0.06	02		
454	Heron Court		0.01	02		
455	Heron Drive		0.62	02		
460	Merganser Court		0.05	02		
463	Peregrine Court		0.06	02		
464	Plover Court		0.07	02		
467	Swallow Court		0.07	02		
599	Resurfacing Package "K"	8	0.98		\$511,220.86	Nov-2017
450	Golden Court		0.02	07		
451	Golden Oak Circle		0.03	07		
456	Leaf Circle		0.04	07		
457	Lincolnshire Boulevard		0.12	07		



Program	n Summary	Project	Length		Referendum	¹ Expended
	Resurfacing Total	196	40.45		\$0.00	\$12,549,714.55
466	Silver Oak Circle		0.02	07		
462	Oak Timber Circle		0.03	07		
459	Meadowlake Drive		0.65	07		
458	Lincolnshire Court		0.07	07		

	Count	(miles)	
Completed Projects	281	57.04	\$55,907,549.00 \$62,808,522.62

¹"Expended" amounts are expenditures to date and may not indicate final cost at project close-out.

²The contractor may continue to finalize minor project details beyond the date of substantial completion.



RIGHT-OF-WAY ACQUISITION SUMMARY

				Tracts	Condem-		
Project		Total Tracts	Offers Made	Acquired	nations	Relocations	% Complete
Widening							
271	Atlas Rd Widening	147	110	147	30	0	99%
425	Bluff Rd Widening Phase 1	12	9	8	4	0	100%
273	Blythewood Rd Widening (Syrup Mill Road to I-77)	21	0	0	0	0	0%
276	Clemson Rd Widening	27	25	25	2	0	100%
280	North Main Street (Phases IA2 & III; II & IV) Widening	97	69	76	20	1	100%
Intersection							
293	Bull St. and Elmwood Ave. Intersection	8	0	0	0	0	0%
297	Garners Ferry Rd. and Harmon Rd. Intersection	4	4	4	0	0	100%
301	North Springs Rd. and Harrington Rd. Intersection	11	5	10	0	0	91%
303	Screaming Eagle Rd. and Percival Rd. Intersection	6	2	5	0	0	83%
Special							
290	Shop Road Extension Phase 1	10	8	9	1	0	100%
Innovista							
321	Innovista Transportation Related Projects 2 - Greene Street Phase 2	21	6	11	0	1	52%
Neighborhood Improvement							
318	Southeast Richland Neighborhood Improvements	19	18	19	0	0	100%
Greenway							
144	Three Rivers Greenway Extension Ph. 1	1	1	1	0	0	100%
Sidewalk							
595	2016 PDT Sidewalk Projects *OLD*	9	5	6	0	0	75%
164	Harrison Road Sidewalk (Two Notch Rd. to Forest Dr.)	20	14	20	0	0	100%
180	Polo Rd Sidewalk (Mallet Hill Rd to Alpine Rd)	7	7	5	0	0	71%
769	Sidewalk Package "S10"	1	0	1	0	0	100%
766	Sidewalk Package "S9"	2	0	2	0	0	100%
412	Sidewalk Program	6	0	0	0	0	0%
	Total	429	283	349	57	2	



CONSTRUCTION PROCUREMENT SUMMARY

Project Name	Project Type	Procurement Advertisement Date	Contractor	Contract Amount (includes change orders)	Notice-to- Proceed Date	Construction Status
¹ 2014 Dirt Road Paving Package "A"	Dirt Road	13-Mar-2014	-	-	-	No Award
¹ 2014 Dirt Road Paving Package "B"	Dirt Road	31-Mar-2014	Lane Construction	1,066,720.61	10-Jun-2014	Complete
¹ 2014 Dirt Road Paving Package "C"	Dirt Road	1-May-2014	Eagle Construction	1,079,265.46	27-Jun-2014	Complete
¹ 2014 Dirt Road Paving Package "D"	Dirt Road	19-Jun-2014	Lane Construction	760,547.74	13-Aug-2014	Complete
2014 Dirt Road Paving Package "E"	Dirt Road	2-Oct-2014	C.R. Jackson, Inc.	494,521.47	22-Jan-2015	Complete
2014 Resurfacing Package "A"	Resurfacing	23-Oct-2014	Sloan Construction Company	966,171.65	23-Feb-2015	Complete
2014 Resurfacing Package "B"	Resurfacing	23-Oct-2014	Sloan Construction Company	1,204,393.90	12-Mar-2015	Complete
2014 Resurfacing Package "C"	Resurfacing	18-Dec-2014	Carolina Bridge Company, Inc.	1,182,876.63	1-Jun-2015	Complete
Innovista - Greene Street Ph 1	Special	18-Dec-2014	LAD Corp.	13,014,182.98	11-May-2015	Complete
Broad River Rd. and Rushmore Rd. Intersection	Intersection	8-May-2015	C.R. Jackson, Inc.	879,200.00	28-Sep-2015	Complete
Clemson Rd./Rhame Rd./North Springs Rd. Intersection	Intersection	8-May-2015	C.R. Jackson, Inc.	2,660,860.00	28-Sep-2015	Complete
Farrow Rd. and Pisgah Church Rd. Intersection	Intersection	8-May-2015	C.R. Jackson, Inc.	1,469,740.00	28-Sep-2015	Complete
Kennerly Rd./Coogler Rd./Steeple Ridge Rd. Intersection	Intersection	8-May-2015	C.R. Jackson, Inc.	1,971,536.50	28-Sep-2015	Complete
North Springs Rd. and Risdon Way Intersection	Intersection	8-May-2015	C.R. Jackson, Inc.	1,370,700.00	28-Sep-2015	Complete
Summit Pkwy and Summit Ridge Dr Intersection	Intersection	8-May-2015	C.R. Jackson, Inc.	1,049,104.94	28-Sep-2015	Complete
Lincoln Tunnel Greenway	Greenway	31-Jul-2015	AOS Specialty Contractors, Inc.	1,177,129.96	23-Nov-2015	Complete
2015 Dirt Road Paving Package "F" (Jouster St.)	Dirt Road	21-Oct-2015	Armstrong Contractors, LLC	127,504.15	21-Mar-2016	Complete
2015 Sidewalk Package "S1"	Sidewalk	23-Oct-2015	Armstrong Contractors, LLC	98,548.72	29-Feb-2016	Complete
2015 Sidewalk Package "S2"	Sidewalk	18-Nov-2015	CBD Inc.	148,257.31	28-Apr-2016	Complete
2016 Resurfacing Package "D"	Resurfacing	18-Nov-2015	-	-	-	No Award
2015 Sidewalk Package "S4"	Sidewalk	15-Dec-2015	Orion Construction Co.	69,797.69	2-May-2016	Complete
2016 Resurfacing Package "E"	Resurfacing	22-Jan-2016	-	-	-	No Award
2016 Resurfacing Package "F"	Resurfacing	22-Jan-2016	-	-	-	No Award
2016 Resurfacing Package "G"	Resurfacing	1-Mar-2016	-	-	-	No Award
2016 Resurfacing Package "H"	Resurfacing	1-Mar-2016	Lane Construction	5,524,935.90	13-Oct-2016	Complete
² Riverbanks Zoo Transportation-Related Projects 1	Special	-	Rodgers Builders, Inc.	2,976,495.00	-	Complete
³ Hardscrabble Road Widening	Widening		Palmetto Corporation	29,860,800.00	-	Underway
North Main Street Widening	Widening	3-Jun-2016	-	-	-	No Award
Sidewalk Package "S5"	Sidewalk	19-Jul-2016	Armstrong Contractors, LLC	104,789.76	16-Jan-2017	Complete
Shop Road Extension Phase 1	Special	20-Jul-2016	McClam and Associates	24,981,713.95	12-Feb-2017	Underway
Bluff Road Widening Phase 1	Widening	8-Aug-2016	Cherokee, Inc.	5,594,406.93	5-Dec-2016	Complete
Sidewalk Package "S3"	Sidewalk	15-Aug-2016	Orion Construction Co.	252,931.80	30-Jan-2017	Complete
North Main Street Widening (re-advertise)	Widening	26-Sep-2016	L-J Incorporated	36,772,698.57	9-Feb-2017	Underway



Project Name	Project Type	Procurement Advertisement Date	Contractor	Contract Amount (includes change orders)	Notice-to- Proceed Date	Construction Status
Three Rivers Greenway	Greenway	13-Jan-2017	AOS Specialty Contractors, Inc.	6,128,391.00	24-Jul-2017	Underway
Resurfacing Package I	Resurfacing	8-Feb-2017	LCI-Lineberger Construction Inc.	. 855,329.74	31-Jul-2017	Complete
Resurfacing Package J	Resurfacing	8-Feb-2017	LCI-Lineberger Construction Inc.	. 452,081.83	31-Jul-2017	Complete
Resurfacing Package K	Resurfacing	8-Feb-2017	LCI-Lineberger Construction Inc.	. 460,472.72	31-Jul-2017	Complete
Resurfacing Package L	Resurfacing	8-Feb-2017	-	-	-	No Award
Resurfacing Package M	Resurfacing	15-Feb-2017	C.R. Jackson, Inc.	2,758,180.42	24-Jul-2017	Complete
Transportation Improvement Contract 1	Multi	5-May-2017	Palmetto Corporation	5,762,753.75	28-Aug-2017	Underway
Sidewalk Package "S7"	Sidewalk	13-Oct-2017	AOS Specialties, Inc.	174,127.31	15-Jun-2018	Complete
Resurfacing Package "N"	Resurfacing	14-Nov-2017	-	-	-	No Award
Candlewood Neighborhood Improvements Ph. 2	Neighborhood	15-Dec-2017	AOS Specialties, Inc.	399,662.00	15-Jun-2018	Complete
Pedestrian Intersection Improvements Projects	Ped	11-Apr-2018	-	-	-	No Award
Sidewalk Package "S6"	Sidewalk	11-Apr-2018	Armstrong Contractors, LLC	589,676.70	1-Oct-2018	Underway
Dirt Road Package "H"	Dirt Road	18-Apr-2018	McClam and Associates	1,518,811.07	1-Oct-2018	Underway
Dirt Road Package "G"	Dirt Road	19-Apr-2018	McClam and Associates	664,870.55	1-Oct-2018	Underway
Sidewalk Package "S8"	Sidewalk	9-May-2018	Corley Construction	92,847.00	1-Oct-2018	Underway
Resurfacing Package "O"	Resurfacing	11-May-2018	C.R. Jackson, Inc.	1,139,710.86	5-Sep-2018	Underway
Resurfacing Package "P"	Resurfacing	4-Jun-2018	Palmetto Corp. of Conway, Inc.	3,225,231.79	19-Nov-2018	Underway
Sidewalk Package "S9"	Sidewalk	1-Aug-2018	Corley Construction	544,902.00	pending	pending
Pedestrian Intersection Improvements Projects (re-	Ped	29-Aug-2018	pending	pending	pending	pending
Candlewood Neighborhood Improvements Ph. 3	Neighborhood	17-Oct-2018	pending	pending	pending	pending
Total Contract To-Date				161.081.978.36		

Total Contract To-Date

161,081,978.36

¹ Project procured by Richland County.

² Project procured and managed by Riverbanks Zoo. Value in Contract Amount column is Richland Penny funding commitment to-date.

³ Project procured and managed by South Carolina Department of Transportation (SCDOT). Value in Contract Amount column is Richland Penny funding commitment to-date.