

RICHLAND COUNTY TRANSPORTATION PENNY PROGRAM

Monthly Progress Report



Arcola Drive Sidewalk is nearing completion.



Construction of the Three Rivers Greenway boardwalk along the Millrace Rapids is nearing completion.



Building the embankment on Clemson Road Widening.



TABLE OF CONTENTS

Program (Overview and Program Management Activities)	
ACTIVE PROJECTS	
Widening	
Atlas Rd Widening	7
Bluff Road Phase 2 Improvements	8
Blythewood Rd Widening (Syrup Mill Road to I-77)	9
Blythewood Road Area Improvements	10
Broad River Rd Widening	11
Clemson Rd Widening	12
Hardscrabble Rd Widening	13
Leesburg Road Widening	14
Lower Richland Blvd Widening	15
North Main Street Widening	16
Pineview Rd Improvements	17
Polo Rd Widening	18
Shop Rd Widening	19
Spears Creek Church Rd Widening	20
Intersection	
Bull St. and Elmwood Ave. Intersection	21
Clemson Rd. and Sparkleberry Ln. (to Mallet Hill Rd.) Intersection	22
Garners Ferry Rd. and Harmon Rd. Intersection	23
North Springs Rd. and Harrington Rd. Intersection	24
Screaming Eagle Rd. and Percival Rd. Intersection	25
Special	
Shop Road Extension Phase 1	26
Shop Road Extension Phase 2	27
Innovista	
Innovista Transportation Related Projects 2 - Greene Street Phase 2	28
Neighborhood Improvement	
Broad River Corridor Neighborhood Improvements	29
Broad River Neighborhood Improvements	30
Candlewood Neighborhood Improvements	
Crane Creek Neighborhood Improvements	
Decker Blvd/Woodfield Park Neighborhood Improvements	
Southeast Richland Neighborhood Improvements	
Trenholm Acres / Newcastle Neighborhood Improvements	35
Greenway	
Columbia Mall Greenway	
Crane Creek Greenway Sections A, B, and C	
Gills Creek A Greenway (Ft. Jackson Bvd to near Mikell Ave - previously Lake Katherine to Bluff Rd)	
Dutchman Blvd, Polo Rd/Windsor Lake, and Woodbury/Old Leesburg Greenways	
Smith/Rocky Branch Greenway Sections A, B, and C	
Three Rivers Greenway Extension Ph. 1	41
Sidewalk	
Alpine Rd Sidewalk (Two Notch Rd to Percival Rd)	
Harrison Road Sidewalk (Two Notch Rd. to Forest Dr.)	
Percival Road Sidewalk (Forest Dr to Northshore Rd, previously Decker Blvd)	44



Polo Rd Sidewalk (Mallet Hill Rd to Alpine Rd)	45
Sidewalk Package S6	
Sidewalk Package S9	47
Sidewalk Package S10	
Sunset Sidewalk (Elmhurst Road to River Drive)	49
Bikeway	
Bikeway Program - Restriping	50
Bikeway Program - Road Diets	
Bikeway Program - Signs and Sharrows	
Bikeway Program -Shared Use Paths	
Pedestrian Improvement	
Pedestrian Improvement Projects	54
Dirt Road	
Dirt Road Paving Package G	55
Dirt Road Paving Package H	
Dirt Road Paving Package I	57
Dirt Road Paving Package J	
Dirt Road Paving Projects Years 1 & 2	
Dirt Road Paving Projects Years 3 & 4	
Resurfacing	
Resurfacing Package P	61
Resurfacing Package Q	
Resurfacing Package R	
Appendices	
A. Completed Projects	64
B. Right-of-Way Acquisition Summary	
C. Construction Procurement Summary	79



PROGRAM MANAGEMENT

Personnel	
Name	Role/Title
Michael Niermeier	Director of Richland County Transportation Program
Allison Steele, PE	Assistant Director of Richland County Transportation Program
David Beaty	Program Manager, Program Development Team

06-Nov-2012
09-Apr-2013
01-May-2013
07-Feb-2014
02-Jul-2014
11-Aug-2014
07-Oct-2014
03-Nov-2014
09-Dec-2014
23-Dec-2014
26-Jan-2015
02-Mar-2015
21-Apr-2015
27-Jan-2016
15-Mar-2016

Program Management Summary

Program Planning and Project Development:

The Program Development Team (PDT) and County staff continue to coordinate with stakeholders to ensure an inclusive approach to the planning and development of the Richland Penny projects. These stakeholders include community leaders, other government entities, and special interest groups and organizations. The team is currently coordinating on active projects with the following: Central Midlands Transit (COMET), The River Alliance, University of South Carolina, Gills Creek Watershed Association, the City of Columbia, Sustainable Midlands, and the South Carolina Department of Transportation (SCDOT). In addition, numerous public information and community outreach meetings are being held to garner input from Richland County Citizens.

Approximately 555 miles of data was collected for the Pavement Management System and the final report was approved by Council on 7/21/2015. The Street Saver program and associated data was transferred to Public Works. The technical specifications for required hardware were also provided to Public Works.

Pre-construction:

Design continues on the following projects:

- Widenings: (1) Broad River Road Widening, (2) Blythewood Road Widening, (3) Atlas Road Widening, (4) Shop Road Widening, (5) Polo Road Widening, (6) Lower Richland Boulevard Widening, and (7) Blythewood Road Area Improvements.
- Intersections: (1) Bull St. and Elmwood Ave. Intersection and (2) Clemson Road / Sparkleberry Lane Intersection.
- **Neighborhood Improvements**: (1) Crane Creek, (2) Decker Boulevard / Woodfield Park, (3) Broad River Corridor, and (4) Trenholm Acres / Newcastle.



- **Special**: (1) Shop Road Extension Phase 2.
- Greenways: (1) Gills Creek A Greenway, (2) Crane Creek Section A and (3) Smith / Rocky Branch Section C.
- Sidewalks and Bikeways: (1) Percival Road Sidewalk, (2) Alpine Road Sidewalk, (3) Sunset Drive Sidewalk, and 25 Bikeways.
- **Dirt Roads Program:** Management of over 100 dirt roads continues with roads being in various stages of planning, design and right-of-way acquisition services.

Upcoming design contracts include (1) Spears Creek Church Road Widening and (2) Concept phase design for Dutchman Boulevard, Polo/Windsor Lake and Woodbury/Old Leesburg Greenways (3) Concept phase design for Columbia Mall Greenway.

Right-of-Way:

The Right-of-Way acquisition process continues on the following projects:

- Shop Road Widening: Under the limited notice to proceed title opinions have been received and all preliminary contacts have been made. Thirty-eight (38) appraisals have been requested ten (10) received and two in review. Offers made on ten (10) parcels.
- Greene Street Phase 2 has twenty (20) parcels and twenty (20) parcels have been acquired to-date including five (5) railroad parcels.
- Bull Street/Elmwood Avenue Intersection has eight (8) parcels and five (5) parcels have been secured.
- Blythewood Road Widening has twenty-two (22) parcels; all appraisals have been received and offers have been made. Ten (10) deeds have been secured.
- Alpine Road Sidewalk has three (3) permission parcels, which have been secured, and two (2) acquisition parcels, which have been secured. Certification is pending.
- Percival Road Sidewalk has three (3) permission parcels and title opinions have been received.

Utility:

Screaming Eagle / Percival Intersection and Garners Ferry / Harmon Intersection Final Utility Reports were started and projected to be submitted in early July 2019. SCDOT has required that Dominion Gas relocate their 6" HP and 2" MP Gas Mains. Dominion and PDT have been working on coordinating alignments for the gas main in relation to other utility relocations and roadway design. PDT staff and HGB have been responding to the City of Columbia comments on the water and sewer relocation plans. Final utility reports, documents, and plans are projected to be submitted in July for Atlas Road Widening. The OET submitted responses to the City of Columbia review comments for the Garners Ferry Road / Harmon Road Intersection and Sunset Road Sidewalk Water Main relocation designs. The PDT utility staff has been reviewing and coordinating utility relocations on active dirt road projects. The water main relocation was submitted to the City of Columbia for review and responses provided to the city comments. Utility Coordination continues on all other active projects.

Procurement:

North Springs Road and Harrington Road Intersection project was advertised for bids on June 12, 2019. Bid opening will be held on July 17, 2019. Dirt Road Package "J" (6 roads) Recommendation to Award was approved by County Council on May 7, 2019 and contract execution continues. Resurfacing Package "Q" (52 roads) bids were received on June 26, 2019 and a recommendation to award will be presented to County Council in July.

Upcoming advertisements for bids include:

- 1) Innovista Greene Street Phase 2 Improvements
- 2) Dirt Road Package "K" (approximately 4 roads)
- 3) Polo Road Sidewalk (re-advertise)
- 4) Harrison Road Sidewalk (re-advertise)



- 5) Resurfacing Package "R" (45 roads)
- 6) Atlas Road Widening
- 7) Sidewalk Package "S10" (Clemson Road Sidewalk)
- 8) Screaming Eagle Rd. and Percival Rd. Intersection
- 9) Garners Ferry Rd. and Harmon Rd. Intersection

Construction:

Construction continues on the following projects:

- 1) Clemson Road Widening
- 2) Broad River Road Neighborhood Improvements (4 sidewalks)
- 3) Southeast Richland Neighborhood Improvements
- 4) Dirt Road Paving Package "I" (7 Roads)
- 5) Three Rivers Greenway
- 6) North Main Street Widening
- 7) Shop Road Extension Phase 1
- 8) Hardscrabble Road Widening
- 9) Dirt Road Paving Package "G" (Della Mae Road, La Brew Drive and London Avenue)
- 10) Dirt Road Paving Package "H" (S. Hask Jacobs Rd, Sara Matthews Rd, W. Miriam Ave, Net Dean Rd, Ashbury St, Minger Rd)
- 11) Sidewalk Package "S6" (Magnolia Street and School House Road)
- 12) Resurfacing Package "O" (39 roads)
- 13) Resurfacing Package "P" (80 roads)
- 14) Pedestrian Intersection Improvements Projects (16 Intersections)
- 15) Candlewood Neighborhood Improvements Phase 3
- 16) Sidewalk Package "S9" (Koon Road)

Internship Program:

The Richland Penny Internship program hosted seventy-three (73) internship positions to Richland County high school and college students between 2015-2019. Through the internship program, the students received hands-on experience while networking with professionals within several industries including Government, Engineering, Construction, Accounting and Finance, Public Relations, and Business. The program also provided outreach and career development services to local and statewide schools.

Financial Management:

The Program Development Team continues to coordinate with County staff on all financial matters and to track and report all program revenues, expenditures, and contracts. The draft 2019 CTIP is complete and finalization is pending coordination with and approval by County Council.



Program Financial Summary:

Revenues	Previous	Current Period	To-Date
Bond Proceeds	\$50,305,188.00	\$0.00	\$50,305,188.00
Federal Funds	\$12,754,072.58	\$0.00	\$12,754,072.58
State Funds	\$98,850.00	\$0.00	\$98,850.00
Sales Tax Collections	\$355,080,156.36	\$0.00	\$355,080,156.36
Other Sources	\$6,009,536.00	\$0.00	\$6,009,536.00
Total Revenue	\$424,247,802.94	\$0.00	\$424,247,802.94
Expenses	Previous	Current Period	To-Date
CMRTA (COMET)	\$99,562,063.39	\$0.00	\$99,562,063.39
Mitigation Bank	\$14,135,574.42	\$0.00	\$14,135,574.42
Bond Debt Service	\$50,405,582.00	\$0.00	\$50,405,582.00
County Transportation	\$3,181,667.40	\$35,460.29	\$3,217,127.69
County OSBO / SLBE	\$1,051,815.20	\$0.00	\$1,051,815.20
PDT LNTP	\$2,168,175.75	\$0.00	\$2,168,175.75
PDT Operations	\$5,668,240.88	\$0.00	\$5,668,240.88
Dirt Road Paving Management	\$3,784,959.96	\$0.00	\$3,784,959.96
Planning and Delivery	\$22,194,292.65	\$382,666.67	\$22,576,959.32
Design	\$25,199,155.61	\$765,897.74	\$25,965,053.35
Right-of-Way	\$11,698,689.66	\$504,609.15	\$12,203,298.81
Utilities	\$20,387,851.03	\$337,220.47	\$20,725,071.50
Construction	\$148,029,660.70	\$3,730,944.05	\$151,760,604.75
Total Expenses	\$407,467,728.65	\$5,756,798.37	\$413,224,527.02

Note on project "Cost Status" data within the Monthly Progress Report: Referendum amounts are based on 2012 prices and planning level assumptions. 2019 Estimates are based on design completion.



PROJECT: 271 ATLAS RD WIDENING District(s): 10, 11



SCHEDULE:

	2015	2016	2017	2018	2019	2020	2021	2022
Design								
Right of Way								
Utilities								
Construction								

FUNDING:

Phase	Referendum	*2019 Q1 Estimate
Planning & Delivery		\$2,159,929.99
Design	\$1,000,000.00	\$2,272,964.03
Right of Way	\$1,900,000.00	\$2,776,558.28
Utilities	\$1,500,000.00	\$6,860,501.75
Construction	\$13,200,000.00	\$29,893,567.21
Total:	\$17,600,000.00	\$43,963,521.26

SCOPE: The proposed scope recommends a 3-lane (2 travel lanes with a center turn lane) widened roadway from Bluff Road to Shop Road and then a 5-lane (4 travel lanes with a center turn lane) roadway from Shop Road to Garners Ferry Road. These improvements will accommodate bicyclists through the use of 4-foot on-street bike lanes and provide for pedestrians through the use of 5-foot sidewalks constructed behind the curb.

PHASE: Right of Way Phase

STATUS: The Right-of-Way acquisition is complete. The Norfolk Southern and CSX Transportation railroad construction agreements have been fully executed. Utility relocation design is on-going. Construction is anticipated to begin in 2019.



PROJECT: 272 BLUFF ROAD PHASE 2 IMPROVEMENTS District(s): 10



SCHEDULE:

	2015	2016	2017	2018	2019	2020	2021	2022
Design								
Right of Way								
Utilities								
Construction								

^{*} Note: A new schedule will be developed upon execution of the revised scope.

FUNDING:

Phase	Referendum *	2019 Q1 Estimate
Planning & Delivery		\$448,456.22
Design		\$2,063,844.10
Right of Way		\$518,760.00
Utilities		\$689,380.21
Construction	\$8,947,628.21	\$5,473,610.61
Total:	\$8,947,628.21	\$9,194,051.14

Note: \$16.7M listed in Referendum for Phases 1 & 2. \$9.6M (which includes an additional \$1.8M in outside funding) was allocated to Phase 1.

SCOPE: The proposed scope recommends resurfacing and constructing shared-used paths on both sides of the roadway from National Guard Rd/Berea Rd to South Beltline Blvd.

PHASE: Design Phase

STATUS: Richland County Council approved to revise the project scope from a five-lane widening with bicycle and pedestrian accommodations to shared-use paths on both sides of the roadway with resurfacing on June 5, 2018. The project is on hold as the project team is awaiting further direction from County staff.



PROJECT: 273 BLYTHEWOOD RD WIDENING (SYRUP MILL ROAD TO I-77) District(s): 02



SCHEDULE:

	2016	2017	2018	2019	2020	2021
Design						
Right of Way						
Utilities						
Construction						

FUNDING:

Phase	Referendum	*2019 Q1 Estimate
Planning & Delivery		\$642,458.95
Design	\$500,000.00	\$924,419.36
Right of Way	\$900,000.00	\$2,071,775.00
Utilities	\$700,000.00	\$1,080,952.31
Construction	\$5,900,000.00	\$9,232,260.15
Total:	\$8,000,000.00	\$13,951,865.77

SCOPE: The proposed scope recommends a 5-lane (4 travel lanes with a center turn lane) improvement from I-77 west to Syrup Mill Road. Provisions for bicycle and pedestrian accommodation are proposed through the construction of offset, shared-use paths. This project also includes a double-lane roundabout at the intersection of Community Rd and Cobblestone.

PHASE: Right of Way Phase

STATUS: Comments received from South Carolina Department of Transportation (SCDOT) on June 18, 2019 per their review of the previously submitted Preliminary Construction Plans (95% complete). Right-of-Way Authorization was received on October 22, 2018 and Right-of-Way Acquisitions are on-going. Responsibility of shared-use path maintenance to be resolved via a maintenance agreement between the County / Town (through an intergovernmental agreement, IGA) and the SCDOT. The IGA between the County/Town was executed in May 2019.



PROJECT: 274 BLYTHEWOOD ROAD AREA IMPROVEMENTS District(s): 02



SCHEDULE:

	2018	2019	2020
Design			

^{*} Note: Project is only scoped to 30% under current service order. Final design services to be contracted upon completion of preliminary design services.

FUNDING:

Phase	Referendum	*2019 Q1 Estimate
Planning & Delivery		\$1,163,461.58
Design	\$1,200,000.00	\$682,026.47
Right of Way	\$2,300,000.00	\$646,500.00
Utilities	\$1,700,000.00	\$646,500.00
Construction	\$15,800,000.00	\$23,048,161.95
Total:	\$21,000,000.00	\$26,186,650.00

SCOPE: The proposed scope recommends roadway improvements in the Blythewood Road area specific to a prioritized listing as provided by the Town of Blythewood.

Priority #1 - Widen and improve McNulty Street from Main Street to Blythewood Road;

Priority #2 - Widen, extend and improve Creech Road from Blythewood Road to Main Street;

Priority #3 - Widen and improve Blythewood Road from I-77 to Main Street;

Priority #4 - Widen and improve Blythewood Road from Syrup Mill to Fulmer Road.

PHASE: Design Phase

STATUS: Preliminary Plans (30%) for the McNulty Street Improvements project were submitted on April 12, 2019 for review; all services related to this phase of contract have been completed to-date. Transportation Ad Hoc Committee approved moving forward with design contract development for the McNulty St and Creech Rd projects on June 25, 2019.



PROJECT: 275 BROAD RIVER RD WIDENING District(s): 01



SCHEDULE:

	2016	2017	2018	2019	2020	2021	2022	2023	2024	2025
Design										
Right of Way										
Utilities										
Construction										

FUNDING:

Phase	Referendum	*2019 Q1 Estimate
Planning & Delivery		\$3,796,157.17
Design	\$1,600,000.00	\$2,646,505.92
Right of Way	\$3,200,000.00	\$5,220,601.75
Utilities	\$2,400,000.00	\$11,047,285.38
Construction	\$21,800,000.00	\$23,310,959.54
Total:	\$29,000,000.00	\$46,021,509.76

SCOPE: The proposed scope recommends a 5-lane section (4 travel lanes and a center turn lane) between Royal Tower Drive and Dutch Fork Road. Bicycle and pedestrian accommodations shall include on-street bike lanes and sidewalks.

PHASE: Design Phase

STATUS: Richland County executed a contract with the On-call Engineering Team (OET) on June 3, 2019 for additional design services per previous Council approval (March 3, 2019); Notice to Proceed was provided on June 17, 2019. The OET additional design services are underway, to include design modifications and additional project data collections. The schedule and baseline have been updated to reflect the additional design services.



PROJECT: 276 CLEMSON RD WIDENING District(s): 09, 10



SCHEDULE:

	2015	2016	2017	2018	2019	2020	2021
Design							
Right of Way							
Utilities							
Construction							

FUNDING:

Phase	Referendum	*2019 Q1 Estimate
Planning & Delivery		\$843,840.23
Design	\$1,300,000.00	\$1,431,984.26
Right of Way	\$2,600,000.00	\$598,055.00
Utilities	\$1,900,000.00	\$1,333,847.59
Construction	\$17,600,000.00	\$12,060,415.56
Total:	\$23,400,000.00	\$16,268,142.64

Note: Funding for this project includes \$800K in Federal Safety funds, per agreement with SCDOT (IGA-25-14(2)) and a \$180K Federal TAP Grant.

SCOPE: The proposed scope recommends a 5-lane section (4 travel lanes and a center turn lane) from Old Clemson Road to Sparkleberry Crossing with shared-use paths for bicyclists and pedestrians between Old Clemson Road and Chimneyridge Drive.

PHASE: Construction Phase

STATUS: Construction activities are underway including earthwork, storm drainage installation, utility relocations, and erosion control measures.



PROJECT: 277 HARDSCRABBLE RD WIDENING District(s): 02, 07, 08, 09



FUNDING:

Phase	Referendum	*2019 Q1 Estimate
Construction	\$29,860,800.00	\$29,860,800.00
Total:	\$29,860,800.00	\$29,860,800.00

Note: The Richland Penny Program is funding \$29.86M for this project. SCDOT/COATS is funding the remaining cost.

SCOPE: The proposed scope includes widening Hard Scrabble Road to four travel lanes and adding a center merge/turn lane. The project will extend from Farrow Road to Kelly Mill Road. Sidewalks, bicycle lanes, and intersection improvements are included. The Richland Penny Program is funding \$29.86 million towards this \$90 million construction contract. SCDOT/COATS is funding the remaining costs. This project is being managed by the South Carolina Department of Transportation (SCDOT) and the Richland Penny Program is providing limited CEI services.

PHASE: Construction Phase

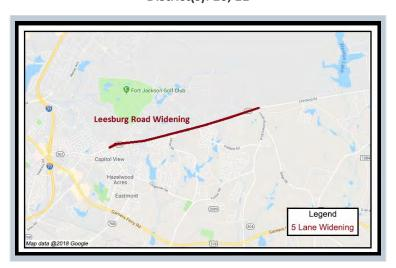
STATUS: The contractor full depth patched on the north end of the project between Clemson Road and Lake Carolina Blvd. They also placed surface for buildup between South Marchbank Pkwy and Lake Carolina. Waterline work is still critical in this area and is progressing ahead of Rice Creek Bridge work and construction of a temporary alignment. Bridge work at Crane Creek is on-going. Grading crews are still working on the placement of fill material in various areas throughout the project.

In the coming months the contractor is planning to continue bridge construction at Crane Creek and begin concrete work on the south end of the project at Farrow Rd. Grading work and storm drainage work will also be on-going throughout the project. Intermittent lane closures and shoulder closures can be expected in the coming months as this work progresses.

The project has an anticipated completion of Summer 2021.



PROJECT: 278 LEESBURG ROAD WIDENING District(s): 10, 11



FUNDING:

Phase	Referendum	*2019 Q1 Estimate
Construction	\$4,000,000.00	\$4,000,000.00
Total:	\$4,000,000.00	\$4,000,000.00

Note: The Richland Penny Program is funding \$4M for this project. SCDOT/COATS is funding the remaining cost.

SCOPE: This project is being managed by the South Carolina Department of Transportation (SCDOT). The proposed improvements consist of widening Leesburg Road from a two-lane section to a five-lane section from Fairmont Road to Lower Richland Boulevard and to include sidewalks along a portion of the project. The proposed project includes two travel lanes in each direction, a two-way left turn lane, a bridge replacement over Mill Creek, intersection realignments, sidewalks, widened outside lanes, and curb and gutters. The Richland Transportation Program is funding \$4 million towards this estimated \$49 million construction contract (per the current SCDOT STIP). SCDOT/COATS will fund all remaining costs.

PHASE: Right of Way Phase

STATUS: Right-of-way acquisition and design continue with advertisement for construction bids anticipated in the Fall of 2019. Construction is anticipated to begin in early 2020.



PROJECT: 279 LOWER RICHLAND BLVD WIDENING District(s): 11



SCHEDULE:

	2018	2019	2020
Design			

^{*} Note: Project is only scoped to 30% under current service order. Final design services to be contracted upon completion of preliminary design services.

FUNDING:

Phase	Referendum	*2019 Q1 Estimate
Planning & Delivery		\$305,687.73
Design	\$400,000.00	\$1,122,239.83
Right of Way	\$700,000.00	\$291,860.00
Utilities	\$500,000.00	\$630,000.00
Construction	\$4,500,000.00	\$4,625,962.43
Total:	\$6,100,000.00	\$6,975,749.99

SCOPE: The proposed scope recommends a 5-lane section (4 travel lanes and a center turn lane) between Rabbit Run and Garners Ferry Road and will include bicycle and pedestrian accommodations.

PHASE: Design Phase

STATUS: Richland County Council Transportation Ad Hoc Committee approved moving forward with design services up to 70% plans on June 25, 2019.



PROJECT: 280 NORTH MAIN STREET WIDENING District(s): 04



SCOPE: The proposed scope recommends improving the existing deteriorating roadway surface by repaving, improving roadway aesthetics by using imprinted and textured pavement stamping for designated crosswalks and landscape improvements where appropriate, improving night safety with street lighting, and improving pedestrian routes and crosswalks. Other proposed improvements include relocating overhead utilities to underground. In addition to \$35.4M in funding from the Richland Transportation Penny program (\$5.4M from Intersections), this project is also being funded with a \$16.7M Tiger Grant, a \$1.3M Federal Earmark and \$5.8M from the City of Columbia for water and sewer work.

SCHEDULE:

	2015	2016	2017	2018	2019	2020
Right of Way						
Utilities						
Construction						

FUNDING:

Phase	Referendum	*2019 Q1 Estimate
Planning & Delivery		\$5,212,181.46
Design		\$934,344.00
Right of Way		\$2,120,652.35
Utilities		\$10,812,173.21
Construction	\$30,000,000.00	\$44,101,500.72
Total:	\$30,000,000.00	\$63,180,851.74

Note: Additional funding for this project includes a \$16.7M Tiger Grant, a \$1.3M Earmark, \$5.8M from City of Columbia for water and sewer work, and \$5.4M from Richland Penny Intersections.

PHASE: Construction Phase

STATUS: Construction is approximately 65% complete. Utility relocation is approximately 90% complete and utilities continue relocating into the joint-use duct bank in the final section between Monticello Road and Fuller Avenue. Storm drainage installation is approximately 65% complete and continues between Monticello Road and Arlington Avenue. Concrete curb and gutter, sidewalks, and driveways are approximately 30% complete and continue to be installed between the railroad trestle and Avondale Drive. Street lighting installation is approximately 15% complete and the contractor continues to install conduit for street lighting between Sunset Drive and Miller Avenue. Daily lane closures along N. Main Street should be expected for construction, specifically north and south bound from Anthony Street to Fuller Avenue.



PROJECT: 281 PINEVIEW RD IMPROVEMENTS District(s): 10, 11



SCHEDULE:

	2015	2016	2017	2018	2019	2020	2021
Design							
Right of Way							
Utilities							
Construction							

^{*} Note: A new schedule will be developed upon execution of the revised scope.

FUNDING:

Phase	Referendum	*2019 Q1 Estimate
Planning & Delivery		\$452,516.07
Design	\$1,000,000.00	\$2,183,514.53
Right of Way	\$2,000,000.00	\$954,220.50
Utilities	\$1,500,000.00	\$687,961.75
Construction	\$13,700,000.00	\$4,645,046.45
Total:	\$18,200,000.00	\$8,923,259.30

SCOPE: The proposed scope recommends constructing a shared-use path on one side of the roadway, from Bluff Rd to Garners Ferry Rd.

PHASE: Design Phase

STATUS: Preliminary plans have been developed as directed by Richland County Council on June 5, 2018 to modify the project design to provide only bike/pedestrian accommodations along the project corridor, via a shared-use path on one side of the road. Responsibility of shared-use path maintenance to be resolved via a maintenance agreement between the County and South Carolina Department of Transportation (SCDOT). Project currently on-hold pending direction of project scope of work.



PROJECT: 282 POLO RD WIDENING District(s): 08, 09, 10



SCHEDULE:

	2018	2019	2020
Design			

^{*} Note: Project is only scoped to 30% under current service order. Final design services to be contracted upon completion of preliminary design services.

FUNDING:

Phase	Referendum	*2019 Q1 Estimate
Planning & Delivery		\$715,927.83
Design	\$700,000.00	\$1,163,223.33
Right of Way	\$1,400,000.00	\$1,440,000.00
Utilities	\$1,100,000.00	\$1,440,000.00
Construction	\$9,600,000.00	\$11,216,559.84
Total:	\$12,800,000.00	\$15,975,711.00

SCOPE: The proposed scope recommends a three-lane (two lanes with center turn lane) widened roadway from Two Notch Road to Mallet Hill Road with bicycle and pedestrian accommodations.

PHASE: Design Phase

STATUS: Richland County Council approved the recommended typical section on April 2, 2019. Richland County Council Transportation Ad Hoc Committee approved moving forward with design services up to 70% plans on June 25, 2019.



PROJECT: 283 SHOP RD WIDENING District(s): 10



SCHEDULE:

	2015	2016	2017	2018	2019	2020	2021	2022	2023	2024
Design										
Right of Way										
Utilities										
Construction										

FUNDING:

Phase	Referendum	*2019 Q1 Estimate
Planning & Delivery		\$3,116,864.65
Design	\$1,800,000.00	\$2,630,089.57
Right of Way	\$3,600,000.00	\$7,005,068.88
Utilities	\$2,700,000.00	\$17,711,131.92
Construction	\$25,000,000.00	\$21,351,752.69
Total:	\$33,100,000.00	\$51,814,907.71

SCOPE: The proposed scope recommends a 5-lane (4 travel lanes with a center turn lane) widened roadway with offset, shared use paths along both sides of the road (for bicycle and pedestrian accommodations) on Shop Road from George Rogers Boulevard to Mauney Drive.

PHASE: Right of Way Phase

STATUS: The PDT awaiting County execution of the On-Call Engineering Team (OET) contract budget transfer letter (provided on May 13, 2019) to conduct recommended design revisions at George Rogers Blvd and Mauney Dr per County Council approval on April 2, 2019. SCDOT provided Limited Right-of-Way Authorization on January 11, 2019 and Right-of-Way Acquisition services have begun. Responsibility of shared-use path maintenance to be resolved via a maintenance agreement between the County and South Carolina Department of Transportation (SCDOT); agreement to be finalized upon full Right-of-Way Authorization by SCDOT.



PROJECT: 284 SPEARS CREEK CHURCH RD WIDENING District(s): 09, 10



FUNDING:

Phase	Referendum	*2019 Q1 Estimate
Planning & Delivery		\$2,270,748.75
Design	\$1,500,000.00	\$1,673,126.10
Right of Way	\$2,900,000.00	\$3,375,000.00
Utilities	\$2,200,000.00	\$3,375,000.00
Construction	\$20,000,000.00	\$25,306,125.14
Total:	\$26,600,000.00	\$35,999,999.99

SCOPE: The proposed scope recommends a 5-lane (4 travel lanes and a center turn lane) section to accommodate the traffic between Two Notch Road and Jacobs Millpond Road (just north of I-20).

PHASE: Design Phase

STATUS: The On-Call Engineering Team (OET) contract for design services awaits County execution; approved in October 2018. Per County direction, the contract will require (3) readings and a public hearing prior to execution due to change in project termini from referendum. The termini change passed at the first County Council reading on June 5, 2018.



PROJECT: 293 BULL ST. AND ELMWOOD AVE. INTERSECTION District(s): 04



SCHEDULE:

	2017	2018	2019	2020
Design				
Right of Way				
Utilities				
Construction				

FUNDING:

Phase	Referendum	*2019 Q1 Estimate
Planning & Delivery		\$146,661.60
Design	\$100,000.00	\$385,486.81
Right of Way	\$200,000.00	\$185,885.00
Utilities	\$200,000.00	\$632,240.54
Construction	\$1,500,000.00	\$1,973,625.76
Total:	\$2,000,000.00	\$3,323,899.71

SCOPE: The proposed scope recommends that Elmwood Avenue have an additional lane constructed on the south side of Elmwood Avenue beginning at Marion Street and ending at the Bull Street intersection to provide eight lanes and a raised concrete median. The existing southbound right-turn lane from Bull Street to Elmwood Avenue is proposed to be converted to a channelized free flow movement. Bull Street is proposed to be restriped to add an additional northbound through lane and remove the southbound dedicated right turn onto Calhoun Street. The leg of Elmwood Avenue that is used as the entrance to the old Department of Mental Health Facility will retain the existing lane configurations.

PHASE: Right of Way Phase

STATUS: Right-of-Way acquisition is underway. Final for Review Construction plans are being revised to address comments from the South Carolina Department of Transportation (SCDOT). Construction is anticipated in 2019.



PROJECT: 295 CLEMSON RD. AND SPARKLEBERRY LN. (TO MALLET HILL RD.) INTERSECTION District(s): 09, 10



SCHEDULE:

	2015	2016	2017	2018	2019	2020	2021	2022
Design								
Right of Way								
Utilities								
Construction								

FUNDING:

Phase	Referendum	*2019 Q1 Estimate
Planning & Delivery		\$1,026,815.21
Design	\$300,000.00	\$1,214,329.80
Right of Way	\$600,000.00	\$5,828,902.60
Utilities	\$400,000.00	\$1,701,761.62
Construction	\$3,800,000.00	\$7,573,666.27
Total:	\$5,100,000.00	\$17,345,475.50

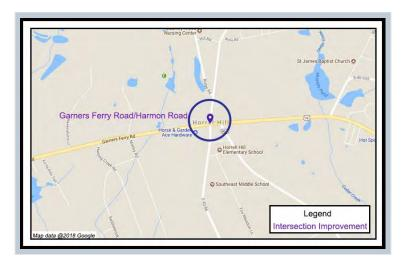
SCOPE: The proposed scope recommends improvements to the Clemson Road and Sparkleberry Lane intersection to increase intersection capacity. The project limits along Clemson Road begin at the Corporate Park Drive/Frontage Road intersection and end at Sparkleberry Crossing Road intersection and the limits along Sparkleberry Lane begin at Clemson Road and end at Mallet Hill Drive.

PHASE: Design Phase

STATUS: A Value Engineering study conducted has recommended a revised design approach. Per county staff approval, PDT initiated coordination efforts with South Carolina Department of Transportation (SCDOT) for review of the revised design studies. Per SCDOT comment, updated concept and traffic evaluation data provided on June 13, 2019. The schedule and baseline will be updated to reflect the revised design upon the County's approval.



PROJECT: 297 GARNERS FERRY RD. AND HARMON RD. INTERSECTION District(s): 11



SCHEDULE:

	2017	2018	2019	2020
Design				
Right of Way				
Utilities				
Construction				

FUNDING:

Phase	Referendum	*2019 Q1 Estimate
Planning & Delivery		\$84,253.65
Design	\$200,000.00	\$173,424.00
Right of Way	\$300,000.00	\$69,663.00
Utilities	\$200,000.00	\$179,509.73
Construction	\$1,900,000.00	\$908,221.54
Total:	\$2,600,000.00	\$1,415,071.92

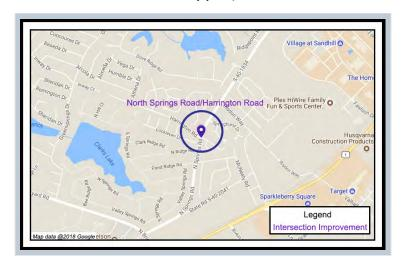
SCOPE: The proposed scope recommends that Garners Ferry Road be widened to provide a dedicated right turn lane onto Harmon Road. It is also proposed to provide widening along Harmon Road to provide turn lanes. No modifications to Horrell Hill Road are proposed with this project. A new traffic signal is to be installed with the proposed project.

PHASE: Construction Phase

STATUS: Richland County MS4 approved the land disturbance permit application on June 20, 2019 and forwarded for DHEC review and approval. Waterline relocation design submittal for the City of Columbia facilities was provided to the City for review and approval on June 25, 2019. Final utility coordination is on-going.



PROJECT: 301 NORTH SPRINGS RD. AND HARRINGTON RD. INTERSECTION District(s): 08, 09



SCHEDULE:

	2017	2018	2019	2020
Design				
Right of Way				
Utilities				
Construction				

FUNDING:

Phase	Referendum	*2019 Q1 Estimate
Planning & Delivery		\$72,146.25
Design	\$100,000.00	\$159,138.08
Right of Way	\$200,000.00	\$48,348.00
Utilities	\$200,000.00	\$102,239.66
Construction	\$1,500,000.00	\$1,023,333.83
Total:	\$2,000,000.00	\$1,405,205.82

SCOPE: The proposed scope recommends that North Springs Road be widened to provide a left turn lane for both the northbound and southbound directions while providing additional widening along Harrington Road to increase turning storage.

PHASE: Construction Phase

STATUS: Project was advertised for construction on June 12, 2019 and a pre-bid meeting was held on June 19, 2019. Bid opening is planned for July 17, 2019.



PROJECT: 303 SCREAMING EAGLE RD. AND PERCIVAL RD. INTERSECTION District(s): 09, 10



SCHEDULE:

	2017	2018	2019	2020
Design				
Right of Way				
Utilities				
Construction				

FUNDING:

Phase	Referendum	*2019 Q1 Estimate
Planning & Delivery		\$153,517.49
Design	\$100,000.00	\$307,217.50
Right of Way	\$100,000.00	\$22,525.00
Utilities	\$100,000.00	\$234,456.71
Construction	\$700,000.00	\$2,416,692.11
Total:	\$1,000,000.00	\$3,134,408.81

SCOPE: The proposed scope recommends realigning Screaming Eagle Road to bring the angle of the intersection closer to 90 degrees which will improve safety as well as widening Screaming Eagle Road to provide left and right turn lanes to improve capacity. Percival Road will also be widened to provide a left turn lane onto Screaming Eagle Road.

PHASE: Construction Phase

STATUS: Richland County MS4 approved the land disturbance permit application on June 20, 2019 and forwarded for DHEC review and approval. Final utility coordination is on-going.



PROJECT: 290 SHOP ROAD EXTENSION PHASE 1 District(s): 10



SCHEDULE:

	2015	2016	2017	2018	2019
Design					
Right of Way					
Utilities					
Construction					

FUNDING:

Phase	Referendum	*2019 Q1 Estimate
Planning & Delivery		\$3,184,083.02
Design	\$4,000,000.00	\$848,925.02
Right of Way	\$8,000,000.00	\$196,036.91
Utilities	\$6,000,000.00	\$1,565,575.92
Construction	\$53,800,000.00	\$29,024,053.09
Total:	\$71,800,000.00	\$34,818,673.96

Note: Funding for this project includes \$282K from city of Columbia and \$3.5M Economic Development for Utility work. \$71.8M in Referendum for Phases 1 & 2. Funds remaining at completion of Phase 1 will be allocated to Phase 2.

SCOPE: Extend Shop Road from Pineview Road to Longwood Road for approximately 1 mile. This is a 4-lane divided highway and will include a structure over Reeder Point Branch.

PHASE: Construction Phase

STATUS: Landscaping and installation of the traffic signal at Pineview Road is complete. Concrete pavement installation is complete, and the surface is being ground and the joints routed and sealed. Pavement markings will be installed throughout the project. The project failed to reach substantial completion on February 28, 2019. Liquidated Damages will be collected from March 1, 2019 until substantial completion is reached.



PROJECT: 324 SHOP ROAD EXTENSION PHASE 2 District(s): 10, 11



SCHEDULE:

	2018	2019	2020
Design			

^{*} Note: Project is only scoped to 30% under current service order. Final design services to be contracted upon completion of preliminary design services

FUNDING:

Phase	Referendum *2019 Q1 Estimate
Planning & Delivery	\$2,074,414.87
Design	\$2,916,524.00
Right of Way	\$3,160,000.00
Utilities	\$5,127,261.39
Construction	\$27,179,801.03
Total:	\$40,458,001.29

Note: \$71.8M was identified in the Referendum for Shop Road Extension Phases 1 & 2. Funds remaining at completion of Phase 1 will be allocated to Phase 2.

SCOPE: The proposed scope recommends extending Shop Road, from its Phase 1 terminus at S-960 (Longwood Road), east and north easterly to its future terminus at the intersection of US Route 378 (Garners Ferry Road) / S-222 (Trotter Road / Old Hopkins Road). The proposed new location roadway will consist of a two-lane with four-foot shoulder and ditch section. The project also includes three new location bridges.

PHASE: Design Phase

STATUS: County Council approved the Executive Summary of the conceptual studies and December 2018 public meeting on April 2, 2019. On June 25, 2019, Richland County Council Transportation Ad Hoc Committee approved moving forward with final design services.



PROJECT: 321 INNOVISTA TRANSPORTATION RELATED PROJECTS 2 - GREENE STREET PHASE 2 District(s): 05



SCOPE: This project consists of converting Greene Street from a 4-lane and 2-lane roadway to a 3-lane curb and gutter roadway with sidewalks and dedicated bike lanes from Huger Street to Gadsden Street. Additionally, this project includes a new bridge over the Norfolk Southern and CSX railroads to reconnect Greene Street. The project also includes permanently closing Devine Street between Pulaski Street and Gadsden Street and Gadsden Street behind the USC Greek Village at the Norfolk Southern crossings once the Greene Street roadway and bridge are open to traffic.

SCHEDULE:

	2015	2016	2017	2018	2019	2020	2021
Design							
Right of Way							
Utilities							
Construction							

FUNDING:

Phase	Referendum	*2019 Q1 Estimate
Planning & Delivery		\$1,370,427.16
Design		\$1,322,404.00
Right of Way		\$2,261,790.83
Utilities		\$3,075,955.52
Construction	\$31,800,000.00	\$20,407,312.53
Total:	\$31,800,000.00	\$28,437,890.04

Note: \$50M in Referendum for Phases 1, 2 and 3. Currently allocated: \$18M to Phase 1 and \$32M to Phase 2. Funds remaining at completion of Phases 1 and 2 will be allocated to Phase 3.

PHASE: Right of Way Phase

STATUS: The project has been approved for construction by the South Carolina Department of Transportation (SCDOT) and City of Columbia. Both railroad (Norfolk Southern and CSX Transportation) construction agreements are fully executed. Right-of-Way acquisition is nearing completion. Project is scheduled to be advertised in July pending County approval with construction anticipated to begin in Fall 2019.



PROJECT: 330 BROAD RIVER CORRIDOR NEIGHBORHOOD IMPROVEMENTS District(s): 02, 04, 05



SCHEDULE:

	2018	2019	2020
Design			

Note: Schedule dates are for completion of Phase 1 (concept design) only.

FUNDING:

Phase	Referendum	*2019 Q1 Estimate
Planning & Delivery	\$1,006,780.44	\$680,641.52
Design	\$2,800,000.00	\$2,000,000.00
Right of Way	\$5,600,000.00	\$5,600,000.00
Utilities	\$1,500,000.00	\$1,500,000.00
Construction	\$9,528,719.56	\$10,354,858.48
Total:	\$20,435,500.00	\$20,135,500.00

SCOPE: The scope of the proposed neighborhood improvement project(s) will be determined in Phase 1 (concept phase) of this project. Project(s) and scope options will be selected directly from the approved Richland County Neighborhood Master Plan and refined based upon public and stakeholder input and available funding.

PHASE: Design Phase

STATUS: Fee estimates/negotiations for Phase 2 are pending final direction/review of the scope from County Council.



PROJECT: 325 BROAD RIVER NEIGHBORHOOD IMPROVEMENTS



SCHEDULE:

	2015	2016	2017	2018	2019
Design					
Construction					

FUNDING:

Phase	Referendum *2	2019 Q1 Estimate
Planning & Delivery		\$108,006.54
Design		\$270,308.06
Right of Way		\$3,360.00
Utilities		\$72,315.00
Construction	\$1,607,000.00	\$1,333,010.41
Total:	\$1,607,000.00	\$1,787,000.01
Neter Fronting to dealer 6400K Feels		

Note: Funding includes \$180K Federal TAP Grant.

SCOPE: The Broad River Neighborhood Master Plan includes four projects that are included in the Transportation Penny Program. The four projects, selected through a process of public input, include sidewalks and some street-scape enhancements. The projects included are: McRae Street Sidewalk, Gibson Street Sidewalk, Pearl Street Sidewalk and Hart Street Sidewalk. The design of this project was delivered in two phases: Phase 1 consisted of developing a conceptual report outlining proposed scope of work based on stakeholder and public input. Phase 2 consisted of implementation and development of final design according to the recommendations from Phase 1.

Sub-Projects	District(s)	Status
1 McRae Street Sidewalk (Wellesley Dr. to Gibson St.)	04	Construction Phase
2 Gibson Street Sidewalk (McRae St. to Hart St.)	04	Construction Phase
3 Pearl Street Sidewalk (McRae St. to Broad River Rd.)	04	Construction Phase
4 Hart Street Sidewalk (Gibson St. to Pearl St.)	04	Construction Phase

STATUS: Construction of storm drainage and sidewalk on McRae, Gibson, Pearl and Hart Streets has begun.



PROJECT: 327 CANDLEWOOD NEIGHBORHOOD IMPROVEMENTS



SCHEDULE:

	2016	2017	2018	2019
Design				
Utilities				
Construction				

FUNDING:

Phase	Referendum *2	2019 Q1 Estimate
Planning & Delivery		\$138,792.77
Design		\$175,860.83
Right of Way		\$10,000.00
Utilities		\$82,004.33
Construction	\$1,850,000.00	\$1,443,342.07
Total:	\$1,850,000.00	\$1,850,000.00

SCOPE: The scope of the proposed neighborhood improvement project was determined in Phase 1 (concept phase) of this project. The project scope was selected directly from the approved Richland County Neighborhood Master Plan and refined based on public and stakeholder input and available funding. Phase 2 includes design and construction of the following: 1) Harrington Drive Sidewalk, 2) Athena Drive Sidewalk, and 3) Green Springs Drive Sidewalk. Phase 3 includes design and construction of the following: 1) Arcola Drive Sidewalk, 2) Concourse Drive Sidewalk, and 3) N. Chateau Drive Sidewalk.

Sub-Projects	District(s)	Status
1 Arcola Drive Sidewalk (Athena Dr. to Inway Dr.)	08	Construction Phase
2 Athena Drive Sidewalk (Harrington Dr. to Arcola Dr.)	08	Construction Complete
3 Concourse Drive Sidewalk (Green Springs Dr. to Sommerset Dr.)	08	Construction Phase
4 Green Springs Drive Sidewalk (Arcola Dr. to Seton Hall Dr.)	08	Construction Complete
5 Harrington Drive Sidewalk (North Springs Rd. to Athena Dr.	08	Construction Complete
6 North Chateau Drive Sidewalk (Green Springs Dr. to Cane Brake Cir.)	08	Construction Phase

STATUS: Construction of 5' wide sidewalk is approximately 30% complete. Contractor nears completion of sidewalk along Arcola Drive (west) and will continue installation of sidewalk on Concourse Drive.



PROJECT: 328 CRANE CREEK NEIGHBORHOOD IMPROVEMENTS



SCOPE: The scope of this project was determined in Phase 1 (concept phase) and was selected directly from the approved Richland County Neighborhood Master Plan and refined based public and stakeholder input and available funding. The project will be further broken down into two phases. Phase 2 will include (1) new sidewalk and streetscape improvements along Blue Ridge Terrace, Heyward Brockington Road, and Crane Church Road; and (2) streetscape improvements along Monticello Road. Phase 3 will include new sidewalks along Dakota Drive, Seagull Lane, Roberson Street, and Lincolnshire North Drive.

SCHEDULE:

	2018	2019	2020	2021
Design				
Right of Way				
Utilities				
Construction				

FUNDING:

Phase	Referendum	*2019 Q1 Estimate
Planning & Delivery	\$466,888.11	\$519,243.54
Design	\$2,076,000.00	\$2,076,000.00
Right of Way	\$14,000.00	\$100,000.00
Utilities	\$1,550,000.00	\$1,000,000.00
Construction	\$10,278,111.89	\$10,689,756.46
Total:	\$14,385,000.00	\$14,385,000.00

Sub-Projects	District(s)	Status
1 Blue Ridge Terrace Sidewalk and Streetscape	07	Design Phase
2 Heyward Brockington Road Sidewalk and Streetscape	07	Design Phase
3 Crane Church Road Sidewalk and Streetscape	07	Design Phase
4 Dakota Drive Sidewalk	07	Planning Phase
5 Seagull Lane Sidewalk	07	Planning Phase
6 Roberson Street Sidewalk	07	Planning Phase
7 Lincolnshire North Drive Sidewalk	07	Planning Phase
8 Monticello Road Streetscape	04	Design Phase

STATUS: Design services for Blue Ridge Terrace, Heyward Brockington Road, and Crane Church Road are approximately 70% complete.



PROJECT: 326 DECKER BLVD/WOODFIELD PARK NEIGHBORHOOD IMPROVEMENTS



SCOPE: The scope of the proposed neighborhood improvement project was determined in Phase 1 (concept phase) of this project. The project scope was selected directly from the approved Richland County Neighborhood Master Plan and refined based on public and stakeholder input and available funding. The project will be further broken down into two phases. Phase 2 will include design and plan development for Brookfield Sidewalk, Faraway Sidewalk and the Chatsworth Pedestrian Connector. Phase 3 will include Decker Blvd Streetscape improvements including intersection improvements along Decker Blvd.

SCHEDULE:

	2018	2019	2020	2021
Design				
Right of Way				
Utilities				
Construction				

Note: Schedule dates are for completion of Phases 2 and 3.

FUNDING:

Phase	Referendum *	2019 Q1 Estimate
Planning & Delivery		\$564,246.76
Design		\$1,027,869.40
Right of Way		\$963,300.00
Utilities		\$1,166,098.35
Construction	\$12,343,000.00	\$9,434,485.49
Total:	\$12,343,000.00	\$13,156,000.00

Note: Funding includes \$813K in CTC Resurfacing funds.

Sub-Projects	District(s)	Status
1 Brookfield Sidewalk (Decker Blvd. to Richland Northeast High School)	08	Design Phase
2 Faraway Drive Sidewalk (Decker Blvd. to Willowby St.)	08	Construction Phase
3 Chatsworth Pedestrian Connector (Chatsworth Rd. to Brookfield Rd.)	08	Design Phase
4 Decker Boulevard Streetscape (Trenholm Rd. to Brookfield Rd.)	03, 08	Design Phase
5 Decker Boulevard Streetscape (Brookfield Rd. to Percival Rd.)	08, 10	Design Phase
6 Decker Blvd/Trenholm Rd Pedestrian Intersection Improvement	03, 08	Design Phase
7 Decker Blvd/O'Neil Ct Pedestrian Intersection Improvements	08	Design Phase
8 Decker Blvd/Brookfield Rd Pedestrian Intersection Improvements	08	Design Phase
9 Decker Blvd/Faraway Dr Pedestrian Intersection Improvements	08	Design Phase
10 Decker Blvd/Percival Rd Pedestrian Intersection Improvements	08, 10	Design Phase

STATUS: Plan development is on-going for both phases of the project. Phase 2 design is approximately 99% complete and includes Brookfield Sidewalk, Faraway Sidewalk and Chatsworth Connector. Right-of-Way acquisition for Faraway Drive Sidewalk is complete. Phase 3 design is approximately 50% complete and includes Decker Blvd Streetscape and Decker Blvd Intersection Improvements. The project team is waiting on County direction on maintenance items to further progress Brookfield Sidewalk, Chatsworth Connector and Phase 3.



PROJECT: 318 SOUTHEAST RICHLAND NEIGHBORHOOD IMPROVEMENTS District(s): 11



SCHEDULE:

	2015	2016	2017	2018	2019	2020
Design						
Right of Way						
Utilities						
Construction						

FUNDING:

Phase	Referendum *2	2019 Q1 Estimate
Planning & Delivery		\$353,810.04
Design		\$577,944.21
Right of Way		\$263,856.43
Utilities		\$401,566.12
Construction	\$6,696,000.00	\$5,098,823.19
Total:	\$6,696,000.00	\$6,695,999.99

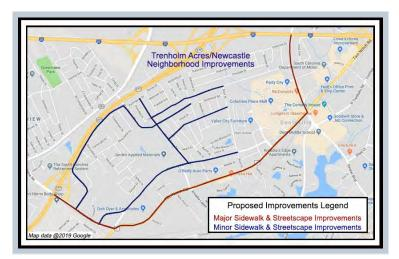
SCOPE: The Southeast Richland Neighborhood Master Plan includes three projects that are included in the Transportation Penny Program. The three projects are: (1) Multi-use path on Rabbit Run from Garners Park Road to Lower Richland Blvd; (2) Multi-use path on Lower Richland Blvd from Rabbit Run to the High School; (3) Garners Park Road: 2-lane road on new location from US 76/378 (Garners Ferry Road)/Garners Ferry Sports Complex to S-2089 (Rabbit Run), approximately 0.5 miles. A fourth project was included to correct an existing drainage problem with Rabbit Run.

PHASE: Construction Phase

STATUS: The Notice to Proceed with construction was issued on May 6, 2019. The contractor began mobilization and installation of construction signs.



PROJECT: 329 TRENHOLM ACRES / NEWCASTLE NEIGHBORHOOD IMPROVEMENTS



SCOPE: The scope of the proposed neighborhood improvement project(s) will be determined in Phase 1 (concept phase) of this project. Project(s) and scope options will be selected directly from the approved Richland County Neighborhood Master Plan and refined based upon public and stakeholder input and available funding.

STATUS: Concept phase design (Phase 1) was completed in January 2019. Phase 2 design services are currently being negotiated.

SCHEDULE:

	2018	2019	2020
Design			

Note: Schedule dates are for completion of Phase 1 (concept design) only.

FUNDING:

Phase	Referendum	*2019 Q1 Estimate
Planning & Delivery	\$215,679.76	\$228,051.58
Design	\$697,000.00	\$697,000.00
Right of Way	\$14,000.00	\$14,000.00
Utilities	\$590,000.00	\$386,460.00
Construction	\$3,873,978.24	\$4,065,146.42
Total:	\$5,390,658.00	\$5,390,658.00

Sub-Projects	District(s)	Status
1 Claudia Drive Sidewalk (Humphrey Dr to Roof St)	03	Design Phase
2 Humphrey Drive Sidewalk (Shakespeare Rd to Parkingson Dr)	03	Design Phase
3 Nancy Avenue Sidewalk (Humphrey Dr to Roof St)	03	Design Phase
4 Shakespeare Road Sidewalk (Fontaine Rd to Roof St)	03	Design Phase
5 Sprott Street Sidewalk (Humphrey Dr to Hearn Dr)	03	Design Phase
6 Warner Drive Sidewalk (Fontaine Rd to Westmore Dr)	03	Design Phase
7 Westmore Drive Sidewalk (Frontage Rd to Humphrey Dr)	03	Design Phase
8 Fontaine Road Streetscape (277 to Two Notch Rd)	03	Design Phase
9 Parklane Road Streetscape (Two Notch Rd to I-20)	03	Design Phase
10 Two Notch Road Streetscape (Fontaine Rd to Parklane Rd)	03	Design Phase



PROJECT: 131 COLUMBIA MALL GREENWAY District(s): 03, 08



FUNDING:

Phase	Referendum *2	019 Q1 Estimate
Planning & Delivery		\$22,641.94
Design		\$100,000.00
Right of Way		\$25,000.00
Utilities		\$22,250.00
Construction	\$648,456.00	\$478,564.06
Total:	\$648,456.00	\$648,456.00

SCOPE: The proposed project is a greenway which bypasses the congested areas around Columbia Mall, beginning at Trenholm Road North of O'Neil Ct. to Trenholm Road South of Dent Middle School.

PHASE: Planning Phase

STATUS: The Program Development Team and County Staff met with representatives from Jackson Creek Elementary and Richland 2 School District on April 10, 2019 to discuss options for the greenway being located on school property.



PROJECT: 133 CRANE CREEK GREENWAY SECTIONS A, B, AND C

District(s): 04



SCHEDULE:

	2018	2019	2020
Design			

Note: Schedule dates are for completion of Phase 1 (concept design) only.

FUNDING:

Phase	Referendum *	2019 Q1 Estimate
Planning & Delivery		\$100,756.70
Design		\$313,820.51
Right of Way		\$176,000.00
Utilities		\$95,000.00
Construction	\$2,796,039.00	\$2,110,461.79
Total:	\$2,796,039.00	\$2,796,039.00

Note: Cost estimate constrained to the Referendum and to be refined upon finalization of scope during concept phase.

SCOPE: The scope of the proposed Greenway(s) will be determined in Phase 1 (concept phase) of this project and refined based on public and stakeholder input and available funding. Proposed project sections include:

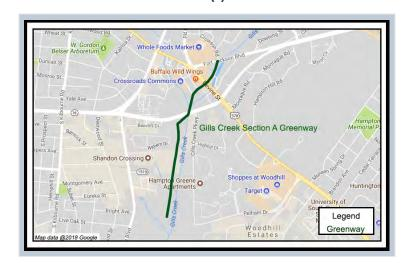
- 1) Section A: Canal Riverwalk to Monticello Rd;
- 2) Section B: Canal Riverwalk to Mountain Drive;
- 3) Section C: Canal Riverwalk to CIU campus.

PHASE: Design Phase

STATUS: The Executive Summary (Phase 1 concept design) was approved by County Council on April 2, 2019. Phase 2 design scope and fee are being negotiated with the On-Call Engineering Team (OET).



PROJECT: 136 GILLS CREEK A GREENWAY (FT. JACKSON BVD TO NEAR MIKELL AVE - PREVIOUSLY LAKE KATHERINE TO BLUFF RD) District(s): 06



SCHEDULE:

	2018	2019	2020	2021
Design				
Right of Way				
Utilities				
Construction				

Note: The baseline schedule was updated to reflect Phase 2 and Phase 3 Design Services.

FUNDING:

Phase	Referendum *2	2019 Q1 Estimate
Planning & Delivery		\$120,809.05
Design		\$906,661.53
Right of Way		
Utilities		\$151,070.00
Construction	\$2,246,160.00	\$1,067,619.42
Total:	\$2,246,160.00	\$2,246,160.00

SCOPE: The scope of this project was identified in Phase 1 (concept phase) of this project, and was based on public and stakeholder input, impact studies, and costs. Phase 2 scope includes approximately two thousand five hundred (2,500) linear feet of a greenway and trail with boardwalks and supporting facilities that extend along Gills Creek from S-2205 (Beecliff Drive) to S-407 (Mikell Lane). Phase 3 scope includes approximately two thousand four hundred fifty (2,450) linear feet of a greenway and trail with boardwalks and supporting facilities that extend along Gills Creek from SC 760 (Fort Jackson Boulevard) to S-2205 (Beecliff Drive).

PHASE: Design Phase

STATUS: 70% plans are tentatively scheduled for completion by the beginning of August. Geotechnical laboratory work is underway.



PROJECT: 140 DUTCHMAN BLVD, POLO RD/WINDSOR LAKE, AND WOODBURY/ OLD LEESBURG GREENWAYS District(s): 08



FUNDING:

Phase	Referendum *2	019 Q1 Estimate
Planning & Delivery		\$21,010.64
Design		\$196,308.96
Right of Way		\$35,000.00
Utilities		\$19,900.00
Construction	\$606,449.50	\$334,229.90
Total:	\$606,449.50	\$606,449.50

Note: Total cost constrained to referendum; phase costs to be refined upon finalization of scope.

SCOPE: The scope of the proposed Greenway(s) will be determined in Phase 1 (concept phase) of this project and refined based on public and stakeholder input and available funding. Proposed projects include:

- 1) Dutchman Boulevard Connector Greenway: Dutchman Boulevard to Lake Murray Boulevard;
- 2) Polo Road/Windsor Lake Boulevard Greenway: Windsor Lake Boulevard to the intersection of Alpine Road and Polo Road;
- 3) Woodbury/Old Leesburg Greenway project: Woodbury Drive to Old Leesburg Road.

PHASE: Design Phase

STATUS: Engagement of design services is pending Council decision on Greenway Program path forward.



PROJECT: 143 SMITH/ROCKY BRANCH GREENWAY SECTIONS A, B, AND C District(s): 04



SCHEDULE:

	2018	2019	2020
Design			

Note: Schedule dates are for completion of Phase 1 (concept design) only.

FUNDING:

Phase	Referendum *2	2019 Q1 Estimate
Planning & Delivery		\$109,082.78
Design		\$578,592.00
Right of Way		\$320,000.00
Utilities		\$86,000.00
Construction	\$2,747,621.00	\$1,653,946.22
Total:	\$2,747,621.00	\$2,747,621.00

Note: Cost estimate constrained to the Referendum and to be refined upon finalization of scope during concept phase.

SCOPE: The scope of the proposed Greenway(s) will be determined in Phase 1 (concept phase) of this project and refined based on public and stakeholder input and available funding. Proposed project sections include:

- 1) Section A: Northern Three Rivers to Clement Road;
- 2) Section B: Clement Road to Colonial Drive;
- 3) Section C: Granby Park to Gervais Street.

PHASE: Design Phase

STATUS: Richland County Council Transportation Ad Hoc Committee approved moving forward with design services up to 70% plans on June 25, 2019.



PROJECT: 144 THREE RIVERS GREENWAY EXTENSION PH. 1 District(s): 05



SCHEDULE:

	2015	2016	2017	2018	2019
Design					
Right of Way					
Utilities					
Construction					

FUNDING:

Phase	Referendum *2	2019 Q1 Estimate
Planning & Delivery		\$700,950.62
Design		\$99,194.00
Right of Way		\$192,040.00
Utilities		\$361,936.43
Construction	\$7,902,242.00	\$6,548,120.95
Total:	\$7,902,242.00	\$7,902,242.00

SCOPE: The proposed Three Rivers Greenway Extension Ph. 1 project incorporates an 8 foot wide concrete trail that undulates from I-26 along the Saluda River, and continues past River Banks Zoo to the confluence of the Saluda and Broad Rivers. Features of the greenway will include boardwalks, a maintenance building, security lighting, renovated boat ramp, parking lot, environmentally-friendly public restrooms, signage and information kiosks.

PHASE: Construction Phase

STATUS: Twenty-six boardwalks and 95% of the concrete sidewalk is complete. Construction of the boardwalk along the millrace area is approximately 98% complete. Installation of park furniture and appurtenances is complete. The electrical and lighting installation continues.



PROJECT: 146 ALPINE RD SIDEWALK (TWO NOTCH RD TO PERCIVAL RD) District(s): 03, 08, 10



SCHEDULE:

	2015	2016	2017	2018	2019	2020	2021
Design							
Right of Way							
Utilities							
Construction							

FUNDING:

Phase	Referendum *2	2019 Q1 Estimate
Planning & Delivery		\$195,135.99
Design		\$604,000.00
Right of Way		\$29,176.80
Utilities		\$325,395.93
Construction	\$1,988,175.00	\$3,277,516.40
Total:	\$1,988,175.00	\$4,431,225.12

Note: Funding includes \$803K in Federal Resurfacing funds and a \$180K Federal TAP Grant. Note: Referendum amount includes Sidewalk and Bikeway project funds.

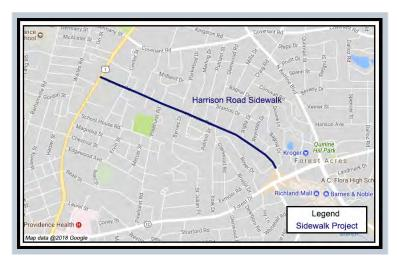
SCOPE: Scope includes resurfacing of Alpine Rd from Two Notch Rd to Percival Rd and a sidewalk will be constructed on one side. Project includes SCDOT resurfacing funds.

PHASE: Right of Way Phase

STATUS: On-Call Engineering Team (OET) will be completing drainage report after payment of back invoices.



PROJECT: 164 HARRISON ROAD SIDEWALK (TWO NOTCH RD. TO FOREST DR.) District(s): 03



SCHEDULE:

	2015	2016	2017	2018	2019	2020
Design						
Right of Way						
Utilities						
Construction						

FUNDING:

Phase	Referendum *2	2019 Q1 Estimate
Planning & Delivery		\$114,065.82
Design		\$253,000.00
Right of Way		\$96,240.00
Utilities		\$175,506.06
Construction	\$600,000.00	\$1,312,552.81
Total:	\$600,000.00	\$1,951,364.69

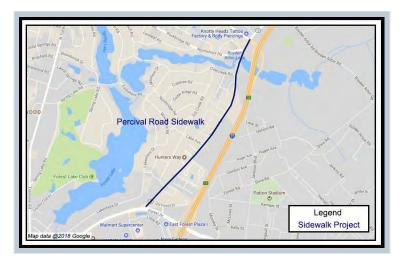
SCOPE: Project consists of a 5 ft. wide sidewalk on one side of Harrison Road from Two Notch Road to Forest Drive.

PHASE: Construction Phase

STATUS: Project is awaiting County Council action to determine whether it will be re-bid.



PROJECT: 178 PERCIVAL ROAD SIDEWALK (FOREST DR TO NORTHSHORE RD, PREVIOUSLY DECKER BLVD) District(s): 06, 08, 10



SCHEDULE:

	2016	2017	2018	2019	2020
Design					
Right of Way					
Utilities					
Construction					

FUNDING:

Phase	Referendum *2	2019 Q1 Estimate
Planning & Delivery		\$124,173.15
Design		\$339,353.20
Right of Way		\$7,140.00
Utilities		\$259,564.66
Construction	\$700,000.00	\$1,816,830.52
Total:	\$700,000.00	\$2,547,061.53

Note: Funding for this project includes \$2.5M in CTC funds.

SCOPE: Project consists of a 5 ft. wide concrete sidewalk on one side along Percival Road from Forest Drive to Decker Boulevard.

PHASE: Right of Way Phase

STATUS: Subsurface utility engineering services, surveying and mapping continues.



PROJECT: 180 POLO RD SIDEWALK (MALLET HILL RD TO ALPINE RD) District(s): 08, 09, 10



SCHEDULE:

	2015	2016	2017	2018	2019	2020
Design						
Right of Way						
Utilities						
Construction						

FUNDING:

Phase	Referendum *2	2019 Q1 Estimate
Planning & Delivery		\$131,294.83
Design		\$224,000.00
Right of Way		\$251,690.00
Utilities		\$133,532.65
Construction	\$403,444.00	\$2,195,253.27
Total:	\$403,444.00	\$2,935,770.75

SCOPE: Project consists of a shared-use path along the north side of Polo Rd. from Alpine Rd. to Mallet Hill Rd.

PHASE: Construction Phase

STATUS: Project is awaiting County Council action to determine whether it will be re-bid.



PROJECT: 589 SIDEWALK PACKAGE "S6"



SCHEDULE:

	2015	2016	2017	2018	2019
Design					
Utilities					
Construction					

FUNDING:

Phase	Referendum *20	019 Q1 Estimate
Planning & Delivery		\$74,976.88
Design		\$128,797.33
Right of Way		\$8,300.00
Utilities		\$42,923.83
Construction	\$1,311,340.00	\$705,758.37
Total:	\$1,311,340.00	\$960,756.41

SCOPE: The scope of work for Sidewalk Package "S6" includes the construction of a sidewalk along one side of Magnolia Street (from Pinehurst Road to Two Notch Road) and School House Road (from Two Notch Rd to Ervin St).

Sub-Projects	District(s)	Status
1 Magnolia St Sidewalk (Two Notch Rd to Pinehurst Rd)	03	Construction Phase
2 School House Rd Sidewalk (Two Notch Rd to Ervin St)	03	Construction Phase

STATUS: The contractor has been paid and is expected to return to work in late July 2019.



PROJECT: 766 SIDEWALK PACKAGE "S9"



SCHEDULE:

	2019	2020	2021
Construction			

FUNDING:

Phase	Referendum *2	019 Q1 Estimate
Planning & Delivery		\$21,993.86
Design		\$5,228.11
Right of Way		\$6,390.00
Utilities		\$11,658.18
Construction	\$92,891.00	\$237,866.95
Total:	\$92,891.00	\$283,137.10

SCOPE: Project scope includes the design and construction of a 5-foot concrete sidewalk along the following road: Koon Road (Malinda Road and Farmview Street).

Sub-Projects	District(s)	Status
1 Koon Road Sidewalk (Malinda Road to Farmview Street)	03	Construction Phase

STATUS: Construction is approximately 85% complete. Contractor continues to install concrete curb & gutter, sidewalks, and driveways along Koon Road and Farmview Street. Contractor initiated storm drainage installation on Farmview Street.



PROJECT: 769 SIDEWALK PACKAGE "S10"



FUNDING:

Phase	Referendum *2	019 Q1 Estimate
Planning & Delivery		\$32,992.04
Design		\$36,593.20
Right of Way		\$2,859.18
Utilities		\$26,899.89
Construction	\$564,728.00	\$310,997.20
Total:	\$564,728.00	\$410,341.51

SCOPE: Project scope includes the design and construction of 5-foot concrete sidewalks along the following road: Clemson Road Phase 1 (Frontage Rd to Percival).

Sub-Projects	District(s)	Status
1 Clemson Rd Sidewalk Ph. 1 (Frontage Rd to Percival of Two Notch Rd to	09, 10	Construction Phase
Percival Rd)		

STATUS: The bid package was approved and awaiting authorization to advertise.



PROJECT: 187 SUNSET SIDEWALK (ELMHURST ROAD TO RIVER DRIVE) District(s): 04



SCHEDULE:

	2015	2016	2017	2018	2019	2020	2021
Design							
Right of Way							
Utilities							
Construction							

FUNDING:

Phase	Referendum *2	2019 Q1 Estimate
Planning & Delivery		\$110,914.18
Design		\$335,155.83
Right of Way		\$80,233.00
Utilities		\$360,298.46
Construction	\$364,522.00	\$1,603,606.29
Total:	\$364,522.00	\$2,490,207.76

SCOPE: Project consists of a 5 ft. wide sidewalk along the north side of Sunset Dr. from River Dr. to Elmhurst Rd.

PHASE: Right of Way Phase

STATUS: Continue to obtain Right-of-Way.



PROJECT: 787 BIKEWAY PROGRAM - RESTRIPING

SCOPE: Restriping of Bikeways

Sub Projects	
Name	Comments
1 Alpine Rd Bike Lanes (Two Notch Rd to Percival Rd)	Included in project 146- Alpine Rd. Sidewalk
2 Beltline Blvd Bikeways (Forest Dr to Valley Rd)	Removed by SCDOT due to design restrictions.
3 Beltline Blvd Bikeways (Rosewood Dr to Devine St)	SCDOT to construction with future Resurfacing Project.
4 Beltline Blvd/Colonial Dr/Farrow Rd Bikeways (Harden St to Academy St)	Removed by SCDOT due to design restrictions.
5 Beltline Blvd/Devine St Bikeways (Rosewood Dr to Chateau Dr)	Combine with future SCDOT Resurfacing Project. SCDOT to construct.
6 Blossom St Bikeways (Assembly St to Sumter St)	Removed by SCDOT due to design restrictions.
7 Blossom St Bikeways (Huger St to Assembly St)	SCDOT to replace Blossom St. bridge over RR. SCDOT to
	construct.
8 Blythewood Rd Bikeways (Winnsboro Rd to Main St)	A segment is included as a part of project 273- Blythewood Rd. Widening
9 Broad River Rd Bikeways (Bush River Rd to Greystone Blvd)	Removed by SCDOT due to design restrictions.
10 Broad River Rd Bike Lanes (Greystone Blvd to Broad River Bridge)	Removed by SCDOT due to design restrictions.
11 Bull St Bikeways (Elmwood Ave to Victoria St)	Removed by SCDOT due to design restrictions.
12 Clemson Rd Bikeways (Brook Hollow Dr to Summit Pky)	Combine with future SCDOT Resurfacing Project.
	SCDOT to construct.
13 Clemson Rd Bikeways (Longtown Rd to Brook Hollow Dr)	Combine with future SCDOT Resurfacing Project. SCDOT to construct.
14 College St Bikeways (Lincoln St to Sumter St)	Funding provided to USC
15 Decker Blvd/Parklane Rd/Two Notch Rd Bikeways (Two Notch Rd to Percival Rd)	Removed by SCDOT due to design restrictions.
16 Garners Ferry Rd Bikeways (Rosewood Dr to True St)	Removed by SCDOT due to design restrictions.
17 Huger St Bikeways (Blossom St to Gervais St)	Removed by SCDOT due to design restrictions.
18 Leesburg Rd Bikeways (Garners Ferry Rd to Semmes Rd)	SCDOT widening with bike lanes from Fairmont to Semmes. SCDOT to construct.
19 Lincoln St Bikeways (Blossom St to Lady St)	Removed by SCDOT due to design restrictions.
20 Main St Bikeways (Pendleton St to Whaley St)	Funding provided to USC
21 Oneil Ct Bikeways (Decker Blvd to Parklane Rd)	Completed by SCDOT.
22 Rosewood Dr Bikeways (Bluff Rd to Garners Ferry Rd)	Removed by SCDOT due to design restrictions.
23 Shop Rd Bikeways (Beltline Blvd to Pineview Dr)	Removed by SCDOT due to design restrictions.
24 Sumter St Bikeways (Washington St to Senate St)	Removed by SCDOT due to design restrictions.
	,
25 Whaley St Bike Lanes (Lincoln St to Pickens St)	Restripe from Main to Pickens. Removed by SCDOT due to design restrictions.

STATUS: Bikeway projects include two roads that are parts of larger projects, four that were combined with SCDOT projects, three with funding given to USC, and 13 that were removed by the SCDOT for design restrictions. Restriping Two Notch Rd. from Fontaine Rd. to Head St. was completed by the SCDOT and is no longer reported by the PDT.



PROJECT: 785 BIKEWAY PROGRAM - ROAD DIETS

SCOPE: Road Diets are projects where a four-lane road is restriped to create a two-lane road with a center turn lane; and sharrows, where vehicle and bike traffic share the road when there is not enough room for a bike lane. Originally, this project had six identified roads, but two were removed due to safety concerns and coordination with USC's bikeway planning program.

Sub Projects		
Name	District(s)	Comments
1 Calhoun St Bikeways (Wayne St to Harden St)	04	Deferred at 3/19/2019 Council Meeting
2 Columbiana Dr Bikeways (Lake Murray Blvd to Lexington County Line)	02	Removed from Program due to SCDOT design restrictions
3 Hampton St Bikeways (Pickens St to Harden St)	04	Deferred at 3/19/2019 Council Meeting
4 Pendleton St Bikeways (Lincoln St to Marion St)	04, 05	Funding provided to USC
5 Pickens St Bikeways (Washington St to Rosewood Dr)	04, 05	
6 Pickens St/Washington St/Wayne St Bikeways (Hampton St (west) to Hampton St (east))	04, 05	

STATUS: Pending direction from Richland County.



PROJECT: 784 BIKEWAY PROGRAM - SIGNS AND SHARROWS

SCOPE: The Signs and Sharrows projects provide signs and sharrow markings and are coordinated with the City of Columbia and the SCDOT.

Sub Projects		
Name	District(s)	Status
1 Bonham/ Devereaux/ Heathwood/ Kilbourne/ Rickenbaker/ Sweetbriar Bikeways (Blossom to Fort Jackson)	05, 06	Design Phase
2 Bull St/Henderson St/Rice St Bikeways (Wheat St to Heyward St)	05	Design Phase
3 Catawba St Bikeways (Sumter St to Lincoln St)	05	Design Phase
4 Catawba St./Lincoln St./Heyward St./Tryon St./Williams St. Bikeways (Catawba St to Blossom St)	05	Design Phase
5 Chester St/Elmwood Ave/Wayne St Bikeways (Hampton St to Park St)	04	Design Phase
6 Clement Rd/Duke Ave/River Dr Bikeways (Main St to Monticello Rd)	04	Design Phase
7 College St/Laurens St/Oak St/Taylor St Bikeways (Greene St to Elmwood Ave)	05	Design Phase
8 Craig Rd Bikeways (Harrison Rd to Covenant Rd)	03	Design Phase
9 Edgefield St/Park St Bikeways (Calhoun St to River Dr)	04	Design Phase
10 Elmwood Ave Bikeways (Wayne St to Proposed Greenway Connector)	04, 05	Design Phase
11 Gervais St Bikeways (450' west of Gist St to Gist St)	05	Design Phase
12 Gervais St Bikeways (Gist St to Huger St)	05	Design Phase
13 Gervais St Bikeways (Park St to Millwood Ave)	04, 05	Design Phase
14 Gervais/ Gladden/ Hagood/ Page/ Senate/ Trenholm/ Webster Bikeways (Millwood Ave to Beltline Blvd)	05, 06	Design Phase
15 Greene St Bikeways (Assembly St to Bull St)	04, 05	Design Phase
16 Greene St Bikeways (Bull St to Saluda Ave)	04, 05	Design Phase
17 Harden St Bikeways (Devine St to Rosewood Dr)	05	Design Phase
18 Heyward St/Marion St/Superior St Bikeways (Whaley St to Wiley St)	05, 10	Design Phase
19 Holt Dr/Superior St Bikeways (Wiley St to Airport Blvd)	05, 10	Design Phase
20 Huger St/Lady St/Park St Bikeways (Gervais St east to Gervais St west)	05	Design Phase
21 Main St Bikeways (Calhoun St to Elmwood Ave)	04	Design Phase
22 Ott Rd Bikeways (Jim Hamilton Blvd to Blossom St)	05, 10	Design Phase
23 Saluda Ave Bikeways (Wheat St to Greene St)	05	Design Phase
24 Senate St Bikeways (Sumter St to Laurens St)	04, 05	Design Phase
25 Sumter St Bikeways (Blossom St to Wheat St)	05	Design Phase
26 Whaley St Bikeways (Lincoln St to Church St)	05	Design Phase

STATUS: The Signs and Sharrows Projects are in design. The review of the draft maintenance agreements by Richland County Legal Department began April 5, 2019. Coordination continues with City of Columbia and SCDOT. PDT staff have prepared the Project Manual for construction advertisement.



PROJECT: 786 BIKEWAY PROGRAM -SHARED USE PATHS

SCOPE: Shared Use Paths are paths over 5 feet wide used for bicyclists and pedestrians. Eight projects were identified in the 2012 Referendum.

Sub Projects		
Name	District(s)	Status
1 Assembly St Bikeways (Blossom St to Rosewood Dr)	10	Planning Phase
2 Assembly St Bikeways (Blossom St to Rosewood Dr)	05, 10	Planning Phase
3 Broad River Rd Bikeways (Harbison Blvd to Bush River Rd)	02, 04, 05	Not Started
4 Broad River Rd/Lake Murray Blvd Bikeways (I-26 to Harbison Blvd)	02	Not Started
5 Clemson Rd Bikeways (Summit Pky to Percival Rd)	08, 09, 10	Construction Phase
6 Colonial Dr Bikeways (Bull St to Slighs Ave)	04	Planning Phase
7 Dutchman Blvd Bikeways (Broad River Rd to Lake Murray Blvd)	02	Not Started
8 Polo Rd Bikeways (Two Notch Rd to 640' south of Mallet Hill Rd)	08, 09, 10	Design Phase
9 Two Notch Rd Bikeways (Alpine Rd to Spears Creek Church Rd)	03, 07, 08, 09	Planning Phase

STATUS: Pending direction from Richland County.



PROJECT: 767 PEDESTRIAN IMPROVEMENT PROJECTS



SCOPE: The following improvements are proposed to be made to these intersections: (1) Installation of ADA compliant handicap ramps where none currently exist and replacement of existing handicap ramps which are in a state of disrepair and/or do not meet standards; (2) Installation of pedestrian signal appurtenances with push buttons; (3) Installation or replacement of detectable warning surfaces; and (4) Installation or replacement of crosswalks.

STATUS: Construction of pedestrian ramps is complete. The contractor is installing the electrical components (pedestrian signal heads, etc.) and thermoplastic pavement markings.

SCHEDULE:

	2016	2017	2018	2019	2020
Design					
Utilities					
Construction					

FUNDING:

Phase	Referendum *2	019 Q1 Estimate
Planning & Delivery		\$84,592.00
Design		\$38,282.87
Right of Way		
Utilities		\$36,054.82
Construction	\$1,607,112.00	\$1,004,086.64
Total:	\$1,607,112.00	\$1,163,016.33

Sub-Projects	District(s)	Status
1 Assembly St and Calhoun St Pedestrian Improvements	04	Construction Phase
2 Assembly St and Gervais St Pedestrian Improvements	04, 05	Construction Phase
3 Assembly St and Laurel St Pedestrian Improvements	04	Construction Phase
4 Assembly St and Washington St Pedestrian Improvements	04, 05	Construction Phase
5 Blossom St and Saluda Ave Pedestrian Improvements	05	Construction Phase
6 Elmwood Ave and Park St Pedestrian Improvements	04	Construction Phase
7 Main St and Calhoun St Pedestrian Improvements	04	Construction Phase
8 Rosewood Dr and Beltline Blvd Pedestrian Improvements	05, 06	Construction Phase
9 Rosewood Dr and Harden St Pedestrian Improvements	05	Construction Phase
10 Rosewood Dr and Holly St Pedestrian Improvements	05	Construction Phase
11 Rosewood Dr and Marion St Pedestrian Improvements	05, 10	Construction Phase
12 Rosewood Dr and Ott Rd Pedestrian Improvements	05	Construction Phase
13 Rosewood Dr and Pickens St Pedestrian Improvements	05, 10	Construction Phase
14 Two Notch Rd and Brickyard Rd Pedestrian Improvements	08, 09	Construction Phase
15 Two Notch Rd and Maingate Dr/Windsor Lake Blvd Pedestrian Improvements	03	Construction Phase
16 Two Notch Rd and Sparkleberry Ln Pedestrian Improvements	09	Construction Phase



PROJECT: 588 DIRT ROAD PAVING PACKAGE "G"



SCHEDULE:

	2018	2019	2020
Construction			

FUNDING:

Phase	*2019 Q1 Estimate
Planning & Delivery	\$80,000.00
Utilities	\$53,372.60
Construction	\$782,482.34
Total:	\$915,854.94

Note: The referendum designated \$45M to the Dirt Roads Program.

SCOPE: The work consists of complete sitework and traffic control including, but not limited to: clearing and grubbing, demolition, unclassified excavation, borrow excavation, sub-base, earth base and aggregate base courses, hot mix asphalt, pavement markings, signage, storm drainage piping and structures, grassing and erosion control measures located within Richland County.

Sub-Projects	District(s)	Status
1 Della Mae Court	02	Construction Phase
2 La Brew Drive	02	Construction Phase
3 London Avenue	02	Construction Phase

STATUS: The contractor continues work on La Brew Drive, London Ave, and Della Mae Drive.



PROJECT: 719 DIRT ROAD PAVING PACKAGE "H"



SCHEDULE:

	2018	2019	2020
Construction			

FUNDING:

Phase	*2019 Q1 Estimate
Planning & Delivery	\$180,000.00
Utilities	\$154,108.71
Construction	\$1,784,183.35
Total:	\$2,118,292.06

Note: The referendum designated \$45M to the Dirt Roads Program.

SCOPE: The work consists of complete sitework and traffic control including, but not limited to: clearing and grubbing, demolition, unclassified excavation, borrow excavation, sub-base, cement stabilized earth base, hot mix asphalt, pavement markings, signage, storm drainage piping and structures, grassing and erosion control measures located within Richland County.

Sub-Projects	District(s)	Status
1 Ashbury Street	07	Construction Phase
2 Minger Road	02	Construction Phase
3 W Miriam Avenue	04	Construction Complete
4 S Hask Jacobs Road	07	Construction Phase
5 Net Dean Road	02	Construction Phase
6 Sara Matthews Road	07	Construction Phase

STATUS: The contractor has completed the paving work on W. Miriam Avenue. Work is underway on Minger Road, Net Dean Road, S. Hask Jacobs, and Sara Matthews Road.



PROJECT: 747 DIRT ROAD PAVING PACKAGE "I"



SCHEDULE:

	2019	2020	2021
Construction			

FUNDING:

Phase	*2019 Q1 Estimate
Planning & Delivery	\$95,281.18
Utilities	\$47,164.19
Construction	\$1,116,219.07
Total:	\$1,258,664.44

Note: The referendum designated \$45M to the Dirt Roads Program.

SCOPE: The work consists of complete sitework and traffic control including, but not limited to: clearing and grubbing, demolition, unclassified excavation, borrow excavation, sub-base, earth base and aggregate base courses, hot mix asphalt, pavement markings, signage, storm drainage piping and structures, grassing and erosion control measures located within Richland County.

District(s)	Status
01	Construction Phase
03	Construction Phase
01	Construction Phase
01	Construction Phase
01	Construction Phase
11	Construction Phase
11	Construction Phase
	01 03 01 01 01 11

STATUS: Construction continues on Howard Coogler Road, Manus Rd and Julian Addy Circle.



PROJECT: 771 DIRT ROAD PAVING PACKAGE "J"



SCOPE: The work consists of complete sitework and traffic control including, but not limited to: clearing and grubbing, demolition, unclassified excavation, borrow excavation, sub-base, earth base and aggregate base courses, hot mix asphalt, pavement markings, signage, storm drainage piping and structures, grassing and erosion control measures located within Richland County

Sub-Projects	District(s)	Status
1 Ehrlich St	10	Construction Phase
2 Hall St	03	Construction Phase
3 Haven Cir	01	Construction Phase
4 Mrs Mack's Rd	01	Construction Phase
5 Summer Haven Dr	01	Construction Phase
6 Youngs Chapel Church Rd	05	Construction Phase

STATUS: Dirt Road Package "J" Recommendation to Award was approved by County Council. Contract execution is underway. Construction is anticipated to begin this summer.



PROJECT: 331 DIRT ROAD PAVING PROJECTS YEARS 1 & 2

SCOPE: The proposed scope recommends the paving of existing dirt roads maintained by Richland County, accomplished in priority order at a rate permitted by available funding. The associated work includes public involvement, field surveys, design, rights of way acquisitions, utility coordination and permitting.

Sub Projects	District(s)	Status	Sub Projects	District(s)	Status
1 Billie Jacobs Rd	11	Indefinitely Delayed	15 Ravenbrook Rd	10	Right of Way Phase
2 Calvin Mays Rd	10	Indefinitely Delayed	16 Robert McKenzie Rd	10	Right of Way Phase
3 Country Place Ln	10	Right of Way Phase	17 Rockerfella Ln	07	Right of Way Phase
4 Dry Branch Way	10	Right of Way Phase	18 Robert James Rd	10	Design Phase
5 Entzminger Rd	02	Right of Way Phase	19 Rocky Rd	11	Design Phase
6 Goodwin Way	10	Right of Way Phase	20 Sandhill Estates Rd	10	Right of Way Phase
7 Grant Rd	11	Design Phase	21 Sassafras Rd	07	Design Phase
8 Jackson Rd	10	Right of Way Phase	22 Smith Myers Rd	10	Right of Way Phase
9 Ken Webber Rd	01	Design Phase	23 Smithcreek Rd	10	Design Phase
10 Lacaya Rd	02	Right of Way Phase	24 South Scott Rd	10	Right of Way Phase
11 Larger St	07	Design Phase	25 Spring Creek Rd	10	Design Phase
12 Nathan Ridge Ln	10	Design Phase	26 Taylor Arch Rd	10	Right of Way Phase
13 Old Palmetto Cir	10	Design Phase	27 Twin Ponds Rd	02	Right of Way Phase
14 Ollie Dailey Rd	01	Right of Way Phase	28 Valarie Rd	07	Design Phase

STATUS: Design and Right-of-Way Acquisition services continue for the Years 1 & 2 Dirt Roads. Projects are moved to the construction stage in order of completion.



PROJECT: 417 DIRT ROAD PAVING PROJECTS YEARS 3 & 4

SCOPE: The proposed scope recommends the paving of existing dirt roads maintained by Richland County, accomplished in priority order at a rate permitted by available funding. The associated work includes public involvement, field surveys, design, rights of way acquisitions, utility coordination and permitting.

Sub Projects	District(s)	Status
1 Adams Pond Rd	09	Indefinitely Delayed
2 Barbara Dr	07	Indefinitely Delayed
3 Barkley Rd	11	Design Phase
4 Barney Ln	08	Indefinitely Delayed
5 Bisbane Rd	07	Right of Way Phase
6 Bow String Rd	09	Right of Way Phase
7 Cornell Adams Run	11	Design Phase
8 Davis Smith Rd	07	Design Phase
9 Dogwood Shores Ln	11	Design Phase
10 Faust St	03	Right of Way Phase
11 Friend Way Rd	10	Indefinitely Delayed
12 Goff Field Ln	11	Indefinitely Delayed
13 Governor Pond Rd	07	Design Phase
14 H L Clarkson Rd	10	Right of Way Phase
15 Hampton Williams Rd	10	Indefinitely Delayed
16 High Valley Trl	07	Design Phase
17 Lake Dogwood Cir S	11	Design Phase

Sub Projects	District(s)	Status
18 Maggie Hipp Rd	02	Design Phase
19 Melton Rd	09	Right of Way Phase
20 Mt Pilgrim Church Rd	07	Design Phase
21 Nature Trail	09	Indefinitely Delayed
22 Prioleau Rd	10	Indefinitely Delayed
23 Ravenbrook Rd	10	Indefinitely Delayed
24 Rosa Dowdy Ln	10	Right of Way Phase
25 Sam Dubard Rd	07	Design Phase
26 Sandy St	09	Right of Way Phase
27 Snow Rd	07	Design Phase
28 South Dr	10	Design Phase
29 Stone House Rd	01	Design Phase
30 Tall Oaks Dr	01	Design Phase
31 Vallenga Rd	09	Right of Way Phase
32 Wessinger Ln	07	Design Phase
33 Wider Rd	11	Right of Way Phase
34 Wilson McCoy Rd	10	Design Phase

STATUS: Design and Right-of-Way Acquisition services continue for the Years 3 & 4 Dirt Roads. Projects are moved to the construction stage in order of completion.



PROJECT: 765 RESURFACING PACKAGE "P"

SCOPE: Scope includes concrete pavement patching, cleaning and resealing of joints, and routing, cleaning and sealing of random cracks in pavements of approximately 3.05 miles of roadway (24 roads) and the milling, full depth patching, and/or resurfacing of approximately 9.4 miles of asphalt roadway (57 roads).

STATUS: The contractor plans to resume concrete patching in Friarsgate Subdivision in July.

SCHEDULE:	2018	2019		2020	
Construction					
Sub Projects	D	istrict(s)		Status	
1 W Ashford Court		01	Cons	struction Compl	lete
2 Billsdale Court		01	Со	nstruction Phas	se
3 Billsdale Road		01	Со	nstruction Phas	se
4 Bradford Lane		09	Со	nstruction Phas	se
5 Chadford Road		01	Co	nstruction Phas	se
6 Crossthorn Road		01	Co	nstruction Phas	se
7 Dowgate Hill Cou	rt	08	Co	nstruction Phas	se
8 Falmouth Rise Ro	ad	08	Со	nstruction Phas	se
9 Hampstead Court		08	Со	nstruction Phas	se
10 Ixworth Green		08	Со	nstruction Phas	se
11 Lambeth Walk		08		nstruction Phas	
12 Lyne Cove Court		01		nstruction Phas	
13 Newgate End		08	Со	nstruction Phas	se
14 Oak Hampton Ro	oad	01	Со	nstruction Phas	se
15 Polo Ridge Circle	<u> </u>	08, 09	Со	nstruction Phas	se
16 Rainsborough W	'ay	08	Co	nstruction Phas	se
17 Ramsbury Court		01	Co	nstruction Phas	se
18 South Brick Road	b	08	Co	nstruction Phas	se
19 Trinity Three Cir	cle	01	Co	nstruction Phas	se
20 Trinity Three Co	urt	01		nstruction Phas	
21 Trinity Three Roa	ad	01	Co	nstruction Phas	se
22 Upton Grey Cou	rt	01	Со	nstruction Phas	se
23 Upton Grey Road	d	01	Со	nstruction Phas	se
24 Wells Garden Co	urt	01	Со	nstruction Phas	se
25 Westport Drive		09	Co	nstruction Phas	se
26 Anna B Lane		01	Со	nstruction Phas	se
27 Arborgate Court		02	Со	nstruction Phas	se
28 Arborland Court		02		nstruction Phas	-
29 Ashleys Place		11	Со	nstruction Phas	se
30 Azalea Circle		02	Со	nstruction Phas	se
31 Ballentine Point	Road	01		nstruction Phas	
32 Battery Road		01	Со	nstruction Phas	se
33 Bedford Way		11	Со	nstruction Phas	se
34 Bent Oak Court		07	Со	nstruction Phas	se
35 Berkeley Forest	Court	11	Со	nstruction Phas	se
36 Birchbark Court		08	Со	nstruction Phas	se
37 Blackburn Road	East	01	Со	nstruction Phas	se
38 Blue Bird Trail		01	Со	nstruction Phas	se
39 Bonbon Lane		07	Со	nstruction Phas	se
40 Boulters Lock Ro	ad	01		nstruction Phas	
41 Bronlow Drive		01	Со	nstruction Phas	se

'	, .	•
FUNDING:		*2019 Q1 Estimate
Planning & Delivery		\$380,000.00
Construction		\$3,797,754.97
Total:		\$4,177,754.97
Notes The referendum design	natad ¢10	M for the Decurfacing

Note: The referendum designated \$40M for the Resurfacing Program. The CTC added an additional \$1.4M.

Sub Projects	District(s)	Status
42 Brook Hollow Drive	08	Construction Phase
43 Carolee Court	01	Construction Phase
44 Cavendish Court	01	Construction Phase
45 Clouser Drive	01	Construction Phase
46 Craven Arms Court	01	Construction Phase
47 Evelyn Court	02	Construction Phase
48 Exton Shore Drive	11	Construction Phase
49 Falbrook Court	01	Construction Phase
50 Fincastle Avenue	10	Construction Phase
51 Garland Street	10	Construction Phase
52 Gidding Court	01	Construction Phase
53 Gowham Court	01	Construction Phase
54 Grantham Circle	01	Construction Phase
55 Grayside Road	01	Construction Phase
56 Grey Oak Lane	02	Construction Phase
57 Greys Court	11	Construction Phase
58 Hawks Ridge Lane	01	Construction Phase
59 Jadetree Court	11	Construction Phase
60 Key Road	10	Construction Phase
61 Kristyben Court	01	Construction Phase
62 Lely Court	01	Construction Phase
63 Maid Lynn Court	01	Construction Phase
64 North Palace Court	02	Construction Phase
65 Oak Knoll Drive	02	Construction Phase
66 Oakleaf Circle	02	Construction Phase
67 Old Garners Ferry Road	11	Construction Phase
68 Old Tree Court	02	Construction Phase
69 Padgett Woods Blvd	11	Construction Phase
70 Penningail Court	01	Construction Phase
71 Raintree Drive	01	Construction Phase
72 Ramblewood Drive	11	Construction Phase
73 Regents Court	11	Construction Phase
74 Ridgetop Court	09	Construction Phase
75 Riverwalk Court	02	Construction Phase
76 Southhampton Drive	01	Construction Phase
77 Spring Hope Road	10	Construction Phase
78 Sugar Pine Court	09	Construction Phase
79 Sutton Way	01	Construction Phase
80 Warly Court	07	Construction Phase
81 Wheatstone	08	Construction Phase



PROJECT: 770 RESURFACING PACKAGE "Q"



SCOPE: Milling, full depth patching, and/or resurfacing of approximately 16.74 miles of roadway located within Richland County.

Sub Projects	District(s)	Status	Sub Projects	District(s)	Status
1 Almeda Drive	08	Construction Phase	28 N Chateau Drive	08	Construction Phase
2 Ashley Brook Court	08	Construction Phase	29 Norse Way	09	Construction Phase
3 Ashley Crest Drive	07	Construction Phase	30 Oakmist Way	02	Construction Phase
4 Athena Drive	08	Construction Phase	31 Old Iron Road	10	Construction Phase
5 Bombing Range Road	09	Construction Phase	32 Olde Springs Road	07	Construction Phase
6 Bradbury Drive	07	Construction Phase	33 Petworth Court	07	Construction Phase
7 Brickingham Way	08	Construction Phase	34 Petworth Drive	07	Construction Phase
8 Briercliff Drive	07	Construction Phase	35 Rockwood Road	11	Construction Phase
9 Carriage House Road	08	Construction Phase	36 Rosewood Drive	10	Construction Phase
10 Centeridge Drive	10	Construction Phase	37 S Brighton Road	10	Construction Phase
11 Clover Bay Drive	07	Construction Phase	38 Savannah Drive	07	Construction Phase
12 Cokesbury Drive	03	Construction Phase	39 Shallow Brook Drive	09	Construction Phase
13 Columbia Club Drive E	09	Construction Phase	40 Shallow Pond Road	08	Construction Phase
14 Decker Boulevard	08	Construction Phase	41 Siegfried Lane	09	Construction Phase
15 Decker Park Road	08	Construction Phase	42 Sommerset Drive	08	Construction Phase
16 Foxfield Lane	09	Construction Phase	43 Springsdans Lane	09	Construction Phase
17 Glen Green Drive	07	Construction Phase	44 Sprott Street	03	Construction Phase
18 Glenshire Drive	07	Construction Phase	45 Stafford Road	10	Construction Phase
19 Hillvale Court	07	Construction Phase	46 Summer Vale Court	07	Construction Phase
20 Hillvale Drive	07	Construction Phase	47 Tea Olive Road	09	Construction Phase
21 Holly Ridge Court	07	Construction Phase	48 Viking Drive	09	Construction Phase
22 Holly Ridge Lane	07	Construction Phase	49 Wales Road	03	Construction Phase
23 Humble Drive	08	Construction Phase	50 Watson Way	09	Construction Phase
24 Huntcliff Court	09	Construction Phase	51 Whitehurst Way	07	Construction Phase
25 Longtown Road W	07, 09	Construction Phase	52 Woodlands Village	09	Construction Phase
26 Lost Tree Drive	08	Construction Phase	Court		
27 Meadowlake Court	07	Construction Phase	-		

STATUS: Resurfacing Package "Q" was advertised for bids on May 24, 2019 and the bid opening was held on June 26, 2019. A recommendation to award will be presented to Council for approval in July.



PROJECT: 783 RESURFACING PACKAGE "R"



SCOPE: Milling, full depth patching, and/or resurfacing of approximately 12.02 miles of roadway located within Richland County.

District(s)	Status	Sub Projects	District(s)	Status
11	Construction Phase	25 Padgett Woods	11	Construction Phase
01	Construction Phase	Boulevard		
11	Construction Phase	26 Pear Tree Circle	11	Construction Phase
02	Construction Phase	27 Prince Charles Court	11	Construction Phase
07	Construction Phase	28 Radcot Court	08	Construction Phase
11	Construction Phase	29 Ragsdale Drive	11	Construction Phase
11	Construction Phase	30 Raintree Court	11	Construction Phase
01	Construction Phase	31 Raintree Lane	11	Construction Phase
01	Construction Phase	32 Ramblewood Drive	11	Construction Phase
11	Construction Phase	33 Redington Way	01	Construction Phase
11	Construction Phase	34 Regents Court	11	Construction Phase
02	Construction Phase	35 Salusbury Lane	08	Construction Phase
11	Construction Phase	36 Spring Hope Road	10	Construction Phase
01	Construction Phase	37 Staffwood Court	01	Construction Phase
11	Construction Phase	38 Staffwood Drive	01	Construction Phase
11	Construction Phase	39 Stonemede Drive	01	Construction Phase
11	Construction Phase	40 Ventura Court	08	Construction Phase
11	Construction Phase	41 W Royal Tower Drive	01	Construction Phase
11	Construction Phase	42 Winding Creek Lane	08	Construction Phase
09	Construction Phase	43 Woodhouse Court	01	Construction Phase
01	Construction Phase	44 Woodlands West	09	Construction Phase
02	Construction Phase	45 Wyncliff Court	01	Construction Phase
02	Construction Phase			
	11 01 11 02 07 11 11 01 01 11 11 02 11 01 11 11 11 11 11 09 01	11 Construction Phase 11 Construction Phase 11 Construction Phase 12 Construction Phase 13 Construction Phase 14 Construction Phase 15 Construction Phase 16 Construction Phase 17 Construction Phase 18 Construction Phase 19 Construction Phase 19 Construction Phase 10 Construction Phase 11 Construction Phase 12 Construction Phase 13 Construction Phase 14 Construction Phase 15 Construction Phase 16 Construction Phase 17 Construction Phase 18 Construction Phase 19 Construction Phase 10 Construction Phase 10 Construction Phase 11 Construction Phase 12 Construction Phase 13 Construction Phase 14 Construction Phase 15 Construction Phase 16 Construction Phase 17 Construction Phase 18 Construction Phase 19 Construction Phase 10 Construction Phase 11 Construction Phase 11 Construction Phase 12 Construction Phase 13 Construction Phase 14 Construction Phase 15 Construction Phase 16 Construction Phase 17 Construction Phase 18 Construction Phase 19 Construction Phase 10 Construction Phase	11 Construction Phase 01 Construction Phase 11 Construction Phase 12 Construction Phase 13 Construction Phase 14 Construction Phase 15 Padgett Woods 16 Boulevard 17 Construction Phase 18 Radcot Court 19 Ragsdale Drive 19 Ragsdale Drive 11 Construction Phase 10 Construction Phase 11 Construction Phase 11 Construction Phase 12 Ramblewood Drive 13 Raintree Lane 14 Construction Phase 15 Padgett Woods 16 Boulevard 16 Pear Tree Circle 17 Prince Charles Court 18 Radcot Court 19 Ragsdale Drive 10 Raintree Court 11 Construction Phase 12 Ramblewood Drive 13 Redington Way 14 Regents Court 15 Salusbury Lane 16 Spring Hope Road 17 Construction Phase 18 Staffwood Court 19 Construction Phase 19 Stonemede Drive 10 Construction Phase 11 Construction Phase 11 Construction Phase 12 Winding Creek Lane 13 Woodhouse Court 14 Woodlands West 15 Wyncliff Court	11 Construction Phase 11 Construction Phase 11 Construction Phase 11 Construction Phase 12 Prince Charles Court 11 12 Construction Phase 13 Radcot Court 14 Construction Phase 15 Radcot Court 16 Construction Phase 17 Construction Phase 18 Radcot Court 19 Ragsdale Drive 19 Ragsdale Drive 11 Construction Phase 10 Construction Phase 11 Construction Phase 12 Ramblewood Drive 11 Construction Phase 13 Raintree Lane 14 Construction Phase 15 Salusbury Lane 16 Spring Hope Road 17 Construction Phase 18 Staffwood Court 19 Construction Phase 19 Construction Phase 10 Construction Phase 11 Construction Phase 12 Salusbury Lane 13 Salusbury Lane 14 Construction Phase 15 Salusbury Lane 16 Spring Hope Road 17 Construction Phase 18 Staffwood Drive 19 Construction Phase 19 Stonemede Drive 10 Construction Phase 10 Construction Phase 11 Construction Phase 12 Winding Creek Lane 13 Woodhouse Court 14 Woodlands West 15 Wyncliff Court 16 Court 17 Construction Phase 18 Construction Phase 19 Construction Phase 10 Construction Phase 10 Construction Phase 11 Construction Phase 12 Winding Creek Lane 13 Woodhouse Court 14 Woodlands West 15 Wyncliff Court 16 Court 17 Construction Phase 18 Court 19 Construction Phase 19 Construction Phase 10 Construction Phase 10 Construction Phase 11 Construction Phase 12 Winding Creek Lane 13 Woodlands West 14 Woodlands West 15 Construction Phase 16 Court 17 Construction Phase 17 Construction Phase 18 Court 19 Construction Phase 19 Construction Phase 19 Construction Phase 10 Construction Phase

STATUS: County Council will vote on bid advertisement on July 9, 2019.



COMPLETED PROJECTS

Wider	ning	Project Count	Length (miles)	District	Referendum	¹ Expended	² Substantial Completion
425	Bluff Rd Widening Phase 1	1	0.50	10	\$7,752,371.79	\$9,645,630.37	Aug-2017
	Widening Total	1	0.50		\$7,752,371.79	\$9,645,630.37	
Inters	ection	Project Count	Length (miles)	District	Referendum	¹ Expended	² Substantial Completion
292	Broad River Rd. and Rushmore Rd. Intersection	1		02	\$3,700,000.00	\$1,196,893.20	Jul-2016
294	Clemson Rd. and Rhame Rd./North Springs Rd. Intersection	1		08, 09	\$3,500,000.00	\$3,835,057.54	Aug-2017
296	Farrow Rd. and Pisgah Church Rd. Intersection	1		07	\$3,600,000.00	\$2,068,227.10	Jul-2018
299	Kennerly Rd. and Coogler Rd./Steeple Ridge Rd. Intersection	1		01	\$1,900,000.00	\$2,598,628.78	Dec-2016
302	North Springs Rd. and Risdon Way Intersection	1		08, 09		\$1,859,546.04	Dec-2016
304	Summit Pkwy and Summit Ridge Dr Intersection	1		08, 09	\$500,000.00	\$1,407,818.76	Jul-2016
305	Wilson Blvd. and Killian Rd. Intersection	1		07	\$2,600,000.00	\$404.80	
306	Wilson Blvd. and Pisgah Church Rd. Intersection	1		07	\$3,600,000.00	\$404.81	
	Intersection Total	8	0		\$21,200,000.00	\$12,966,981.03	
Specia	ıl ————————————————————————————————————	Project Count	Length (miles)	District	Referendum	¹ Expended	² Substantial Completion
289	Riverbanks Zoo Transportation-Related Projects 1	1		05	\$4,000,000.00	\$3,345,525.21	Aug-2016
	Special Total	1	0		\$4,000,000.00	\$3,345,525.21	
Innovi	sta	Project Count	Length (miles)	District	Referendum	¹ Expended	² Substantial Completion
319	Innovista Transportation Related Projects 1 - Greene Street Phase 1	1	0.70	05	\$18,200,000.00	\$17,897,970.34	Dec-2016
	Innovista Total	1	0.70		\$18,200,000.00	\$17,897,970.34	
Green	way	Project Count	Length (miles)	District	Referendum	¹ Expended	² Substantial Completion
139	Lincoln Tunnel Greenway	1	0.60	04, 05	\$892,739.00	\$1,512,060.93	Jul-2016
	Greenway Total	1	0.60		\$892,739.00	\$1,512,060.93	
Sidew	alk	Project Count	Length (miles)	District	Referendum	¹ Expended	² Substantial Completion
413 194	2015 Sidewalk Package "S1" Wildwood Ave Sidewalk (Monticello Rd to Ridgewood Ave	2	0.24 0.14	04	\$452,391.00	\$143,492.06	May-2016
							64 5



196	Windover St Sidewalk (Two Notch Rd to Belvedere Dr)		0.10	03			
414	2015 Sidewalk Package "S2"	2	0.14		\$284,038.00	\$194,348.71	Aug-2016
174	Maple St Sidewalk (Kirby St to Gervais St)		0.06	06			_
175	Mildred Ave Sidewalk (Westwood Ave to Duke Ave)		0.08	04			
415	2015 Sidewalk Package "S3"	2	0.43		\$1,166,827.00	\$313,136.25	Jul-2017
160	Franklin St Sidewalk (Bull St to N. Main St)		0.30	04			
166	Jefferson St Sidewalk (Bull St to Marion St)		0.13	04			
441	2015 Sidewalk Package "S4"	1	0.16		\$280,896.00	\$97,372.71	Aug-2016
195	Wiley St Sidewalk (Superior St to Edisto Ave)		0.16	10			
420	Previously Completed Sidewalk Projects	15	4.63		\$4,840,750.00		
148	Blossom St Sidewalk (Williams St to Huger St)		0.10	05			
149	Blythewood Rd Sidewalk (I-77 to Main St)		0.54	02			
151	Broad River Rd Sidewalk (Greystone Blvd to Broad River		0.48	04, 05			
454	Bridge)		0.40	0.4			
154	Calhoun St Sidewalk (Gadsden St to Wayne St)		0.10	04			
157	Colonial Dr Sidewalk (Harden St to Academy St)		0.37	04			
158	Columbiana Dr Sidewalk (Lexington County Line to Lake Murray Blvd)		0.98	02			
161	Gervais St Sidewalk (450' west of Gist St to Gist St)		0.05	05			
162	Gervais St Sidewalk (Gist St to Huger St)		0.19	05			
168	Laurel St Sidewalk (Gadsden St to Pulaski St)		0.20	04, 05			
170	Lincoln St Sidewalk (Heyward St to Whaley St)		0.11	05			
172	Lyon St Sidewalk (Gervais St to Washington St)		0.21	05			
179	Pinehurst Sidewalk (Harrison Road to Forest Drive)		0.70	03			
191	Veterans Sidewalk (Coachmaker Road to Coatsdale Road)		0.06	06, 11			
192	Veterans Sidewalk (Garners Ferry Rd to Wormwood Dr)		0.34	11			
193	Wayne St Sidewalk (Calhoun St to Laurel St)		0.20	04, 05			
442	Sidewalk Package "S5"	1	0.26		\$476,230.00	\$133,538.98	Mar-2017
184	Senate St Sidewalk (Gladden St to Kings St)		0.26	05, 06			
718	Sidewalk Package "S7"	3	0.75	•	\$1,880,076.00	\$181,606.42	Nov-2018
150	Bratton St Sidewalk (King St to Fairview (previously to Maple))		0.15	05	. , ,		
163	Grand St Sidewalk (Shealy St to Hydrick St)		0.46	04			
188	Marion St Sidewalk (Dreher to Crestwood - previously		0.14	05, 10			
	Heyward/Marion/Superior/Holt)						
745	Sidewalk Package "S8"	2	0.16		\$701,220.00	\$100,601.26	Feb-2019
177	Pelham Dr Sidewalk (Gills Creek Parkway to Garners Ferry Rd)		0.09	06			



189	Tryon St Sidewalk (Catawba St to Heyward St)		0.07	05			
	Sidewalk Total	28	6.77		\$10,082,428.00	\$1,164,096.39	
Bikewa	ау	Project Count	Length (miles)	District	Referendum	¹ Expended	² Substantial Completion
266	Two Notch Rd Bikeways (Head St to Albritton Rd - previously Beltline to Parklane)	1	3.50	03			
421	Previously Completed Bikeway Projects	5	1.93		\$393,706.00		
206	Blossom St Bikeways (Williams St to Huger St)		0.10	05			
238	Greene St Bikeways (Assembly St to 350' west of Lincoln St)		0.27	05			
250	Main St Bikeways (Elmwood Ave to Sunset Dr)		1.20	04			
264	Trenholm Rd Bikeways (South of Dent Middle School to Decker Blvd)		0.17	03, 08			
270	Wheat St Bikeways (Sumter St to Assembly St)		0.19	05			
	Bikeway Total	6	5.43		\$393,706.00	\$0.00	
Pedest	rian Improvement	Project Count	Length (miles)	District	Referendum	¹ Expended	² Substantial Completion
106	Broad River Rd and Bush River Rd Pedestrian Improvements	1		04, 05	\$94,536.00		·
L07	Devine St and Harden St/Santee Ave Pedestrian Improvements	1		05	\$94,536.00		
L08	Elmwood Ave and Bull St Pedestrian Improvements	1		04	\$94,536.00		
110	Harden St and Gervais St Pedestrian Improvements	1		04, 05	\$94,536.00		
111	Huger St and Blossom St Pedestrian Improvements	1		05	\$94,536.00		
112	Huger St and Gervais St Pedestrian Improvements	1		05	\$94,536.00		
113	Huger St and Greene St Pedestrian Improvements	1		05	\$94,536.00		
114	Huger St and Lady St Pedestrian Improvements	1		05	\$94,536.00		
117	Main St and Elmwood Ave Pedestrian Improvements	1		04	\$94,536.00		
122	Rosewood Dr and Kilbourne Rd Pedestrian Improvements	1		05, 06	\$94,536.00		
126	Two Notch Rd and Alpine Rd Pedestrian Improvements	1		03, 07	\$94,536.00		
128	Two Notch Rd and Decker Blvd/Parklane Rd Pedestrian Improvements	1		03	\$94,536.00		
	Pedestrian Improvement Total	12	0		\$1,134,432.00	\$0.00	
Dirt Ro	pad	Project Count	Length (miles)	District	Referendum	¹ Expended	² Substantial Completion
317	2014 Dirt Road Paving Package "B"	10	2.51			\$1,192,901.01	Nov-2014
333	Ethels Avenue		0.20	07			
334	Harold Street		0.26	07			



335	India Street		0.25	07			
337	Peafowl Road		0.19	07			
336	Pilgrim Road		0.47	07			
338	Prestley Drive		0.24	07			
339	Tammy Drive		0.09	07			
340	Ted Street		0.17	07			
341	Townsend Street		0.04	07			
342	William Duffie Road		0.60	07			
316	2014 Dirt Road Paving Package "C"	12	1.68			\$1,380,537.72	Jan-2015
348	Annie Entzminger Court		0.13	02			
344	Cedar Grove Lane		0.30	01			
350	Cheek Street		0.07	09			
349	Christy Creek Court		0.15	11			
351	Clayton Street		0.14	09			
345	Cliff Anderson Road		0.05	02			
352	Griggs Street		0.07	09			
353	Polk Street		0.07	09			
354	Sarah Road		0.14	09			
343	Tiger Paw Lane		0.18	01			
347	Winterwood Court		0.25	02			
346	Zachary Lane		0.13	02			
312	2014 Dirt Road Paving Package "D"	3	1.22			\$999,637.05	Jan-2015
360	Boylston Road		0.34	07			
358	Dunes Point		0.08	09			
359	Overlook Drive		0.80	07, 09			
314	2014 Dirt Road Paving Package "E"	5	0.72			\$626,908.98	Jul-2015
432	Kirk Road		0.10	10			
361	Pleasant Grove Lane		0.14	10			
362	PR Webber Road		0.22	10			
363	Simon Weston Road		0.13	10			
364	Sumpter Road		0.13	10			
431	2015 Dirt Road Paving Package "F" (Jouster St.)	1	0.12			\$166,004.01	Jun-2016
795	Jouster St		0.12	09			
	Dirt Road Total	31	6.25		\$0.00	\$4,365,988.77	



Resur	facing	Project Count	Length (miles)	District	Referendum	¹ Expended	² Substantial Completion
313	2014 Resurfacing Package "A"	14	4.83			\$1,379,767.10	Jun-2015
370	Brookview Lane		0.20	01			
377	Chelveston Drive		0.11	02			
368	Cheryse Court		0.16	01			
374	Concord Place Road		0.76	01			
376	Market Hall Court		0.08	01			
369	Murray Point Lane		0.14	01			
366	Muskrat Run		0.52	01			
367	Silver Fox Lane		0.64	01			
365	South Royal Tower Drive		0.27	01			
378	Southern Drive		0.18	10			
371	St. Albans Road		0.60	01			
372	St. Stephens East		0.05	01			
373	St. Stephens West		0.06	01			
375	Sweet Thorne Road		1.06	01			
315	2014 Resurfacing Package "B"	16	6.10			\$1,677,016.94	Jun-2015
389	American Italian Way		0.85	10			
384	Arcola Drive		0.56	08			
392	Beaver Dam Road		0.73	09			
386	Constable Lane		0.08	08			
382	Harrington Drive		0.44	08			
381	Harvest Hill Avenue		0.07	10			
387	Hibernia Street		0.07	08			
385	Inway Drive		0.43	08			
390	Quaker Road		0.24	10			
437	Roundtree Road		0.40	07			
391	Sagemont Drive		0.46	10			
383	Splendora Drive		0.13	08			
587	Valhalla Court		0.02	09			
379	Windmill Orchard Road		0.19	09			
380	Windridge Road		0.19	09			
388	Wotan Road		1.24	09			
320	2014 Resurfacing Package "C"	15	2.36			\$1,490,665.17	Dec-2015
407	Baker House Court		0.03	07			



401	Baker House Road		0.17	07		
404	Blakesmoor Road		0.17	07		
405	Calley Court		0.03	07		
398	Claey Court		0.02	07		
397	Finn Court		0.04	07		
395	Firebridge Road		0.21	07		
396	Gale River Road		0.14	07		
399	Great North Court		0.02	07		
394	Great North Road		0.71	07		
402	Halton Court		0.11	07		
400	King Maker Court		0.06	07		
403	South Shields Road		0.20	07		
393	Trader Mill Road		0.43	07		
406	Tweed Court		0.02	07		
586	2016 Resurfacing Package "H"	125	23.41		\$6,650,809.28	Nov-2017
470	Abberton Court		0.04	07		
471	Ashbourne Road		0.17	01		
472	Baldur Court		0.10	09		
473	Beckton Court		0.07	07		
474	Brookwood Drive		0.40	10		
475	Business Park Boulevard		0.37	07		
476	Camino Court		0.08	10		
477	Cape Lookout Court		0.08	02		
478	Chanwood Court		0.27	11		
479	Chanwood Drive		0.44	11		
480	Charles Towne Court		0.36	11		
481	Chimneyridge Drive		0.17	10		
482	Chukker Hill Court		0.02	09		
483	Cockspur Road		0.22	01		
484	Columbia Ave		0.21	02		
485	Commerce Drive NE		0.24	03		
486	Corby Court		0.03	07		
487	Cowdray Park		0.20	09		
488	Craigwood Drive		0.42	09		
489	Cranley Court		0.02	07		
490	Cranley Road		0.25	07		



491	Creekfield Court	0.06	07
492	Crown Point Court	0.12	02
493	Denbeck Road	0.24	01
494	Doncaster Drive	0.56	01
495	Durham Creek Court	0.14	07
496	Esther Circle	0.02	07
497	Fairfield Park Road	0.09	07
498	Finley Road	0.21	07
499	Flagbury Road	0.06	01
500	Fontaine Center Drive	0.30	03
501	Foxwood Knl	0.08	09
502	Freya Court	0.03	09
503	Green Rose Road	0.12	07
504	Green Springs Circle	0.04	08
505	Green Springs Court	0.18	08
585	Greengate Court	0.02	03
586	Greengate Drive	0.31	03
506	Grinders Mill Road	0.25	07
507	Gristmill Court	0.09	07
508	Halling Court	0.04	09
509	Halling Drive	0.34	09
510	Hamilton Drive	0.36	07
511	Hexham Circle	0.17	01
512	Hurlingham Drive	0.16	09
513	Kelly Court	0.04	07
514	Lansing Circle	0.26	07
515	Lee Hills Drive	0.29	11
516	Leila Lane	0.11	07
517	Lindevon Lane	0.07	07
518	Locklier Road	0.17	07
590	Loki Court	0.05	09
519	Lowescroft Circle	0.15	01
587	Maingate Drive	0.25	03
520	Midgard Court	0.02	09
521	Millhouse Circle	0.02	07
522	Millhouse Court	0.16	07



523	Millstone Court	0.09	07
524	Millwood Court	0.09	11
525	Millwood Drive	0.62	11
526	Moss Field Court	0.02	07
527	Moss Field Road	0.03	07
528	Mountain Laurel Court	0.23	08
529	Mountain Laurel Lane.	0.15	08
530	N Cross Court	0.10	08
531	N Donar Court	0.04	09
532	N Donar Drive	0.96	09
533	N Highland Forest Drive	0.30	07
534	Newworth Court	0.47	07
591	Norse Drive	0.08	09
535	Northbrown Court	0.17	10
536	Northbrown Road	0.03	10
537	Northfield Court	0.03	07
538	Oak Brook Court	0.07	09
539	Oak Brook Drive	0.66	09
540	Oakleaf Road	0.24	08
541	Odin Court	0.24	09
542	Ola Street	0.05	07
543	Ouida Street	0.03	03
544	Paddock Place	0.10	09
545	Penelope Lane	0.03	03
546	Pioneers Point Court	0.12	02
547	Pond Ridge Road E	0.03	09
548	Ralph Court	0.21	03
549	Roxann Drive	0.07	03
550	Runneymede Court	0.03	09
551	Runneymede Drive	0.03	09
552	Saddleback Ledge Court	0.07	02
553	Saddletrail Road	0.09	07
554	Saint Albans Court	0.32	01
555	Settlers Way	0.07	02
556	Sheridan Drive	0.10	08
557	Shetford Road	0.34	01
33/	SHELLOLU NOAU	0.23	OI



558	Smithfield Road		0.23	03		
559	Split Rock Court		0.08	02		
560	Springwoods Lake Drive		0.17	07		
561	Springwoods Lake Point		0.14	07		
562	Stanford Ridge Court		0.07	01		
563	Stockport Road		0.16	07		
588	Stonegate Drive		0.36	03		
564	Surfwood Drive		0.24	10		
565	Sweet Thorne Circle		0.48	01		
566	Sweet Thorne Court		0.09	01		
567	Tea Rose Court		0.06	08		
568	Thornfield Court		0.03	07		
569	Thornfield Road		0.35	07		
570	Thornridge Road		0.06	09		
571	Timber Knoll Drive		0.40	01		
572	Tomafield Court		0.04	07		
593	Valhalla Circle		0.25	09		
594	Valhalla Drive		1.66	09		
592	Valkyrie Blvd		0.27	09		
573	Valley End Court		0.03	07		
574	Wallbrook Court		0.06	01		
575	Watts Lane		0.23	07		
576	Wayland Court		0.05	09		
577	Whiteoak Ridge Road		0.17	07		
578	Wildewood Club Court		0.11	09		
579	Willow Bend Court		0.03	09		
580	Winslow Court		0.16	07		
581	Winslow Way		0.79	07		
589	Woodgate Drive		0.11	03		
582	Woodshore Circle		0.06	08		
583	Woodshore Court		0.04	08		
584	Woodshore Drive		0.41	08		
408	Pavement Management System	1		01, 02, 03, 04,	\$473,079.92	Jul-2015
				05, 06, 07, 08,		
				09, 10, 11		
597	Resurfacing Package "I"	9	1.73		\$1,016,782.77	Nov-2017



444	Brickling Road		0.46	01		
446	Cotswold Court		0.04	01		
447	Cove Court		0.07	01		
448	Cove View Drive		0.16	01		
452	Hayburg Drive		0.14	01		
453	Headwater Circle		0.27	01		
465	Shell Cracker Court		0.04	01		
468	Wells Point Drive		0.19	01		
469	Wychwood Road		0.36	01		
598	Resurfacing Package "J"	8	1.04		\$544,988.39	Nov-2017
443	Avocet Court		0.10	02		
449	Egret Court		0.06	02		
454	Heron Court		0.01	02		
455	Heron Drive		0.62	02		
460	Merganser Court		0.05	02		
463	Peregrine Court		0.06	02		
464	Plover Court		0.07	02		
467	Swallow Court		0.07	02		
599	Resurfacing Package "K"	8	0.98		\$549,839.64	Nov-2017
450	Golden Court		0.02	07		
451	Golden Oak Circle		0.03	07		
456	Leaf Circle		0.04	07		
457	Lincolnshire Boulevard		0.12	07		
458	Lincolnshire Court		0.07	07		
459	Meadowlake Drive		0.65	07		
462	Oak Timber Circle		0.03	07		
466	Silver Oak Circle		0.02	07		
596	Resurfacing Package "M"	57	10.28		\$2,805,724.19	Nov-2018
601	Addy Court		0.05	07		
602	Aiken Hunt Circle		0.98	09		
603	Avenel Court		0.03	09		
604	Balfour Court		0.06	07		
605	Brafield Place		0.21	01, 02		
606	Brookline Court		0.03	09		
607	Bucktail Drive		0.14	01		
608	Chasewood Court		0.07	07		



609	Clay Court	0.03	01
610	Clearidge Court	0.03	07
611	Clearwell Court	0.04	07
612	Darcy Court	0.03	02
613	Den Hague Court	0.05	09
614	Deuce Court	0.06	01
615	Doral Court	0.03	09
616	Elton Court	0.04	07
617	Fawnwood Court	0.07	07
618	Firestone Court	0.03	09
619	Forty Love Point	0.55	01
620	Glen Ridge Court	0.10	01
621	Gleneagle Circle (NE section)	0.63	01
622	Glenhawk Loop	0.26	01
623	Green Rose Road	0.81	07
624	Kenmure Court	0.03	09
625	Lancer Court	0.07	07
626	Lionburg Court	0.02	07
627	Marway Court	0.02	01
628	Match Point Drive	0.31	01
629	Meadow Creek Drive	0.17	07
630	Misty Glen Court	0.11	01
631	Newcourt Place	0.04	07
632	North Crossing Court	0.06	09
633	North Crossing Drive	0.15	09
634	Persimmon Wood Court	0.19	01
635	Pintail Lane	0.11	09
636	Pond Edge Lane	0.10	01
637	Racket Road	0.29	01
638	Riverwalk Way	0.26	01, 02
639	Ruthberry Court	0.07	07
640	Sagamare Road	0.20	07
641	Sawgrass Court	0.03	09
642	Set Point Court	0.04	01
643	Spyglass Court	0.08	09
644	Staffwood Drive	0.54	01



645	Stamhope Court		0.14	07		
646	Teal Way		0.08	09		
647	Tennis Court		0.07	01		
648	Tillbury Drive		0.10	07		
649	Tipton Circle		0.06	01		
650	Toms Chase Road		0.12	09		
651	Torwood Drive		1.02	07		
652	Touchfield Court		0.08	07		
653	Ultra Way		0.11	01		
654	Willowood Parkway		0.80	01		
655	Windward Court		0.03	07		
656	Woodlands Ridge Road		0.37	09		
657	Yorkton Court		0.08	07		
764	Resurfacing Package "O"	39	4.57		\$1,245,517.95	Nov-2019
822	Baying Hound Way		0.09	09		
823	Berry Ridge Court		0.05	08		
839	Brook Hollow Drive		0.40	08		
824	Carty Drive		0.22	07		
825	Charring Drive		0.06	07		
826	Coland Court		0.09	07		
827	Fair Oaks Drive		0.05	07		
828	Fenwick Court		0.06	08		
829	Firebrick Lane		0.10	10		
830	Fonthill Court		0.06	09		
831	Gateway Corporate Blvd		0.10	07		
832	Gyle Court		0.08	07		
833	Harwell Drive		0.29	09		
834	Joye Circle		0.04	08		
835	Larry Court		0.05	07		
836	Loblolly Drive		0.05	07		
837	Lost Trees Court		0.04	08		
838	Maple Ridge Road		0.45	07		
840	Muirfield Court West		0.18	09		
841	Oak Forest Circle		0.08	07		
842	Pembury Court		0.03	07		
843	Portchester Court		0.03	07		



844	Radcot Court		0.06	08		
845	Salusbury Lane		0.34	08		
846	Sly Fox Run		0.08	09		
847	Springtree Road		0.11	07		
848	Sprucewood Lane		0.03	07		
849	Staffort Court		0.03	10		
850	Summer Vale Drive		0.24	07		
851	Surrey Lane		0.06	08		
852	Sutter Mills Court		0.06	10		
853	Twin Eagles Drive		0.32	07		
854	Ventura Court		0.13	08		
855	Ward Court		0.03	03		
856	Wheatridge Court		0.09	08		
857	Whiteoak Ridge Lane		0.04	07		
858	Whitfield Court		0.17	07		
859	Winding Creek Lane		0.11	08		
860	Woodlands Ridge Lane		0.07	09		
	Resurfacing Total	292	55.30		\$0.00	\$17,834,191.35

Progra	ım	Project Count	Length (miles)	District	Referendum	¹ Expended	² Substantial Completion
658	Transportation Improvement Contract 1	37	8.50			\$5,294,695.28	Feb-2019
659	Amenity Ct Dirt Road Paving		0.07	01			
678	Arborgate Circle Resurfacing		0.36	02			
660	Archer Ave Dirt Road Paving		0.38	09			
679	Beatty Downs Road Resurfacing		0.13	02			
680	Bentwood Court Resurfacing		0.06	09			
662	Cabin Cove Rd Dirt Road Paving		0.04	01			
681	Calico Circle Resurfacing		0.31	02			
682	Calico Lane Resurfacing		0.74	02			
182	Capers Ave Sidewalk (S. Ravenel to S. Ott) (previously Royster		0.11	05			
	St)						
445	Cedar Lake Road Resurfacing		0.19	07			
664	Deloach Dr Dirt Road Paving		0.07	11			
684	Frontier Road Resurfacing		0.32	02			
685	Gatlin Court Resurfacing		0.04	11			
686	Gatlin Drive Resurfacing		0.44	11			



687	Harwood Drive Resurfacing		0.20	11			
665	Hattie Rd Dirt Road Paving		0.08	07			
688	Hickory Ridge Drive Resurfacing		0.59	10			
689	Irish Court Resurfacing		0.04	07			
666	Jeter St Dirt Road Paving		0.05	07			
667	Miller Rd Dirt Road Paving		0.04	01			
461	Montreat Court Resurfacing		0.06	11			
669	Nassau Dr Dirt Road Paving		0.13	09			
670	Normandy Rd Dirt Road Paving		0.04	05			
690	Old Well Road Resurfacing		0.91	01			
691	Padgett Road Resurfacing		0.23	11			
692	Parkingson Drive Resurfacing		0.18	03			
671	Paul Rd Dirt Road Paving		0.10	02			
693	Powers Court Resurfacing		0.06	11			
672	Pringle Rd Dirt Road Paving		0.08	11			
674	Shady Grove Church Rd Dirt Road Paving		0.08	01			
694	Sherry Court Resurfacing		0.04	03			
695	Stoopwood Court Resurfacing		0.03	02			
696	Summit Parkway Resurfacing		1.24	08			
675	Tuck Ct Dirt Road Paving		0.23	09			
676	Tucker Town Ct Dirt Road Paving		0.06	10			
697	W Ashford Way Resurfacing		0.56	01			
677	Westchester Ave Dirt Road Paving		0.21	09			
	Program Total	37	8.50		\$0.00	\$5,294,695.28	

Program Summary	Project	Length	Referendum ¹ Expended
	Count	(miles)	
Completed Projects	418	84.05	\$63,655,676.79 \$74,027,139.67

¹"Expended" amounts are expenditures to date and may not indicate final cost at project close-out.

²The contractor may continue to finalize minor project details beyond the date of substantial completion.



RIGHT-OF-WAY ACQUISITION SUMMARY

Project		Total Tracts	Offers Made	Tracts Acquired	Condem- nations	Relocations	% Complete
Widening		Tracts	Iviaue	Acquired	Hations	Relocations	76 Complete
271	Atlas Road Widening	147	110	147	30	0	100%
425	Bluff Road Widening Ph. 1	12	9	8	4	0	100%
273	Blythewood Road Widening	22	22	10	8	0	82%
276	Clemson Road Widening	27	25	25	2	0	100%
280	North Main Street (Phases IA2 & III; II & IV) Widening	97	69	76	20	1	100%
283	Shop Road Widening	38	10	0	0	0	0%
Intersectio	n						
293	Bull Street and Elmwood Avenue Intersection	8	3	5	0	0	63%
297	Garners Ferry Road and Harmon Road Intersection	4	4	4	0	0	100%
301	N. Springs Road and Harrington Road Intersection	11	5	11	0	0	100%
303	Screaming Eagle Road and Percival Road Intersection	6	2	6	0	0	100%
Special							
290	Shop Road Extension Phase 1	10	8	9	1	0	100%
Innovista							
321	Innovista Transportation Related Projects 2 - Greene Street Phase 2	20	8	20	0	1	100%
_	ood Improvement						
326	Decker Blvd/Woodfield Park Neighborhood Improvements	5	0	5	0	0	100%
318	Southeast Richland Neighborhood Improvements	19	18	19	0	0	100%
Greenway	TI D: 0 5 1 1 DI 4	4	4	4		0	4000/
144	Three Rivers Greenway Extension Ph. 1	1	1	1	0	0	100%
Sidewalk 178	Percival Road Sidewalk (Forest Drive to Northshore Road)	3	0	0	0	0	0%
164	Harrison Road Sidewalk (Two Notch Road to Forest Drive)	20	14	20	0	0	100%
180	Polo Rd Sidewalk (Mallet Hill Road to Alpine Road)	7	7	7	0	0	100%
595	,						100%
595	Clemson Road Sidewalk (Frontage Road to Percival Road)	1 5	0	1 5	0 0	0 0	100%
167	Two Notch Road Sidewalk (Lionsgate to Pine Springs)			2			100%
412	Koon Road Sidewalk (Malinda Road to Farmview Street)	2	0		0	0	100%
	Alpine Road Sidewalk (Two Notch Rd to Percival Rd)	5 16	4	5 0	0	0	
187	Sunset Drive Sidewalk (Elmhurst Road to River Drive)		0		0	0	0%
	Total	486	319	386	65	2	



CONSTRUCTION PROCUREMENT SUMMARY

Project Name	Project Type	Procurement Advertisement Date	Contractor	Contract Amount (includes change orders)	Notice-to- Proceed Date	Construction Status
¹ 2014 Dirt Road Paving Package "A"	Dirt Road	13-Mar-2014	-	-	-	No Award
¹ 2014 Dirt Road Paving Package "B"	Dirt Road	31-Mar-2014	Lane Construction	1,066,720.61	10-Jun-2014	Complete
¹ 2014 Dirt Road Paving Package "C"	Dirt Road	1-May-2014	Eagle Construction	1,079,265.46	27-Jun-2014	Complete
¹ 2014 Dirt Road Paving Package "D"	Dirt Road	19-Jun-2014	Lane Construction	760,547.74	13-Aug-2014	Complete
2014 Dirt Road Paving Package "E"	Dirt Road	2-Oct-2014	C.R. Jackson, Inc.	494,521.47	22-Jan-2015	Complete
2014 Resurfacing Package "A"	Resurfacing	23-Oct-2014	Sloan Construction Company	966,171.65	23-Feb-2015	Complete
2014 Resurfacing Package "B"	Resurfacing	23-Oct-2014	Sloan Construction Company	1,204,393.90	12-Mar-2015	Complete
2014 Resurfacing Package "C"	Resurfacing	18-Dec-2014	Carolina Bridge Company, Inc.	1,182,876.63	1-Jun-2015	Complete
Innovista - Greene Street Ph 1	Special	18-Dec-2014	LAD Corp.	13,014,182.98	11-May-2015	Complete
Broad River Rd. and Rushmore Rd. Intersection	Intersection	8-May-2015	C.R. Jackson, Inc.	879,200.00	28-Sep-2015	Complete
Clemson Rd./Rhame Rd./North Springs Rd.	Intersection	8-May-2015	C.R. Jackson, Inc.	2,660,860.00	28-Sep-2015	Complete
Farrow Rd. and Pisgah Church Rd. Intersection	Intersection	8-May-2015	C.R. Jackson, Inc.	1,469,740.00	28-Sep-2015	Complete
Kennerly Rd./Coogler Rd./Steeple Ridge Rd.	Intersection	8-May-2015	C.R. Jackson, Inc.	1,971,536.50	28-Sep-2015	Complete
North Springs Rd. and Risdon Way Intersection	Intersection	8-May-2015	C.R. Jackson, Inc.	1,370,700.00	28-Sep-2015	Complete
Summit Pkwy and Summit Ridge Dr Intersection	Intersection	8-May-2015	C.R. Jackson, Inc.	1,049,104.94	28-Sep-2015	Complete
Lincoln Tunnel Greenway	Greenway	31-Jul-2015	AOS Specialty Contractors, Inc.	1,177,129.96	23-Nov-2015	Complete
2015 Dirt Road Paving Package "F" (Jouster St.)	Dirt Road	21-Oct-2015	Armstrong Contractors, LLC	127,504.15	21-Mar-2016	Complete
2015 Sidewalk Package "S1"	Sidewalk	23-Oct-2015	Armstrong Contractors, LLC	98,548.72	29-Feb-2016	Complete
2015 Sidewalk Package "S2"	Sidewalk	18-Nov-2015	CBD Inc.	148,257.31	28-Apr-2016	Complete
2016 Resurfacing Package "D"	Resurfacing	18-Nov-2015	-	-	-	No Award
2015 Sidewalk Package "S4"	Sidewalk	15-Dec-2015	Orion Construction Co.	69,797.69	2-May-2016	Complete
2016 Resurfacing Package "E"	Resurfacing	22-Jan-2016	-	-	-	No Award
2016 Resurfacing Package "F"	Resurfacing	22-Jan-2016	-	-	-	No Award
2016 Resurfacing Package "G"	Resurfacing	1-Mar-2016	-	-	-	No Award
2016 Resurfacing Package "H"	Resurfacing	1-Mar-2016	Lane Construction	5,524,935.90	13-Oct-2016	Complete
² Riverbanks Zoo Transportation-Related Projects 1	Special	-	Rodgers Builders, Inc.	2,976,495.00	-	Complete
³ Hardscrabble Road Widening	Widening		Palmetto Corporation	29,860,800.00	-	Underway
North Main Street Widening	Widening	3-Jun-2016	-	-	-	No Award
Sidewalk Package "S5"	Sidewalk	19-Jul-2016	Armstrong Contractors, LLC	104,789.76	16-Jan-2017	Complete
Shop Road Extension Phase 1	Special	20-Jul-2016	McClam and Associates	24,981,713.95	12-Feb-2017	Underway
Bluff Road Widening Phase 1	Widening	8-Aug-2016	Cherokee, Inc.	5,594,406.93	5-Dec-2016	Complete
Sidewalk Package "S3"	Sidewalk	15-Aug-2016	Orion Construction Co.	252,931.80	30-Jan-2017	Complete
North Main Street Widening (re-advertise)	Widening	26-Sep-2016	L-J Incorporated	36,772,698.57	9-Feb-2017	Underway



Project Name	Project Type	Procurement Advertisement Date	Contractor	Contract Amount (includes change orders)	Notice-to- Proceed Date	Construction Status
Three Rivers Greenway	Greenway	13-Jan-2017	AOS Specialty Contractors, Inc.	6,201,514.86	24-Jul-2017	Underway
Resurfacing Package I	Resurfacing	8-Feb-2017	LCI-Lineberger Construction Inc.	. 855,329.74	31-Jul-2017	Complete
Resurfacing Package J	Resurfacing	8-Feb-2017	LCI-Lineberger Construction Inc.		31-Jul-2017	Complete
Resurfacing Package K	Resurfacing	8-Feb-2017	LCI-Lineberger Construction Inc.	. 460,472.72	31-Jul-2017	Complete
Resurfacing Package L	Resurfacing	8-Feb-2017	-	-	-	No Award
Resurfacing Package M	Resurfacing	15-Feb-2017	C.R. Jackson, Inc.	2,758,180.42	24-Jul-2017	Complete
Transportation Improvement Contract 1	Multi	5-May-2017	Palmetto Corporation	5,762,753.75	28-Aug-2017	Complete
Sidewalk Package "S7"	Sidewalk	13-Oct-2017	AOS Specialties, Inc.	179,688.91	15-Jun-2018	Complete
Resurfacing Package "N"	Resurfacing	14-Nov-2017	-	-	-	No Award
Candlewood Neighborhood Improvements Ph. 2	Neighborhood	15-Dec-2017	AOS Specialties, Inc.	403,880.48	15-Jun-2018	Complete
Pedestrian Intersection Improvements Projects	Ped Improvement	11-Apr-2018	-	-	-	No Award
Sidewalk Package "S6"	Sidewalk	11-Apr-2018	Armstrong Contractors, LLC	605,926.70	1-Oct-2018	Underway
Dirt Road Package "H"	Dirt Road	18-Apr-2018	McClam and Associates	1,518,811.07	1-Oct-2018	Underway
Dirt Road Package "G"	Dirt Road	19-Apr-2018	McClam and Associates	723,696.15	1-Oct-2018	Underway
Sidewalk Package "S8"	Sidewalk	9-May-2018	Corley Construction	102,040.62	1-Oct-2018	Complete
Resurfacing Package "O"	Resurfacing	11-May-2018	C.R. Jackson, Inc.	1,161,605.36	5-Sep-2018	Complete
Resurfacing Package "P"	Resurfacing	4-Jun-2018	Palmetto Corp. of Conway, Inc.	3,477,238.39	19-Nov-2018	Underway
Sidewalk Package "S9"	Sidewalk	1-Aug-2018	Orion Construction Co.	201,405.00	18-Mar-2019	Underway
Pedestrian Intersection Improvements (re-advertise)	Ped Improvement	29-Aug-2018	AOS Specialty Contractors, Inc.	693,577.68	15-Feb-2019	Underway
Candlewood Neighborhood Improvements Ph. 3	Neighborhood	17-Oct-2018	Corley Construction	707,645.00	18-Mar-2019	Underway
Clemson Road Widening	Widening	5-Nov-2018	C.R. Jackson, Inc.	10,194,688.48	28-Jan-2019	Underway
Broad River Neighborhood Improvements	Neighborhood	12-Dec-2018	Cherokee, Inc.	858,063.50	6-May-2019	Underway
Dirt Road Package "I"	Dirt Road	19-Dec-2018	R&T Grading, Inc.	952,811.84	1-May-2019	Underway
Southeast Richland Neighborhood Improvements	Neighborhood	18-Jan-2019	McClam and Associates	3,660,326.82	6-May-2019	Underway
Total Contract To-Date				178,791,570.94		

¹ Project procured by Richland County.

² Project procured and managed by Riverbanks Zoo. Value in Contract Amount column is Richland Penny funding commitment to-date.

³ Project procured and managed by South Carolina Department of Transportation (SCDOT). Value in Contract Amount column is Richland Penny funding commitment to-date.