

RICHLAND COUNTY TRANSPORTATION PENNY PROGRAM

Monthly Progress Report



Dirt Road Paving Package "J" – Hall Street paving.



New roadway construction from Garner's Ferry to Rabbit Run – Southeast Richland Neighborhood Improvements project.



New Sidewalk - Candlewood Neighborhood Improvements.



TABLE OF CONTENTS

Program (Overview and Program Management Activities)	3
ACTIVE PROJECTS	
Widening	
Atlas Rd Widening	7
Bluff Road Phase 2 Improvements	8
Blythewood Rd Widening (Syrup Mill Road to I-77)	9
Blythewood Road Area Improvements	10
Broad River Rd Widening	11
Clemson Rd Widening	12
Hardscrabble Rd Widening	13
Leesburg Road Widening	14
Lower Richland Blvd Widening	15
North Main Street Widening	16
Pineview Rd Improvements	17
Polo Rd Widening	18
Shop Rd Widening	19
Spears Creek Church Rd Widening	20
Intersection	
Bull St. and Elmwood Ave. Intersection	
Clemson Rd. and Sparkleberry Ln. (to Mallet Hill Rd.) Intersection	
Garners Ferry Rd. and Harmon Rd. Intersection	
North Springs Rd. and Harrington Rd. Intersection	
Screaming Eagle Rd. and Percival Rd. Intersection	25
Special	
Shop Road Extension Phase 1	
Shop Road Extension Phase 2	27
Innovista	20
Innovista Transportation Related Projects 2 - Greene Street Phase 2	28
Neighborhood Improvement	20
Broad River Corridor Neighborhood Improvements	
Broad River Neighborhood Improvements	
Candlewood Neighborhood Improvements	
Crane Creek Neighborhood Improvements	
Decker Blvd/Woodfield Park Neighborhood Improvements	
Southeast Richland Neighborhood Improvements	
Trenholm Acres / Newcastle Neighborhood Improvements	35
Greenway Calumbia Mall Consumor	2.0
Columbia Mall Greenway	
Crane Creek Greenway Sections A, B, and C	
Gills Creek A Greenway (Ft. Jackson Bvd to near Mikell Ave - previously Lake Katherine to Bluff Rd).	
Dutchman Blvd, Polo Rd/Windsor Lake, and Woodbury/Old Leesburg Greenways	
Smith/Rocky Branch Greenway Sections A, B, and C	
Three Rivers Greenway Extension Ph. 1	41
Alpine Rd Sidewalk (Two Notch Rd to Percival Rd)	42
Harrison Road Sidewalk (Two Notch Rd. to Forest Dr.)	
Percival Road Sidewalk (Forest Dr to Northshore Rd, previously Decker Blvd)	
r creival hoad sidewalk (r orest bir to Northshore Na, previously becker biva)	44



	Polo Rd Sidewalk (Mallet Hill Rd to Alpine Rd)	45
	Sidewalk Package S6	46
	Sidewalk Package S9	47
	Sidewalk Package S10	48
	Sidewalk Program	49
	Sunset Sidewalk (Elmhurst Road to River Drive)	51
Bikewa	ау	
	Bikeway Program - Restriping	52
	Bikeway Program - Road Diets	53
	Bikeway Program - Signs and Sharrows	54
	Bikeway Program -Shared Use Paths	
Pedest	trian Improvement	
	Pedestrian Improvement Projects	56
Dirt Ro	pad	
	Dirt Road Paving Package G	57
	Dirt Road Paving Package H	58
	Dirt Road Paving Package I	59
	Dirt Road Paving Package J	60
	Dirt Road Paving Package K	61
	Dirt Road Paving Projects Years 1 & 2	62
	Dirt Road Paving Projects Years 3 & 4	63
Resurf	facing	
	Resurfacing Package P	64
	Resurfacing Package Q	65
	Resurfacing Package R	66
Progra	nm .	
	Transportation Improvement Contract 1	67
	A. Completed Projects	68
	B. Right-of-Way Acquisition Summary	83
	C. Construction Procurement Summary	85



PROGRAM MANAGEMENT

Personnel		
Name	Role/Title	
Michael Niermeier	Director of Richland County Transportation Program	
Allison Steele, PE	Assistant Director of Richland County Transportation Program	
David Beaty	Program Manager, Program Development Team	

Program Milestones	
	0.5.11
The Referendum approving sales tax approved by the voters	06-Nov-2012
The Transportation Penny Advisory Committee (TPAC) appointed by Council	09-Apr-2013
Sales tax collections begin	01-May-2013
Cooperative Intergovernmental Agreement (IGA) between the County and SCDOT approved	07-Feb-2014
Program Development Team Notice of Intent to Award issued	02-Jul-2014
Richland Penny Office Established	11-Aug-2014
Project Rankings Approved by Council	07-Oct-2014
Program Development Team full contract approved	03-Nov-2014
The 2015 CTIP Approved by County Council	09-Dec-2014
Dirt Road Paving LNTP	23-Dec-2014
The "State of the Penny" for CY 2014 address by the TPAC was presented to the Public	26-Jan-2015
Five On-Call Engineering Team's (OET) Under Contract	02-Mar-2015
Contract and Service Agreement Process and Procedure for OET's approved by Council	21-Apr-2015
Richland Penny Program Releases 2015 Annual Report	27-Jan-2016
The 2016 CTIP Approved by County Council	15-Mar-2016

Program Management Summary

Program Planning and Project Development:

The Program Development Team (PDT) and County staff continue to coordinate with stakeholders to ensure an inclusive approach to the planning and development of the Richland Penny projects. These stakeholders include community leaders, other government entities, and special interest groups and organizations. The team is currently coordinating on active projects with the following: Central Midlands Transit (COMET), The River Alliance, University of South Carolina, Gills Creek Watershed Association, the City of Columbia, Sustainable Midlands, and the South Carolina Department of Transportation (SCDOT). In addition, numerous public information and community outreach meetings are being held to garner input from Richland County Citizens.

Approximately 555 miles of data was collected for the Pavement Management System and the final report was approved by Council on 7/21/2015. The Street Saver program and associated data was transferred to Public Works. The technical specifications for required hardware were also provided to Public Works.

Pre-construction:

Numerous projects are no longer active while future design firms are determined and County Council addresses funding. Design continues on the following projects:

- **Widenings**: (1) Broad River Road Widening, (2) Blythewood Road Widening, (3) Atlas Road Widening, and (4) Blythewood Road Area Improvements.
- Intersections: (1) Bull St. and Elmwood Ave. Intersection.
- Neighborhood Improvements: (1) Crane Creek and (2) Decker Boulevard / Woodfield Park.



- Special: none
- Greenways: (1) Gills Creek A Greenway (County stopped all Greenway development on 10/2/19)
- Sidewalks and Bikeways: (1) Percival Road Sidewalk, (2) Alpine Road Sidewalk, and (3) Sunset Drive Sidewalk.
- **Dirt Roads Program:** Management of over 100 dirt roads continues with roads being in various stages of planning, design and right-of-way acquisition services. Council directed staff to contact all property owners along projects previously removed due to consent/denial/right-of-way process. It is unknown what ultimate delay will be.

Upon Council decision on funding and/or selection of new design firms, design can resume on the following projects: (1) Polo Road Widening, (2) Lower Richland Boulevard Widening, (3) Shop Road Widening, (4) Clemson Road / Sparkleberry Lane Intersection, (5) Shop Road Extension Phase 2, (6) Broad River Corridor Neighborhood, (7) Trenholm Acres / Newcastle Neighborhood, (8) Crane Creek Greenway Section A, and (9) Smith / Rocky Branch Greenway Section C.

Upcoming new design contracts include (1) Spears Creek Church Road Widening and (2) Concept phase design for Dutchman Boulevard, Polo/Windsor Lake and Woodbury/Old Leesburg Greenways (3) Concept phase design for Columbia Mall Greenway.

Right-of-Way:

The Right-of-Way acquisition process continues on the following projects:

- Shop Road Widening: The limited notice to proceed authorized the PDT to move forward with thirty-nine (39) parcels. Five (5) deeds have been signed and the remaining 34 tracts will not have negotiations completed due to the PDT contract expiring as well as County Staff direction on 9/17/19 to stop negotiations.
- Bull Street/Elmwood Avenue Intersection has eight (8) parcels and seven (7) parcels have been secured.
- Blythewood Road Widening has twenty-two (22) parcels; all appraisals have been received and offers have been made. Fifteen (15) deeds have been secured and seven (7) parcels recommended for condemnation to be submitted to Ad Hoc meeting in October 2019.
- Alpine Road Sidewalk: R/W certification was received from SCDOT on September 10, 2019.
- Sunset Drive Sidewalk has seventeen (17) parcels: three (3) deeds and nine (9) signed permissions have been secured; there were four (4) refusals for NPDES permissions; one (1) parcel will need construction permission converted to R/W acquisition.

Utility:

Utility coordination has been supporting the active construction projects with scheduling utility relocations and coordinating additional conflicts encountered during construction. Utility Coordination staff finalized reports for Polo Road Shared-Use Path, Harrison Road Sidewalk, Screaming Eagle and Percival Road Intersection and Garners Ferry Road and Harmon Road Intersection. Revised Water and Sewer relocation plans were submitted to the City of Columbia on Atlas Road Widening. The PDT utility staff has been reviewing and coordinating utility relocations on active dirt road projects. As part of the program management transition, PDT Utility coordination staff has met with County staff to provide utility status updates for OET Sidewalks, Dirt Roads, Blythewood Road Widening, North Main Street Widening, Greene Street Phase 2 and Shop Road Extension Phase 2. Project Utility Transition Meetings for Shop Road, Broad River Road and Atlas Road are scheduled in October.

Procurement:

The bid opening for the Innovista Greene Street Phase 2 project was held on September 18, 2019 and recommendation to Award is anticipated to be approved by County Council on October 1, 2019. A pre-construction conference and notice to proceed will be issued upon award and contract execution. The Polo Road Sidewalk project was advertised for construction bids on September 30, 2019 and the bid opening is scheduled for October 30, 2019. The contracts for the North Springs Road and Harrington Road Intersection project and Resurfacing Package "Q" (53 roads) project were



executed by County Staff the week of September 23, 2019. Pre-construction conferences are scheduled for October 3, 2019 and Notices to Proceed with construction will be issued following the conferences. The bid documents for Resurfacing Package "R" (45 roads) were submitted to the County in May 2019; advertisement remains pending. Bid documents for Clemson Road Sidewalk were first submitted to the County in November 2018 but put on hold due to budget issues; they were updated and resubmitted in September 2019; advertisement remains pending. Bid documents for Harrison Road sidewalk were submitted to the County in September 2019.

Bid documents are being finalized on the following projects in anticipation of 2019 Advertisement:

- 1) Harrison Road Sidewalk (re-advertise)
- 2) Resurfacing Package "R"
- 3) Sidewalk Package "S10" (Clemson Road Sidewalk)
- 4) Decker/Woodfield Neighborhood Faraway Sidewalk to be delivered to County in Oct. 2019
- 5) Dirt Road Package "K" (approximately 4 roads) to be delivered to County in Oct. 2019
- 6) Screaming Eagle Rd. and Percival Rd. Intersection to be delivered to County in Oct. 2019
- 7) Garners Ferry Rd. and Harmon Rd. Intersection to be delivered to County in Oct. 2019
- 8) Atlas Road Widening to be delivered to County in Oct. 2019
- 9) Blythewood Road Widening to be delivered to County in Oct. 2019

Construction:

Preconstruction conferences for the North Springs Road and Harrington Road Intersection project and Resurfacing Package "Q" (52 roads) are planned for October 3, 2019. Notice to proceed with construction will be issued following the conferences.

Construction continues on the following projects:

- 1) Clemson Road Widening
- 2) Broad River Road Neighborhood Improvements (4 sidewalks)
- 3) Southeast Richland Neighborhood Improvements
- 4) Dirt Road Paving Package "I" (7 Roads)
- 5) Three Rivers Greenway
- 6) North Main Street Widening
- 7) Shop Road Extension Phase 1
- 8) Hardscrabble Road Widening
- 9) Dirt Road Paving Package "G" (Della Mae Road, La Brew Drive and London Avenue)
- 10) Dirt Road Paving Package "H" (S. Hask Jacobs Rd, Sara Matthews Rd, W. Miriam Ave, Net Dean Rd, Ashbury St, Minger Rd)
- 11) Dirt Road Package "J" (6 roads)
- 12) Sidewalk Package "S6" (Magnolia Street and School House Road)
- 13) Resurfacing Package "O" (39 roads)
- 14) Resurfacing Package "P" (80 roads)
- 15) Pedestrian Intersection Improvements Projects (16 Intersections)
- 16) Candlewood Neighborhood Improvements Phase 3

Internship Program:

The Richland Penny Internship program hosted seventy-three (73) internship positions to Richland County high school and college students between 2015-2019. Through the internship program, the students received hands-on experience while networking with professionals within several industries including Government, Engineering, Construction, Accounting and Finance, Public Relations, and Business. The program also provided outreach and career development services to local and statewide schools.



Financial Management:

The Program Development Team continues to coordinate with County staff on all financial matters and to track and report all program revenues, expenditures, and contracts. A bonding model was received from the County Financial Advisors in July 2019. Based on the data provided, the PDT finalized the Draft 2019 CTIP and Quarterly Financial Cost Estimates, Cash Flow Plans and Expenditure Summaries and submitted to the County in August 2019.

Program Financial Summary:

Revenues	Previous	Current Period	To-Date
Bond Proceeds	\$50,305,188.00	\$0.00	\$50,305,188.00
Federal Funds	\$14,127,254.94	\$0.00	\$14,127,254.94
State Funds	\$98,850.00	\$0.00	\$98,850.00
Sales Tax Collections	\$372,430,311.74	\$0.00	\$372,430,311.74
Other Sources	\$6,009,536.00	\$0.00	\$6,009,536.00
Total Revenue	\$442,971,140.68	\$0.00	\$442,971,140.68
Expenses	Previous	Current Period	To-Date
CMRTA (COMET)	\$104,416,755.22	\$0.00	\$104,416,755.22
Mitigation Bank	\$15,360,726.42	\$114.00	\$15,360,840.42
Bond Debt Service	\$50,405,582.00	\$0.00	\$50,405,582.00
County Transportation	\$3,395,753.31	\$193,803.78	\$3,589,557.09
County OSBO / SLBE	\$1,051,815.20	\$0.00	\$1,051,815.20
PDT LNTP	\$2,168,175.75	\$0.00	\$2,168,175.75
PDT Operations	\$5,668,240.88	\$0.00	\$5,668,240.88
Dirt Road Paving Management	\$3,784,959.96	\$0.00	\$3,784,959.96
Planning and Delivery	\$23,444,842.66	\$428,666.72	\$23,873,509.38
Design	\$26,990,825.91	\$194,932.16	\$27,185,758.07
Right-of-Way	\$13,061,216.51	\$18,286.28	\$13,079,502.79
Utilities	\$21,773,181.73	\$86,679.62	\$21,859,861.35
Construction	\$154,937,730.44	\$4,236,330.71	\$159,174,061.15
Total Expenses	\$426,459,805.99	\$5,158,813.27	\$431,618,619.26

Note on project "Cost Status" data within the Monthly Progress Report: Referendum amounts are based on 2012 prices and planning level assumptions. 2019 Estimates are based on design completion.

Sales tax collections began in May of 2013 and total quarterly collections received to-date are through June 2019.



PROJECT: 271 ATLAS RD WIDENING District(s): 10, 11



SCHEDULE:

	2015	2016	2017	2018	2019	2020	2021	2022
Design								
Right of Way								
Utilities								
Construction								

FUNDING:

Phase	Referendum	*2019 Q2 Estimate
Planning & Delivery		\$939,781.51
Design	\$1,000,000.00	\$2,301,635.53
Right of Way	\$1,900,000.00	\$3,209,443.88
Utilities	\$1,500,000.00	\$6,275,571.00
Construction	\$13,200,000.00	\$32,071,515.84
Total:	\$17,600,000.00	\$44,797,947.76

SCOPE: The proposed scope recommends a 3-lane (2 travel lanes with a center turn lane) widened roadway from Bluff Road to Shop Road and then a 5-lane (4 travel lanes with a center turn lane) roadway from Shop Road to Garners Ferry Road. These improvements will accommodate bicyclists through the use of 4-foot on-street bike lanes and provide for pedestrians through the use of 5-foot sidewalks constructed behind the curb.

PHASE: Right of Way Phase

STATUS: The Right-of-Way acquisition is complete. The Norfolk Southern and CSX Transportation railroad construction agreements have been fully executed. Final City of Columbia relocation plans have been submitted to the City. South Carolina Department of Transportation approved the project for construction. *The project is scheduled to be available to be advertised for construction in Fall 2019, pending Council decision on overall Program funding.*



PROJECT: 272 BLUFF ROAD PHASE 2 IMPROVEMENTS District(s): 10



SCHEDULE:

	2015	2016	2017	2018	2019	2020	2021	2022
Design								
Right of Way								
Utilities								
Construction								

^{*} Note: A new schedule will be developed upon execution of the revised scope.

FUNDING:

Phase	Referendum *:	2019 Q2 Estimate
Planning & Delivery		\$192,573.71
Design		\$2,098,652.45
Right of Way		\$518,760.00
Utilities		\$444,000.00
Construction	\$8,947,628.21	\$5,580,900.00
Total:	\$8,947,628.21	\$8,834,886.16

Note: \$16.7M listed in Referendum for Phases 1 & 2. \$9.6M (which includes an additional \$1.8M in outside funding) was allocated to Phase 1.

SCOPE: The proposed scope recommends resurfacing and constructing shared-used paths on both sides of the roadway from National Guard Rd/Berea Rd to South Beltline Blvd.

PHASE: Design Phase

STATUS: Richland County Council approved to revise the project scope from a five-lane widening with bicycle and pedestrian accommodations to shared-use paths on both sides of the roadway with resurfacing on June 5, 2018. The project has been on hold since that time, awaiting direction from the County.



PROJECT: 273 BLYTHEWOOD RD WIDENING (SYRUP MILL ROAD TO 1-77) District(s): 02



SCHEDULE:

	2016	2017	2018	2019	2020	2021
Design						
Right of Way						
Utilities						
Construction						

FUNDING:

Phase	Referendum	*2019 Q2 Estimate
Planning & Delivery		\$316,630.32
Design	\$500,000.00	\$969,419.36
Right of Way	\$900,000.00	\$1,904,756.25
Utilities	\$700,000.00	\$1,128,490.39
Construction	\$5,900,000.00	\$10,394,666.48
Total:	\$8,000,000.00	\$14,713,962.80

SCOPE: The proposed scope recommends a 5-lane (4 travel lanes with a center turn lane) improvement from I-77 west to Syrup Mill Road. Provisions for bicycle and pedestrian accommodation are proposed through the construction of offset, shared-use paths. This project also includes a double-lane roundabout at the intersection of Community Rd and Cobblestone.

PHASE: Right of Way Phase

STATUS: 99% Construction Plans were submitted to South Carolina Department of Transportation (SCDOT) on August 7, 2019 requesting Construction Authorization. Right-of-Way Authorization was received on October 22, 2018. All acquisitions have been completed, pending seven (7) parcels that are recommended for condemnation; these recommendations are to be presented to Transportation Ad Hoc in October of 2019. Responsibility of shared-use path maintenance to be resolved via a maintenance agreement between the SCDOT and the Town of Blythewood, currently pending SCDOT execution. *The project is scheduled to be available to be advertised for construction in January 2020, pending Council decision on overall Program funding and County moving forward with condemnation packages.*



PROJECT: 274 BLYTHEWOOD ROAD AREA IMPROVEMENTS District(s): 02



SCHEDULE:

	2018	2019	2020
Design			

^{*} Note: McNulty St. has been completed through 30% plans and Creech Rd. Ext. through concept design.

FUNDING:

Phase	Referendum	*2019 Q2 Estimate
Planning & Delivery		\$44,263.59
Design	\$1,200,000.00	\$2,512,520.33
Right of Way	\$2,300,000.00	\$5,141,152.44
Utilities	\$1,700,000.00	\$5,141,152.44
Construction	\$15,800,000.00	\$8,160,911.20
Total:	\$21,000,000.00	\$21,000,000.00

Note: Construction estimate constrained to Referendum budget and will not fund all priorities in scope.

SCOPE: The proposed scope recommends roadway improvements in the Blythewood Road area specific to a prioritized listing as provided by the Town of Blythewood.

Priority #1 - Widen and improve McNulty Street from Main Street to Blythewood Road;

Priority #2 - Widen, extend and improve Creech Road from Blythewood Road to Main Street;

Priority #3 - Widen and improve Blythewood Road from I-77 to Main Street;

Priority #4 - Widen and improve Blythewood Road from Syrup Mill to Fulmer Road.

PHASE: Design Phase

STATUS: Richland County provided the On-Call Engineering Team (OET) fee comparisons for the McNulty Street and Creech Road projects to the PDT on September 25, 2019 for review in anticipation of fee negotiations and service order development for new design contract.



PROJECT: 275 BROAD RIVER RD WIDENING District(s): 01



SCHEDULE:

	2016	2017	2018	2019	2020	2021	2022	2023	2024	2025
Design										
Right of Way										
Utilities										
Construction										

^{*}Note: The baseline schedule has been updated to reflect the additional design services.

FUNDING:

Phase	Referendum	*2019 Q2 Estimate
Planning & Delivery		\$139,482.63
Design	\$1,600,000.00	\$2,944,071.99
Right of Way	\$3,200,000.00	\$5,220,601.75
Utilities	\$2,400,000.00	\$9,246,600.00
Construction	\$21,800,000.00	\$22,113,000.00
Total:	\$29,000,000.00	\$39,663,756.37

SCOPE: The proposed scope recommends a 5-lane section (4 travel lanes and a center turn lane) between Royal Tower Drive and Dutch Fork Road. Bicycle and pedestrian accommodations shall include on-street bike lanes and sidewalks.

PHASE: Design Phase

STATUS: 65% Preliminary Right-of-Way Plans are underway and are scheduled to be delivered on December 20, 2019. The On-Call Engineering Team (OET) is currently moving forward with design per June 3, 2019 approval for additional design services for Preliminary Right-of-Way Plans. A service order modification to conduct a design evaluation study for the City of Columbia 54" waterline relocation was provided to County staff on August 20, 2019 for review and is pending execution.



PROJECT: 276 CLEMSON RD WIDENING District(s): 09, 10



SCHEDULE:

	2015	2016	2017	2018	2019	2020	2021
Design							
Right of Way							
Utilities							
Construction							

FUNDING:

Phase	Referendum	*2019 Q2 Estimate
Planning & Delivery		\$587,138.26
Design	\$1,300,000.00	\$1,451,209.84
Right of Way	\$2,600,000.00	\$598,055.00
Utilities	\$1,900,000.00	\$1,270,463.76
Construction	\$17,600,000.00	\$11,737,860.67
Total:	\$23,400,000.00	\$15,644,727.53

Note: Funding for this project includes \$800K in Federal Safety funds, per agreement with SCDOT (IGA-25-14(2)) and a \$180K Federal TAP Grant.

SCOPE: The proposed scope recommends a 5-lane section (4 travel lanes and a center turn lane) from Old Clemson Road to Sparkleberry Crossing with shared-use paths for bicyclists and pedestrians between Old Clemson Road and Chimneyridge Drive.

PHASE: Construction Phase

STATUS: Construction of the project is 45% complete. Construction activities throughout the project are underway including earthwork, storm drainage installation, utility relocations, installation of curb and gutter, shared use path and erosion control measures.



PROJECT: 277 HARDSCRABBLE RD WIDENING District(s): 02, 07, 08, 09



FUNDING:

Phase	Referendum	*2019 Q2 Estimate
Construction	\$29,860,800.00	\$29,860,800.00
Total:	\$29,860,800.00	\$29,860,800.00

Note: The Richland Penny Program is funding \$29.86M for this project. SCDOT/COATS is funding the remaining cost.

SCOPE: The proposed scope includes widening Hard Scrabble Road to four travel lanes and adding a center merge/turn lane. The project will extend from Farrow Road to Kelly Mill Road. Sidewalks, bicycle lanes, and intersection improvements are included. The Richland Penny Program is funding \$29.86 million towards this \$90 million construction contract. SCDOT/COATS is funding the remaining costs. This project is being managed by the South Carolina Department of Transportation (SCDOT) and the Richland Penny Program is providing limited CEI services.

PHASE: Construction Phase

STATUS: The South Carolina Department of Transportation (SCDOT) is managing this project and it is currently 31% complete. Utility work continues at various locations throughout the project. Grading efforts have been focused on the south end of the project, primarily between the railroad tracks and the Crane Creek bridge. Storm drainage is currently being installed, with the primary focus being Hardscrabble from Sloan to N. Brickyard. Curb and gutter, concrete driveways, and sidewalk have been constructed on the left side from Crane Creek to Mann Rd. Paving operations have taken place at various locations on the project, mostly with the placement of surface type B for buildup along Hardscrabble Rd. Base type A and surface B have been placed on Summer Crest Dr. and Summer Valley Dr. The detour along Summer Crest has been removed, and Summer Valley re-opened to traffic. The Crane Creek bridge has been widened, and the contractor is now working on forming up for sidewalk, approach slabs, and parapet wall on the left side of the bridge. This project is scheduled for completion in Summer 2021.



PROJECT: 278 LEESBURG ROAD WIDENING District(s): 10, 11



FUNDING:

Phase	Referendum	*2019 Q2 Estimate
Planning & Delivery		
Construction	\$4,000,000.00	\$4,000,000.00
Total:	\$4,000,000.00	\$4,000,000.00

Note: The Richland Penny Program is funding \$4M for this project. SCDOT/COATS is funding the remaining cost.

SCOPE: This project is being managed by the South Carolina Department of Transportation (SCDOT). The proposed improvements consist of widening Leesburg Road from a two-lane section to a five-lane section from Fairmont Road to Lower Richland Boulevard and to include sidewalks along a portion of the project. The proposed project includes two travel lanes in each direction, a two-way left turn lane, a bridge replacement over Mill Creek, intersection realignments, sidewalks, widened outside lanes, and curb and gutters. The Richland Transportation Program is funding \$4 million towards this estimated \$49 million construction contract (per the current SCDOT STIP). SCDOT/COATS will fund all remaining costs.

PHASE: Right of Way Phase

STATUS: Right-of-way acquisition and design continue with advertisement for construction bids anticipated in the Fall of 2019. Construction is anticipated to begin in early 2020.



PROJECT: 279 LOWER RICHLAND BLVD WIDENING District(s): 11



SCHEDULE:

	2018	2019	2020	
Design				

^{*} Note: Project was initially scoped to 30%. Final design services to be contracted upon Council decision regarding Program funding.

FUNDING:

Phase	Referendum	*2019 Q2 Estimate
Planning & Delivery		\$47,713.61
Design	\$400,000.00	\$1,122,239.83
Right of Way	\$700,000.00	\$291,860.00
Utilities	\$500,000.00	\$630,000.00
Construction	\$4,500,000.00	\$6,646,587.05
Total:	\$6,100,000.00	\$8,738,400.49

SCOPE: The proposed scope recommends a 5-lane section (4 travel lanes and a center turn lane) between Rabbit Run and Garners Ferry Road and will include bicycle and pedestrian accommodations.

PHASE: Design Phase

STATUS: Preliminary plans (30% complete) were completed and submitted to SCDOT on May 14, 2019. No further project development has been performed while awaiting Council decision on overall Program funding. The PDT submitted a revised draft scope for 100% design to the County on June 7, 2019.



PROJECT: 280 NORTH MAIN STREET WIDENING District(s): 04



SCOPE: The proposed scope recommends improving the existing deteriorating roadway surface by repaving, improving roadway aesthetics by using imprinted and textured pavement stamping for designated crosswalks and landscape improvements where appropriate, improving night safety with street lighting, and improving pedestrian routes and crosswalks. Other proposed improvements include relocating overhead utilities to underground. In addition to \$35.4M in funding from the Richland Transportation Penny program (\$5.4M from Intersections), this project is also being funded with a \$16.7M Tiger Grant, a \$1.3M Federal Earmark and \$5.8M from the City of Columbia for water and sewer work.

SCHEDULE:

	2015	2016	2017	2018	2019	2020
Right of Way						
Utilities						
Construction						

FUNDING:

Phase	Referendum *	2019 Q2 Estimate
Planning & Delivery		\$5,166,392.96
Design		\$944,344.00
Right of Way		\$2,120,914.09
Utilities		\$10,757,835.95
Construction	\$30,000,000.00	\$42,928,421.67
Total:	\$30,000,000.00	\$61,917,908.67

Note: Additional funding for this project includes a \$16.7M Tiger Grant, a \$1.3M Earmark, \$5.8M from City of Columbia for water and sewer work, and \$5.4M from Richland Penny Intersections.

PHASE: Construction Phase

STATUS: Construction is approx. 70% complete. Utility relocation is approx. 95% complete and utilities continue relocating into the JUDB in the final section between Monticello Road and Fuller Avenue. Storm drainage installation is approx. 75% complete and continues between Arlington Avenue and Kinderway Avenue. Concrete curb & gutter, sidewalks, and driveways are approx. 40% complete and continue to be installed in Phases 3 and 2. Street lighting installation is approx. 15% complete and contractor continues to install conduit for street lighting between Sunset Drive and Miller Ave and pole bases between Anthony Street and Sunset Drive. Daily lane closures along N. Main St. should be expected for construction, specifically north and south bound from Anthony St. to Fuller Ave.

New traffic patterns expected in the next period as described below: New traffic patterns expected in the next period as described below:

N. Main Street at Sunset Drive: WB Sunset Drive right lane will be converted to a "right lane must turn right" at N. Main Street to allow for construction of new alignment of Sunset Drive (West).

N. Main Street at Miller Avenue: N. Main Street access to/from Lamar Street and Fern Ave./Byrd Ave. will be permanently closed per plans. Contractor to install detours for both routes during construction.



PROJECT: 281 PINEVIEW RD IMPROVEMENTS District(s): 10, 11



SCHEDULE:

	2015	2016	2017	2018	2019	2020	2021
Design							
Right of Way							
Utilities							
Construction							

^{*} Note: A new schedule will be developed upon execution of the revised scope.

FUNDING:

Phase	Referendum	*2019 Q2 Estimate
Planning & Delivery		\$221,741.76
Design	\$1,000,000.00	\$2,187,333.23
Right of Way	\$2,000,000.00	\$954,220.50
Utilities	\$1,500,000.00	\$316,500.00
Construction	\$13,700,000.00	\$4,387,500.00
Total:	\$18,200,000.00	\$8,067,295.49

SCOPE: The proposed scope recommends constructing a shared-use path on one side of the roadway, from Bluff Rd to Garners Ferry Rd.

PHASE: Design Phase

STATUS: Richland County Council approved to revise the project scope from a five-lane widening with bicycle and pedestrian accommodations to a shared-use path on one side of the roadway with resurfacing on June 5, 2018. The project is on hold, awaiting direction from the County and Council decision on overall Program funding.



PROJECT: 282 POLO RD WIDENING District(s): 08, 09, 10



SCHEDULE:

	2018	2019	2020
Design			

^{*} Note: Project is complete through 30% plans.

FUNDING:

Phase	Referendum	*2019 Q2 Estimate
Planning & Delivery		\$29,030.59
Design	\$700,000.00	\$1,163,223.33
Right of Way	\$1,400,000.00	\$1,740,987.06
Utilities	\$1,100,000.00	\$1,590,000.00
Construction	\$9,600,000.00	\$11,342,000.00
Total:	\$12,800,000.00	\$15,865,240.98

SCOPE: The proposed scope recommends a three-lane (two lanes with center turn lane) widened roadway from Two Notch Road to Mallet Hill Road with bicycle and pedestrian accommodations.

PHASE: Design Phase

STATUS: 30% Preliminary design is complete, and plans were delivered on April 26, 2019. Richland County Council Transportation Ad Hoc Committee approved moving forward with design services up to 70% Final Right-of-Way plans on June 25, 2019 as a 3-Lane widening with a shared use path on one side; however, no further project development has been performed while awaiting Council decision on overall Program funding. The PDT submitted a draft scope for 100% design to the County on April 19, 2019.



PROJECT: 283 SHOP RD WIDENING District(s): 10



SCHEDULE:

	2015	2016	2017	2018	2019	2020	2021	2022	2023	2024
Design										
Right of Way										
Utilities										
Construction										

FUNDING:

Phase	Referendum	*2019 Q2 Estimate
Planning & Delivery		\$336,048.45
Design	\$1,800,000.00	\$2,670,089.57
Right of Way	\$3,600,000.00	\$6,689,668.88
Utilities	\$2,700,000.00	\$14,659,880.00
Construction	\$25,000,000.00	\$19,656,000.00
Total:	\$33,100,000.00	\$44,011,686.90

SCOPE: The proposed scope recommends a 5-lane (4 travel lanes with a center turn lane) widened roadway with offset, shared use paths along both sides of the road (for bicycle and pedestrian accommodations) on Shop Road from George Rogers Boulevard to Mauney Drive.

PHASE: Right of Way Phase

STATUS: Per direction from County staff on October 2, 2019, 70% Right-of-Way plans are on hold pending Council decision on Program Funding and path forward of project. Limited Right-of-Way services have been conducted for approximately 1/3 of the total tracts.



PROJECT: 284 SPEARS CREEK CHURCH RD WIDENING District(s): 09, 10



FUNDING:

Phase	Referendum	*2019 Q2 Estimate
Planning & Delivery		
Design	\$1,500,000.00	\$1,673,126.10
Right of Way	\$2,900,000.00	\$3,375,000.00
Utilities	\$2,200,000.00	\$3,375,000.00
Construction	\$20,000,000.00	\$24,075,000.00
Total:	\$26,600,000.00	\$32,498,126.10

SCOPE: The proposed scope recommends a 5-lane (4 travel lanes and a center turn lane) section to accommodate the traffic between Two Notch Road and Jacobs Millpond Road (just north of I-20).

PHASE: Design Phase

STATUS: The On-Call Engineering Team (OET) contract for design services was approved by County Council in October 2018 but execution is pending County staff direction. Per County staff direction, the contract will require (3) readings and a public hearing prior to execution due to change in project termini from referendum. The termini change passed at the first County Council reading on June 5, 2018. No other readings or public hearing held to-date. Further plan development is on hold pending direction from County Council on program funding alignment. No further project development has been performed while awaiting Council decision on overall Program funding.



PROJECT: 293 BULL ST. AND ELMWOOD AVE. INTERSECTION District(s): 04



SCHEDULE:

	2017	2018	2019	2020
Design				
Right of Way				
Utilities				
Construction				

FUNDING:

Phase	Referendum	*2019 Q2 Estimate
Planning & Delivery		\$76,060.75
Design	\$100,000.00	\$395,486.81
Right of Way	\$200,000.00	\$185,885.00
Utilities	\$200,000.00	\$657,894.92
Construction	\$1,500,000.00	\$2,483,483.54
Total:	\$2,000,000.00	\$3,798,811.02

SCOPE: The proposed scope recommends that Elmwood Avenue have an additional lane constructed on the south side of Elmwood Avenue beginning at Marion Street and ending at the Bull Street intersection to provide eight lanes and a raised concrete median. The existing southbound right-turn lane from Bull Street to Elmwood Avenue is proposed to be converted to a channelized free flow movement. Bull Street is proposed to be restriped to add an additional northbound through lane and remove the southbound dedicated right turn onto Calhoun Street. The leg of Elmwood Avenue that is used as the entrance to the old Department of Mental Health Facility will retain the existing lane configurations.

PHASE: Right of Way Phase

STATUS: Revised 99% Construction plans were submitted to the South Carolina Department of Transportation (SCDOT) and City of Columbia on July 9, 2019 and comments were received from SCDOT on August 14, 2019 and have been addressed. Right-of-Way acquisition services are complete with the exception of one tract. Construction is anticipated early 2020.



PROJECT: 295 CLEMSON RD. AND SPARKLEBERRY LN. (TO MALLET HILL RD.) INTERSECTION District(s): 09, 10



SCHEDULE:

	2015	2016	2017	2018	2019	2020	2021	2022
Design								
Right of Way								
Utilities								
Construction								

FUNDING:

Phase	Referendum	*2019 Q2 Estimate
Planning & Delivery		\$497,493.97
Design	\$300,000.00	\$1,414,864.15
Right of Way	\$600,000.00	\$3,917,888.00
Utilities	\$400,000.00	\$1,300,000.00
Construction	\$3,800,000.00	\$5,650,700.00
Total:	\$5,100,000.00	\$12,780,946.12

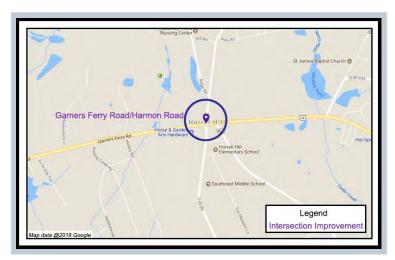
SCOPE: The proposed scope recommends improvements to the Clemson Road and Sparkleberry Lane intersection to increase intersection capacity. The project limits along Clemson Road begin at the Corporate Park Drive/Frontage Road intersection and end at Sparkleberry Crossing Road intersection and the limits along Sparkleberry Lane begin at Clemson Road and end at Mallet Hill Drive.

PHASE: Design Phase

STATUS: A Value Engineering study was conducted by the PDT on the previously prepared 70% Final Right-of-Way plans and a revised design approach was recommended on May 11, 2019. Per county staff approval, the PDT initiated coordination efforts with South Carolina Department of Transportation (SCDOT) for review of the revised design studies and SCDOT concurred with PDT's recommendations on August 12, 2019. Richland County to determine path forward on the project design and development, pending Council decision on program funding.



PROJECT: 297 GARNERS FERRY RD. AND HARMON RD. INTERSECTION District(s): 11



SCHEDULE:

	2017	2018	2019	2020	2021
Design					
Right of Way					
Utilities					
Construction					

FUNDING:

Phase	Referendum	*2019 Q2 Estimate
Planning & Delivery		\$45,756.83
Design	\$200,000.00	\$181,424.00
Right of Way	\$300,000.00	\$69,663.00
Utilities	\$200,000.00	\$370,921.82
Construction	\$1,900,000.00	\$916,112.16
Total:	\$2,600,000.00	\$1,583,877.81

SCOPE: The proposed scope recommends that Garners Ferry Road be widened to provide a dedicated right turn lane onto Harmon Road. It is also proposed to provide widening along Harmon Road to provide turn lanes. No modifications to Horrell Hill Road are proposed with this project. A new traffic signal is to be installed with the proposed project.

PHASE: Construction Phase

STATUS: The project documents for advertisement are to be provided to Richland County in October 2019 and proposed to be inclusive of the Screaming Eagle Rd / Percival Rd intersection improvement project.



PROJECT: 301 NORTH SPRINGS RD. AND HARRINGTON RD. INTERSECTION District(s): 08, 09



SCHEDULE:

	2017	2018	2019	2020
Design				
Right of Way				
Utilities				
Construction				

FUNDING:

Phase	Referendum	*2019 Q2 Estimate
Planning & Delivery		\$48,920.97
Design	\$100,000.00	\$171,138.08
Right of Way	\$200,000.00	\$48,348.00
Utilities	\$200,000.00	\$104,790.56
Construction	\$1,500,000.00	\$1,233,331.50
Total:	\$2,000,000.00	\$1,606,529.12

SCOPE: The proposed scope recommends that North Springs Road be widened to provide a left turn lane for both the northbound and southbound directions while providing additional widening along Harrington Road to increase turning storage.

PHASE: Construction Phase

STATUS: Richland County signed and executed the construction contract the week of September 23rd, 2019 per the contract effective date of August 19, 2019. Construction is expected to begin in October 2019 and be complete in Summer 2020.



PROJECT: 303 SCREAMING EAGLE RD. AND PERCIVAL RD. INTERSECTION District(s): 09, 10



SCHEDULE:

	2017	2018	2019	2020	2021
Design					
Right of Way					
Utilities					
Construction					

FUNDING:

Phase	Referendum	*2019 Q2 Estimate
Planning & Delivery		\$64,284.54
Design	\$100,000.00	\$307,217.50
Right of Way	\$100,000.00	\$22,525.00
Utilities	\$100,000.00	\$238,198.99
Construction	\$700,000.00	\$2,474,923.12
Total:	\$1,000,000.00	\$3,107,149.15

SCOPE: The proposed scope recommends realigning Screaming Eagle Road to bring the angle of the intersection closer to 90 degrees which will improve safety as well as widening Screaming Eagle Road to provide left and right turn lanes to improve capacity. Percival Road will also be widened to provide a left turn lane onto Screaming Eagle Road.

PHASE: Construction Phase

STATUS: The project documents for advertisement are to be provided to Richland County in October 2019 and proposed to be inclusive of the Garners Ferry Rd / Harmon Rd intersection improvement project.



PROJECT: 290 SHOP ROAD EXTENSION PHASE 1 District(s): 10



SCHEDULE:

	2015	2016	2017	2018	2019
Design					
Right of Way					
Utilities					
Construction					

FUNDING:

Phase	Referendum	*2019 Q2 Estimate
Planning & Delivery		\$3,614,890.99
Design	\$4,000,000.00	\$868,925.02
Right of Way	\$8,000,000.00	\$196,036.91
Utilities	\$6,000,000.00	\$1,566,581.72
Construction	\$53,800,000.00	\$28,917,453.09
Total:	\$71,800,000.00	\$35,163,887.73

Note: Funding for this project includes \$282K from city of Columbia and \$3.5M Economic Development for Utility work. \$71.8M in Referendum for Phases 1 & 2. Funds remaining at completion of Phase 1 will be allocated to Phase 2.

SCOPE: Extend Shop Road from Pineview Road to Longwood Road for approximately 1 mile. This is a 4-lane divided highway and will include a structure over Reeder Point Branch.

PHASE: Construction Complete

STATUS: This project reached substantial completion on July 15, 2019 and was opened to traffic to July 26, 2019. The only remaining activities are contractor's completion of punch list items to include permanent roadway striping.



PROJECT: 324 SHOP ROAD EXTENSION PHASE 2 District(s): 10, 11



SCHEDULE:

	2018	2019	2020
Design			

^{*} Note: Project is complete through 30% plans.

FUNDING:

Phase	Referendum *	2019 Q2 Estimate
Planning & Delivery		\$87,194.10
Design		\$2,916,524.00
Right of Way		\$4,155,000.00
Utilities		\$5,201,151.70
Construction		\$27,752,917.71
Total:	\$0.00	\$40,112,787.51

Note: \$71.8M was identified in the Referendum for Shop Road Extension Phases 1 & 2. Funds remaining at completion of Phase 1 will be allocated to Phase 2.

SCOPE: The proposed scope recommends extending Shop Road, from its Phase 1 terminus at S-960 (Longwood Road), east and north easterly to its future terminus at the intersection of US Route 378 (Garners Ferry Road) / S-222 (Trotter Road / Old Hopkins Road). The proposed new location roadway will consist of a two-lane with four-foot shoulder and ditch section. The project also includes three new location bridges.

PHASE: Design Phase

STATUS: 30% Preliminary design plans were completed and submitted to SCDOT on June 12, 2019. On July 9, 2019, Richland County Council approved moving forward with final design services. No further project design has been performed since June 12, 2019 while awaiting direction from County. The project will be assigned to an On-Call Engineering Team once teams are procured by the County. The PDT submitted a draft scope for 100% design to the County on April 24, 2019.



PROJECT: 321 INNOVISTA TRANSPORTATION RELATED PROJECTS 2 - GREENE STREET PHASE 2 District(s): 05



SCHEDULE:

	2015	2016	2017	2018	2019	2020	2021
Design							
Right of Way							
Utilities							
Construction							

FUNDING:

Phase	Referendum *	2019 Q2 Estimate
Planning & Delivery		\$713,068.36
Design		\$1,322,404.00
Right of Way		\$2,098,821.00
Utilities		\$3,014,645.07
Construction	\$31,800,000.00	\$19,255,428.42
Total:	\$31,800,000.00	\$26,404,366.85

Note: \$50M in Referendum for Phases 1, 2 and 3. Currently allocated: \$18M to Phase 1 and \$32M to Phase 2. Funds remaining at completion of Phases 1 and 2 will be allocated to Phase 3.

SCOPE: This project consists of converting Greene Street from a 4-lane and 2-lane roadway to a 3-lane curb and gutter roadway with sidewalks and dedicated bike lanes from Huger Street to Gadsden Street. Additionally, this project includes a new bridge over the Norfolk Southern and CSX railroads to reconnect Greene Street. The project also includes permanently closing Devine Street between Pulaski Street and Gadsden Street and Gadsden Street behind the USC Greek Village at the Norfolk Southern crossings once the Greene Street roadway and bridge are open to traffic.

PHASE: Right of Way Phase

STATUS: Contractor bids were opened on September 18, 2019. A Recommendation to Award to the low bidder was approved by Richland County Transportation Ad Hoc on September 24, 2019. The recommendation will go before full Council on October 1, 2019. Construction is anticipated to begin in Fall 2019.



PROJECT: 330 BROAD RIVER CORRIDOR NEIGHBORHOOD IMPROVEMENTS District(s): 02, 04, 05



SCHEDULE:

	2018	2019	2020
Design			

Note: Schedule dates are for completion of Phase 1 (concept design) only.

FUNDING:

Phase	Referendum	*2019 Q2 Estimate
Planning & Delivery	\$1,006,780.44	\$17,659.29
Design	\$2,800,000.00	\$2,000,000.00
Right of Way	\$5,600,000.00	\$5,600,000.00
Utilities	\$1,500,000.00	\$1,500,000.00
Construction	\$9,528,719.56	\$11,317,840.71
Total:	\$20,435,500.00	\$20,435,500.00

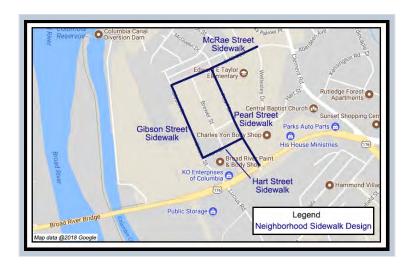
SCOPE: The scope of the proposed neighborhood improvement project(s) will be determined in Phase 1 (concept phase) of this project. Project(s) and scope options will be selected directly from the approved Richland County Neighborhood Master Plan and refined based upon public and stakeholder input and available funding.

PHASE: Design Phase

STATUS: The Concept Report was completed on April 8, 2019 and approved by County Council on May 7, 2019. Further plan development is on hold pending selection of On-Call Engineering Teams by the County. The PDT submitted a draft scope for 70% design to the County on May 15, 2019.



PROJECT: 325 BROAD RIVER NEIGHBORHOOD IMPROVEMENTS



SCHEDULE:

	2015	2016	2017	2018	2019
Design					
Construction					

FUNDING:

Phase	Referendum *2	2019 Q2 Estimate
Planning & Delivery		\$78,619.03
Design		\$278,709.85
Right of Way		\$3,360.00
Utilities		\$72,315.00
Construction	\$1,607,000.00	\$1,353,996.13
Total:	\$1,607,000.00	\$1,787,000.01

Note: Funding includes \$180K Federal TAP Grant.

SCOPE: The Broad River Neighborhood Master Plan includes four projects that are included in the Transportation Penny Program. The four projects, selected through a process of public input, include sidewalks and some street-scape enhancements. The projects included are: McRae Street Sidewalk, Gibson Street Sidewalk, Pearl Street Sidewalk and Hart Street Sidewalk. The design of this project was delivered in two phases: Phase 1 consisted of developing a conceptual report outlining proposed scope of work based on stakeholder and public input. Phase 2 consisted of implementation and development of final design according to the recommendations from Phase 1.

Sub Projects	District(s)	Status
1 McRae Street Sidewalk (Wellesley Dr. to Gibson St.)	04	Construction Phase
2 Gibson Street Sidewalk (McRae St. to Hart St.)	04	Construction Phase
3 Pearl Street Sidewalk (McRae St. to Broad River Rd.)	04	Construction Phase
4 Hart Street Sidewalk (Gibson St. to Pearl St.)	04	Construction Phase

STATUS: Construction of the project is approximately 40% complete. Construction of curb and gutter and sidewalk on McRae, Gibson, Pearl and Hart Streets continues. The project is planned to be complete in October 2019.



PROJECT: 327 CANDLEWOOD NEIGHBORHOOD IMPROVEMENTS



SCHEDULE:

	2016	2017	2018	2019
Design				
Utilities				
Construction				

FUNDING:

Phase	Referendum *2	2019 Q2 Estimate
Planning & Delivery		\$86,856.34
Design		\$175,860.83
Right of Way		\$10,000.00
Utilities		\$84,341.47
Construction	\$1,850,000.00	\$1,492,941.37
Total:	\$1,850,000.00	\$1,850,000.01

SCOPE: The scope of the proposed neighborhood improvement project was determined in Phase 1 (concept phase) of this project. The project scope was selected directly from the approved Richland County Neighborhood Master Plan and refined based on public and stakeholder input and available funding. Phase 2 includes design and construction of the following: 1) Harrington Drive Sidewalk, 2) Athena Drive Sidewalk, and 3) Green Springs Drive Sidewalk. Phase 3 includes design and construction of the following: 1) Arcola Drive Sidewalk, 2) Concourse Drive Sidewalk, and 3) N. Chateau Drive Sidewalk.

Sub Projects	District(s)	Status
1 Arcola Drive Sidewalk (Athena Dr. to Inway Dr.)	08	Construction Phase
2 Athena Drive Sidewalk (Harrington Dr. to Arcola Dr.)	08	Construction Complete
3 Concourse Drive Sidewalk (Green Springs Dr. to Sommerset Dr.)	08	Construction Phase
4 Green Springs Drive Sidewalk (Arcola Dr. to Seton Hall Dr.)	08	Construction Phase
5 Harrington Drive Sidewalk (North Springs Rd. to Athena Dr.)	08	Construction Complete
6 North Chateau Drive Sidewalk (Green Springs Dr. to Cane Brake Cir.)	08	Construction Phase

STATUS: Construction of 5' wide sidewalk is approx. 75% complete for the Candlewood NIP (Phase 3) Project. Sidewalk construction continues on Greensprings Drive and N. Chateau Drive. Construction is planned to be completed in November of 2019.



PROJECT: 328 CRANE CREEK NEIGHBORHOOD IMPROVEMENTS



SCOPE: The scope of this project was determined in Phase 1 (concept phase) and was selected directly from the approved Richland County Neighborhood Master Plan and refined based public and stakeholder input and available funding. The project will be further broken down into two phases. Phase 2 will include (1) new sidewalk and streetscape improvements along Blue Ridge Terrace, Heyward Brockington Road, and Crane Church Road; and (2) streetscape improvements along Monticello Road. Phase 3 will include new sidewalks along Dakota Drive, Seagull Lane, Roberson Street, and Lincolnshire North Drive.

SCHEDULE:

	2018	2019	2020	2021
Design				
Right of Way				
Utilities				
Construction				

FUNDING:

Phase	Referendum	*2019 Q2 Estimate
Planning & Delivery	\$466,888.11	\$84,886.07
Design	\$2,076,000.00	\$2,076,000.00
Right of Way	\$14,000.00	\$71,500.00
Utilities	\$1,550,000.00	\$1,000,000.00
Construction	\$10,278,111.89	\$11,152,613.93
Total:	\$14,385,000.00	\$14,385,000.00

Sub Projects	District(s)	Status
1 Blue Ridge Terrace Sidewalk and Streetscape	07	Design Phase
2 Heyward Brockington Road Sidewalk and Streetscape	07	Design Phase
3 Crane Church Road Sidewalk and Streetscape	07	Design Phase
4 Dakota Drive Sidewalk	07	Planning Phase
5 Seagull Lane Sidewalk	07	Planning Phase
6 Roberson Street Sidewalk	07	Planning Phase
7 Lincolnshire North Drive Sidewalk	07	Planning Phase
8 Monticello Road Streetscape	04	Design Phase

STATUS: The Concept Report was completed and approved by County Council on April 2, 2019. Design services for Blue Ridge Terrace, Heyward Brockington Road, and Crane Church Road are ongoing and are approximately 70% complete. County staff needs to authorize design of remaining sidewalks.



PROJECT: 326 DECKER BLVD/WOODFIELD PARK NEIGHBORHOOD IMPROVEMENTS



SCOPE: The scope of the proposed neighborhood improvement project was determined in Phase 1 (concept phase) of this project. The project scope was selected directly from the approved Richland County Neighborhood Master Plan and refined based on public and stakeholder input and available funding. The project will be further broken down into two phases. Phase 2 will include design and plan development for Brookfield Sidewalk, Faraway Sidewalk and the Chatsworth Pedestrian Connector. Phase 3 will include Decker Blvd Streetscape improvements including intersection improvements along Decker Blvd.

SCHEDULE:	2018	2019	2020	2021
Design				
Right of Way				
Utilities				
Construction				

Note: Schedule dates are for completion of Phases 2 and 3.

FUNDING:

Phase	Referendum *:	2019 Q2 Estimate
Planning & Delivery		\$178,103.35
Design		\$1,027,869.40
Right of Way		\$970,020.00
Utilities		\$1,166,098.35
Construction	\$12,343,000.00	\$9,814,649.83
Total:	\$12,343,000.00	\$13,156,740.93

Note: Paving of Decker Boulevard (and the allotted CTC funds) has been transferred to the Resurfacing Package "Q" project.

Sub Projects	District(s)	Status
1 Brookfield Sidewalk (Decker Blvd. to Richland Northeast High School)	08	Design Phase
2 Faraway Drive Sidewalk (Decker Blvd. to Willowby St.)	08	Construction Phase
3 Chatsworth Pedestrian Connector (Chatsworth Rd. to Brookfield Rd.)	08	Design Phase
4 Decker Boulevard Streetscape (Trenholm Rd. to Brookfield Rd.)	03, 08	Design Phase
5 Decker Boulevard Streetscape (Brookfield Rd. to Percival Rd.)	08, 10	Design Phase
6 Decker Blvd/Trenholm Rd Pedestrian Intersection Improvement	03, 08	Design Phase
7 Decker Blvd/O'Neil Ct Pedestrian Intersection Improvements	08	Design Phase
8 Decker Blvd/Brookfield Rd Pedestrian Intersection Improvements	08	Design Phase
9 Decker Blvd/Faraway Dr Pedestrian Intersection Improvements	08	Design Phase
10 Decker Blvd/Percival Rd Pedestrian Intersection Improvements	08, 10	Design Phase

STATUS: Two public meetings have been conducted to-date to determine project scope as part of Ph. 1. Phase 2 design is approximately 99% complete and includes final construction plans of Brookfield Sidewalk, Faraway Sidewalk and Chatsworth Connector. Right-of-Way acquisition for Faraway Drive Sidewalk is complete. Phase 3 design is approximately 50% complete and includes Decker Blvd Streetscape and Decker Blvd Intersection Improvements. The project team is waiting on County direction on maintenance items to further progress Chatsworth Connector to construction, and progress Decker Boulevard Streetscapes and Intersection Improvements to final design.



PROJECT: 318 SOUTHEAST RICHLAND NEIGHBORHOOD IMPROVEMENTS District(s): 11



SCHEDULE:

	2015	2016	2017	2018	2019	2020
Design						
Right of Way						
Utilities						
Construction						

FUNDING:

Phase	Referendum *2	2019 Q2 Estimate
Planning & Delivery		\$227,089.54
Design		\$591,370.04
Right of Way		\$263,856.43
Utilities		\$407,268.54
Construction	\$6,696,000.00	\$5,206,415.46
Total:	\$6,696,000.00	\$6,696,000.01

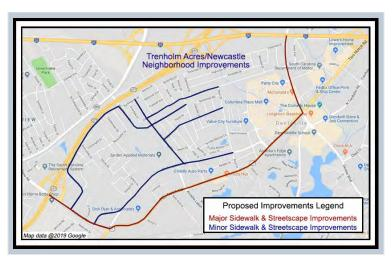
SCOPE: The Southeast Richland Neighborhood Master Plan includes three projects that are included in the Transportation Penny Program. The three projects are: (1) Multi-use path on Rabbit Run from Garners Park Road to Lower Richland Blvd; (2) Multi-use path on Lower Richland Blvd from Rabbit Run to the High School; (3) Garners Park Road: 2-lane road on new location from US 76/378 (Garners Ferry Road)/Garners Ferry Sports Complex to S-2089 (Rabbit Run), approximately 0.5 miles. A fourth project was included to correct an existing drainage problem with Rabbit Run.

PHASE: Construction Phase

STATUS: Construction of the project is approximately 10% complete. Clearing and grubbing of the project is complete. The contractor has demobilized due to a utility conflict with the septic system of the Richland County Recreation Commission.



PROJECT: 329 TRENHOLM ACRES / NEWCASTLE NEIGHBORHOOD IMPROVEMENTS District(s): 03



SCHEDULE:

	2018	2019	2020
Design			

Note: Schedule dates are for completion of Phase 1 (concept design) only.

FUNDING:

Phase	Referendum	*2019 Q2 Estimate
Planning & Delivery	\$215,679.76	\$9,893.09
Design	\$697,000.00	\$697,000.00
Right of Way	\$14,000.00	\$14,000.00
Utilities	\$590,000.00	\$386,460.00
Construction	\$3,873,978.24	\$4,283,304.91
Total:	\$5,390,658.00	\$5,390,658.00

SCOPE: The scope of the proposed neighborhood improvement project(s) will be determined in Phase 1 (concept phase) of this project. Project(s) and scope options will be selected directly from the approved Richland County Neighborhood Master Plan and refined based upon public and stakeholder input and available funding.

Sub Projects	District(s)	Status
1 Claudia Drive Sidewalk (Humphrey Dr to Roof St)	03	Design Phase
2 Humphrey Drive Sidewalk (Shakespeare Rd to Parkingson Dr)	03	Design Phase
3 Nancy Avenue Sidewalk (Humphrey Dr to Roof St)	03	Design Phase
4 Shakespeare Road Sidewalk (Fontaine Rd to Roof St)	03	Design Phase
5 Sprott Street Sidewalk (Humphrey Dr to Hearn Dr)	03	Design Phase
6 Warner Drive Sidewalk (Fontaine Rd to Westmore Dr)	03	Design Phase
7 Westmore Drive Sidewalk (Frontage Rd to Humphrey Dr)	03	Design Phase
8 Fontaine Road Streetscape (277 to Two Notch Rd)	03	Design Phase
9 Parklane Road Streetscape (Two Notch Rd to I-20)	03	Design Phase
10 Two Notch Road Streetscape (Fontaine Rd to Parklane Rd)	03	Design Phase

STATUS: The Concept Report was completed on January 17, 2019 and approved by County Council on March 5, 2019. Further plan development is on hold pending selection of On-Call Engineering Teams by the County. The PDT submitted a draft scope for 70% design to the County on April 2, 2019.



PROJECT: 131 COLUMBIA MALL GREENWAY District(s): 03, 08



FUNDING:

Phase	Referendum *2	019 Q2 Estimate
Planning & Delivery		\$2,864.24
Design		\$100,000.00
Right of Way		\$25,000.00
Utilities		\$22,250.00
Construction	\$648,456.00	\$498,341.76
Total:	\$648,456.00	\$648,456.00

SCOPE: The proposed project is a greenway which bypasses the congested areas around Columbia Mall, beginning at Trenholm Road North of O'Neil Ct. to Trenholm Road South of Dent Middle School.

PHASE: Planning Phase

STATUS: County Council held a Greenway Work Session on July 23, 2019 regarding reallocation of funds within the Greenway Program. At the October 1, 2019 County Council meeting, Council decided that approval of the Greenway Recommendations requires three readings and a public hearing. All design work on Greenway projects has been put on hold pending final approval and direction on path forward.



PROJECT: 133 CRANE CREEK GREENWAY SECTIONS A, B, AND C

District(s): 04



SCHEDULE:

	2018	2019	2020
Design			

Note: Schedule dates are for completion of Phase 1 (concept design) only.

FUNDING:

Phase	Referendum *2	2019 Q2 Estimate
Planning & Delivery		\$24,629.72
Design		\$313,820.51
Right of Way		\$176,000.00
Utilities		\$95,000.00
Construction	\$2,796,039.00	\$2,186,588.77
Total:	\$2,796,039.00	\$2,796,039.00

Note: Cost estimate constrained to the Referendum and to be refined upon finalization of scope during concept phase.

SCOPE: The scope of the proposed Greenway(s) will be determined in Phase 1 (concept phase) of this project and refined based on public and stakeholder input and available funding. Proposed project sections include:

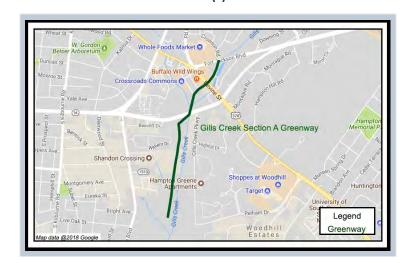
- 1) Section A: Canal Riverwalk to Monticello Rd;
- 2) Section B: Canal Riverwalk to Mountain Drive;
- 3) Section C: Canal Riverwalk to CIU campus.

PHASE: Design Phase

STATUS: The Concept Report was completed on February 15, 2019 and approved by County Council on April 2, 2019. County Council held a Greenway Work Session on July 23, 2019 regarding reallocation of funds within the Greenway Program. At the October 1, 2019 County Council meeting, Council decided that approval of the Greenway Recommendations requires three readings and a public hearing. All design work on Greenway projects has been put on hold pending final approval and direction on path forward. The PDT submitted a draft scope for 100% design to the County on April 19, 2019.



PROJECT: 136 GILLS CREEK A GREENWAY (FT. JACKSON BVD TO NEAR MIKELL AVE - PREVIOUSLY LAKE KATHERINE TO BLUFF RD) District(s): 06



SCHEDULE:

	2018	2019	2020
Design			
Right of Way			
Utilities			
Construction			

Note: The baseline schedule was updated to reflect Phase 2 and Phase 3 Design Services.

FUNDING:

Phase	Referendum *2	2019 Q2 Estimate
Planning & Delivery		\$77,373.51
Design		\$906,661.53
Right of Way		
Utilities		\$151,070.00
Construction	\$2,246,160.00	\$1,111,054.96
Total:	\$2,246,160.00	\$2,246,160.00

SCOPE: The scope of this project was identified in Phase 1 (concept phase) of this project, and was based on public and stakeholder input, impact studies, and costs. Phase 2 scope includes approximately two thousand five hundred (2,500) linear feet of a greenway and trail with boardwalks and supporting facilities that extend along Gills Creek from S-2205 (Beecliff Drive) to S-407 (Mikell Lane). Phase 3 scope includes approximately two thousand four hundred fifty (2,450) linear feet of a greenway and trail with boardwalks and supporting facilities that extend along Gills Creek from SC 760 (Fort Jackson Boulevard) to S-2205 (Beecliff Drive).

PHASE: Design Phase

STATUS: The On-Call Engineering Team began preparing the environmental permit. 70% Right-of-Way plans have been submitted and the finalization of the Geotechnical report began. At the October 1, 2019 County Council meeting, Council decided that approval of the Greenway Recommendations from the July 23, 2019 Council Work session requires three readings and a public hearing. All design work on Greenway projects has been put on hold pending final approval and direction on path forward.



PROJECT: 140 DUTCHMAN BLVD, POLO RD/WINDSOR LAKE, AND WOODBURY/ OLD LEESBURG GREENWAYS District(s): 08



FUNDING:

Phase	Referendum ³	*2019 Q2 Estimate
Planning & Delivery		\$4,596.64
Design		\$196,308.96
Right of Way		\$35,000.00
Utilities		\$19,900.00
Construction	\$606,958.00	\$351,152.40
Total:	\$606,958.00	\$606,958.00

Note: Total cost constrained to referendum; phase costs to be refined upon finalization of scope.

SCOPE: The scope of the proposed Greenway(s) will be determined in Phase 1 (concept phase) of this project and refined based on public and stakeholder input and available funding. Proposed projects include:

- 1) Dutchman Boulevard Connector Greenway: Dutchman Boulevard to Lake Murray Boulevard;
- 2) Polo Road/Windsor Lake Boulevard Greenway: Windsor Lake Boulevard to the intersection of Alpine Road and Polo Road;
- 3) Woodbury/Old Leesburg Greenway project: Woodbury Drive to Old Leesburg Road.

PHASE: Design Phase

STATUS: County Council held a Greenway Work Session on July 23, 2019 regarding reallocation of funds within the Greenway Program. At the October 1, 2019 County Council meeting, Council decided that approval of the Greenway Recommendations requires three readings and a public hearing. All design work on Greenway projects has been put on hold pending final approval and direction on path forward.



PROJECT: 143 SMITH/ROCKY BRANCH GREENWAY SECTIONS A, B, AND C District(s): 04



SCHEDULE:

	2018	2019	2020
Design			

Note: Schedule dates are for completion of Phase 1 (concept design) only.

FUNDING:

Phase	Referendum *	2019 Q2 Estimate
Planning & Delivery		\$33,031.85
Design		\$578,592.00
Right of Way		\$320,000.00
Utilities		\$86,000.00
Construction	\$2,747,621.00	\$1,729,997.15
Total:	\$2,747,621.00	\$2,747,621.00

Note: Cost estimate constrained to the Referendum and to be refined upon finalization of scope during concept phase.

SCOPE: The scope of the proposed Greenway(s) will be determined in Phase 1 (concept phase) of this project and refined based on public and stakeholder input and available funding. Proposed project sections include:

- 1) Section A: Northern Three Rivers to Clement Road;
- 2) Section B: Clement Road to Colonial Drive;
- 3) Section C: Granby Park to Gervais Street.

PHASE: Design Phase

STATUS: The Concept Report was completed on March 14, 2019 and approved by County Council on April 2, 2019. County Council held a Greenway Work Session on July 23, 2019 regarding reallocation of funds within the Greenway Program. At the October 1, 2019 County Council meeting, Council decided that approval of the Greenway Recommendations requires three readings and a public hearing. All design work on Greenway projects has been put on hold pending final approval and direction on path forward. The PDT submitted a draft scope for 70% design to the County on May 20, 2019.



PROJECT: 144 THREE RIVERS GREENWAY EXTENSION PH. 1 District(s): 05



SCHEDULE:

	2015	2016	2017	2018	2019
Design					
Right of Way					
Utilities					
Construction					

FUNDING:

Phase	Referendum *2	2019 Q2 Estimate
Planning & Delivery		\$746,120.11
Design		\$99,194.00
Right of Way		\$192,040.00
Utilities		\$361,936.43
Construction	\$7,902,242.00	\$6,502,951.46
Total:	\$7,902,242.00	\$7,902,242.00

SCOPE: The proposed Three Rivers Greenway Extension Ph. 1 project incorporates an 8-foot-wide concrete trail that undulates from I-26 along the Saluda River, and continues past Riverbanks Zoo to the confluence of the Saluda and Broad Rivers. Features of the greenway will include boardwalks, a maintenance building, security lighting, renovated boat ramp, parking lot, environmentally friendly public restrooms, signage and information kiosks.

PHASE: Construction Phase

STATUS: Construction of the project is approximately 95% complete. The boardwalks and concrete trail are complete from I-26 to the southeast end of the Riverbanks Zoo. The electrical and lighting installation continues. Construction of the Fire/Rescue storage building is underway. Finalization of design and construction of approximately 500 feet of the concrete trail adjacent to the railroad continues due to requirements of the railroad.



PROJECT: 146 ALPINE RD SIDEWALK (TWO NOTCH RD TO PERCIVAL RD) District(s): 03, 08, 10



SCHEDULE:

	2015	2016	2017	2018	2019	2020	2021
Design							
Right of Way							
Utilities							
Construction							

FUNDING:

Phase	Referendum *2	2019 Q2 Estimate
Planning & Delivery		\$39,547.64
Design		\$620,000.00
Right of Way		\$29,176.80
Utilities		\$326,195.93
Construction	\$1,988,175.00	\$3,278,668.40
Total:	\$1,988,175.00	\$4,293,588.77

Note: Funding includes \$803K in Federal Resurfacing funds and a \$180K Federal TAP Grant. Note: Referendum amount includes Sidewalk and Bikeway project funds.

SCOPE: Scope includes resurfacing of Alpine Rd from Two Notch Rd to Percival Rd and a sidewalk will be constructed on one side. Project includes SCDOT resurfacing funds.

PHASE: Right of Way Phase

STATUS: Right-of-Way acquisition was certified on September 10, 2019. The PDT submitted a design Service Order Modification to the County on July 1, 2019 which was approved on September 24, 2019. The On-Call Engineering Team (OET) is finalizing the drainage report and will submit to PDT on October 11, 2019. PDT will in turn submit to SCDOT and request for authorization to proceed to construction.



PROJECT: 164 HARRISON ROAD SIDEWALK (TWO NOTCH RD. TO FOREST DR.) District(s): 03



SCHEDULE:

	2015	2016	2017	2018	2019	2020	2021
Design							
Right of Way							
Utilities							
Construction							

FUNDING:

Phase	Referendum *2	2019 Q2 Estimate
Planning & Delivery		\$36,957.74
Design		\$270,000.00
Right of Way		\$96,240.00
Utilities		\$239,940.19
Construction	\$600,000.00	\$2,690,546.06
Total:	\$600,000.00	\$3,333,683.99

SCOPE: Project consists of a 5 ft. wide sidewalk on one side of Harrison Road from Two Notch Road to Forest Drive.

PHASE: Construction Phase

STATUS: Project development is complete. The project manual was updated and submitted to County staff to advertise for construction on September 25, 2019.



PROJECT: 178 PERCIVAL ROAD SIDEWALK (FOREST DR TO NORTHSHORE RD, PREVIOUSLY DECKER BLVD) District(s): 06, 08, 10



SCHEDULE:

	2016	2017	2018	2019	2020	2021
Design						
Right of Way						
Utilities						
Construction						

FUNDING:

Phase	Referendum *2	2019 Q2 Estimate
Planning & Delivery		\$40,960.87
Design		\$344,353.20
Right of Way		\$7,140.00
Utilities		\$259,814.66
Construction	\$700,000.00	\$1,817,180.52
Total:	\$700,000.00	\$2,469,449.25

Note: Funding for this project includes \$2.5M in CTC funds.

SCOPE: Project consists of a 5 ft. wide concrete sidewalk on one side along Percival Road from Forest Drive to Decker Boulevard.

PHASE: Right of Way Phase

STATUS: 70% Complete Final Right-of-Way plans have been prepared. Subsurface utility engineering services are complete. Service Order modification request from On-Call Engineering Team (OET) was submitted to County on September 19, 2019. Modification was requested due to analysis of new proposed drainage analysis.



PROJECT: 180 POLO RD SIDEWALK (MALLET HILL RD TO ALPINE RD) District(s): 08, 09, 10



SCHEDULE:

	2015	2016	2017	2018	2019	2020	2021
Design							
Right of Way							
Utilities							
Construction							

FUNDING:

Phase	Referendum *2	2019 Q2 Estimate
Planning & Delivery		\$64,821.09
Design		\$235,000.00
Right of Way		\$251,690.00
Utilities		\$199,349.29
Construction	\$403,444.00	\$3,622,494.38
Total:	\$403,444.00	\$4,373,354.76

SCOPE: Project consists of a shared-use path along the north side of Polo Rd. from Alpine Rd. to Mallet Hill Rd.

PHASE: Construction Phase

STATUS: Project development is complete, and the project was advertised for construction on September 30, 2019. Construction is anticipated to begin in January 2019.



PROJECT: 589 SIDEWALK PACKAGE "S6"



SCHEDULE:

	2015	2016	2017	2018	2019
Design					
Utilities					
Construction					

FUNDING:

Phase	Referendum *20	019 Q2 Estimate
Planning & Delivery		\$38,459.28
Design		\$131,427.01
Right of Way		\$8,300.00
Utilities		\$42,923.83
Construction	\$1,311,340.00	\$705,758.37
Total:	\$1,311,340.00	\$926,868.49

SCOPE: The scope of work for Sidewalk Package "S6" includes the construction of a sidewalk along one side of Magnolia Street (from Pinehurst Road to Two Notch Road) and School House Road (from Two Notch Rd to Ervin St).

Sub Projects	District(s)	Status
1 Magnolia St Sidewalk (Two Notch Rd to Pinehurst Rd)	03	Construction Phase
2 School House Rd Sidewalk (Two Notch Rd to Ervin St)	03	Construction Phase

STATUS: Construction of the project is approximately 55% complete. Due to issues with the contractor not being paid by the County, the overall project schedule was delayed. Contractor continued storm drainage, curb and gutter, and sidewalk installation on Magnolia Street.



PROJECT: 766 SIDEWALK PACKAGE "S9"



SCHEDULE:

	2019	2020	2021
Construction			

FUNDING:

Phase	Referendum *20	019 Q2 Estimate
Planning & Delivery		\$15,585.80
Design		\$5,228.11
Right of Way		\$6,390.00
Utilities		\$11,658.18
Construction	\$92,891.00	\$237,866.95
Total:	\$92,891.00	\$276,729.04

SCOPE: Project scope includes the design and construction of a 5-foot concrete sidewalk along the following road: Koon Road (Malinda Road and Farmview Street).

Sub Projects	District(s)	Status
1 Koon Road Sidewalk (Malinda Road to Farmview Street)	03	Construction
		Complete

STATUS: Project is complete and open to traffic. Contractor is currently working on the final punch list items that were identified in the final inspection.



PROJECT: 769 SIDEWALK PACKAGE "S10"



SCHEDULE:

	2019	2020	2021
Construction			

FUNDING:

Phase	Referendum *2	019 Q2 Estimate
Planning & Delivery		\$11,310.12
Design		\$36,593.20
Right of Way		\$2,859.18
Utilities		\$27,056.87
Construction	\$564,728.00	\$314,236.37
Total:	\$564,728.00	\$392,055.74

SCOPE: Project scope includes the design and construction of 5-foot concrete sidewalks along the following road: Clemson Road Phase 1 (Frontage Rd to Percival).

Sub Projects	District(s)	Status
1 Clemson Rd Sidewalk Ph. 1 (Frontage Rd to Percival of Two Notch Rd to	09, 10	Construction Phase
Percival Rd)		

STATUS: Project development was completed and delivered to the County for advertisement in November 2018 but due to budgeting processes the advertisement was moved to Fiscal Year 2020. Re-development of project bid documents is complete, and the project manual was delivered to the County on September 6, 2019 for advertisement for construction.



PROJECT: 412 SIDEWALK PROGRAM

SCOPE: Scope includes the planning, design and construction of sidewalks in Richland County as identified in the 2012 Transportation Sales Tax Referendum.

Name	District(s)	Status
1 Alpine Rd Sidewalk (Two Notch Rd to Percival Rd)	3, 8, 10	2019 Construction
2 Leesburg Rd. Sidewalk (Garners Ferry Rd to Semmes Rd)	11	2019 Construction
3 Percival Rd Sidewalk (Forest Dr to Decker Blvd)	6	2020 construction
4 Polo Rd Sidewalk (Mallet Hill Rd to Alpine Rd)	8, 9, 10	Advertised for Construction
5 Clemson Rd Sidewalk (Two Notch Rd to Percival Rd)	9, 10	Available to construct
6 Harrison Rd Sidewalk (Two Notch Rd to Forest Dr)	3	Available to construct
7 Clemson Rd Sidewalk (Longtown Rd to Two Notch Rd)	7, 8, 9	Construction procurement
8 Atlas Rd Sidewalk (Fountain Lake Way to Garners Ferry Rd)	11	Construction procurement
9 Prospect Rd Sidewalk (Wilmot Ave to Yale St)	5	Deferred by Council based on public input.
10 Shandon St Sidewalk (Rosewood Dr to Heyward St)	5	Deferred by Council based on public input.
11 Shandon St Sidewalk (Wilmot Ave to Wheat St)	5	Deferred by Council based on public input.
12 Bluff Rd Sidewalk (Rosewood Dr to Beltline Blvd)	10	In Design. Construct with Widening.
13 Broad River Rd Sidewalk (Royal Tower Rd to Woodrow St)	1	In Design. Construct with Widening.
14 Lower Richland Sidewalk (Rabbit Run Rd to Garners Ferry Rd)	11	In Design. Construct with Widening.
15 Polo Rd Sidewalk (Two Notch Rd to Mallet Hill Rd)	8, 9, 10	In Design. Construct with Widening.
16 Sunset Dr Sidewalk (Elmhurst Rd to River Dr)	4	Design underway. 2020 Construction.
17 Magnolia St Sidewalk (Two Notch Rd to Pinehurst Rd)	3	In Construction. 2019 completion.
18 School House Rd Sidewalk (Two Notch Rd to Ervin St)	3	In Construction. 2019 completion.
19 Koon Rd Sidewalk (Malinda Rd to Farmview St)	3	Project Complete
20 Assembly St Sidewalk (Whaley St to Beltline Blvd)	5, 10	Planning (pending approval)
21 Broad River Rd Sidewalk (Harbison Blvd to Bush River Rd)	2, 4, 5	Planning (pending approval)
22 Broad River/LMB Sidewalk (I-26 to Harbison Blvd)	2	Planning (pending approval)
23 Fort Jackson Blvd Sidewalk (Wildcat Rd to I-77)	6	Planning (pending approval)
24 Huger St Sidewalk (Blossom St to Gervais St)	5	Planning (pending approval)
25 Two Notch Rd Sidewalk (Alpine Rd to Spears Creek Church)	3, 7, 8, 9	Planning (pending approval)
26 Blossom St. Sidewalk (Williams St to Huger St)	5	Project Complete
27 Blythewood Rd Sidewalk (I-77 to Main St)	2	Project Complete
28 Bratton St Sidewalk (King St to Maple St)	5	Project Complete
29 Broad River Rd Sidewalk (Greystone Blvd to Broad River	4, 5	Project Complete
30 Calhoun St Sidewalk (Gadsden St to Wayne St)	4	Project Complete
31 Colonial Dr Sidewalk (Harden St to Academy St)	4	Project Complete
32 Columbiana Dr Sidewalk (Lex. Co. Line to Lake Murray Blvd)	2	Project Complete
33 Franklin St Sidewalk (Sumter St. to Bull St)	4	Project Complete
34 Gervais St. Sidewalk (Gist St. to 450' w Gist)	5	Project Complete
35 Gervais St. Sidewalk (Gist St. to Huger St.)	5	Project Complete
36 Grand St Sidewalk (Shealy St to Hydrick St)	4	Project Complete
37 Jefferson St Sidewalk (Sumter St. to Bull St)	4	Project Complete
38 Laurel St Sidewalk (Gadsden St to Pulaski St)	4, 5	Project Complete
39 Lincoln St Sidewalk (Heyward St to Whaley St)	5	Project Complete



Name	District(s)	Status
40 Lyon St Sidewalk (Gervais St. to Washington St)	5	Project Complete
41 Maple St Sidewalk (Kirby St to Gervais St)	6	Project Complete
42 Mildred Ave Sidewalk (Westwood Ave to Duke Ave)	4	Project Complete
43 Pelham Dr Sidewalk (Gills Creek Pkwy to Garners Ferry Rd)	6	Project Complete
44 Pinehurst Rd Sidewalk (Harrison Rd to Forest Dr)	3	Project Complete
45 Royster St Sidewalk (Mitchell St to Superior St)	10	Project Complete
46 Senate St Sidewalk (Gladden St to King St)	5, 6	Project Complete
47 Superior St Sidewalk (Whaley St to Airport Blvd)	5,10	Project Complete
48 Tryon St Sidewalk (Catawba Ave to Heyward St)	5	Project Complete
49 Veterans Rd Sidewalk (Garners Ferry Rd to Wormwood Dr)	11	Project Complete
50 Veterans Rd Sidewalk (Coachmaker Rd to Coatsdale Rd)	6, 11	Project Complete
51 Wayne St Sidewalk (Calhoun St to Laurel St)	4, 5	Project Complete
52 Wildwood Ave Sidewalk (Monticello Rd to Ridgewood Ave)	4	Project Complete
53 Wiley St Sidewalk (Superior St to Edisto Ave)	10	Project Complete
54 Windover St Sidewalk (Two Notch Rd to Belvedere Dr)	3	Project Complete
55 Broad River Rd Sidewalk (Lake Murray Blvd to Western Ln)	1	Unfunded in Referendum
56 Park St Sidewalk (Gervais St to Senate St)	5	Assigned to City



PROJECT: 187 SUNSET SIDEWALK (ELMHURST ROAD TO RIVER DRIVE) District(s): 04



SCHEDULE:

	2015	2016	2017	2018	2019	2020	2021	2022
Design								
Right of Way								
Utilities								
Construction								

FUNDING:

Phase	Referendum *2	2019 Q2 Estimate
Planning & Delivery		\$34,721.10
Design		\$346,155.83
Right of Way		\$82,613.00
Utilities		\$360,967.46
Construction	\$364,522.00	\$1,604,542.89
Total:	\$364,522.00	\$2,429,000.28

SCOPE: Project consists of a 5 ft. wide sidewalk along the north side of Sunset Dr. from River Dr. to Elmhurst Rd.

PHASE: Right of Way Phase

STATUS: Right-of-Way acquisition services are nearly complete. 95% Construction Plans were submitted to SCDOT on May 24, 2019. Awaiting SCDOT District Maintenance response regarding sanitary sewer outfall relocation.



PROJECT: 787 BIKEWAY PROGRAM - RESTRIPING

SCOPE: Restriping of Bikeways

Sub Projects	
Name	Comments
1 Alpine Rd Bike Lanes (Two Notch Rd to Percival Rd)	Included in project 146- Alpine Rd. Sidewalk
2 Beltline Blvd Bikeways (Forest Dr to Valley Rd)	Removed by SCDOT due to design restrictions.
3 Beltline Blvd Bikeways (Rosewood Dr to Devine St)	SCDOT to construction with future Resurfacing Project.
4 Beltline Blvd/Colonial Dr/Farrow Rd Bikeways (Harden St to Academy St)	Removed by SCDOT due to design restrictions.
5 Beltline Blvd/Devine St Bikeways (Rosewood Dr to Chateau Dr)	Combine with future SCDOT Resurfacing Project
5 Bellime Biva, Bevine St Bikeways (Nosewood Br to chateau Br)	SCDOT to construct.
6 Blossom St Bikeways (Assembly St to Sumter St)	Removed by SCDOT due to design restrictions.
7 Blossom St Bikeways (Huger St to Assembly St)	SCDOT to replace Blossom St. bridge over RR. SCDOT to
	construct.
8 Blythewood Rd Bikeways (Winnsboro Rd to Main St)	A segment is included as a part of project 273-
O Prood Divor Dd Dikoways (Duch Divor Dd to Croystone Dhyd)	Blythewood Rd. Widening
9 Broad River Rd Bikeways (Bush River Rd to Greystone Blvd)	Removed by SCDOT due to design restrictions.
10 Broad River Rd Bike Lanes (Greystone Blvd to Broad River Bridge)	Removed by SCDOT due to design restrictions.
11 Bull St Bikeways (Elmwood Ave to Victoria St)	Removed by SCDOT due to design restrictions.
12 Clemson Rd Bikeways (Brook Hollow Dr to Summit Pky)	Combine with future SCDOT Resurfacing Project.
	SCDOT to construct.
13 Clemson Rd Bikeways (Longtown Rd to Brook Hollow Dr)	Combine with future SCDOT Resurfacing Project. SCDOT to construct.
14 College St Bikeways (Lincoln St to Sumter St)	Funding provided to USC
15 Decker Blvd/Parklane Rd/Two Notch Rd Bikeways (Two Notch Rd to Percival Rd)	
16 Garners Ferry Rd Bikeways (Rosewood Dr to True St)	Removed by SCDOT due to design restrictions.
17 Huger St Bikeways (Blossom St to Gervais St)	Removed by SCDOT due to design restrictions.
18 Leesburg Rd Bikeways (Garners Ferry Rd to Semmes Rd)	SCDOT widening with bike lanes from Fairmont to
	Semmes. SCDOT to construct.
19 Lincoln St Bikeways (Blossom St to Lady St)	Removed by SCDOT due to design restrictions.
20 Main St Bikeways (Pendleton St to Whaley St)	Funding provided to USC
21 Oneil Ct Bikeways (Decker Blvd to Parklane Rd)	Completed by SCDOT.
22 Rosewood Dr Bikeways (Bluff Rd to Garners Ferry Rd)	Removed by SCDOT due to design restrictions.
23 Shop Rd Bikeways (Beltline Blvd to Pineview Dr)	Removed by SCDOT due to design restrictions.
24 Sumter St Bikeways (Washington St to Senate St)	Removed by SCDOT due to design restrictions.
25 Whaley St Bike Lanes (Lincoln St to Pickens St)	Restripe from Main to Pickens.

STATUS: Bikeway restriping projects include two roads that are parts of larger projects, four that were combined with SCDOT projects, three with funding given to USC, and 13 that were removed by the SCDOT for design restrictions. Restriping Two Notch Rd. from Fontaine Rd. to Head St. was completed by the SCDOT and is no longer reported by the PDT.



PROJECT: 785 BIKEWAY PROGRAM - ROAD DIETS

SCOPE: Road Diets are projects where a four-lane road is restriped to create a two-lane road with a center turn lane; and sharrows, where vehicle and bike traffic share the road when there is not enough room for a bike lane. Originally, this project had six identified roads, but two were removed due to safety concerns and coordination with USC's bikeway planning program.

Sub Projects		
Name	District(s)	Comments
1 Calhoun St Bikeways (Wayne St to Harden St)	04	Deferred at 3/19/2019 Council Meeting
2 Columbiana Dr Bikeways (Lake Murray Blvd to Lexington County Line)	02	Removed from Program due to SCDOT design restrictions
3 Hampton St Bikeways (Pickens St to Harden St)	04	Deferred at 3/19/2019 Council Meeting
4 Pendleton St Bikeways (Lincoln St to Marion St)	04, 05	Funding provided to USC
5 Pickens St Bikeways (Washington St to Rosewood Dr)	04, 05	
6 Pickens St/Washington St/Wayne St Bikeways (Hampton St (west) to Hampton St (east))	04, 05	

STATUS: Pending direction from Richland County.



PROJECT: 784 BIKEWAY PROGRAM - SIGNS AND SHARROWS

SCOPE: The Signs and Sharrows projects provide signs and sharrow markings and are coordinated with the City of Columbia and the SCDOT.

Sub Projects		
Name	District(s)	Status
1 Bonham/ Devereaux/ Heathwood/ Kilbourne/ Rickenbaker/ Sweetbriar	05, 06	Design Phase
Bikeways (Blossom to Fort Jackson)		
2 Bull St/Henderson St/Rice St Bikeways (Wheat St to Heyward St)	05	Design Phase
3 Catawba St Bikeways (Sumter St to Lincoln St)	05	Design Phase
4 Catawba St./Lincoln St./Heyward St./Tryon St./Williams St. Bikeways (Catawba St to Blossom St)	05	Design Phase
5 Chester St/Elmwood Ave/Wayne St Bikeways (Hampton St to Park St)	04	Design Phase
6 Clement Rd/Duke Ave/River Dr Bikeways (Main St to Monticello Rd)	04	Design Phase
7 College St/Laurens St/Oak St/Taylor St Bikeways (Greene St to Elmwood Ave)	05	Design Phase
8 Craig Rd Bikeways (Harrison Rd to Covenant Rd)	03	Design Phase
9 Edgefield St/Park St Bikeways (Calhoun St to River Dr)	04	Design Phase
10 Elmwood Ave Bikeways (Wayne St to Proposed Greenway Connector)	04, 05	Design Phase
11 Gervais St Bikeways (450' west of Gist St to Gist St)	05	Design Phase
12 Gervais St Bikeways (Gist St to Huger St)	05	Design Phase
13 Gervais St Bikeways (Park St to Millwood Ave)	04, 05	Design Phase
14 Gervais/ Gladden/ Hagood/ Page/ Senate/ Trenholm/ Webster Bikeways	05, 06	Design Phase
(Millwood Ave to Beltline Blvd)		
15 Greene St Bikeways (Assembly St to Bull St)	04, 05	Design Phase
16 Greene St Bikeways (Bull St to Saluda Ave)	04, 05	Design Phase
17 Harden St Bikeways (Devine St to Rosewood Dr)	05	Design Phase
18 Heyward St/Marion St/Superior St Bikeways (Whaley St to Wiley St)	05, 10	Design Phase
19 Holt Dr/Superior St Bikeways (Wiley St to Airport Blvd)	05, 10	Design Phase
20 Huger St/Lady St/Park St Bikeways (Gervais St east to Gervais St west)	05	Design Phase
21 Main St Bikeways (Calhoun St to Elmwood Ave)	04	Design Phase
22 Ott Rd Bikeways (Jim Hamilton Blvd to Blossom St)	05, 10	Design Phase
23 Saluda Ave Bikeways (Wheat St to Greene St)	05	Design Phase
24 Senate St Bikeways (Sumter St to Laurens St)	04, 05	Design Phase
25 Sumter St Bikeways (Blossom St to Wheat St)	05	Design Phase
26 Whaley St Bikeways (Lincoln St to Church St)	05	Design Phase

STATUS: The Signs and Sharrows Projects are in design. The review of the draft maintenance agreements by Richland County Legal Department began April 5, 2019. Coordination continues with City of Columbia and SCDOT. PDT staff have prepared the Project Manual for construction advertisement.



PROJECT: 786 BIKEWAY PROGRAM -SHARED USE PATHS

SCOPE: Shared Use Paths are paths over 5 feet wide used for bicyclists and pedestrians. Eight projects were identified in the 2012 Referendum.

Sub Projects		
Name	District(s)	Comments
1 Assembly St Bikeways (Blossom St to Rosewood Dr)	10	A concept report has been prepared.
2 Assembly St Bikeways (Blossom St to Rosewood Dr)	05, 10	A concept report has been prepared.
3 Broad River Rd Bikeways (Harbison Blvd to Bush River Rd)	02, 04, 05	
4 Broad River Rd/Lake Murray Blvd Bikeways (I-26 to Harbison Blvd)	02	
5 Clemson Rd Bikeways (Summit Pky to Percival Rd)	08, 09, 10	A segment is included in project 276 - Clemson Rd. Widening
6 Colonial Dr Bikeways (Bull St to Slighs Ave)	04	
7 Dutchman Blvd Bikeways (Broad River Rd to Lake Murray Blvd)	02	Removed due to development since 2012 Referendum
8 Polo Rd Bikeways (Two Notch Rd to 640' south of Mallet Hill Rd)	08, 09, 10	Included in project 282 - Polo Rd. Widening
9 Two Notch Rd Bikeways (Alpine Rd to Spears Creek Church Rd)	03, 07, 08, 09	

STATUS: Pending direction from Richland County.



PROJECT: 767 PEDESTRIAN IMPROVEMENT PROJECTS



SCOPE: The following improvements are proposed to be made to these intersections: (1) Installation of ADA compliant handicap ramps where none currently exist and replacement of existing handicap ramps which are in a state of disrepair and/or do not meet standards; (2) Installation of pedestrian signal appurtenances with push buttons; (3) Installation or replacement of detectable warning surfaces; and (4) Installation or replacement of crosswalks.

SCHEDULE:

	2016	2017	2018	2019
Design				
Utilities				
Construction				

FUNDING:

Phase	Referendum *2	2019 Q2 Estimate
Planning & Delivery		\$57,655.76
Design		\$38,282.87
Right of Way		
Utilities		\$36,054.82
Construction	\$1,607,112.00	\$1,004,086.64
Total:	\$1,607,112.00	\$1,136,080.09

Sub Projects	District(s)	Status
1 Assembly St and Calhoun St Pedestrian Improvements	04	Construction Complete
2 Assembly St and Gervais St Pedestrian Improvements	04, 05	Construction Complete
3 Assembly St and Laurel St Pedestrian Improvements	04	Construction Complete
4 Assembly St and Washington St Pedestrian Improvements	04, 05	Construction Complete
5 Blossom St and Saluda Ave Pedestrian Improvements	05	Construction Complete
6 Elmwood Ave and Park St Pedestrian Improvements	04	Construction Complete
7 Main St and Calhoun St Pedestrian Improvements	04	Construction Complete
8 Rosewood Dr and Beltline Blvd Pedestrian Improvements	05, 06	Construction Complete
9 Rosewood Dr and Harden St Pedestrian Improvements	05	Construction Complete
10 Rosewood Dr and Holly St Pedestrian Improvements	05	Construction Complete
11 Rosewood Dr and Marion St Pedestrian Improvements	05, 10	Construction Complete
12 Rosewood Dr and Ott Rd Pedestrian Improvements	05	Construction Complete
13 Rosewood Dr and Pickens St Pedestrian Improvements	05, 10	Construction Complete
14 Two Notch Rd and Brickyard Rd Pedestrian Improvements	08, 09	Construction Complete
15 Two Notch Rd and Maingate Dr/Windsor Lake Blvd Pedestrian Improvements	03	Construction Complete
16 Two Notch Rd and Sparkleberry Ln Pedestrian Improvements	09	Construction Complete

STATUS: Construction of the project is complete and final inspection will be scheduled upon completion of the South Carolina Department of Transportation (SCDOT) inspection of the electrical cabinets.



PROJECT: 588 DIRT ROAD PAVING PACKAGE "G"



SCHEDULE:

	2018	2019	2020
Construction			

FUNDING:

Phase	Referendum *2019 Q2 Est	imate
Planning & Delivery	\$80,0	00.00
Utilities	\$53,3	72.60
Construction	\$782,4	82.34
Total:	\$0.00 \$915,8	54.94

Note: The referendum designated \$45M to the Dirt Roads Program.

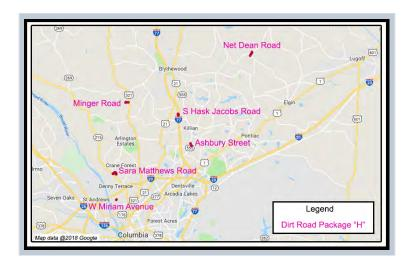
SCOPE: The work consists of complete sitework and traffic control including, but not limited to: clearing and grubbing, demolition, unclassified excavation, borrow excavation, sub-base, earth base and aggregate base courses, hot mix asphalt, pavement markings, signage, storm drainage piping and structures, grassing and erosion control measures located within Richland County.

Sub Projects	District(s)	Status
1 Della Mae Court	02	Construction Complete
2 La Brew Drive	02	Construction Complete
3 London Avenue	02	Construction Phase

STATUS: Construction of the overall project is 80% complete. La Brew Drive and Della Mae Drive are complete. The revised completion date is October 31, 2019.



PROJECT: 719 DIRT ROAD PAVING PACKAGE "H"



SCHEDULE:

	2018	2019	2020
Construction			

FUNDING:

Phase	Referendum *2019 Q2 Estir	nate
Planning & Delivery	\$180,00	00.00
Utilities	\$154,10	8.71
Construction	\$1,784,18	3.35
Total:	\$0.00 \$2,118,29	2.06

Note: The referendum designated \$45M to the Dirt Roads Program.

SCOPE: The work consists of complete sitework and traffic control including, but not limited to: clearing and grubbing, demolition, unclassified excavation, borrow excavation, sub-base, cement stabilized earth base, hot mix asphalt, pavement markings, signage, storm drainage piping and structures, grassing and erosion control measures located within Richland County.

Sub Projects	District(s)	Status
1 Minger Road	02	Construction Complete
2 W Miriam Avenue	04	Construction Complete
3 S Hask Jacobs Road	07	Construction Complete
4 Net Dean Road	02	Construction Phase

STATUS: Construction of the overall project is approximately 80% complete. The contractor has completed the paving work on W. Miriam Avenue, S. Hask Jacobs and Minger Road. Construction continues on Net Dean Road.



PROJECT: 747 DIRT ROAD PAVING PACKAGE "I"



SCHEDULE:

	2019	2020	2021
Construction			

FUNDING:

Phase	Referendum *2019 Q2 Estimat
Planning & Delivery	\$95,281.1
Utilities	\$47,164.1
Construction	\$1,116,219.0
Total:	\$0.00 \$1,258,664.4

Note: The referendum designated \$45M to the Dirt Roads Program.

SCOPE: The work consists of complete sitework and traffic control including, but not limited to: clearing and grubbing, demolition, unclassified excavation, borrow excavation, sub-base, earth base and aggregate base courses, hot mix asphalt, pavement markings, signage, storm drainage piping and structures, grassing and erosion control measures located within Richland County.

Sub Projects	District(s)	Status
1 Amick Dr	01	Construction Complete
2 Cadia Dr	03	Construction Phase
3 Julian Addy Cir	01	Construction Complete
4 Howard Coogler Rd	01	Construction Complete
5 Manus Rd	01	Construction Complete
6 Meadow Ln	11	Construction Phase
7 SE Sedgewood Rd	11	Construction Complete

STATUS: Construction on Howard Coogler Road, Julian Addy Circle, SE Sedgewood Road, Manus Road, and Amick Drive is complete. Work has begun on Cadia Drive and Meadow Lane.



PROJECT: 771 DIRT ROAD PAVING PACKAGE "J"



SCHEDULE:

	2019	2020	2021
Construction			

FUNDING:

Phase	Referendum *	2019 Q2 Estimate
Planning & Delivery		\$2,750.00
Utilities		\$49,988.00
Construction		\$995,929.89
Total:	\$0.00	\$1,048,667.89

Note: The referendum designated \$45M to the Dirt Roads Program.

SCOPE: The work consists of complete sitework and traffic control including, but not limited to: clearing and grubbing, demolition, unclassified excavation, borrow excavation, sub-base, earth base and aggregate base courses, hot mix asphalt, pavement markings, signage, storm drainage piping and structures, grassing and erosion control measures located within Richland County

Sub Projects	District(s)	Status
1 Ehrlich St	10	Construction Phase
2 Hall St	03	Construction Complete
3 Haven Cir	01	Construction Phase
4 Mrs Mack's Rd	01	Construction Phase
5 Summer Haven Dr	01	Construction Phase
6 Youngs Chapel Church Rd	05	Construction Phase

STATUS: Construction of Hall Street is complete. Paving of Ehrlich Street and Youngs Chapel Church Road is underway.



PROJECT: 788 DIRT ROAD PAVING PACKAGE "K"



SCOPE: The work consists of complete sitework and traffic control including, but not limited to: clearing and grubbing, demolition, unclassified excavation, borrow excavation, sub-base, earth base and aggregate base courses, hot mix asphalt, pavement markings, signage, storm drainage piping and structures, grassing and erosion control measures located within Richland County.

Sub Projects	District(s)	Status
1 Robert James Rd	10	Construction Phase
2 Rocky Rd	11	Construction Phase
3 Barkley Rd	11	Construction Phase
4 South Dr	10	Construction Phase

STATUS: Project documents for Package K to be provided to Richland County in October 2019 to be advertised for construction.



PROJECT: 331 DIRT ROAD PAVING PROJECTS YEARS 1 & 2

SCOPE: The proposed scope recommends the paving of existing dirt roads maintained by Richland County, accomplished in priority order at a rate permitted by available funding. The associated work includes public involvement, field surveys, design, rights of way acquisitions, utility coordination and permitting.

Sub Projects	District(s)	Status
1 Ashbury Street	07	Planning Phase
2 Country Place Ln	10	Planning Phase
3 Dry Branch Way	10	Planning Phase
4 Entzminger Rd	02	Planning Phase
5 Goodwin Way	10	Right of Way Phase
6 Grant Rd	11	Design Phase
7 Jackson Rd	10	Planning Phase
8 Ken Webber Rd	01	Planning Phase
9 Lacaya Rd	02	Planning Phase
10 Larger St	07	Planning Phase
11 Nathan Ridge Ln	10	Planning Phase
12 Old Palmetto Cir	10	Planning Phase
13 Ollie Dailey Rd	01	Planning Phase
14 Ravenbrook Rd	10	Right of Way Phase
15 Robert McKenzie Rd	10	Planning Phase
16 Rockerfella Ln	07	Planning Phase
17 Sandhill Estates Rd	10	Planning Phase
18 Sassafras Rd	07	Planning Phase
19 Smith Myers Rd	10	Planning Phase
20 Smithcreek Rd	10	Planning Phase
21 South Scott Rd	10	Planning Phase
22 Spring Creek Rd	10	Planning Phase
23 Taylor Arch Rd	10	Planning Phase
24 Twin Ponds Rd	02	Planning Phase
25 Sara Matthews Road	07	Planning Phase

STATUS: Design and Right-of-Way Acquisition services continue for the Years 1 & 2 Dirt Roads. Projects are moved to the construction stage in order of completion.



PROJECT: 417 DIRT ROAD PAVING PROJECTS YEARS 3 & 4

SCOPE: The proposed scope recommends the paving of existing dirt roads maintained by Richland County, accomplished in priority order at a rate permitted by available funding. The associated work includes public involvement, field surveys, design, rights of way acquisitions, utility coordination and permitting.

Sub Projects	District(s)	Status
1 Bow String Rd	09	Right of Way Phase
2 Cornell Adams Run	11	Design Phase
3 Davis Smith Rd	07	Design Phase
4 Dogwood Shores Ln	11	Design Phase
5 Faust St	03	Right of Way Phase
6 Governor Pond Rd	07	Design Phase
7 H L Clarkson Rd	10	Right of Way Phase
8 High Valley Trl	07	Right of Way Phase
9 Lake Dogwood Cir S	11	Design Phase
10 Maggie Hipp Rd	02	Design Phase
11 Melton Rd	09	Right of Way Phase
12 Mt Pilgrim Church Rd	07	Design Phase
13 Rosa Dowdy Ln	10	Right of Way Phase
14 Sam Dubard Rd	07	Right of Way Phase
15 Sandy St	09	Right of Way Phase
16 Snow Rd	07	Right of Way Phase
17 Stone House Rd	01	Design Phase
18 Tall Oaks Dr	01	Design Phase
19 Vallenga Rd	09	Right of Way Phase
20 Wessinger Ln	07	Right of Way Phase
21 Wider Rd	11	Design Phase
22 Wilson McCoy Rd	10	Design Phase

STATUS: Design and Right-of-Way Acquisition services continue for the Years 3 & 4 Dirt Roads. Projects are moved to the construction stage in order of completion.



PROJECT: 765 RESURFACING PACKAGE "P"

SCOPE: Scope includes concrete pavement patching, cleaning and resealing of joints, and routing, cleaning and sealing of random cracks in pavements of approximately 3.05 miles of roadway (24 roads) and the milling, full depth patching, and/or resurfacing of approximately 9.4 miles of asphalt roadway (57 roads).

STATUS: Construction of the overall project is approximately 30% complete. The contractor has performed concrete patching in Friarsgate Subdivision and HMA full depth patching on various roads in the Irmo area.

SCHEDULE:	2018	2019	2020
Construction			

FUNDING:	*2019 Q2 Estimate
Planning & Delivery	\$380,000.00
Construction	\$3,797,754.97
Total:	\$4,177,754.97

Note: The referendum designated \$40M for the Resurfacing Program. The CTC added an additional \$2.2M.

Sub Projects	District(s)	Status	Sub Projects	District(s)	Status
1 W Ashford Court	01	Construction Complete	42 Brook Hollow Drive	08	Construction Phase
2 Billsdale Court	01	Construction Phase	43 Carolee Court	01	Construction Phase
3 Billsdale Road	01	Construction Phase	44 Cavendish Court	01	Construction Phase
4 Bradford Lane	09	Construction Phase	45 Clouser Drive	01	Construction Phase
5 Chadford Road	01	Construction Phase	46 Craven Arms Court	01	Construction Phase
6 Crossthorn Road	01	Construction Phase	47 Evelyn Court	02	Construction Phase
7 Dowgate Hill Court	08	Construction Phase	48 Exton Shore Drive	11	Construction Phase
8 Falmouth Rise Road	08	Construction Phase	49 Falbrook Court	01	Construction Phase
9 Hampstead Court	08	Construction Phase	50 Fincastle Avenue	10	Construction Phase
10 Ixworth Green	08	Construction Phase	51 Garland Street	10	Construction Phase
11 Lambeth Walk	08	Construction Phase	52 Gidding Court	01	Construction Phase
12 Lyne Cove Court	01	Construction Phase	53 Gowham Court	01	Construction Phase
13 Newgate End	08	Construction Phase	54 Grantham Circle	01	Construction Phase
14 Oak Hampton Road	01	Construction Phase	55 Grayside Road	01	Construction Phase
15 Polo Ridge Circle	08, 09	Construction Phase	56 Grey Oak Lane	02	Construction Phase
16 Rainsborough Way	08	Construction Phase	57 Greys Court	11	Construction Phase
17 Ramsbury Court	01	Construction Phase	58 Hawks Ridge Lane	01	Construction Phase
18 South Brick Road	08	Construction Phase	59 Jadetree Court	11	Construction Phase
19 Trinity Three Circle	01	Construction Phase	60 Key Road	10	Construction Phase
20 Trinity Three Court	01	Construction Phase	61 Kristyben Court	01	Construction Phase
21 Trinity Three Road	01	Construction Phase	62 Lely Court	01	Construction Phase
22 Upton Grey Court	01	Construction Phase	63 Maid Lynn Court	01	Construction Phase
23 Upton Grey Road	01	Construction Phase	64 North Palace Court	02	Construction Phase
24 Wells Garden Court	01	Construction Phase	65 Oak Knoll Drive	02	Construction Phase
25 Westport Drive	09	Construction Phase	66 Oakleaf Circle	02	Construction Phase
26 Anna B Lane	01	Construction Phase	67 Old Garners Ferry Road	11	Construction Phase
27 Arborgate Court	02	Construction Phase	68 Old Tree Court	02	Construction Phase
28 Arborland Court	02	Construction Phase	69 Padgett Woods Blvd	11	Construction Phase
29 Ashleys Place	11	Construction Phase	70 Penningail Court	01	Construction Phase
30 Azalea Circle	02	Construction Phase	71 Raintree Drive	01	Construction Phase
31 Ballentine Point Road	01	Construction Phase	72 Ramblewood Drive	11	Construction Phase
32 Battery Road	01	Construction Phase	73 Regents Court	11	Construction Phase
33 Bedford Way	11	Construction Phase	74 Ridgetop Court	09	Construction Phase
34 Bent Oak Court	07	Construction Phase	75 Riverwalk Court	02	Construction Phase
35 Berkeley Forest Court	11	Construction Phase	76 Southhampton Drive	01	Construction Phase
36 Birchbark Court	08	Construction Phase	77 Spring Hope Road	10	Construction Phase
37 Blackburn Road East	01	Construction Phase	78 Sugar Pine Court	09	Construction Phase
38 Blue Bird Trail	01	Construction Phase	79 Sutton Way	01	Construction Phase
39 Bonbon Lane	07	Construction Phase	80 Warly Court	07	Construction Phase
40 Boulters Lock Road	01	Construction Phase	81 Wheatstone	08	Construction Phase
41 Bronlow Drive	01	Construction Phase			



PROJECT: 770 RESURFACING PACKAGE "Q"



SCOPE: Milling, full depth patching, and/or resurfacing of approximately 16.74 miles of roadway located within Richland County.

STATUS: Richland County signed and executed the construction contract the week of September 23, 2019. The pre-construction conference will be held on October 3, 2019. Notice-to-Proceed with construction will be issued following the conference. Construction is scheduled to be completed in December of 2020 with an interim completion of Decker Blvd by December 31, 2019.

SCHEDULE:

	2019	2020	2021
Construction			

FUNDING:	*2019 Q2 Estimate
P&D	\$322,387.45
Design	\$375,000.00
Construction	\$5,035,908.63
Total:	\$5,733,296.08

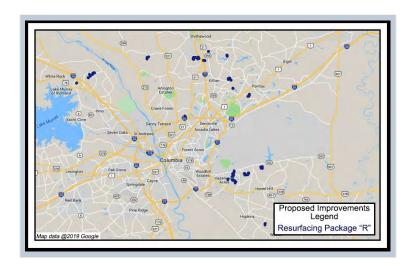
^{*} Note: Funding includes \$813,740.93 in CTC Resurfacing funds for the paving of Decker Boulevard.

Sub Projects	District(s)	Status
1 Almeda Drive	08	Construction Phase
2 Ashley Brook Court	08	Construction Phase
3 Ashley Crest Drive	07	Construction Phase
4 Athena Drive	08	Construction Phase
5 Bombing Range Road	09	Construction Phase
6 Bradbury Drive	07	Construction Phase
7 Brickingham Way	08	Construction Phase
8 Briercliff Drive	07	Construction Phase
9 Carriage House Road	08	Construction Phase
10 Centeridge Drive	10	Construction Phase
11 Clover Bay Drive	07	Construction Phase
12 Cokesbury Drive	03	Construction Phase
13 Columbia Club Drive E	09	Construction Phase
14 Decker Boulevard	08	Construction Phase
15 Decker Park Road	08	Construction Phase
16 Foxfield Lane	09	Construction Phase
17 Glen Green Drive	07	Construction Phase
18 Glenshire Drive	07	Construction Phase
19 Hillvale Court	07	Construction Phase
20 Hillvale Drive	07	Construction Phase
21 Holly Ridge Court	07	Construction Phase
22 Holly Ridge Lane	07	Construction Phase
23 Humble Drive	08	Construction Phase
24 Huntcliff Court	09	Construction Phase
25 Longtown Road W	07, 09	Construction Phase
26 Lost Tree Drive	08	Construction Phase

paving of beeker bodievara.			
Sub Projects	District(s)	Status	
27 Meadowlake Court	07	Construction	Phase
28 N Chateau Drive	08	Construction	Phase
29 Norse Way	09	Construction	Phase
30 Oakmist Way	02	Construction	Phase
31 Old Iron Road	10	Construction	Phase
32 Olde Springs Road	07	Construction	Phase
33 Petworth Court	07	Construction	Phase
34 Petworth Drive	07	Construction	Phase
35 Rockwood Road	11	Construction	Phase
36 Rosewood Drive	10	Construction	Phase
37 S Brighton Road	10	Construction	Phase
38 Savannah Drive	07	Construction	Phase
39 Shallow Brook Drive	09	Construction	Phase
40 Shallow Pond Road	08	Construction	Phase
41 Siegfried Lane	09	Construction	Phase
42 Sommerset Drive	08	Construction	Phase
43 Springsdans Lane	09	Construction	Phase
44 Sprott Street	03	Construction	Phase
45 Stafford Road	10	Construction	Phase
46 Summer Vale Court	07	Construction	Phase
47 Tea Olive Road	09	Construction	Phase
48 Viking Drive	09	Construction	Phase
49 Wales Road	03	Construction	Phase
50 Watson Way	09	Construction	Phase
51 Whitehurst Way	07	Construction	Phase
52 Woodlands Village Court	09	Construction	Phase



PROJECT: 783 RESURFACING PACKAGE "R"



SCOPE: Milling, full depth patching, and/or resurfacing of approximately 12.02 miles of roadway located within Richland County.

Sub Projects	District(s)	Status
1 Ashleys Place	11	Construction Phase
2 Averill Lane	01	Construction Phase
3 Bedford Way	11	Construction Phase
4 Belk Court	02	Construction Phase
5 Bent Oak Court	07	Construction Phase
6 Berkeley Forest Court	11	Construction Phase
7 Berkeley Forest Drive	11	Construction Phase
8 Bronlow Drive	01	Construction Phase
9 Bucktail Way	01	Construction Phase
10 Candlewood Drive	11	Construction Phase
11 Cardington Drive	11	Construction Phase
12 Carolina Pines Drive	02	Construction Phase
13 Exton Shore Drive	11	Construction Phase
14 Falbrook Court	01	Construction Phase
15 Flowerwood Drive	11	Construction Phase
16 Greys Court	11	Construction Phase
17 Jadetree Court	11	Construction Phase
18 Kildare Drive	11	Construction Phase
19 Mountainbrook Drive	11	Construction Phase
20 Muirfield Court W	09	Construction Phase
21 N Royal Tower Drive	01	Construction Phase
22 Northpoint Boulevard	02	Construction Phase
23 Oak Knoll Drive	02	Construction Phase
24 Osbourne Lane	01	Construction Phase

Sub Projects	District(s)	Status
25 Padgett Woods	11	Construction Phase
Boulevard		
26 Pear Tree Circle	11	Construction Phase
27 Prince Charles Court	11	Construction Phase
28 Radcot Court	08	Construction Phase
29 Ragsdale Drive	11	Construction Phase
30 Raintree Court	11	Construction Phase
31 Raintree Lane	11	Construction Phase
32 Ramblewood Drive	11	Construction Phase
33 Redington Way	01	Construction Phase
34 Regents Court	11	Construction Phase
35 Salusbury Lane	08	Construction Phase
36 Spring Hope Road	10	Construction Phase
37 Staffwood Court	01	Construction Phase
38 Staffwood Drive	01	Construction Phase
39 Stonemede Drive	01	Construction Phase
40 Ventura Court	08	Construction Phase
41 W Royal Tower Drive	01	Construction Phase
42 Winding Creek Lane	08	Construction Phase
43 Woodhouse Court	01	Construction Phase
44 Woodlands West	09	Construction Phase
45 Wyncliff Court	01	Construction Phase

STATUS: The PDT prepared the final bid documentation and provided to the County on May 8, 2019. Advertisement for construction is awaiting County staff action.



PROJECT: 658 TRANSPORTATION IMPROVEMENT CONTRACT 1



SCOPE: The Transportation Improvement Contract 1 includes Resurfacing, Dirt Road Paving and Sidewalk projects. Resurfacing scope: milling, full depth cement stabilization, and/or resurfacing of 21 roads. Sidewalk scope: installation of a 5-foot-wide concrete sidewalk along Capers Avenue. Dirt Roads scope: asphalt paving of 16 dirt roads.

STATUS: All planned work was substantially completed on February 14, 2019. The County is reviewing a change order for additional work on West Ashford Way and Cooper Road.

SCHEDULE:

	2017	2018	2019
Construction			

FUNDING:

Phase	Referendum *2019 Q2 Estima	te
Planning & Delivery	\$440,000.0	00
Utilities	\$130,000.0	00
Construction	\$6,679,245.3	33
Total:	\$0.00 \$7,249,245.3	33

Note: Referendum included \$40M for Resurfacing Program, \$45M for Dirt Road Program, and \$95K for Capers Sidewalk. An additional \$2.2M was added to Resurfacing Program from CTC funds.

Sub Projects	District	Status	Sub Projects	District	Status
1 Capers Ave Sidewalk (S. Ravenel to	05	Construction Complete	20 Beatty Downs Road Resurfacing	02	Construction Complete
S. Ott) (previously Royster St)			21 Bentwood Court Resurfacing	09	Construction Complete
2 Cedar Lake Road Resurfacing	07	Construction Complete	22 Calico Circle Resurfacing	02	Construction Complete
3 Montreat Court Resurfacing	11	Construction Complete	23 Calico Lane Resurfacing	02	Construction Complete
4 Amenity Ct Dirt Road Paving	01	Construction Complete	24 Frontier Road Resurfacing	02	Construction Complete
5 Archer Ave Dirt Road Paving	09	Construction Complete	25 Gatlin Court Resurfacing	11	Construction Complete
6 Cabin Cove Rd Dirt Road Paving	01	Construction Complete	26 Gatlin Drive Resurfacing	11	Construction Complete
7 Deloach Dr Dirt Road Paving	11	Construction Complete	27 Harwood Drive Resurfacing	11	Construction Complete
8 Hattie Rd Dirt Road Paving	07	Construction Complete	28 Hickory Ridge Drive Resurfacing	10	Construction Complete
9 Jeter St Dirt Road Paving	07	Construction Complete	29 Irish Court Resurfacing	07	Construction Complete
10 Miller Rd Dirt Road Paving	01	Construction Complete	30 Old Well Road Resurfacing	01	Construction Complete
11 Nassau Dr Dirt Road Paving	09	Construction Complete	31 Padgett Road Resurfacing	11	Construction Complete
12 Normandy Rd Dirt Road Paving	05	Construction Complete	32 Parkingson Drive Resurfacing	03	Construction Complete
13 Paul Rd Dirt Road Paving	02	Construction Complete	33 Powers Court Resurfacing	11	Construction Complete
14 Pringle Rd Dirt Road Paving	11	Construction Complete	34 Sherry Court Resurfacing	03	Construction Complete
15 Shady Grove Church Rd Dirt Road	01	Construction Complete	35 Stoopwood Court Resurfacing	02	Construction Complete
16 Tuck Ct Dirt Road Paving	09	Construction Complete	36 Summit Parkway Resurfacing	08	Construction Complete
17 Tucker Town Ct Dirt Road Paving	10	Construction Complete	37 W Ashford Way Resurfacing	01	Construction Complete
18 Westchester Ave Dirt Road Paving	09	Construction Complete			
19 Arborgate Circle Resurfacing	02	Construction Complete			



COMPLETED PROJECTS

Wider	ning	Project	Length	District	Referendum	¹ Expended	² Substantial
		Count	(miles)	21041100		po	Completion
425	Bluff Rd Widening Phase 1	1	0.50	10	\$7,752,371.79	\$9,724,497.79	Aug-2017
	Widening Total	1	0.50		\$7,752,371.79	\$9,724,497.79	
Inters	Intersection		Length	District	Referendum	¹ Expended	² Substantial
		Count	(miles)				Completion
292	Broad River Rd. and Rushmore Rd. Intersection	1		02		\$1,196,893.20	Jul-2016
294	Clemson Rd. and Rhame Rd./North Springs Rd. Intersection	1		08, 09		\$3,852,225.29	Aug-2017
296	Farrow Rd. and Pisgah Church Rd. Intersection	1		07	\$3,600,000.00	\$2,068,722.09	Jul-2018
299	Kennerly Rd. and Coogler Rd./Steeple Ridge Rd. Intersection	1		01	\$1,900,000.00	\$2,598,628.78	Dec-2016
302	North Springs Rd. and Risdon Way Intersection	1		08, 09	\$1,800,000.00	\$1,883,942.69	Dec-2016
304	Summit Pkwy and Summit Ridge Dr Intersection	1		08, 09	\$500,000.00	\$1,407,818.76	Jul-2016
305	Wilson Blvd. and Killian Rd. Intersection	1		07	\$2,600,000.00	\$404.80	
306	Wilson Blvd. and Pisgah Church Rd. Intersection	1		07	\$3,600,000.00	\$404.81	
	Intersection Total	8	0		\$21,200,000.00		
Specia	al Company	Project	Length	District	Referendum	¹ Expended	² Substantial
		Count	(miles)				Completion
289	Riverbanks Zoo Transportation-Related Projects 1	1		05	\$4,000,000.00	\$3,345,525.21	Aug-2016
290	Shop Road Extension Phase 1	1	1.00	10	\$71,800,000.00	\$32,446,865.66	Jul-2019
	Special Total	2	1.00		\$75,800,000.00	\$35,792,390.87	
Neigh	borhood Improvement	Project	Length	District	Referendum	¹ Expended	² Substantial
		Count	(miles)				Completion
327	Candlewood Neighborhood Improvements	3			\$1,850,000.00	\$819,670.00	pending
759	Athena Drive Sidewalk (Harrington Dr. to Arcola Dr.)	1	0.06	08			
761	Green Springs Drive Sidewalk (Arcola Dr. to Seton Hall Dr.)	1	0.45	08			
762	Harrington Drive Sidewalk (North Springs Rd. to Athena Dr.	1	0.44	08			
	Neighborhood Improvement Total	3	0.95		\$1,850,000.00	\$819,670.00	
Innov	ista	Project Count	Length (miles)	District	Referendum	¹ Expended	² Substantial Completion
319	Innovista Transportation Related Projects 1 - Greene Street	1	0.70	05	\$18 200 000 00	\$17,897,970.34	•
	Phase 1		0.70	03	710,200,000.00	717,037,370.34	DCC 2010
	Innovista Total	1	0.70		\$18,200,000.00	\$17,897,970.34	



Green	ıway	Project Count	Length (miles)	District	Referendum	¹ Expended	² Substantial Completion
139	Lincoln Tunnel Greenway	1	0.60	04, 05	\$892,739.00	\$1,512,060.93	Jul-2016
	Greenway Total	1	0.60		\$892,739.00	\$1,512,060.93	
Sidew	ralk	Project Count	Length (miles)	District	Referendum	¹ Expended	² Substantial Completion
413	2015 Sidewalk Package "S1"	2	0.24		\$452,391.00	\$143,492.06	May-2016
194	Wildwood Ave Sidewalk (Monticello Rd to Ridgewood Ave)		0.14	04			
196	Windover St Sidewalk (Two Notch Rd to Belvedere Dr)		0.10	03			
414	2015 Sidewalk Package "S2"	2	0.14		\$284,038.00	\$194,348.71	Aug-2016
174	Maple St Sidewalk (Kirby St to Gervais St)		0.06	06			
175	Mildred Ave Sidewalk (Westwood Ave to Duke Ave)		0.08	04			
415	2015 Sidewalk Package "S3"	2	0.43		\$1,166,827.00	\$313,136.25	Jul-2017
160	Franklin St Sidewalk (Bull St to N. Main St)		0.30	04			
166	Jefferson St Sidewalk (Bull St to Marion St)		0.13	04			
441	2015 Sidewalk Package "S4"	1	0.16		\$280,896.00	\$97,372.71	Aug-2016
195	Wiley St Sidewalk (Superior St to Edisto Ave)		0.16	10			_
420	Previously Completed Sidewalk Projects	15	4.63		\$4,840,750.00		
148	Blossom St Sidewalk (Williams St to Huger St)		0.10	05			
149	Blythewood Rd Sidewalk (I-77 to Main St)		0.54	02			
151	Broad River Rd Sidewalk (Greystone Blvd to Broad River Bridge)		0.48	04, 05			
154	Calhoun St Sidewalk (Gadsden St to Wayne St)		0.10	04			
157	Colonial Dr Sidewalk (Harden St to Academy St)		0.37	04			
158	Columbiana Dr Sidewalk (Lexington County Line to Lake Murray Blvd)		0.98	02			
161	Gervais St Sidewalk (450' west of Gist St to Gist St)		0.05	05			
162	Gervais St Sidewalk (Gist St to Huger St)		0.19	05			
168	Laurel St Sidewalk (Gadsden St to Pulaski St)		0.20	04, 05			
170	Lincoln St Sidewalk (Heyward St to Whaley St)		0.11	05			
172	Lyon St Sidewalk (Gervais St to Washington St)		0.21	05			
179	Pinehurst Sidewalk (Harrison Road to Forest Drive)		0.70	03			
191	Veterans Sidewalk (Coachmaker Road to Coatsdale Road)		0.06	06, 11			
192	Veterans Sidewalk (Garners Ferry Rd to Wormwood Dr)		0.34	11			
193	Wayne St Sidewalk (Calhoun St to Laurel St)		0.20	04, 05			
442	Sidewalk Package "S5"	1	0.26	•	\$476,230.00	\$133,538.98	Mar-2017
184	Senate St Sidewalk (Gladden St to Kings St)		0.26	05, 06		•	



4,000							
718	Sidewalk Package "S7"	3	0.75		\$1,880,076.00	\$181,606.42	Nov-2018
150	Bratton St Sidewalk (King St to Fairview (previously to Maple))		0.15	05			
163	Grand St Sidewalk (Shealy St to Hydrick St)		0.46	04			
188	Marion St Sidewalk (Dreher to Crestwood - previously Heyward/Marion/Superior/Holt)		0.14	05, 10			
745	Sidewalk Package "S8"	2	0.16		\$701,220.00	\$113,209.52	Feb-2019
177	Pelham Dr Sidewalk (Gills Creek Parkway to Garners Ferry Rd)		0.09	06			
189	Tryon St Sidewalk (Catawba St to Heyward St)		0.07	05			
766	Sidewalk Package "S9"	1	0.33		\$92,891.00	\$193,406.14	Jul-2019
167	Koon Road Sidewalk (Malinda Road to Farmview Street)		0.33	03			
L82	Capers Ave Sidewalk (S. Ravenel to S. Ott)(previously Royster St)	1	0.11	05	\$95,357.00	\$58,038.81	Feb-2019
	Sidewalk Total	30	7.21		\$10,270,676.00	\$1,428,149.60	
Bikew	ay	Project Count	Length (miles)	District	Referendum	¹ Expended	² Substantial Completion
266	Two Notch Rd Bikeways (Head St to Albritton Rd - previously Beltline to Parklane)	1	3.50	03	\$2,435,039.00		
252	O'Neil Court Bikeway	1	1.35	03, 08	\$85,675.00		
21	Previously Completed Bikeway Projects	5	1.93		\$393,706.00		
206	Blossom St Bikeways (Williams St to Huger St)		0.10	05			
238	Greene St Bikeways (Assembly St to 350' west of Lincoln St)		0.27	05			
250	Main St Bikeways (Elmwood Ave to Sunset Dr)		1.20	04			
264	Trenholm Rd Bikeways (South of Dent Middle School to Decker Blvd)		0.17	03, 08			
270	Wheat St Bikeways (Sumter St to Assembly St)		0.19	05			
	Bikeway Total	7	6.78		\$2,914,420.00	\$0.00	
Pedes	trian Improvement	Project Count	Length (miles)	District	Referendum	¹ Expended	² Substantial Completion
106	Broad River Rd and Bush River Rd Pedestrian Improvements	1		04, 05	\$94,536.00		
.07	Devine St and Harden St/Santee Ave Pedestrian Improvements	1		05	\$94,536.00		
.08	Elmwood Ave and Bull St Pedestrian Improvements	1		04	\$94,536.00		
.10	Harden St and Gervais St Pedestrian Improvements	1		04, 05	\$94,536.00		
.11	Huger St and Blossom St Pedestrian Improvements	1		05	\$94,536.00		
.12	Huger St and Gervais St Pedestrian Improvements	1		05	\$94,536.00		
.13	Huger St and Greene St Pedestrian Improvements	1		05	\$94,536.00		
114	Huger St and Lady St Pedestrian Improvements	1		05	\$94,536.00		



117	Main St and Elmwood Ave Pedestrian Improvements	1		04	\$94,536.00		
122	Rosewood Dr and Kilbourne Rd Pedestrian Improvements	1		05, 06	\$94,536.00		
126	Two Notch Rd and Alpine Rd Pedestrian Improvements	1		03, 07	\$94,536.00		
128	Two Notch Rd and Decker Blvd/Parklane Rd Pedestrian	1		03	\$94,536.00		
767	Pedestrian Improvement Projects	16			\$1,512,576.00	\$580,894.52	Aug-2019
101	Assembly St and Calhoun St Pedestrian Improvements	1		04			
102	Assembly St and Gervais St Pedestrian Improvements	1		04, 05			
103	Assembly St and Laurel St Pedestrian Improvements	1		04			
104	Assembly St and Washington St Pedestrian Improvements	1		04, 05			
105	Blossom St and Saluda Ave Pedestrian Improvements	1		05			
109	Elmwood Ave and Park St Pedestrian Improvements	1		04			
116	Main St and Calhoun St Pedestrian Improvements	1		04			
119	Rosewood Dr and Beltline Blvd Pedestrian Improvements	1		05, 06			
120	Rosewood Dr and Harden St Pedestrian Improvements	1		05			
121	Rosewood Dr and Holly St Pedestrian Improvements	1		05			
123	Rosewood Dr and Marion St Pedestrian Improvements	1		05, 10			
124	Rosewood Dr and Ott Rd Pedestrian Improvements	1		05			
125	Rosewood Dr and Pickens St Pedestrian Improvements	1		05, 10			
127	Two Notch Rd and Brickyard Rd Pedestrian Improvements	1		08, 09			
129	Two Notch Rd and Maingate Dr/Windsor Lake Blvd Pedestrian	1		03			
130	Two Notch Rd and Sparkleberry Ln Pedestrian Improvements	1		09			
	Pedestrian Improvement Total	28	0		\$2,647,008.00	\$580,894.52	

Dirt Ro	pad	Project Count	Length (miles)	District	Referendum	¹ Expended	² Substantial Completion
317	2014 Dirt Road Paving Package "B"	10	2.51			\$1,192,901.01	Nov-2014
333	Ethels Avenue		0.20	07			
334	Harold Street		0.26	07			
335	India Street		0.25	07			
337	Peafowl Road		0.19	07			
336	Pilgrim Road		0.47	07			
338	Prestley Drive		0.24	07			
339	Tammy Drive		0.09	07			
340	Ted Street		0.17	07			
341	Townsend Street		0.04	07			



342	William Duffie Road		0.60	07		
316	2014 Dirt Road Paving Package "C"	12	1.68		\$1,380,537.72	Jan-2015
348	Annie Entzminger Court		0.13	02		
344	Cedar Grove Lane		0.30	01		
350	Cheek Street		0.07	09		
349	Christy Creek Court		0.15	11		
351	Clayton Street		0.14	09		
345	Cliff Anderson Road		0.05	02		
352	Griggs Street		0.07	09		
353	Polk Street		0.07	09		
354	Sarah Road		0.14	09		
343	Tiger Paw Lane		0.18	01		
347	Winterwood Court		0.25	02		
346	Zachary Lane		0.13	02		
312	2014 Dirt Road Paving Package "D"	3	1.22		\$999,637.05	Jan-2015
360	Boylston Road		0.34	07		
358	Dunes Point		0.08	09		
359	Overlook Drive		0.80	07, 09		
314	2014 Dirt Road Paving Package "E"	5	0.72		\$626,908.98	Jul-2015
432	Kirk Road		0.10	10		
361	Pleasant Grove Lane		0.14	10		
362	PR Webber Road		0.22	10		
363	Simon Weston Road		0.13	10		
364	Sumpter Road		0.13	10		
431	2015 Dirt Road Paving Package "F" (Jouster St.)	1	0.12		\$166,004.01	Jun-2016
795	Jouster St		0.12	09		
658	Transportation Improvement Contract 1	15	1.66		\$2,398,494.01	Feb-2019
659	Amenity Ct Dirt Road Paving		0.07	1		
660	Archer Ave Dirt Road Paving		0.38	9		
662	Cabin Cove Rd Dirt Road Paving		0.04	1		
664	Deloach Dr Dirt Road Paving		0.07	11		
665	Hattie Rd Dirt Road Paving		0.08	7		
666	Jeter St Dirt Road Paving		0.05	7		
667	Miller Rd Dirt Road Paving		0.04	1		



Resur	facing	Project	Length	District	Referendum	¹ Expended	² Substantial
	Dirt Road Total	57	9.62		\$0.00	\$8,424,046.51	
777	Hall St		0.03	03			
771	Dirt Road Paving Package "J"	1	0.03			\$51,947.28	pending
838	SE Sedgewood Rd		0.13	11			
807	Manus Rd		0.08	01			
789	Howard Coogler Rd		0.54	01			
704	Julian Addy Cir		0.10	01			
699	Amick Dr		0.04	01		•	. 3
719	Dirt Road Paving Package "I"	5	0.89			\$382,817.59	pending
853	S Hask Jacobs Road		0.15	07			
852	W Miriam Avenue		0.02	04			
668	Minger Road		0.30	02		•	. 3
719	Dirt Road Paving Package "H"	3	0.47			\$552,757.86	pending
849	La Brew Drive		0.06	02			
663	Della Mae Court		0.26	02		•	. 3
588	Dirt Road Paving Package "G"	2	0.32			\$672,041.00	pending
677	Westchester Ave Dirt Road Paving		0.21	9			
676	Tucker Town Ct Dirt Road Paving		0.06	10			
675	Tuck Ct Dirt Road Paving		0.23	9			
674	Shady Grove Church Rd Dirt Road Paving		0.08	1			
672	Pringle Rd Dirt Road Paving		0.08	11			
671	Paul Rd Dirt Road Paving		0.1	2			
670	Normandy Rd Dirt Road Paving		0.04	5			
669	Nassau Dr Dirt Road Paving		0.13	9			

Resurf	acing	Project Count	Length (miles)	District	Referendum	¹ Expended	² Substantial Completion
313	2014 Resurfacing Package "A"	14	4.83			\$1,379,767.10	Jun-2015
370	Brookview Lane		0.20	01			
377	Chelveston Drive		0.11	02			
368	Cheryse Court		0.16	01			
374	Concord Place Road		0.76	01			
376	Market Hall Court		0.08	01			
369	Murray Point Lane		0.14	01			
366	Muskrat Run		0.52	01			



367	Silver Fox Lane		0.64	01		
365	South Royal Tower Drive		0.27	01		
378	Southern Drive		0.18	10		
371	St. Albans Road		0.60	01		
372	St. Stephens East		0.05	01		
373	St. Stephens West		0.06	01		
375	Sweet Thorne Road		1.06	01		
315	2014 Resurfacing Package "B"	16	6.10		\$1,677,016.94	Jun-2015
389	American Italian Way		0.85	10		
384	Arcola Drive		0.56	08		
392	Beaver Dam Road		0.73	09		
386	Constable Lane		0.08	08		
382	Harrington Drive		0.44	08		
381	Harvest Hill Avenue		0.07	10		
387	Hibernia Street		0.07	08		
385	Inway Drive		0.43	08		
390	Quaker Road		0.24	10		
437	Roundtree Road		0.40	07		
391	Sagemont Drive		0.46	10		
383	Splendora Drive		0.13	08		
587	Valhalla Court		0.02	09		
379	Windmill Orchard Road		0.19	09		
380	Windridge Road		0.19	09		
388	Wotan Road		1.24	09		
320	2014 Resurfacing Package "C"	15	2.36		\$1,490,665.17	Dec-2015
407	Baker House Court		0.03	07		
401	Baker House Road		0.17	07		
404	Blakesmoor Road		0.17	07		
405	Calley Court		0.03	07		
398	Claey Court		0.02	07		
397	Finn Court		0.04	07		
395	Firebridge Road		0.21	07		
396	Gale River Road		0.14	07		
399	Great North Court		0.02	07		
394	Great North Road		0.71	07		
402	Halton Court		0.11	07		



_						
400	King Maker Court		0.06	07		
403	South Shields Road		0.20	07		
393	Trader Mill Road		0.43	07		
406	Tweed Court		0.02	07		
586	2016 Resurfacing Package "H"	125	23.41		\$6,650,809.28	Nov-2017
470	Abberton Court		0.04	07		
471	Ashbourne Road		0.17	01		
472	Baldur Court		0.10	09		
473	Beckton Court		0.07	07		
474	Brookwood Drive		0.40	10		
475	Business Park Boulevard		0.37	07		
476	Camino Court		0.08	10		
477	Cape Lookout Court		0.08	02		
478	Chanwood Court		0.27	11		
479	Chanwood Drive		0.44	11		
480	Charles Towne Court		0.36	11		
481	Chimneyridge Drive		0.17	10		
482	Chukker Hill Court		0.02	09		
483	Cockspur Road		0.22	01		
484	Columbia Ave		0.21	02		
485	Commerce Drive NE		0.24	03		
486	Corby Court		0.03	07		
487	Cowdray Park		0.20	09		
488	Craigwood Drive		0.42	09		
489	Cranley Court		0.02	07		
490	Cranley Road		0.25	07		
491	Creekfield Court		0.06	07		
492	Crown Point Court		0.12	02		
493	Denbeck Road		0.24	01		
494	Doncaster Drive		0.56	01		
495	Durham Creek Court		0.14	07		
496	Esther Circle		0.02	07		
497	Fairfield Park Road		0.09	07		
498	Finley Road		0.21	07		
499	Flagbury Road		0.06	01		
500	Fontaine Center Drive		0.30	03		



501	Foxwood Knl	0.08	09
502	Freya Court	0.03	09
503	Green Rose Road	0.12	07
504	Green Springs Circle	0.04	08
505	Green Springs Court	0.18	08
585	Greengate Court	0.02	03
586	Greengate Drive	0.31	03
506	Grinders Mill Road	0.25	07
507	Gristmill Court	0.09	07
508	Halling Court	0.04	09
509	Halling Drive	0.34	09
510	Hamilton Drive	0.36	07
511	Hexham Circle	0.17	01
512	Hurlingham Drive	0.16	09
513	Kelly Court	0.04	07
514	Lansing Circle	0.26	07
515	Lee Hills Drive	0.29	11
516	Leila Lane	0.11	07
517	Lindevon Lane	0.07	07
518	Locklier Road	0.17	07
590	Loki Court	0.05	09
519	Lowescroft Circle	0.15	01
587	Maingate Drive	0.25	03
520	Midgard Court	0.02	09
521	Millhouse Circle	0.02	07
522	Millhouse Court	0.16	07
523	Millstone Court	0.09	07
524	Millwood Court	0.08	11
525	Millwood Drive	0.62	11
526	Moss Field Court	0.03	07
527	Moss Field Road	0.23	07
528	Mountain Laurel Court	0.13	08
529	Mountain Laurel Lane.	0.16	08
530	N Cross Court	0.04	08
531	N Donar Court	0.05	09
532	N Donar Drive	0.96	09



533	N Highland Forest Drive	0.47	07
534	Newworth Court	0.08	07
591	Norse Drive	0.17	09
535	Northbrown Court	0.03	10
536	Northbrown Road	0.09	10
537	Northfield Court	0.07	07
538	Oak Brook Court	0.04	09
539	Oak Brook Drive	0.66	09
540	Oakleaf Road	0.24	80
541	Odin Court	0.05	09
542	Ola Street	0.05	07
543	Ouida Street	0.10	03
544	Paddock Place	0.03	09
545	Penelope Lane	0.12	07
546	Pioneers Point Court	0.09	02
547	Pond Ridge Road E	0.21	09
548	Ralph Court	0.07	07
549	Roxann Drive	0.05	03
550	Runneymede Court	0.03	09
551	Runneymede Drive	0.07	09
552	Saddleback Ledge Court	0.09	02
553	Saddletrail Road	0.32	07
554	Saint Albans Court	0.07	01
555	Settlers Way	0.10	02
556	Sheridan Drive	0.34	08
557	Shetford Road	0.25	01
558	Smithfield Road	0.23	03
559	Split Rock Court	0.08	02
560	Springwoods Lake Drive	0.17	07
561	Springwoods Lake Point	0.14	07
562	Stanford Ridge Court	0.07	01
563	Stockport Road	0.16	07
588	Stonegate Drive	0.36	03
564	Surfwood Drive	0.24	10
565	Sweet Thorne Circle	0.48	01
566	Sweet Thorne Court	0.09	01



567	Tea Rose Court		0.06	08		
568	Thornfield Court		0.03	07		
569	Thornfield Road		0.35	07		
570	Thornridge Road		0.06	09		
571	Timber Knoll Drive		0.40	01		
572	Tomafield Court		0.04	07		
593	Valhalla Circle		0.25	09		
594	Valhalla Drive		1.66	09		
592	Valkyrie Blvd		0.27	09		
573	Valley End Court		0.03	07		
574	Wallbrook Court		0.06	01		
575	Watts Lane		0.23	07		
576	Wayland Court		0.05	09		
577	Whiteoak Ridge Road		0.17	07		
578	Wildewood Club Court		0.11	09		
579	Willow Bend Court		0.03	09		
580	Winslow Court		0.16	07		
581	Winslow Way		0.79	07		
589	Woodgate Drive		0.11	03		
582	Woodshore Circle		0.06	08		
583	Woodshore Court		0.04	08		
584	Woodshore Drive		0.41	08		
408	Pavement Management System	1		ALL	\$473,079.92	Jul-2015
597	Resurfacing Package "I"	9	1.73		\$1,016,782.77	Nov-2017
444	Brickling Road		0.46	01		
446	Cotswold Court		0.04	01		
447	Cove Court		0.07	01		
448	Cove View Drive		0.16	01		
452	Hayburg Drive		0.14	01		
453	Headwater Circle		0.27	01		
465	Shell Cracker Court		0.04	01		
468	Wells Point Drive		0.19	01		
469	Wychwood Road		0.36	01		
598	Resurfacing Package "J"	8	1.04		\$544,988.39	Nov-2017
443	Avocet Court		0.10	02		
449	Egret Court		0.06	02		



454	Heron Court		0.01	02		
455	Heron Drive		0.62	02		
460	Merganser Court		0.05	02		
463	Peregrine Court		0.06	02		
464	Plover Court		0.07	02		
467	Swallow Court		0.07	02		
599	Resurfacing Package "K"	8	0.98		\$549,839.64	Nov-2017
450	Golden Court		0.02	07		
451	Golden Oak Circle		0.03	07		
456	Leaf Circle		0.04	07		
457	Lincolnshire Boulevard		0.12	07		
458	Lincolnshire Court		0.07	07		
459	Meadowlake Drive		0.65	07		
462	Oak Timber Circle		0.03	07		
466	Silver Oak Circle		0.02	07		
596	Resurfacing Package "M"	57	10.28		\$2,805,724.19	Nov-2018
601	Addy Court		0.05	07		
602	Aiken Hunt Circle		0.98	09		
603	Avenel Court		0.03	09		
604	Balfour Court		0.06	07		
605	Brafield Place		0.21	01, 02		
606	Brookline Court		0.03	09		
607	Bucktail Drive		0.14	01		
608	Chasewood Court		0.07	07		
609	Clay Court		0.03	01		
610	Clearidge Court		0.03	07		
611	Clearwell Court		0.04	07		
612	Darcy Court		0.03	02		
613	Den Hague Court		0.05	09		
614	Deuce Court		0.06	01		
615	Doral Court		0.03	09		
616	Elton Court		0.04	07		
617	Fawnwood Court		0.07	07		
618	Firestone Court		0.03	09		
619	Forty Love Point		0.55	01		
620	Glen Ridge Court		0.10	01		



621	Gleneagle Circle (NE section)	0.63	01
622	Glenhawk Loop	0.26	01
623	Green Rose Road	0.81	07
624	Kenmure Court	0.03	09
625	Lancer Court	0.07	07
626	Lionburg Court	0.02	07
627	Marway Court	0.02	01
628	Match Point Drive	0.31	01
629	Meadow Creek Drive	0.17	07
630	Misty Glen Court	0.11	01
631	Newcourt Place	0.04	07
632	North Crossing Court	0.06	09
633	North Crossing Drive	0.15	09
634	Persimmon Wood Court	0.19	01
635	Pintail Lane	0.11	09
636	Pond Edge Lane	0.10	01
637	Racket Road	0.29	01
638	Riverwalk Way	0.26	01, 02
639	Ruthberry Court	0.07	07
640	Sagamare Road	0.20	07
641	Sawgrass Court	0.03	09
642	Set Point Court	0.04	01
643	Spyglass Court	0.08	09
644	Staffwood Drive	0.54	01
645	Stamhope Court	0.14	07
646	Teal Way	0.08	09
647	Tennis Court	0.07	01
648	Tillbury Drive	0.10	07
649	Tipton Circle	0.06	01
650	Toms Chase Road	0.12	09
651	Torwood Drive	1.02	07
652	Touchfield Court	0.08	07
653	Ultra Way	0.11	01
654	Willowood Parkway	0.80	01
655	Windward Court	0.03	07
656	Woodlands Ridge Road	0.37	09



657	Yorkton Court		0.08	07		
764	Resurfacing Package "O"	39	4.57		\$1,264,981.11	Nov-2019
822	Baying Hound Way		0.09	09		
823	Berry Ridge Court		0.05	08		
839	Brook Hollow Drive		0.40	08		
824	Carty Drive		0.22	07		
825	Charring Drive		0.06	07		
826	Coland Court		0.09	07		
827	Fair Oaks Drive		0.05	07		
828	Fenwick Court		0.06	08		
829	Firebrick Lane		0.10	10		
830	Fonthill Court		0.06	09		
831	Gateway Corporate Blvd		0.10	07		
832	Gyle Court		0.08	07		
833	Harwell Drive		0.29	09		
834	Joye Circle		0.04	08		
835	Larry Court		0.05	07		
836	Loblolly Drive		0.05	07		
837	Lost Trees Court		0.04	08		
838	Maple Ridge Road		0.45	07		
840	Muirfield Court West		0.18	09		
841	Oak Forest Circle		0.08	07		
842	Pembury Court		0.03	07		
843	Portchester Court		0.03	07		
844	Radcot Court		0.06	08		
845	Salusbury Lane		0.34	08		
846	Sly Fox Run		0.08	09		
847	Springtree Road		0.11	07		
848	Sprucewood Lane		0.03	07		
849	Staffort Court		0.03	10		
850	Summer Vale Drive		0.24	07		
851	Surrey Lane		0.06	08		
852	Sutter Mills Court		0.06	10		
853	Twin Eagles Drive		0.32	07		
854	Ventura Court		0.13	08		
855	Ward Court		0.03	03		



856	Wheatridge Court		0.09	08			
857	Whiteoak Ridge Lane		0.04	07			
858	Whitfield Court		0.17	07			
859	Winding Creek Lane		0.11	08			
860	Woodlands Ridge Lane		0.07	09			
658	Transportation Improvement Contract 1	21	6.73			\$2,838,162.46	Feb-2019
678	Arborgate Circle Resurfacing		0.36	02			
679	Beatty Downs Road Resurfacing		0.13	02			
680	Bentwood Court Resurfacing		0.06	09			
681	Calico Circle Resurfacing		0.31	02			
682	Calico Lane Resurfacing		0.74	02			
445	Cedar Lake Road Resurfacing		0.19	07			
684	Frontier Road Resurfacing		0.32	02			
685	Gatlin Court Resurfacing		0.04	11			
686	Gatlin Drive Resurfacing		0.44	11			
687	Harwood Drive Resurfacing		0.20	11			
688	Hickory Ridge Drive Resurfacing		0.59	10			
689	Irish Court Resurfacing		0.04	07			
461	Montreat Court Resurfacing		0.06	11			
690	Old Well Road Resurfacing		0.91	01			
691	Padgett Road Resurfacing		0.23	11			
692	Parkingson Drive Resurfacing		0.18	03			
693	Powers Court Resurfacing		0.06	11			
694	Sherry Court Resurfacing		0.04	03			
695	Stoopwood Court Resurfacing		0.03	02			
696	Summit Parkway Resurfacing		1.24	08			
697	W Ashford Way Resurfacing		0.56	01			
765	Resurfacing Package "P"	1	0.12			\$721,482.97	
698	W Ashford Court		0.12	01			
	Resurfacing Total	314	62.15		\$0.00	\$21,413,299.94	
Progr	am Summary	Project Count	Length (miles)		Referendum	¹ Expended	_
	Completed Projects	452	89.51		\$141,527,214.79	\$110,602,020.92	

¹"Expended" amounts are expenditures to date and may not indicate final cost at project close-out.

²The contractor may continue to finalize minor project details beyond the date of substantial completion.



RIGHT-OF-WAY ACQUISITION SUMMARY

ProjectTotal Tracts Offers Made Acquired natWidening271Atlas Rd Widening1471101473425Bluff Rd Widening Phase 11298273Blythewood Rd Widening (Syrup Mill Road to I-77)222215276Clemson Rd Widening272525280North Main Street Widening97697622	dem- ions Relocation 30 0 4 0 7 0 2 0 20 1 0 0	99% 100% 95% 100% 100%
Widening 271 Atlas Rd Widening 147 110 147 3 425 Bluff Rd Widening Phase 1 12 9 8 273 Blythewood Rd Widening (Syrup Mill Road to I-77) 22 22 15 276 Clemson Rd Widening 27 25 25 280 North Main Street Widening 97 69 76 22 283 Shop Rd Widening (R/W stopped per County Direction) 39 39 5	30 0 4 0 7 0 2 0	99% 100% 95% 100% 100%
Bluff Rd Widening Phase 1 Blythewood Rd Widening (Syrup Mill Road to I-77) Clemson Rd Widening Clemson Rd Widening North Main Street Widening Shop Rd Widening (R/W stopped per County Direction) Bluff Rd Widening Phase 1 29 8 22 22 25 25 26 76 27 28 Shop Rd Widening (R/W stopped per County Direction) 39 39 5	4 0 7 0 2 0 20 1	100% 95% 100% 100%
Blythewood Rd Widening (Syrup Mill Road to I-77) Clemson Rd Widening Clemson Rd Widening North Main Street Widening Shop Rd Widening (R/W stopped per County Direction) 22 22 25 25 26 27 28 29 20 20 20 20 21 25 25 25 26 27 28 29 20 20 20 20 20 20 20 20 20 20 20 20 20	7 0 2 0 20 1	95% 100% 100%
Clemson Rd Widening 27 25 25 25 280 North Main Street Widening 97 69 76 22 283 Shop Rd Widening (R/W stopped per County Direction) 39 39 5	2 0 20 1	100% 100%
North Main Street Widening 97 69 76 22 283 Shop Rd Widening (R/W stopped per County Direction) 39 39 5	20 1	100%
Shop Rd Widening (R/W stopped per County Direction) 39 39 5		
	0 0	
Intersection		13%
Bull Street and Elmwood Avenue Intersection 8 3 7	0 0	88%
297 Garners Ferry Road and Harmon Road Intersection 4 4 4	0 0	100%
N. Springs Road and Harrington Road Intersection 11 5 11	0 0	100%
Screaming Eagle Road and Percival Road Intersection 6 2 6	0 0	100%
Clemson Road/Sparkleberry Lane Intersection (early acquisition) 1 1 1	0 0	100%
Broad River Rd. and Rushmore Rd. Intersection 2 2 2	0 0	100%
Farrow Rd. and Pisgah Church Rd. Intersection 3 3 2	1 0	100%
Kennerly Rd. and Coogler Rd./Steeple Ridge Rd. Intersection 7 7 4	3 0	100%
North Springs Rd. and Risdon Way Intersection 8		
304 Summit Pkwy and Summit Ridge Dr Intersection		
Clemson Rd. and Rhame Rd./North Springs Rd. Intersection 18	5	100%
Special		
·	1 0	100%
Innovista	- 0	100/0
	0 1	90%
	J 1	90%
Neighborhood Improvement		
	0 0	100%
	0 0	100%
Southeast Richland Neighborhood Improvements 19 18 19	1 0	100%
Greenway		
Three Rivers Greenway Extension Ph. 1 1 1 1	0 0	100%



				Tracts	Condem-		
Project		Total Tracts	Offers Made	Acquired	nations	Relocations	% Complete
Sidewalk							
178	Percival Road Sidewalk (Forest Drive to Northshore Road)	3	0	0	0	0	0%
164	Harrison Road Sidewalk (Two Notch Road to Forest Drive)	20	14	20	0	0	100%
180	Polo Rd Sidewalk (Mallet Hill Road to Alpine Road)	7	7	7	0	0	100%
595	Clemson Road Sidewalk (Frontage Road to Percival Road)	1	0	1	0	0	100%
595	Two Notch Road Sidewalk (Lionsgate to Pine Springs)	5	0	5	0	0	100%
167	Koon Road Sidewalk (Malinda Road to Farmview Street)	2	0	2	0	0	100%
412	Alpine Road Sidewalk (Two Notch Rd to Percival Rd)	5	4	5	0	0	100%
160	Franklin Street Sidewalk						
187	Sunset Drive Sidewalk (Elmhurst Road to River Drive)	17	3	16	0	0	94%
183	School House Road Sidewalk	1	1	1	0	0	100%
	Total	524	362	426	73	2	



CONSTRUCTION PROCUREMENT SUMMARY

CONSTRUCTION PROCUREIVIENT SUIVINARY						
Project Name	Project Type	Procurement Advertisement Date	Contractor	Contract Amount / Estimate	Notice-to- Proceed Date	Construction Status
¹ 2014 Dirt Road Paving Package "A"	Dirt Road	13-Mar-2014	-	-	-	No Award
¹ 2014 Dirt Road Paving Package "B"	Dirt Road	31-Mar-2014	Lane Construction	1,066,720.61	10-Jun-2014	Complete
¹ 2014 Dirt Road Paving Package "C"	Dirt Road	1-May-2014	Eagle Construction	1,079,265.46	27-Jun-2014	Complete
¹ 2014 Dirt Road Paving Package "D"	Dirt Road	19-Jun-2014	Lane Construction	760,547.74	13-Aug-2014	Complete
2014 Dirt Road Paving Package "E"	Dirt Road	2-Oct-2014	C.R. Jackson, Inc.	494,521.47	22-Jan-2015	Complete
2014 Resurfacing Package "A"	Resurfacing	23-Oct-2014	Sloan Construction Company	966,171.65	23-Feb-2015	Complete
2014 Resurfacing Package "B"	Resurfacing	23-Oct-2014	Sloan Construction Company	1,204,393.90	12-Mar-2015	Complete
2014 Resurfacing Package "C"	Resurfacing	18-Dec-2014	Carolina Bridge Company, Inc.	1,182,876.63	1-Jun-2015	Complete
Innovista - Greene Street Ph 1	Special	18-Dec-2014	LAD Corp.	13,014,182.98	11-May-2015	Complete
Broad River Rd. and Rushmore Rd. Intersection	Intersection	8-May-2015	C.R. Jackson, Inc.	879,200.00	28-Sep-2015	Complete
Clemson Rd. and Rhame Rd./North Springs Rd.	Intersection	8-May-2015	C.R. Jackson, Inc.	2,660,860.00	28-Sep-2015	Complete
Farrow Rd. and Pisgah Church Rd. Intersection	Intersection	8-May-2015	C.R. Jackson, Inc.	1,469,740.00	28-Sep-2015	Complete
Kennerly Rd. and Coogler Rd./Steeple Ridge Rd.	Intersection	8-May-2015	C.R. Jackson, Inc.	1,971,536.50	28-Sep-2015	Complete
North Springs Rd. and Risdon Way Intersection	Intersection	8-May-2015	C.R. Jackson, Inc.	1,370,700.00	28-Sep-2015	Complete
Summit Pkwy and Summit Ridge Dr Intersection	Intersection	8-May-2015	C.R. Jackson, Inc.	1,049,104.94	28-Sep-2015	Complete
Lincoln Tunnel Greenway	Greenway	31-Jul-2015	AOS Specialty Contractors, Inc.	1,177,129.96	23-Nov-2015	Complete
2015 Dirt Road Paving Package "F" (Jouster St.)	Dirt Road	21-Oct-2015	Armstrong Contractors, LLC	127,504.15	21-Mar-2016	Complete
2015 Sidewalk Package "S1"	Sidewalk	23-Oct-2015	Armstrong Contractors, LLC	98,548.72	29-Feb-2016	Complete
2015 Sidewalk Package "S2"	Sidewalk	18-Nov-2015	CBD Inc.	148,257.31	28-Apr-2016	Complete
2016 Resurfacing Package "D"	Resurfacing	18-Nov-2015	-	-	-	No Award
2015 Sidewalk Package "S4"	Sidewalk	15-Dec-2015	Orion Construction Co.	69,797.69	2-May-2016	Complete
2016 Resurfacing Package "E"	Resurfacing	22-Jan-2016	-	-	-	No Award
2016 Resurfacing Package "F"	Resurfacing	22-Jan-2016	-	-	-	No Award
2016 Resurfacing Package "G"	Resurfacing	1-Mar-2016	-	-	-	No Award
2016 Resurfacing Package "H"	Resurfacing	1-Mar-2016	Lane Construction	\$5,730,297.39	13-Oct-2016	Complete
² Riverbanks Zoo Transportation-Related Projects 1	Special	-	Rodgers Builders, Inc.	2,976,495.00	-	Complete
³ Hardscrabble Road Widening	Widening	-	Palmetto Corp. of Conway, Inc.	29,860,800.00	-	Underway
North Main Street Widening	Widening	3-Jun-2016	-	-	-	No Award
Sidewalk Package "S5"	Sidewalk	19-Jul-2016	Armstrong Contractors, LLC	104,789.76	16-Jan-2017	Complete
Shop Road Extension Phase 1	Special	20-Jul-2016	McClam and Associates	25,963,674.40	12-Feb-2017	Complete
Bluff Road Widening Phase 1	Widening	8-Aug-2016	Cherokee, Inc.	5,594,406.93	5-Dec-2016	Complete
Sidewalk Package "S3"	Sidewalk	15-Aug-2016	Orion Construction Co.	252,931.80	30-Jan-2017	Complete
North Main Street Widening (re-advertise)	Widening	26-Sep-2016	L-J Incorporated	36,772,698.57	9-Feb-2017	Underway
Three Rivers Greenway	Greenway	13-Jan-2017	AOS Specialty Contractors, Inc.	\$6,208,832.86	24-Jul-2017	Underway



Resurfacing Package "I" Resurfacing Re	Project Name	Project Type	Procurement Advertisement Date	Contractor	Contract Amount / Estimate	Notice-to- Proceed Date	Construction Status
Resurfacing Package "K" Resurfacing Package "L" Resurfacing A Resurfacing Resurfacing Resurfacing Resurfacing Package "L" S-Feb-2017 C. L. Juckson, Inc. 2,758,180.42 24-Jul-2017 Complete Resurfacing Package "M" Resurfacing Package "M" Resurfacing Package "M" Resurfacing Package "M" C.R. Jackson, Inc. 2,758,180.42 24-Jul-2017 Complete Complete Resurfacing Package "M" Transportation Improvement Contract 1 Multi 5-May-2017 Palmetto Corp. of Conway, Inc. 3,762,753.75 28-Aug-2017 Complete Complete Resurfacing Package "N" Resurfacing Package "N" Resurfacing Package "N" Resurfacing Package "N" AOS Specialty Contractors, Inc. 403,880.48 15-Jun-2018 Complete Complete Resurfacing Package "N" Redestrian Intersection Improvements Projects Ped Improvement Projects 1-Dec-2017 AOS Specialty Contractors, Inc. 403,880.48 15-Jun-2018 Complete Resurfacing Package "P" No Award Mackage "M" Amstrong Contractors, Inc. 403,880.48 15-Jun-2018 Complete Resurfacing Package "P" McClam and Associates 897,491.25 1-Oct-2018 Underway Inc. Sidewalk Package "G" Sidewalk Package "S" Sidewalk Package "May-2018 McClam and Associate	Resurfacing Package "I"	Resurfacing	8-Feb-2017	LCI-Lineberger Construction,	855,329.74	31-Jul-2017	Complete
Resurfacing Package "L" Resurfacing Rebardage "N" Resurfacing Resurfacing Package "M" Resurfacing Package "M" Resurfacing Package "M" Resurfacing Package "M" Resurfacing Package "N" Resurfacing Package "S" Sidewalk 13-Oct-2017 Palmetto Corp. of Conway, Inc. 5,762,753,75 28-Aug. 2017 Complete Sidewalk Package "S" Sidewalk 13-Oct-2017 AOS Specialty Contractors, Inc. 179,688.91 15-Jun-2018 Complete Resurfacing Package "N" Resurfacing Package "N" Resurfacing Package "N" AOS Specialty Contractors, Inc. 403,880.48 15-Jun-2018 Complete Pedestrian Intersection Improvements Ph. 2 Neighborhood 15-Dec-2017 AOS Specialty Contractors, Inc. 403,880.48 15-Jun-2018 Complete Pedestrian Intersection Improvements Projects Ped Improvement 11-Apr-2018 Part Package "S" Neighborhood 19-Apr-2018 Armstrong Contractors, ILC 60,926.70 1-Oct-2018 Underway Dirt Road Package "G" Dirt Road 18-Apr-2018 McClam and Associates 897,491.25 1-Oct-2018 Underway Dirt Road Package "G" Birt Road Package "G" Birt Road Package "G" Birt Road Package "G" Resurfacing Package "O" Resurfacing Package "G" Resurfacing P	Resurfacing Package "J"	Resurfacing	8-Feb-2017	LCI-Lineberger Construction,	452,081.83	31-Jul-2017	Complete
Resurfacing Package "M" Resurfacing 15-Feb-2017 C.R. Jackson, Inc. 2,758,180.42 24-Jul-2017 Complete Transportation Improvement Contract 1 Multi 5-May-2017 Palmetto Corp. of Conway, Inc. 5,762,753.75 28-Aug-2017 Complete Sidewalk Package "S7" Sidewalk 13-Oct-2017 AOS Specialty Contractors, Inc. 179,688.91 15-Jun-2018 Complete Resurfacing Package "N" Resurfacing 14-Nov-2017 - 0.0 Award Candlewood Neighborhood Improvements Ph. 2 Neighborhood 15-Dec-2017 AOS Specialty Contractors, Inc. 403,880.48 15-Jun-2018 Complete Pedestrian Intersection Improvements Projects Ped Improvement 11-Apr-2018 Armstrong Contractors, Inc. 605,926.70 1-Oct-2018 Underway Dirt Road Package "G" Sidewalk 11-Apr-2018 Armstrong Contractors, ILC 605,926.70 1-Oct-2018 Underway Dirt Road Package "G" Dirt Road 18-Apr-2018 McClam and Associates 897,491.25 1-Oct-2018 Underway Dirt Road Package "G" Birt Road 19-Apr-2018 McClam and Associates 733,696.15 1-Oct-2018 Underway Sidewalk Package "S8" Sidewalk 9-May-2018 Corley Construction 102,040.62 1-Oct-2018 Underway Sidewalk Package "G" Resurfacing 4-Jun-2018 Palmetto Corp. of Conway, Inc. 1,616,60-3.6 5-Sep-2018 Complete Pedestrian Intersection Improvements (re-advertise) Ped Improvement 29-Aug-2018 AOS Specialty Contractors, Inc. 697,886.48 15-Feb-2019 Complete Pedestrian Intersection Improvements (re-advertise) Ped Improvement 17-Oct-2018 Cr. R. Jackson, Inc. 1,616,60-3.6 5-Sep-2018 Complete Pedestrian Intersection Improvements (re-advertise) Ped Improvement 17-Oct-2018 Cr. R. Jackson, Inc. 697,886.48 15-Feb-2019 Complete Pedestrian Intersection Improvements Neighborhood 17-Oct-2018 Cr. R. Jackson, Inc. 697,886.48 15-Feb-2019 Underway Dirt Road Pedestrian Intersection Improvements Neighborhood 17-Oct-2018 Cr. R. Jackson, Inc. 697,886.48 15-Feb-2019 Underway Dirt Road Pedestrian Intersection Improvements	Resurfacing Package "K"	Resurfacing	8-Feb-2017	LCI-Lineberger Construction,	460,472.72	31-Jul-2017	Complete
Transportation Improvement Contract 1 Multi 5-May-2017 Palmetto Corp. of Conway, Inc. 176,275.375 28-Aug-2017 Complete Sidewalk Package "S7" Sidewalk 13-Oct-2017 AOS Specialty Contractors, Inc. 179,688.91 15-Jun-2018 Complete Resurfacing Package "N" Resurfacing 14-Nov-2017 AOS Specialty Contractors, Inc. 403,880.48 15-Jun-2018 Complete Pedestrian Intersection Improvements Ph. 2 Neighborhood 15-Dec-2017 AOS Specialty Contractors, Inc. 403,880.48 15-Jun-2018 Complete Pedestrian Intersection Improvements Projects Ped Improvement 11-Apr-2018 No Award Sidewalk Package "S6" Sidewalk 11-Apr-2018 Armstrong Contractors, ILC 605,926.70 1-Oct-2018 Underway Dirt Road Package "H" Dirt Road 18-Apr-2018 McClam and Associates 897,491.25 1-Oct-2018 Underway Dirt Road Package "G" Dirt Road 19-Apr-2018 McClam and Associates 723,696.15 1-Oct-2018 Underway Sidewalk Package "S8" Sidewalk 9-May-2018 Corley Construction 102,040.62 1-Oct-2018 Complete Resurfacing Package "O" Resurfacing 11-May-2018 Corley Construction 102,040.62 1-Oct-2018 Underway Sidewalk Package "S9" Resurfacing 4-Jun-2018 Palmetto Corp. of Conway, Inc. 3,477,238.39 19-Nov-2018 Underway Sidewalk Package "S9" Sidewalk 1-Aug-2018 Orion Construction Co. 201,405.00 18-Mar-2019 Complete Resurfacing Intersection Improvements (re-advertise) Ped Improvement 29-Aug-2018 Orion Construction Co. 201,405.00 18-Mar-2019 Underway Clemson Road Widening Widening 5-Nov-2018 Corley Construction 519,845.00 18-Mar-2019 Underway Clemson Road Widening Widening 5-Nov-2018 Corle Construction 519,845.00 18-Mar-2019 Underway Dirt Road Package "I" Sidewalk Package "S9" Resurfacing 4-Dec-2018 Corley Construction 519,845.00 18-Mar-2019 Underway Southeast Richland Neighborhood Improvements Neighborhood 18-Jan-2019 McClam and Associates 3,660,326.82 6-May-2019 Underway Dirt Road Package "I" Horison Road Widening Package "S9" Resurfacing 24-May-2019 Palmetto Corp. of Conway, Inc. 4,294,813.87 pending pending Package "S9" Package "G" Package "G" Package "G" Package "G" Package "G" Package "G"	Resurfacing Package "L"	Resurfacing	8-Feb-2017	-	-	-	No Award
Sidewalk Package "S7" Resurfacing Package "N" Resurfacing 14-Nov-2017 - OAS Specialty Contractors, Inc. 179,688.91 15-Jun-2018 Complete Resurfacing Package "N" Ped Improvements Ph. 2 Neighborhood Improvements Ph. 2 Neighborhood 15-Dec-2017 AOS Specialty Contractors, Inc. 403,880.48 15-Jun-2018 Complete Pedestrian Intersection Improvements Projects Ped Improvement 11-Apr-2018 No Award Sidewalk Package "S6" Sidewalk 11-Apr-2018 11-Apr-2018 No Award Sidewalk Package "S6" Dirt Road 18-Apr-2018 McClam and Associates 897,491.25 1-Oct-2018 Underway Dirt Road Package "G" Dirt Road 19-Apr-2018 McClam and Associates 723,696.15 1-Oct-2018 Underway Sidewalk Package "S8" Sidewalk 9-May-2018 McClam and Associates 723,696.15 1-Oct-2018 Underway Sidewalk Package "S8" Sidewalk 9-May-2018 Corley Construction 102,040.62 1-Oct-2018 Complete Resurfacing Package "O" Resurfacing 11-May-2018 Palmetto Corp. of Comway, Inc. 3,477,238.39 19-Nov-2018 Complete Resurfacing Package "S9" Sidewalk Package "S9" Sidewalk Package "S9" Sidewalk Package "S9" Sidewalk Package "S9" Ped Improvement 29-Aug-2018 Orion Construction Co. 201,405.00 18-Mar-2019 Complete Pedestrian Intersection Improvements (re-advertise) Ped Improvement 29-Aug-2018 AOS Specialty Contractors, Inc. 697,886.48 15-Feb-2019 Complete Candlewood Neighborhood Improvements Ph. 3 Neighborhood 12-Dec-2018 Corley Construction S719,845.00 18-Mar-2019 Underway Dirt Road Package "1" Dirt Road 19-Dec-2018 R& Corley Construction S719,845.00 18-Mar-2019 Underway Southeast Richland Neighborhood Improvements Neighborhood 18-Jan-2019 McClam and Associates 3,660,326.82 6-May-2019 Underway Sidewalk Package "1" Dirt Road 19-Dec-2018 R& Grading, Inc. 952,811.84 1-May-2019 Underway Sidewalk Package "1" Ph. Apr-2019 Palmetto Corp. of Conway, Inc. 4,294,813.87 pending	Resurfacing Package "M"	Resurfacing	15-Feb-2017	C.R. Jackson, Inc.	2,758,180.42	24-Jul-2017	Complete
Resurfacing Package "N" Resurfacing 14-Nov-2017 No Award Candlewood Neighborhood Improvements Ph. 2 Neighborhood 15-Dec-2017 AOS Specialty Contractors, Inc. 403,880.48 15-Jun-2018 Complete Pedestrian Intersection Improvements Projects Ped Improvement 11-Apr-2018 Armstrong Contractors, Inc. 403,880.48 15-Jun-2018 Complete Pedestrian Intersection Improvements Projects Ped Improvement 11-Apr-2018 Armstrong Contractors, ILC 605,926.70 1-Oct-2018 Underway Dirt Road Package "St" Dirt Road 18-Apr-2018 McClam and Associates 897,491.25 1-Oct-2018 Underway Dirt Road Package "G" Dirt Road 19-Apr-2018 McClam and Associates 723,696.15 1-Oct-2018 Underway Sidewalk Package "SB" Sidewalk 9-May-2018 Corley Construction 102,040.62 1-Oct-2018 Complete Resurfacing Package "O" Resurfacing 11-May-2018 C.R. Jackson, Inc. 1,161,605.36 5-Sep-2018 Complete Resurfacing Package "P" Resurfacing 4-Jun-2018 Palmetto Corp. of Comway, Inc. 3,477,238.39 19-Nov-2018 Underway Sidewalk Package "S9" Sidewalk 1-Aug-2018 Palmetto Corp. of Conway, Inc. 3,477,238.39 19-Nov-2018 Underway Sidewalk Package "S9" Sidewalk 1-Aug-2018 Orion Construction Co. 201,405.00 18-Mar-2019 Complete Pedestrian Intersection Improvements (re-advertise) Ped Improvement 29-Aug-2018 OS Specialty Contractors, Inc. 697,886.48 15-Feb-2019 Complete Candlewood Neighborhood Improvements Ph. 3 Neighborhood 17-Oct-2018 Corley Construction Co. 5719,885.00 18-Mar-2019 Underway Dirt Road Package "I" Dirt Road 19-Dec-2018 Cherokee, Inc. 858,063.50 6-May-2019 Underway Dirt Road Package "I" Dirt Road 19-Dec-2018 R&T Grading, Inc. 510,265,200.30 28-Jan-2019 Underway Dirt Road Package "I" Dirt Road 5-Mar-2019 Cherokee, Inc. 829,941.57 12-Aug-2019 Underway Sidewalk Package "S11" (Harrison Rd and Polo Rd) Sidewalk 16-Apr-2019 - Cherokee, Inc. 829,941.57 12-Aug-2019 Underway Sidewalk Package "S11" (Harrison Rd and Polo Rd) Sidewalk 16-Apr-2019 - Cherokee, Inc. 829,941.57 12-Aug-2019 Underway Sidewalk Mallet Hill Rd to Alpine Rd) Sidewalk tentative pending 2,000,000.00 pending pending Pen	Transportation Improvement Contract 1	Multi	5-May-2017	Palmetto Corp. of Conway, Inc.	5,762,753.75	28-Aug-2017	Complete
Candlewood Neighborhood Improvements Ph. 2 Ped Improvement 11-Apr-2018 11-Apr-	Sidewalk Package "S7"	Sidewalk	13-Oct-2017	AOS Specialty Contractors, Inc.	179,688.91	15-Jun-2018	Complete
Pedestrian Intersection Improvements Projects Ped Improvement 11-Apr-2018 No Award Sidewalk Package "SG" Sidewalk 11-Apr-2018 Armstrong Contractors, LLC 605,926.70 1-Oct-2018 Underway Dirt Road Package "H" Dirt Road 18-Apr-2018 McClam and Associates 897,491.25 1-Oct-2018 Underway Dirt Road Package "G" Dirt Road 19-Apr-2018 McClam and Associates 723,696.15 1-Oct-2018 Underway Sidewalk Package "SB" Sidewalk 9-May-2018 Corley Construction 102,040.62 1-Oct-2018 Complete Resurfacing Package "O" Resurfacing 11-May-2018 C.R. Jackson, Inc. 1,161,605.36 5-Sep-2018 Complete Resurfacing Package "B" Resurfacing 4-Jun-2018 Palmetto Corp. of Conway, Inc. 3,477,238.39 19-Nov-2018 Underway Sidewalk Package "SB" Sidewalk 1-Aug-2018 Orion Construction Co. 201,405.00 18-Mar-2019 Complete Pedestrian Intersection Improvements (re-advertise) Ped Improvement 29-Aug-2018 AOS Specialty Contractors, Inc. 697,886.48 15-Feb-2019 Complete Candlewood Neighborhood Improvements Ph. 3 Neighborhood 12-Dec-2018 Corley Construction 5719,885.00 18-Mar-2019 Underway Clemson Road Widening Widening 5-Nov-2018 C.R. Jackson, Inc. 510,265,200.30 28-Jan-2019 Underway Dirt Road Package "I" Dirt Road 19-Dec-2018 R&T Grading, Inc. 510,265,200.30 28-Jan-2019 Underway Dirt Road Package "I" Dirt Road 19-Dec-2018 R&T Grading, Inc. 510,265,200.30 28-Jan-2019 Underway Dirt Road Package "I" Dirt Road 5-Mar-2019 McClam and Associates 3,660,326.82 6-May-2019 Underway Dirt Road Package "I" Dirt Road 5-Mar-2019 McClam and Associates 3,660,326.82 6-May-2019 Underway Dirt Road Package "S11" (Harrison Rd and Polo Rd) Sidewalk 16-Apr-2019 Palmetto Corp. of Conway, Inc. 4,294,813.87 pending pending Resurfacing Package "Greene Street Phase II Special T. Aug-2019 Palmetto Corp. of Conway, Inc. 4,294,813.87 pending pending Pending Package Place III Resurtation Adaptine Rd Intersection Intersection 12-Jun-2019 Palmetto Corp. of Conway, Inc. 960,931.00 pending	Resurfacing Package "N"	Resurfacing	14-Nov-2017	-	-	-	No Award
Sidewalk Package "S6" Sidewalk 11-Apr-2018 Armstrong Contractors, LLC 605,926.70 1-Oct-2018 Underway Dirt Road Package "H" Dirt Road 18-Apr-2018 McClam and Associates 897,491.25 1-Oct-2018 Underway Dirt Road Package "G" Dirt Road 19-Apr-2018 McClam and Associates 723,696.15 1-Oct-2018 Underway Dirt Road Package "G" Sidewalk 9-May-2018 McClam and Associates 723,696.15 1-Oct-2018 Underway Dirt Road Package "G" Resurfacing 11-May-2018 Corley Construction 102,040.62 1-Oct-2018 Complete Resurfacing Package "O" Resurfacing 11-May-2018 C.R. Jackson, Inc. 1,161,605.36 5-Sep-2018 Complete Resurfacing Package "P" Resurfacing 4-Jun-2018 Palmetto Corp. of Conway, Inc. 3,477,238.39 19-Nov-2018 Underway Sidewalk Package "S9" Sidewalk 1-Aug-2018 Orion Construction Co. 201,405.00 18-Mar-2019 Complete Candlewood Neighborhood Improvements (re-advertise) Ped Improvement 29-Aug-2018 AOS Specialty Contractors, Inc. 697,886.48 15-Feb-2019 Complete Candlewood Neighborhood Improvements Ph. 3 Neighborhood 17-Oct-2018 Corley Construction \$719,845.00 18-Mar-2019 Underway Clemson Road Widening Widening 5-Nov-2018 C.R. Jackson, Inc. \$10,265,200.30 28-Jan-2019 Underway Broad River Neighborhood Improvements Neighborhood 12-Dec-2018 R&T Grading, Inc. \$52,811.84 1-May-2019 Underway Dirt Road Package "I" Dirt Road 19-Dec-2018 R&T Grading, Inc. \$95,811.84 1-May-2019 Underway Sidewalk Package "S11" (Harrison Rd and Polo Rd) Sidewalk 16-Apr-2019 McClam and Associates 3,660,326.82 6-May-2019 Underway Sidewalk Package "S11" (Harrison Rd and Polo Rd) Sidewalk 16-Apr-2019 Palmetto Corp. of Conway, Inc. \$4,294,813.87 pending Pen	Candlewood Neighborhood Improvements Ph. 2	Neighborhood	15-Dec-2017	AOS Specialty Contractors, Inc.	403,880.48	15-Jun-2018	Complete
Dirt Road Package "H" Dirt Road 18-Apr-2018 McClam and Associates 897,491.25 1-Oct-2018 Underway Dirt Road Package "G" Dirt Road 19-Apr-2018 McClam and Associates 723,696.15 1-Oct-2018 Underway Sidewalk Package "S8" Sidewalk 9-May-2018 Corley Construction 102,040.62 1-Oct-2018 Complete Resurfacing Package "O" Resurfacing 11-May-2018 C.R. Jackson, Inc. 1,161,605.36 5-Sep-2018 Complete Resurfacing Package "P" Resurfacing 4-Jun-2018 Palmetto Corp. of Conway, Inc. 3,477,238.39 19-Nov-2018 Underway Sidewalk Package "S9" Sidewalk 1-Aug-2018 Orion Construction Co. 201,405.00 18-Mar-2019 Complete Pedestrian Intersection Improvements (re-advertise) Ped Improvement 29-Aug-2018 AOS Specialty Contractors, Inc. 697,886.48 15-Feb-2019 Complete Candlewood Neighborhood Improvements Ph. 3 Neighborhood 17-Oct-2018 Corley Construction \$719,845.00 18-Mar-2019 Underway Broad River Neighborhood Improvements Neighborhood 12-Dec-2018 C.R. Jackson, Inc. \$10,265,200.30 28-Jan-2019 Underway Broad River Neighborhood Improvements Neighborhood 12-Dec-2018 Cherokee, Inc. 858,063.50 6-May-2019 Underway Dirt Road Package "I" Dirt Road 19-Dec-2018 R&T Grading, Inc. 952,811.84 1-May-2019 Underway Dirt Road Package "I" Dirt Road 5-Mar-2019 McClam and Associates 3,660,326.82 6-May-2019 Underway Dirt Road Package "S11" (Harrison Rd and Polo Rd) Sidewalk 16-Apr-2019 Cherokee, Inc. 829,941.57 12-Aug-2019 Underway Dirt Road Package "S11" (Harrison Rd and Polo Rd) Sidewalk 16-Apr-2019 Palmetto Corp. of Conway, Inc. 4,294,813.87 pending pending Pending Polo Rd Sidewalk (Mallet Hill Rd to Alpine Rd) Sidewalk tentative pending 3,000,000.00 pending pending Pending 4fdarners Ferry Rd. and Harmon Rd. Intersection Intersection tentative pending 2,000,000.00 pending pending 4fdarners Ferry Rd. and Harmon Rd. Intersection Intersection tentative pending 2,000,000.00 pending pending 4fdarners Ferry Rd. and Harmon Rd. Intersection Intersection tentative pending 2,000,000.00 pending pending 4fdarners Ferry Rd. and Harmon Rd. Intersection Intersection Intersection t	Pedestrian Intersection Improvements Projects	Ped Improvement	11-Apr-2018	-	-	-	No Award
Dirt Road Package "G" Sidewalk Package "S8" Sidewalk 9-May-2018 Corley Construction 102,040.62 1-Oct-2018 Complete Resurfacing Package "O" Resurfacing Package "P" Resurfacing Package "P" Resurfacing Package "S9" Resurfacing Package "S9" Resurfacing Package "P" Resurfacing Package "S9" Redult In-Aug-2018 Resurfacing Package "S9" Resurfacing Package "S9" Redult In-Aug-2018 Resurfacing Result R	Sidewalk Package "S6"	Sidewalk	11-Apr-2018	Armstrong Contractors, LLC	605,926.70	1-Oct-2018	Underway
Sidewalk Package "S8" Sidewalk 9-May-2018 Corley Construction 102,040.62 1-Oct-2018 Complete Resurfacing Package "O" Resurfacing 11-May-2018 C.R. Jackson, Inc. 1,161,605.36 5-Sep-2018 Complete Resurfacing Package "P" Resurfacing 4-Jun-2018 Palmetto Corp. of Conway, Inc. 3,477,238.39 19-Nov-2018 Underway Sidewalk Package "S9" Sidewalk 1-Aug-2018 Orion Construction Co. 201,405.00 18-Mar-2019 Complete Pedestrian Intersection Improvements (re-advertise) Ped Improvement 29-Aug-2018 AOS Specialty Contractors, Inc. 697,886.48 15-Feb-2019 Complete Candlewood Neighborhood Improvements Ph. 3 Neighborhood 17-Oct-2018 Corley Construction \$719,845.00 18-Mar-2019 Underway Clemson Road Widening Widening 5-Nov-2018 C.R. Jackson, Inc. \$10,265,200.30 28-Jan-2019 Underway Dirt Road Package "I" Dirt Road 19-Dec-2018 Cherokee, Inc. 858,063.50 6-May-2019 Underway Dirt Road Package "I" Dirt Road 19-Dec-2018 R&T Grading, Inc. 952,811.84 1-May-2019 Underway Dirt Road Package "I" Dirt Road 5-Mar-2019 McClam and Associates 3,660,326.82 6-May-2019 Underway Sidewalk Package "S11" (Harrison Rd and Polo Rd) Sidewalk 16-Apr-2019 Cherokee, Inc. 829,941.57 12-Aug-2019 Underway Sidewalk Package "S11" (Harrison Rd and Polo Rd) Sidewalk 16-Apr-2019 Palmetto Corp. of Conway, Inc. 4,294,813.87 pending pending Greene Street Phase II Special 7-Aug-2019 Crowder Construction Company 16,046,190.35 pending pending Polo Rd Sidewalk (Mallet Hill Rd to Alpine Rd) Sidewalk tentative pending 3,000,000.00 pending pending Pending 4darners Ferry Rd. and Harmon Rd. Intersection Intersection Intersection tentative pending 700,000.00 pending pending pending	Dirt Road Package "H"	Dirt Road	18-Apr-2018	McClam and Associates	897,491.25	1-Oct-2018	Underway
Resurfacing Package "O" Resurfacing 11-May-2018 C.R. Jackson, Inc. 1,161,605.36 5-Sep-2018 Complete Resurfacing Package "P" Resurfacing 4-Jun-2018 Palmetto Corp. of Conway, Inc. 3,477,238.39 19-Nov-2018 Underway Sidewalk Package "S9" Sidewalk 1-Aug-2018 Orion Construction Co. 201,405.00 18-Mar-2019 Complete Pedestrian Intersection Improvements (re-advertise) Ped Improvement 29-Aug-2018 AOS Specialty Contractors, Inc. 697,886.48 15-Feb-2019 Complete Candlewood Neighborhood Improvements Ph. 3 Neighborhood 17-Oct-2018 Corley Construction \$719,845.00 18-Mar-2019 Underway Clemson Road Widening 5-Nov-2018 C.R. Jackson, Inc. \$10,265,200.30 28-Jan-2019 Underway Broad River Neighborhood Improvements Neighborhood 12-Dec-2018 Cherokee, Inc. 858,063.50 6-May-2019 Underway Dirt Road Package "I" Dirt Road 19-Dec-2018 R&T Grading, Inc. 952,811.84 1-May-2019 Underway Dirt Road Package "J" Dirt Road 5-Mar-2019 McClam and Associates 3,660,326.82 6-May-2019 Underway Sidewalk Package "S1" (Harrison Rd and Polo Rd) Sidewalk 16-Apr-2019 Cherokee, Inc. 829,941.57 12-Aug-2019 Underway Sidewalk Package "S1" (Harrison Rd and Polo Rd) Sidewalk 16-Apr-2019 Palmetto Corp. of Conway, Inc. 4,294,813.87 pending pending Polo Rd Sidewalk (Mallet Hill Rd to Alpine Rd) Special 7-Aug-2019 Crowder Construction Company 16,046,190.35 pending pending Polo Rd Sidewalk (Mallet Hill Rd to Alpine Rd) Sidewalk tentative pending 2,000,000.00 pending pending Polo Rd Sidewalk (Two Notch to Forest Dr.) Sidewalk tentative pending 700,000.00 pending pending Polong McGarners Ferry Rd. and Harmon Rd. Intersection Intersection tentative pending 700,000.00 pending pending Pending	Dirt Road Package "G"	Dirt Road	19-Apr-2018	McClam and Associates	723,696.15	1-Oct-2018	Underway
Resurfacing Package "P" Sidewalk Package "S9" Sidewalk 1-Aug-2018 Orion Construction Co. 201,405.00 18-Mar-2019 Complete Pedestrian Intersection Improvements (re-advertise) Ped Improvement 29-Aug-2018 AOS Specialty Contractors, Inc. 697,886.48 15-Feb-2019 Complete Candlewood Neighborhood Improvements Ph. 3 Neighborhood 17-Oct-2018 Corley Construction 5719,845.00 18-Mar-2019 Underway Clemson Road Widening S-Nov-2018 C.R. Jackson, Inc. \$10,265,200.30 28-Jan-2019 Underway Broad River Neighborhood Improvements Neighborhood 12-Dec-2018 Cherokee, Inc. 858,063.50 6-May-2019 Underway Dirt Road Package "I" Dirt Road 19-Dec-2018 R&T Grading, Inc. 952,811.84 1-May-2019 Underway Dirt Road Package "J" Dirt Road Package "J" Dirt Road Package "J" Dirt Road Package "J" Sidewalk 16-Apr-2019 Cherokee, Inc. 859,941.57 12-Aug-2019 Underway Sidewalk Package "S11" (Harrison Rd and Polo Rd) Sidewalk 16-Apr-2019 Palmetto Corp. of Conway, Inc. 4,294,813.87 pending pending Polo Rd Sidewalk (Mallet Hill Rd to Alpine Rd) Sidewalk tentative pending 2,000,000.00 pending Pendi	Sidewalk Package "S8"	Sidewalk	9-May-2018	Corley Construction	102,040.62	1-Oct-2018	Complete
Sidewalk Package "S9" Sidewalk 1-Aug-2018 Orion Construction Co. 201,405.00 18-Mar-2019 Complete Pedestrian Intersection Improvements (re-advertise) Ped Improvement 29-Aug-2018 AOS Specialty Contractors, Inc. 697,886.48 15-Feb-2019 Complete Candlewood Neighborhood Improvements Ph. 3 Neighborhood 17-Oct-2018 Corley Construction \$719,845.00 18-Mar-2019 Underway Clemson Road Widening Widening 5-Nov-2018 C.R. Jackson, Inc. \$10,265,200.30 28-Jan-2019 Underway Broad River Neighborhood Improvements Neighborhood 12-Dec-2018 Cherokee, Inc. 858,063.50 6-May-2019 Underway Dirt Road Package "I" Dirt Road 19-Dec-2018 R&T Grading, Inc. 952,811.84 1-May-2019 Underway Southeast Richland Neighborhood Improvements Neighborhood 18-Jan-2019 McClam and Associates 3,660,326.82 6-May-2019 Underway Dirt Road Package "J" Dirt Road 5-Mar-2019 Cherokee, Inc. 829,941.57 12-Aug-2019 Underway Sidewalk Package "S11" (Harrison Rd and Polo Rd) Sidewalk 16-Apr-2019 No Award Resurfacing Package "Q" Resurfacing 24-May-2019 Palmetto Corp. of Conway, Inc. 4,294,813.87 pending pending North Springs Rd and Harrington Rd Intersection Intersection 12-Jun-2019 Palmetto Corp. of Conway, Inc. 960,931.00 pending pending Polo Rd Sidewalk (Mallet Hill Rd to Alpine Rd) Sidewalk tentative pending 3,000,000.00 pending pending Pending 4farrison Road Sidewalk (Two Notch to Forest Dr.) Sidewalk tentative pending 700,000.00 pending P	Resurfacing Package "O"	Resurfacing	11-May-2018	C.R. Jackson, Inc.	1,161,605.36	5-Sep-2018	Complete
Pedestrian Intersection Improvements (re-advertise) Ped Improvement 29-Aug-2018 AOS Specialty Contractors, Inc. 697,886.48 15-Feb-2019 Complete Candlewood Neighborhood Improvements Ph. 3 Neighborhood 17-Oct-2018 Corley Construction \$719,845.00 18-Mar-2019 Underway Clemson Road Widening 5-Nov-2018 C.R. Jackson, Inc. \$10,265,200.30 28-Jan-2019 Underway Broad River Neighborhood Improvements Neighborhood 12-Dec-2018 Cherokee, Inc. 858,063.50 6-May-2019 Underway Dirt Road Package "I" Dirt Road 19-Dec-2018 R&T Grading, Inc. 952,811.84 1-May-2019 Underway Onthe Resurfacing Package "J" Dirt Road 5-Mar-2019 McClam and Associates 3,660,326.82 6-May-2019 Underway Dirt Road Package "S11" (Harrison Rd and Polo Rd) Sidewalk 16-Apr-2019 Cherokee, Inc. 829,941.57 12-Aug-2019 Underway Sidewalk Package "G" Resurfacing 24-May-2019 Palmetto Corp. of Conway, Inc. 4,294,813.87 pending pending North Springs Rd and Harrington Rd Intersection Intersection 12-Jun-2019 Palmetto Corp. of Conway, Inc. 960,931.00 pending pending Polo Rd Sidewalk (Mallet Hill Rd to Alpine Rd) Sidewalk tentative pending 2,000,000.00 pending	Resurfacing Package "P"	Resurfacing	4-Jun-2018	Palmetto Corp. of Conway, Inc.	3,477,238.39	19-Nov-2018	Underway
Candlewood Neighborhood Improvements Ph. 3 Neighborhood 17-Oct-2018 Corley Construction \$719,845.00 18-Mar-2019 Underway Clemson Road Widening 5-Nov-2018 C.R. Jackson, Inc. \$10,265,200.30 28-Jan-2019 Underway Broad River Neighborhood Improvements Neighborhood 12-Dec-2018 Cherokee, Inc. 858,063.50 6-May-2019 Underway Dirt Road Package "I" Dirt Road 19-Dec-2018 R&T Grading, Inc. 952,811.84 1-May-2019 Underway Southeast Richland Neighborhood Improvements Neighborhood 18-Jan-2019 McClam and Associates 3,660,326.82 6-May-2019 Underway Dirt Road Package "I" Dirt Road S-Mar-2019 Cherokee, Inc. 829,941.57 12-Aug-2019 Underway Sidewalk Package "S11" (Harrison Rd and Polo Rd) Sidewalk 16-Apr-2019 - No Award Resurfacing Package "Q" Resurfacing 24-May-2019 Palmetto Corp. of Conway, Inc. 4,294,813.87 pending pending North Springs Rd and Harrington Rd Intersection Intersection 12-Jun-2019 Palmetto Corp. of Conway, Inc. 960,931.00 pending pending Greene Street Phase II Special 7-Aug-2019 Crowder Construction Company 16,046,190.35 pending pending Polo Rd Sidewalk (Mallet Hill Rd to Alpine Rd) Sidewalk tentative pending 3,000,000.00 pending pending Pending darances Ferry Rd. and Harmon Rd. Intersection Intersection tentative pending 700,000.00 pending pending pending pending	Sidewalk Package "S9"	Sidewalk	1-Aug-2018	Orion Construction Co.	201,405.00	18-Mar-2019	Complete
Clemson Road Widening Widening 5-Nov-2018 C.R. Jackson, Inc. \$10,265,200.30 28-Jan-2019 Underway Broad River Neighborhood Improvements Neighborhood 12-Dec-2018 Cherokee, Inc. 858,063.50 6-May-2019 Underway Dirt Road Package "I" Dirt Road 19-Dec-2018 R&T Grading, Inc. 952,811.84 1-May-2019 Underway Southeast Richland Neighborhood Improvements Neighborhood 18-Jan-2019 McClam and Associates 3,660,326.82 6-May-2019 Underway Dirt Road Package "J" Dirt Road 5-Mar-2019 Cherokee, Inc. 829,941.57 12-Aug-2019 Underway Sidewalk Package "S11" (Harrison Rd and Polo Rd) Sidewalk 16-Apr-2019 No Award Resurfacing Package "Q" Resurfacing 24-May-2019 Palmetto Corp. of Conway, Inc. 4,294,813.87 pending pending North Springs Rd and Harrington Rd Intersection Intersection 12-Jun-2019 Palmetto Corp. of Conway, Inc. 960,931.00 pending pending Greene Street Phase II Special 7-Aug-2019 Crowder Construction Company 16,046,190.35 pending pending Polo Rd Sidewalk (Mallet Hill Rd to Alpine Rd) Sidewalk tentative pending 3,000,000.00 pending pending Pending darances Ferry Rd. and Harmon Rd. Intersection Intersection tentative pending 700,000.00 pending pending pending pending	Pedestrian Intersection Improvements (re-advertise)	Ped Improvement	29-Aug-2018	AOS Specialty Contractors, Inc.	697,886.48	15-Feb-2019	Complete
Broad River Neighborhood Improvements Neighborhood 12-Dec-2018 Cherokee, Inc. 858,063.50 6-May-2019 Underway Dirt Road Package "I" Dirt Road 19-Dec-2018 R&T Grading, Inc. 952,811.84 1-May-2019 Underway Southeast Richland Neighborhood Improvements Neighborhood 18-Jan-2019 McClam and Associates 3,660,326.82 6-May-2019 Underway Dirt Road Package "J" Dirt Road 5-Mar-2019 Cherokee, Inc. 829,941.57 12-Aug-2019 Underway Sidewalk Package "S11" (Harrison Rd and Polo Rd) Sidewalk 16-Apr-2019 - No Award Resurfacing Package "Q" Resurfacing 24-May-2019 Palmetto Corp. of Conway, Inc. 4,294,813.87 pending pending North Springs Rd and Harrington Rd Intersection Intersection 12-Jun-2019 Palmetto Corp. of Conway, Inc. 960,931.00 pending pending Polo Rd Sidewalk (Mallet Hill Rd to Alpine Rd) Sidewalk tentative pending 2,000,000.00 pending	Candlewood Neighborhood Improvements Ph. 3	Neighborhood	17-Oct-2018	Corley Construction	\$719,845.00	18-Mar-2019	Underway
Dirt Road Package "I" Dirt Road 19-Dec-2018 R&T Grading, Inc. 952,811.84 1-May-2019 Underway Southeast Richland Neighborhood Improvements Neighborhood 18-Jan-2019 McClam and Associates 3,660,326.82 6-May-2019 Underway Dirt Road Package "J" Dirt Road 5-Mar-2019 Cherokee, Inc. 829,941.57 12-Aug-2019 Underway Sidewalk Package "S11" (Harrison Rd and Polo Rd) Sidewalk 16-Apr-2019 No Award Resurfacing Package "Q" Resurfacing Package "Q" Resurfacing 24-May-2019 Palmetto Corp. of Conway, Inc. 4,294,813.87 pending pending North Springs Rd and Harrington Rd Intersection Intersection 12-Jun-2019 Palmetto Corp. of Conway, Inc. 960,931.00 pending pending Greene Street Phase II Special 7-Aug-2019 Crowder Construction Company 16,046,190.35 pending pending Polo Rd Sidewalk (Mallet Hill Rd to Alpine Rd) Sidewalk tentative pending 3,000,000.00 pending pending Pending 4Harrison Road Sidewalk (Two Notch to Forest Dr.) Sidewalk tentative pending 700,000.00 pending Pend	Clemson Road Widening	Widening	5-Nov-2018	C.R. Jackson, Inc.	\$10,265,200.30	28-Jan-2019	Underway
Southeast Richland Neighborhood Improvements Neighborhood 18-Jan-2019 McClam and Associates 3,660,326.82 6-May-2019 Underway Dirt Road Package "J" Dirt Road 5-Mar-2019 Cherokee, Inc. 829,941.57 12-Aug-2019 Underway Sidewalk Package "S11" (Harrison Rd and Polo Rd) Sidewalk 16-Apr-2019 No Award Resurfacing Package "Q" Resurfacing 24-May-2019 Palmetto Corp. of Conway, Inc. 4,294,813.87 pending pending North Springs Rd and Harrington Rd Intersection Intersection 12-Jun-2019 Palmetto Corp. of Conway, Inc. 960,931.00 pending pending Greene Street Phase II Special 7-Aug-2019 Crowder Construction Company 16,046,190.35 pending pending Polo Rd Sidewalk (Mallet Hill Rd to Alpine Rd) Sidewalk tentative pending 3,000,000.00 pending pending Polo Rd Sidewalk (Two Notch to Forest Dr.) Sidewalk tentative pending 2,000,000.00 pending pending Polo Rd Sidewalk (Two Notch to Forest Dr.) Intersection tentative pending 700,000.00 pending pending pending	Broad River Neighborhood Improvements	Neighborhood	12-Dec-2018	Cherokee, Inc.	858,063.50	6-May-2019	Underway
Dirt Road Package "J" Dirt Road 5-Mar-2019 Cherokee, Inc. 829,941.57 12-Aug-2019 Underway Sidewalk Package "S11" (Harrison Rd and Polo Rd) Sidewalk 16-Apr-2019 No Award Resurfacing Package "Q" Resurfacing 24-May-2019 Palmetto Corp. of Conway, Inc. 4,294,813.87 pending pending North Springs Rd and Harrington Rd Intersection Intersection 12-Jun-2019 Palmetto Corp. of Conway, Inc. 960,931.00 pending pending Greene Street Phase II Special 7-Aug-2019 Crowder Construction Company 16,046,190.35 pending pending Polo Rd Sidewalk (Mallet Hill Rd to Alpine Rd) Sidewalk tentative pending 3,000,000.00 pending pending Polo Rd Sidewalk (Two Notch to Forest Dr.) Sidewalk tentative pending 2,000,000.00 pending pending Polo Rd Sidewalk (Two Notch to Forest Dr.) Sidewalk tentative pending 700,000.00 pending pending Polo Rd Sidewalk (Two Notch to Forest Dr.) Intersection tentative pending 700,000.00 pending pending Polo Rd Sidewalk (Two Notch to Forest Dr.)	Dirt Road Package "I"	Dirt Road	19-Dec-2018	R&T Grading, Inc.	952,811.84	1-May-2019	Underway
Sidewalk Package "S11" (Harrison Rd and Polo Rd) Sidewalk Resurfacing Package "Q" Palmetto Corp. of Conway, Inc. 4,294,813.87 Pending Package "Q" Palmetto Corp. of Conway, Inc. 960,931.00 Palmetto Corp. of Conway,	Southeast Richland Neighborhood Improvements	Neighborhood	18-Jan-2019	McClam and Associates	3,660,326.82	6-May-2019	Underway
Resurfacing Package "Q" Palmetto Corp. of Conway, Inc. 4,294,813.87 Pending Pending Pending Palmetto Corp. of Conway, Inc. 960,931.00 Pending Pending Pending Greene Street Phase II Special 7-Aug-2019 Crowder Construction Company 16,046,190.35 Pending Pending Pending Pending 16,046,190.35 Pending Pen	Dirt Road Package "J"	Dirt Road	5-Mar-2019	Cherokee, Inc.	829,941.57	12-Aug-2019	Underway
North Springs Rd and Harrington Rd Intersection Intersection 12-Jun-2019 Palmetto Corp. of Conway, Inc. 960,931.00 pending pending Greene Street Phase II Special 7-Aug-2019 Crowder Construction Company 16,046,190.35 pending pending Polo Rd Sidewalk (Mallet Hill Rd to Alpine Rd) Sidewalk tentative pending 3,000,000.00 pending pending 4derrison Road Sidewalk (Two Notch to Forest Dr.) Sidewalk tentative pending 2,000,000.00 pending pending 4derrison Rd. Intersection Intersection tentative pending 700,000.00 pending pending	Sidewalk Package "S11" (Harrison Rd and Polo Rd)	Sidewalk	16-Apr-2019	-	-	-	No Award
Greene Street Phase II Special 7-Aug-2019 Crowder Construction Company 16,046,190.35 pending pending Polo Rd Sidewalk (Mallet Hill Rd to Alpine Rd) Sidewalk tentative pending 3,000,000.00 pending pending Harrison Road Sidewalk (Two Notch to Forest Dr.) Sidewalk tentative pending 2,000,000.00 pending pending Greene Street Phase II Forward Company 16,046,190.35 pending pending pending pending pending pending 16,046,190.35 pending pending pending 16,046,190.35 pending pending pending 16,046,190.35 pending 16,046,190.35 pending pending 16,046,190.35 pending pending 16,046,190.35 pending 16,046,	Resurfacing Package "Q"	Resurfacing	24-May-2019	Palmetto Corp. of Conway, Inc.	4,294,813.87	pending	pending
Polo Rd Sidewalk (Mallet Hill Rd to Alpine Rd) Sidewalk tentative pending 3,000,000.00 pending pending 4Harrison Road Sidewalk (Two Notch to Forest Dr.) Sidewalk tentative pending 2,000,000.00 pending pending 4Garners Ferry Rd. and Harmon Rd. Intersection Intersection tentative pending 700,000.00 pending pending	North Springs Rd and Harrington Rd Intersection	Intersection	12-Jun-2019	Palmetto Corp. of Conway, Inc.	960,931.00	pending	pending
Harrison Road Sidewalk (Two Notch to Forest Dr.) Sidewalk tentative pending 2,000,000.00 pending pending Garners Ferry Rd. and Harmon Rd. Intersection Intersection tentative pending 700,000.00 pending pending	Greene Street Phase II	Special	7-Aug-2019	Crowder Construction Company	16,046,190.35	pending	pending
Harrison Road Sidewalk (Two Notch to Forest Dr.) Sidewalk tentative pending 2,000,000.00 pending pending Garners Ferry Rd. and Harmon Rd. Intersection Intersection tentative pending 700,000.00 pending pending	Polo Rd Sidewalk (Mallet Hill Rd to Alpine Rd)	Sidewalk	tentative	pending	3,000,000.00	pending	pending
⁴ Garners Ferry Rd. and Harmon Rd. Intersection Intersection tentative pending 700,000.00 pending pending	⁴ Harrison Road Sidewalk (Two Notch to Forest Dr.)	Sidewalk	tentative	pending	2,000,000.00	pending	pending
	⁴ Garners Ferry Rd. and Harmon Rd. Intersection	Intersection	tentative	pending	700,000.00	pending	pending
	⁴ Screaming Eagle Rd. and Percival Rd. Intersection	Intersection	tentative	pending			



Project Name	Project Type	Procurement Advertisement	Contractor	Contract Amount / Estimate	Notice-to- Proceed Date	Construction Status
⁴ Clemson Rd Sidewalk (Longtown Rd to Two Notch)	Sidewalk	tentative	pending	250,000.00	pending	pending
⁴ Atlas Rd Widening	Widening	tentative	pending	25,000,000.00	pending	pending
⁴ Blythewood Rd Widening (Syrup Mill Road to I-77)	Widening	tentative	pending	8,000,000.00	pending	pending
^{4,5} Dirt Road Paving Package "K" (4 roads)	Dirt Road	tentative	pending	2,000,000.00	pending	pending
^{4,5} Resurfacing Package "R" (45 roads)	Resurfacing	tentative	pending	5,100,000.00	pending	pending
⁴ Decker/Woodfield Neighborhood - Faraway	Neighborhood	tentative	pending	400,000.00	pending	pending
Total Contract To-Date				250,033,788.47		

¹ Project procured by Richland County.

² Project procured and managed by Riverbanks Zoo. Value in Contract Amount column is Richland Penny funding commitment to-date.

³ Project procured and managed by South Carolina Department of Transportation (SCDOT). Value in Contract Amount column is Richland Penny funding commitment to-date.

⁴ Projects prepared for advertisement prior to November 2019 have been included and shown as tentative awaiting County staff and/or County Council decision to advertise.

⁵ The number of roads in this Package are tentative. Estimated cost pending final package determination.