

# RICHLAND COUNTY TRANSPORTATION PENNY PROGRAM

## **Monthly Progress Report**



<u>W. Ashford Way</u> Resurfacing



<u>Haven Circle</u> Dirt Road Paving



<u>N.Springs\Harrington</u> Intersection Project



## TRANSPORTATION PROGRAM PROJECTS

## PROGRAM OVERVIEW

PROGRAM MANAGEMENT SUMMARY	5
PROGRAM FINANCIAL SUMMARY	7
ATLAS ROAD WIDENING	9
272 BLUFF ROAD PHASE 2 IMPROVEMENT	10
BLYTHEWOOD ROAD WIDENING (SYRUP MILL ROAD TO I-77)	11
BLYTHEWOOD ROAD AREA IMPROVEMENTS	12
BROAD RIVER RD. WIDENING	13
CLEMSON RD. WIDENING	14
HARDSCRABBLE RD. WIDENING	15
LEESBURG RD. WIDENING	16
LOWER RICHLAND BLVD. WIDENING	17
N. MAIN ST. WIDENING	18
PINEVIEW RD. WIDENING	19
POLO RD. WIDENING	20
SHOP RD. WIDENING	21
SPEARS CREEK CHURCH RD. WIDENING	22
BULL ST. AND ELMWOOD AVE. INTERSECTION	23
CLEMSON RD. ABD SPARKLEBERRY LN. INTERSECTION	24
GARNERS FERRY RD. AND HARMON RD. INTERSECTION	25
NORTH SPRINGS RD. AND HARRINGTON RD. INTERSECTION	26
SCREAMING EAGLE RD. AND PERCIVAL RD. INTERSECTION	27
SHOP RD. EXTENSION PHASE 2	28
INNOVISTA – GREENE ST. PHASE 2	29
BROAD RIVER CORRIDOR NIP	30
BROAD RIVER RD. NIP	31
CANDLEWOOD NIP	32
CRANE CREEK NIP	33
DECKER\WOODFIELD NIP	34
SERN NIP	35
TRENHOLM ACRES\NEWCASTLE NIP	36
COLUMBIA MALL GREENWAY	37
CRANE CREEK GREENWAY	38
GILLS CREEK GREENWAY	39
POLO RD\WINDSOR LAKE GREENWAY	40
SMITH\ROCKY BRANCH GREENWAY	41
THREE RIVERS GREENWAY	42
ALPINE RD. SIDEWALK (TWO NOTCH RD TO PERCIVAL RD)	43
HARRISON RD. SIDEWALK (TWO NOTCH RD TO FOREST DR)	44
PERCIVAL RD. SIDEWALK (FOREST DR TO DECKER BLVD)	45
POLO RD. SIDEWALK (MALLET HILL RD TO ALPINE RD)	46
SIDEWALK PACKAGE S-6 SCHOOL HOUSE RD\MAGNOLIA ST	47
SIDEWALK PACKAGE S-10 CLEMSON RD. PH. 1 SIDEWALK	48
SIDEWALK PROGRAM	49

5

SUNSET DR. SIDEWALK (ELMHURST RD TO RIVER DR)	51
BIKEWAY PROGRAM – ROAD DIETS	52
BIKEWAY PROGRAM - RESTRIPING	53
BIKEWAY PROGRAM – SHARED USE PATHS	54
PEDESTRIAN IMPROVEMENT PROJECTS - PROJECT 767	55
DIRT ROAD PAVING PACKAGE "G" - PROJECT 588	56
DIRT ROAD PAVING PACKAGE "H" - PROJECT 719	57
DIRT ROAD PAVING PACKAGE "I" - PROJECT 747	58
DIRT ROAD PAVING PACKAGE "J" - PROJECT 771	59
DIRT ROAD PAVING PACKAGE "K" - PROJECT 788	60
DIRT ROAD PAVING PROJECTS YEARS 1 & 2 - PROJECT 331	61
DIRT ROAD PAVING PROJECTS YEARS 3 & 4 - PROJECT 417	62
RESURFACING PACKAGE "P" - PROJECT 765	63
RESURFACING PACKAGE "Q" - PROJECT 770	64
TRANSPORTATION IMPROVEMENT CONTRACT 1 - PROJECT 658	65
RESURFACING PACKAGE "R" - PROJECT 783	66
COMPLETED PROJECTS	67
RIGHT-OF-WAY ACQUISITION SUMMARY	83
UTILITY SUMMARY (ACTIVE PROJECTS)	96
CONSTRUCTION PROCUREMENT SUMMARY	105

Apri	2	020
------	---	-----

## PROGRAM OVERVIEW

MILESTONES	DATE
Referendum approving sales tax approved by voters	6-Nov-12
Transportation Penny Advisory Committee (TPAC) appointed by Council	9-Apr-13
Sales tax collections begin	1-May-13
Cooperative Intergovernmental Agreement (IGA) between County and SCDOT approved	7-Feb-14
Program Development Team Notice of Intent to Award issued	2-Jul-14
Richland Penny Office established	11-Aug-14
Project rankings approved by Council	7-Oct-14
Program Development Team full contract approved	3-Nov-14
2015 CTIP approved by County Council	9-Dec-14
Dirt road paving LNTP	23-Dec-14
"State of the Penny" for CY 2014 address by TPAC presented to public	26-Jan-15
Five On-Call Engineering Teams (OETs) under contract	2-Mar-15
Contract and service agreement process and procedure for OETs approved by Council	21-Apr-15
Richland Penny Program releases 2015 Annual Report	27-Jan-16
2016 CTIP approved by County Council	15-Mar-16
Richland County Council votes to transition program in-house	5-Mar-19
Program Development Team's joint venture contract ends	3-Nov-19
Penny Program is fully managed by Richland County staff	4-Nov-19

## PROGRAM MANAGEMENT SUMMARY

## Program Planning and Project Development:

On March 5, 2019, Richland County Council voted to permit staff to begin the implementation of its transition of the Penny Program in-house. The Program Development Team's Joint Venture contract ended Nov. 3, 2019. Effective Nov. 4, 2019, Richland County Transportation staff has assumed full management of the program. This includes individual project management, Right-Of-Way (ROW), Utility Coordination and coordinating with stakeholders to ensure an inclusive approach to the planning and development of Richland Penny projects. These stakeholders include community leaders, other government entities, and special-interest groups and organizations. The team is currently coordinating on active projects with the following: Central Midlands Transit (COMET), the River Alliance, the University of South Carolina, the Gills Creek Watershed Association, the City of Columbia, Sustainable Midlands and the South Carolina Department of Transportation (SCDOT).

#### **Pre-Construction:**

On May 5<sup>th</sup> Council approved to move forward with staff-recommended descopes to bring the program back within its referendum amounts. Design continues on the following projects:

- Widenings: Blythewood area improvements, Atlas Rd.
- Intersections: Bull\Elmwood
- Neighborhood Improvements: Crane Creek and Decker Boulevard/Woodfield Park
- Special: None
- **Greenways:** Gills Creek
- Sidewalks: Alpine Road
- Dirt Roads: On hold until the results of years 1-2 road consent\denial reviews are presented to Council

#### **Right-of-Way:**

The Bull\Elmwood Intersection project requires one final ROW to be obtained before the project can begin.

#### **Procurement:**

Greene St. Ph. II – CE&I services were approved for award to Parrish & Partners Greene St. Ph. II – Materials Testing services were approved for award to S&ME N. Main St. Widening – CE&I services were approved for award to OLH, Inc. Clemson Rd. Widening – CE&I services were approved for award to Michael Baker

### **Construction:**

Construction continues on the following projects:

- 1. Clemson Road Widening
- 2. Southeast Richland Neighborhood Improvements
- 3. Dirt Road Paving Package "I" (7 roads)
- 4. Dirt Road Package "J" (6 roads)
- 5. Three Rivers Greenway
- 6. North Main Street Widening
- 7. Hardscrabble Road Widening
- 8. Dirt Road Paving Package "G" (Della Mae Road, La Brew Drive and London Avenue)
- 9. Dirt Road Paving Package "H" (S. Hask Jacobs Road, Sara Matthews Road, W. Miriam Ave, Net Dean Road, Ashbury St., Minger Road)
- 10. Sidewalk Package "S6" (Magnolia Street and School House Road)
- 11. Resurfacing Package "P" (80 roads)
- 12. Candlewood Neighborhood Improvements Phase 3
- 13. Polo Rd. SUP
- 14. Harrison Rd. Sidewalk Project
- 15. Innovista Greene St. Ph. II
- 16. N. Springs\Harrington Intersection

#### **Financial Management:**

A bonding model was received from the County financial advisors in July 2019. Based on the data provided, the PDT finalized the draft 2019 CTIP and quarterly financial cost estimates, cash flow plans and expenditure summaries and submitted to the County in August 2019.

## PROGRAM FINANCIAL SUMMARY

REVENUES	PREVIOUS PERIOD	CURRENT PERIOD	TO DATE
Federal Funds	\$13,162,981.96	\$0.00	\$13,162,981.96
State Funds	\$98,850.00	\$0.00	\$98,850.00
Sales Tax Collections	\$408,414,095.38	\$0.00	\$408,414,095.38
Other Sources	\$3,462,826.91	\$0.00	\$3,462,826.91
Total Revenue	\$431,123,231.49	\$0.00	\$431,123,231.49
EXPENSES	PREVIOUS PERIOD	CURRENT PERIOD	TO DATE
CMRTA (COMET)	\$114,493,091.99	\$5,198,160.36	\$119,691,252.35
Mitigation Bank	\$15,367,796.42	\$0.00	\$15,367,796.42
Bond Debt Service	\$3,363,042.05	\$0.00	\$3,363,042.05
County Transportation	\$3,776,488.08	\$120,706.72	\$3,897,194.80
County OSBO / SLBE	\$990,992.97	\$0.00	\$990,992.97
PDT LNTP	\$2,168,175.75	\$0.00	\$2,168,175.75
PDT Operations	\$5,498,473.47	\$0.00	\$5,498,473.47
Dirt Road Paving Management	\$3,784,959.96	\$172,317.53	\$3,957,277.49
Planning and Delivery	\$23,444,842.66	\$0.00	\$23,444,842.66
Design	\$50,965,468.58	\$117,287.55	\$51,082,756.13
Right-of-Way	\$9,957,788.73	\$10,068.78	\$9,967,857.51
Utilities	\$21,773,181.73	\$21,003.83	\$21,794,185.56
Construction	\$148,165,001.48	\$3,647,917.54	\$151,812,919.02
Total Expenses	\$403,749,303.87	\$9,287,462.31	\$413,036,766.18

April 2020

## ATLAS ROAD WIDENING

Project 271 | Districts 10, 11

#### SCOPE

The proposed scope recommends a 3-lane (2 travel lanes with a center run) widened roadway from Bluff Road to Shop Road and then a 5-lane (4 travel lanes with a center turn lane) roadway from Shop Road to Garners Ferry Road. These improvements will accommodate bicyclists through the use of 4-foot on-street bike lanes and provide for pedestrians through the use of 5-foot sidewalks constructed behind the curb.



#### SCHEDULE

ACTIVITY NAME	2015	2016	2017	2018	2019	2020	2021	2022
Design								
Right of Way								
Utilities								
Construction								

#### COST STATUS

PHASE	*2020 Q2 ESTIMATE	EXPENDED TO DATE
Personnel	\$939,781.51	\$986,193.52
Design	\$2,301,635.53	\$1,721,607.47
Right of Way	\$3,209,443.88	\$3,138,100.14
Construction	\$30,454,098.88	\$0

#### PUBLIC STATUS

Based on Council's approval, this project will be descoped to only widening Atlas from 2 lanes to 5 lanes between Shop Rd. and Garners Ferry Rd. and to include pedestrian improvements only between Bluff Rd. and Shop Rd.

## Activities since last period: Activities for next period: Issues and resolutions:

Council approved descopes, OET contacted to provide cost to revise plans Finalize plans and prepare for advertisement None

## 272 BLUFF ROAD PHASE 2 IMPROVEMENT

Project 272 | District 10

#### SCOPE

The original project scope for the Bluff Road Phase 2 Improvements project was to widen Bluff Road to five lanes with bicycle and pedestrian accommodations. On June 05, 2018, Richland County Council approved to revise the project scope to only include constructing shared use paths on both sides of Bluff Road with asphalt resurfacing from National Guard Road/Berea Road to South Beltline Blvd. A second and third reading was not found.

SCDOT PIN: P028861 Project Length: 2.00 Mi District: 10 PM: Kim Toney Design: Parrish & Partners, LLC



#### SCHEDULE

ACTIVITY NAME	2015	2016	2017	2018	2019	2020	2021	2022
Design								
Right of Way								
Utilities								
Construction								

#### COST STATUS

PHASE	*2029 Q2 ESTIMATE	EXPENDED TO DATE
Personnel	\$192,573.71	\$181,976.11
Design	\$2,098,652.45	\$1,426,194.71
Right of Way	\$518,760.00	\$4,500.00
Construction	\$6,024,900.00	\$0

## PUBLIC STATUS

Based on Council's approval, this project will be descoped to installing a traffic signal at Bluff\Bluff Industrial, perform intersection improvements as needed, and then resurface the road.

Activities since last period:	Council approved descopes
Activities for next period:	Reach out to OET to finalize design
Issues and resolutions:	None

## BLYTHEWOOD ROAD WIDENING (SYRUP MILL ROAD TO I-77) Project 273 | District 2

#### SCOPE

The proposed scope recommends a 5-lane (4 travel lanes with a center turn lane) improvement from I-77 west to Syrup Mill Road. Provisions for bicycle and pedestrian accommodation are proposed through construction of offset, shared-use paths. This project also includes a double-lane roundabout at the intersection of Community Road and Cobblestone.

**SCDOT PIN:** P030152

Project Length: 0.80 Mi

District: 02

**PM:** Mohammed Al-Tofan

Design: Parrish & Partners, LLC



#### SCHEDULE

ACTIVITY NAME	2017	2018	2019	2020	2021	2022
Design						
Right of Way						
Utilities					-	
Construction						

### COST STATUS

PHASE	*2020 Q2 ESTIMATE	EXPENDED TO DATE
Personnel	\$316,630.32	\$236,731.23
Design	\$969,419.36	\$841,085.44
Right of Way	\$1,128,490.39	\$542,755.00
Construction	\$10,793,587.37	\$0

PUBLIC STATUS - This project was not recommended for descoping.

Activities since last period:	Council approved descopes
Activities for next period:	Reach out to OET to finalize design
Issues and resolutions:	7 parcels recommended for condemnation – under Legal review

## BLYTHEWOOD ROAD AREA IMPROVEMENTS

Project 274 | District 02

**SCDOT PIN: P038205** 

PM: Mohammed Al-Tofan

Design: Parrish & Partners, LLC

District: 02

#### SCOPE

The proposed scope recommends roadway improvements in the Blythewood Road area specific to a prioritized listing as provided by the Town of Blythewood.

- Priority #1- Widen and improve McNulty Street from Main Street to Blythewood Road;
- Priority #2- Widen, extend and improve Creech Road from Blythewood Road to Main Street;
- Priority #3- Widen and improve Blythewood Road from I-77 to Main Street;
- Priority #4- Widen and improve Blythewood Road from Syrup Mill to Fulmer Road.

Blythewood Road Area Improvements May data @2016 Google

## SCHEDULE

ACTIVITY NAME	2018	2019	2020
Design			

#### COST STATUS

PHASE	*2020 Q2 ESTIMATE	EXPENDED TO DATE
Personnel	\$44,263.59	\$404.80
Design	\$2,512,520.33	\$166,667.79
Right of Way	\$5,141,152.44	\$0
Construction	\$13,302,063.64	\$0

PUBLIC STATUS - Only priorities 1 and 2 will be completed. These priorities were not descoped.

Activities since last period:
Activities for next period:
Issues and resolutions:

Council approved descopes Reach out to OET to finalize design

## **BROAD RIVER RD. WIDENING**

Project 275 | District 01

#### SCOPE

The proposed scope recommends a 5-lane section (4 travel lanes and a center turn lane) between Royal Tower Drive and Dutch Fork Road. Bicycle and pedestrian accommodations shall include on-street bike lanes and sidewalks.

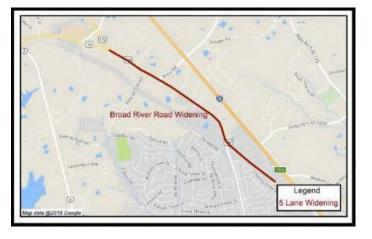
SCDOT PIN: P029344

Project Length: 2.50 Mi

District: 01

PM: Jeff McNesby

Design: CECS, Inc.



#### SCHEDULE

ACTIVITY NAME	2018	2019	2020
Design			

#### COST STATUS

PHASE	*2020 Q2 ESTIMATE	EXPENDED TO DATE
Personnel	\$319,311.30	\$207,898.50
Design	\$2,944,071.99	\$1,428,147.26
Right of Way	\$5,220,601.75	\$0
Construction	\$21,579,771.33	\$0

## PUBLIC STATUS

Based on Council's approval, this project will be descoped to widen the road to 3 lanes (2 driving lanes and a median) and also provide turning lanes at the intersections that are missing them at this time.

Activities since last period: Council approved descopes Activities for next period: Reach out to OET to finalize design Issues and resolutions:

## CLEMSON RD. WIDENING

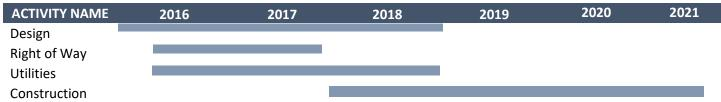
Project 276 | District 09,10

#### SCOPE

The proposed scope recommends a 5-lane section (4 travel lanes and a center turn lane) from Old Clemson Road to Sparkleberry Crossing with shared-use paths for bicyclists and pedestrians between Old Clemson Road and Chimneyridge Drive.



#### SCHEDULE



#### COST STATUS

PHASE	*2020 Q2 ESTIMATE	EXPENDED TO DATE
Personnel	\$587,138.26	\$218,970.24
Design	\$1,451,209.84	\$1,282,869.11
Right of Way	\$598,055.00	\$584,433.51
Construction	\$11,685,649.06	\$4,510,753.03

PUBLIC STATUS - Construction of the project is 65% complete. Construction activities throughout the project are underway including earthwork, storm drainage installation, utility relocations, installation of curb and gutter, shared use path, base installation and erosion control measures.

Activities since last period: Const. between Earth Rd and Cohn Rd, Waterline relocation Activities for next period: Rem. Existing waterline, const. between Chimney Ridge Dr and Earth Rd. Issues and resolutions:

## HARDSCRABBLE RD. WIDENING

Project 277 | District 02, 07, 08, 09

#### SCOPE

The proposed scope includes widening Hard Scrabble Road to four travel lanes and adding a center merge/turn lane. The project will extend from Farrow Road to Kelly Mill Road. Sidewalks, bicycle lanes, and intersection improvements are included. The Richland Penny Program is funding \$29.86 million towards this \$90 million construction contract. SCDOT/COATS is funding the remaining costs. This project is being managed by the South Carolina Department of Transportation (SCDOT) and the Richland Penny Program is providing limited CEI services.

Project Length: 7.20 MiDistrict: 02, 07, 08, 09PM: SCDOTConstruction: Palmetto Corp.



#### SCHEDULE



#### COST STATUS

PHASE	*2020 Q2 ESTIMATE	EXPENDED TO DATE
Construction	\$29,860,000.00	\$28,240,529.00

## PUBLIC STATUS

The South Carolina Department of Transportation (SCDOT) is managing this project and it is currently 40% complete. This project is scheduled for completion in Summer\Fall 2021.

## LEESBURG RD. WIDENING

Project Length: 3.70 Mi

**District:** 10, 11

PM: SCDOT

Project 278 | District 10,11

#### SCOPE

This project is being managed by the South Carolina Department of Transportation (SCDOT). The proposed improvements consist of widening Leesburg Road from a two-lane section to a five- lane section from Fairmont Road to Lower Richland Boulevard and to include sidewalks along a portion of the project. The proposed project includes two travel lanes in each direction, a two-way left turn lane, a bridge replacement over Mill Creek, intersection realignments, sidewalks, widened outside lanes, and curb and gutters. The Richland Transportation Program is funding \$4 million towards this estimated \$49 million construction contract (per the current SCDOT STIP). SCDOT/COATS will fund all remaining costs.



#### SCHEDULE

ΑCTIVITY NAME	2020	2021	2022
Construction			

#### COST STATUS

PHASE	*2020 Q2 ESTIMATE	EXPENDED TO DATE
Construction	\$4,000,000.00	\$0

#### PUBLIC STATUS

Construction is anticipated to begin in summer 2020.

## LOWER RICHLAND BLVD. WIDENING

Project 279 | District 11

### SCOPE

The proposed scope recommends a 5-lane section (4 travel lanes and a center turn lane) between Rabbit Run and Garners Ferry Road and will include bicycle and pedestrian accommodations.

**SCDOT PIN:** P038202

Project Length: 0.60 Mi

District: 11

PM: Ali Eliadorani

Design: Mead & Hunt



#### SCHEDULE



#### COST STATUS

PHASE	*2020 Q2 ESTIMATE	EXPENDED TO DATE
Personnel	\$47,713.61	\$14,066.82
Design	\$1,122,239.83	\$329,022.89
Right of Way	\$291,860.00	\$0
Construction	\$3,538,186.56	\$0

## PUBLIC STATUS

Based on Council's approval, this project will be descoped to perform intersection improvements by installing dedicated leftturn lanes at Garners Ferry and to install 5' sidewalks on both sides of the road from Rabbit Run to Garners Ferry.

Activities since last period: Council approved descopes Activities for next period: Reach out to OET to finalize design Issues and resolutions:

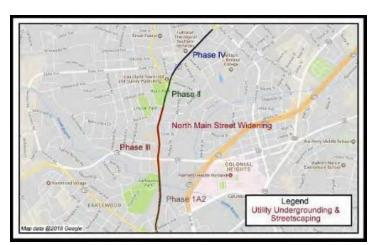
## N. MAIN ST. WIDENING

Project 280 | District 04

#### SCOPE

The proposed scope recommends improving the existing deteriorating roadway surface by repaving, improving roadway aesthetics by using imprinted and textured pavement stamping for designated crosswalks and landscape improvements where appropriate, improving night safety with street lighting, and improving pedestrian routes and crosswalks. Other proposed improvements include relocating overhead utilities to underground. In addition to \$35.4M in funding from the Richland Transportation Penny program (\$5.4M from Intersections), this project is also being funded with a \$16.7M Tiger Grant, a \$1.3M Federal Earmark and \$5.8M from the City of Columbia for water and sewer work.

Project Length: 1.70 Mi
District: 04
PM: Kim Toney
Design: City of Columbia
Construction: L-J Construction, Inc.



#### SCHEDULE

ACTIVITY NAME	2019	2020	2021	
Construction				

#### COST STATUS

PHASE	*2020 Q2 ESTIMATE	EXPENDED TO DATE
Personnel	\$5,166,392.96	\$4,163,784.29
Design	\$944,344.00	\$864,978.66
Right of Way	\$2,120,914.09	\$1,854,978.66
Construction	\$47,556,249.52	\$38,220,619.84

\* Note: Additional funding for this project includes a \$16.7M Tiger Grant, a \$1.3M Earmark, \$5.8M from City of Columbia for water and sewer work, and \$5.4M from Richland Penny Intersections.

PUBLIC STATUS - Construction is approx. 74% complete; utility relocation is approx. 95% complete; storm drainage installation is approx. 75% complete; concrete curb & gutter, sidewalks, and driveways are approx. 50% complete; street lighting installation is approx. 40% complete

Activities since last period: Contractor initiated retaining wall construction at Monticello Avenue intersection and in front of Pearson's Funeral Home

Activities for next period: New Traffic Pattern Expected at N. Main Street and Miller Avenue Issues and resolutions:

## PINEVIEW RD. WIDENING

Project 281 | District 10, 11

#### SCOPE

The proposed scope recommends a 3-lane (2 travel lanes with center turn lane) widened roadway from Bluff Road to Shop Road and a 5-lane (4 travel lanes with a center turn lane) roadway from Shop Road to Garners Ferry Road. These improvements will accommodate bicyclists through the use of 4 foot on-street bike lanes and provide for pedestrians through the use of 5 foot sidewalks constructed behind the curb.

SCDOT PIN: P029306 Project Length: 2.90 Mi District: 10, 11 PM: Rasheed Muwwakkil Design: TBD



#### SCHEDULE

ACTIVITY NAME	2020	2021	2022
Design			

#### COST STATUS

PHASE	*2020 Q2 ESTIMATE	EXPENDED TO DATE
Personnel	\$221,741.76	\$311,690.90
Design	\$2,187,333.23	\$1,596,932.65
Right of Way	\$954,220.50	\$0
Construction	\$4,636,704.51	\$0

## PUBLIC STATUS

Based on Council's approval, the scope will be revised to only widen Pineview between Shop and Garners Ferry to a 3 lane and to include bike/pedestrian improvements.

Activities since last period: Council approved descopes Activities for next period: Assign the project to an OET Issues and resolutions:

## POLO RD. WIDENING

Project 282 | District 08, 09, 10

#### SCOPE

The proposed scope recommends a three-lane (two lanes with center turn lane) widened roadway from Two Notch Road to Mallet Hill Road with bicycle and pedestrian accommodations.

SCDOT PIN: P038201

Project Length: 1.90 Mi

District: 08, 09, 10

PM: Allison Steele

Design: Cox & Dinkins, Inc.



#### SCHEDULE

ACTIVITY NAME	2020	2021	2022
Design			

#### COST STATUS

PHASE	*2020 Q2 ESTIMATE	EXPENDED TO DATE
Personnel	\$29,030.59	\$23,124.48
Design	\$1,163,223.33	\$308,546.00
Right of Way	\$1,740,987.06	\$0
Construction	\$7,666,759.02	\$0

#### PUBLIC STATUS

Based on Council's approval, the scope will be revised to only provide intersection improvements (turning lanes) at the locations of the four intersections (Polo Rd. with Two Notch Rd., Running Fox Rd., Miles Rd., and Mallet Hill Rd), and then include bikeways and 5' sidewalks

Activities since last period: Council approved descopes

Activities for next period: Reach out to the OET to pick back up the design with the descope.

## SHOP RD. WIDENING


Project 283 | District 10

#### SCOPE

The proposed scope recommends a 5-lane (4 travel lanes with a center turn lane) widened roadway with offset, shared use paths along both sides of the road (for bicycle and pedestrian accommodations) on Shop Road from George Rogers Boulevard to Mauney Drive.



#### SCHEDULE



#### COST STATUS

PHASE	*2020 Q2 ESTIMATE	EXPENDED TO DATE
Personnel	\$336,048.45	\$589,300.20
Design	\$2,670,089.57	\$1,899,542.35
Right of Way	\$6,689,668.88	\$104,265.00
Construction	\$22,050,941.35	\$0

## **PUBLIC STATUS**

Based on Council's approval, the scope will be revised to widen the road to a 3-lane (2 travel lanes and one median) and include the bike lanes and sidewalks.

Activities since last period: Council approved descopes

Activities for next period: Reach out to the OET to pick back up the design with the descope.

## SPEARS CREEK CHURCH RD. WIDENING

Project 284 | District 09 10

#### SCOPE

The proposed scope recommends a 5-lane (4 travel lanes and a center turn lane) section to accommodate the traffic between Two Notch Road and Percival Rd.

SCDOT PIN: P038203

Project Length: 2.20 Mi

District: 09 10

PM: Mohammed Al-Tofan

**Design:** Holt Consulting, Inc.



#### SCHEDULE

ACTIVITY NAME	2020	2021	2022
Design			

#### COST STATUS

PHASE	*2020 Q2 ESTIMATE	EXPENDED TO DATE
Personnel	\$71,541.37	\$199.83
Design	\$1,673,126.10	\$0
Right of Way	\$3,375,000	\$0
Construction	\$14,880,332.53	\$0

#### PUBLIC STATUS

Based on Council's approval, this project will be descoped to widen the road to a 3-lane in order to provide a median from Two Notch Rd. to Jacobs Mill Pond Rd.

Activities since last period: Council approved descopes

Activities for next period: Reach out to the OET to pick back up the design with the descope.

## BULL ST. AND ELMWOOD AVE. INTERSECTION

Project 293 | District 04

#### SCOPE

The proposed scope recommends that Elmwood Avenue have an additional lane constructed on the south side of Elmwood Avenue beginning at Marion Street and ending at the Bull Street intersection to provide eight lanes and a raised concrete median. The existing southbound right- turn lane from Bull Street to Elmwood Avenue is proposed to be converted to a channelized free flow movement. Bull Street is proposed to be restriped to add an additional northbound through lane and remove the southbound dedicated right turn onto Calhoun Street. The leg of Elmwood Avenue that is used as the entrance to the old Department of Mental Health Facility will retain the existing lane configurations.



ACTIVITY NAME	2018	2019	2020	2021	2022	2023
Design						
Right of Way						
Utilities					_	
Construction						

#### COST STATUS

PHASE	*2020 Q2 ESTIMATE	EXPENDED TO DATE
Personnel	\$76,060.75	\$40,683.87
Design	\$395,486.81	\$331,125.89
Right of Way	\$185,885.00	\$42,575.00
Construction	\$3,141,378.46	\$0

#### PUBLIC STATUS

The design for this project is complete.

Activities since last period: Council approved descopes. This project was not descoped.

Activities for next period: Receive SCDOT ATP and County Land Disturbance Permit

Issues and resolutions: ROW is still needed from the church at the intersection.

## CLEMSON RD. ABD SPARKLEBERRY LN. INTERSECTION

Project 295 | District 09, 10

#### SCOPE

The proposed scope recommends improvements to the Clemson Road and Sparkleberry Lane intersection to increase intersection capacity. The project limits along Clemson Road begin at the Corporate Park Drive/Frontage Road Intersection and end at Sparkleberry Crossing Road intersection and the limits along Sparkleberry Lane begin at Clemson Road and end at Mallet Hill Drive.

**SCDOT PIN:** P029311

District: 09, 10

PM: Allison Steele

Design: Cox & Dinkins, Inc.



#### SCHEDULE

ACTIVITY NAME	2018	2019	2020	2021	2022	2023
Design						
Right of Way						
Utilities						
Construction						

#### COST STATUS

PHASE	*2020 Q2 ESTIMATE	EXPENDED TO DATE
Personnel	\$497,493.97	\$544,653.84
Design	\$1,414,864.15	\$627,631.84
Right of Way	\$3,917,888.00	\$3,229,910.40
Construction	\$6,669,753.88	\$0

#### PUBLIC STATUS

A value engineering study was performed and has received approval from SCDOT.

Activities since last period: Council approved descopes. This project was not descoped except for the removal of SUPs.

Activities for next period: Reach out to OET to begin design of this project.

## GARNERS FERRY RD. AND HARMON RD. INTERSECTION

Project 297 | District 11

#### SCOPE

The proposed scope recommends that Garners Ferry Road be widened to provide a dedicated right turn lane onto Harmon Road. It is also proposed to provide widening along Harmon Road to provide turn lanes. No modifications to Horrell Hill Road are proposed with this project. A new traffic signal is to be installed with the proposed project.



COST STATUS

PHASE \*2020 Q2 ESTIMATE EXPENDED TO DATE

#### PUBLIC STATUS

Based on Council's approval, a traffic study will be performed in order to determine a suitable recommendation for this intersection.

Activities since last period: Council approved descopes. This project was descoped to only perform a detailed traffic study at this time.

Activities for next period: Reach out to OET to perform traffic study.

## NORTH SPRINGS RD. AND HARRINGTON RD. INTERSECTION

Project 301 | District 08, 09

#### SCOPE

The proposed scope recommends that North Springs Road be widened to provide a left turn lane for both the northbound and southbound directions while providing additional widening along Harrington Road to increase turning storage.

SCDOT PIN: P030841

District: 08, 09

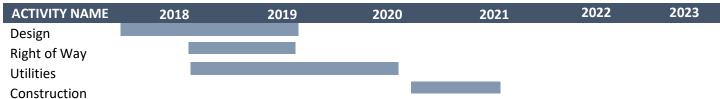
PM: Jeff McNesby

Design: Cox & Dinkins, Inc.

Construction: Palmetto Corp. of Conway



#### SCHEDULE



#### COST STATUS

PHASE	*2020 Q2 ESTIMATE	EXPENDED TO DATE
Personnel	\$48,920.97	\$37,114.74
Design	\$171,138.08	\$161,322.68
Right of Way	\$48,348.00	\$48,348.00
Construction	\$1,065,721.67	\$0

PUBLIC STATUS - NTP issued on 2\3\2020 and construction began February 2020.

Activities since last period: Temp. signage installed, and clearing, grubbing and silt fence installation completed

Activities for next period:

Issues and resolutions: Convey permanent ROW to SCDOT

## SCREAMING EAGLE RD. AND PERCIVAL RD. INTERSECTION

Project 303 | District 09, 10

#### SCOPE

The proposed scope recommends realigning Screaming Eagle Road to bring the angle of the intersection closer to 90 degrees which will improve safety as well as widening Screaming Eagle Road to provide left and right turn lanes to improve capacity. Percival Road will also be widened to provide a left turn lane onto Screaming Eagle Road.

#### **SCDOT PIN:** P030840

District: 09, 10

**PM:** Mohammed Al-Tofan

**Design:** Cox & Dinkins, Inc.



#### SCHEDULE

ACTIVITY NAME	2018	2019	2020	2021	2022	2023
Design						

#### COST STATUS

PHASE	*2020 Q2 ESTIMATE	EXPENDED TO DATE
Personnel	\$64,284.54	\$58,383.94
Design	\$307,217.50	\$225,881.71
Right of Way	\$22,525.00	\$22,525.00
Construction	\$1,205,972.96	\$0

#### PUBLIC STATUS

Based on Council approval, this project will be descoped to leaving it in its current location and improve the current intersection by adding a turning lane to address the LOS at the 4<sup>th</sup> leg, which is the only one with capacity issues. Install the traffic signal as planned.

Activities since last period: Council approved descopes.

Activities for next period: Reach out to OET to revise design.

## SHOP RD. EXTENSION PHASE 2

Project 324 | District 10, 11

#### SCOPE

The proposed scope recommends extending Shop Road, from its Phase 1 terminus at S-960 (Longwood Road), east and north easterly to its future terminus at the intersection of US Route 378 (Garners Ferry Road) / S-222 (Trotter Road / Old Hopkins Road). The proposed new location roadway will consist of a two-lane with four-foot shoulder and ditch section. The project also includes three new location bridges.



#### SCHEDULE

ACTIVITY NAME	2018	2019	2020	2021	2022	2023
Design						

#### COST STATUS

PHASE	*2020 Q2 ESTIMATE	EXPENDED TO DATE
Personnel	\$87,194.10	\$70,002.85
Design	\$2,916,524.00	\$827,283.65
Right of Way	\$4,155,000.00	\$0
Construction	\$32,954,069.41	\$0

#### PUBLIC STATUS

Based on Council approval, this project has been descoped to proceed with Alternate 4 from Shop Rd. Ext. Ph. 1 to Montgomery Ln. and then allow traffic to continue on Montgomery. Also, perform any needed intersection improvements along Montgomery\Old Hopkins, and add improve safety at existing railroad crossing.

Activities since last period: Council approved descopes.

Activities for next period: Assign to OET to begin design.

## INNOVISTA – GREENE ST. PHASE 2

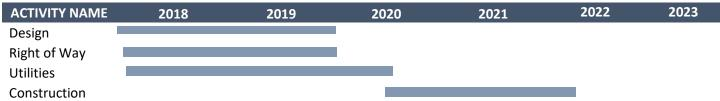
Project 321 | District 05

#### SCOPE

This project consists of converting Greene Street from a 4-lane and 2-lane roadway to a 3-lane curb and gutter roadway with sidewalks and dedicated bike lanes from Huger Street to Gadsden Street. Additionally, this project includes a new bridge over the Norfolk Southern and CSX railroads to reconnect Greene Street. The project also includes permanently closing Devine Street between Pulaski Street and Gadsden Street and Gadsden Street behind the USC Greek Village at the Norfolk Southern crossings once the Greene Street roadway and bridge are open to traffic.



#### SCHEDULE



#### COST STATUS

PHASE	*2020 Q2 ESTIMATE	EXPENDED TO DATE
Personnel	\$713,068.36	\$615,813.63
Design	\$1,322,404.00	\$1,340,284.52
Right of Way	\$2,098,821.00	\$1,846,514.55
Construction	\$19,083,855.42	\$474,063.02

PUBLIC STATUS - Construction is approximately 5% complete. Utilities continue relocating. Storm drainage installation is in progress. There are three (3) change orders so far that makes the original contract amount of \$16,060,530.35 to a total contract amount of \$16,116,505.38.

Activities since last period: Drainage installation, bridge work began, gas relocation began, overhead power lines relocation completed, duct bank installation began

Activities for next period: Excavate for install bridge footings, finalize gas relocation

Issues and resolutions: CSX flagger delay

## **BROAD RIVER CORRIDOR NIP**

Project 330 | District 02, 04, 05

#### SCOPE

The scope of the proposed neighborhood improvement project(s) will be determined in Phase 1 (concept phase) of this project. Project(s) and scope options will be selected directly from the approved Richland County Neighborhood Master Plan and refined based upon public and stakeholder input and available funding.

District: 02, 04, 05

PM: Allison Steele

Design: Parrish & Partners, LLC



#### SCHEDULE

ACTIVITY NAME	2018	2019	2020	2021	2022	2023
Design						

#### COST STATUS

PHASE	*2020 Q2 ESTIMATE	EXPENDED TO DATE
Personnel	\$17,659.29	\$1,170.89
Design	\$2,000,000.00	\$99,204.58
Right of Way	\$5,600,000.00	\$0
Construction	\$14,200,397.71	\$0

#### PUBLIC STATUS

The Concept Report was completed on April 8, 2019 and approved by County Council on May 7, 2019. The plan proposes intersection improvements at Bush River Rd., St. Andrews Rd., and Greystone Blvd.

Activities since last period: Council approved descopes. This project was not descoped except for the removal of landscaped medians, mast arms, and lighting.

Activities for next period: Reach out to OET to begin design.

## **BROAD RIVER RD. NIP**

Project 325 | District 04

#### SCOPE

The Broad River Neighborhood Master Plan includes four projects that are included in the Transportation Penny Program. The four projects, selected through a process of public input, include sidewalks and some streetscape enhancements. The projects included are: McRae Street Sidewalk, Gibson Street Sidewalk, Pearl Street Sidewalk and Hart Street Sidewalk. The design of this project was delivered in two phases: Phase 1 consisted of developing a conceptual report outlining proposed scope of work based on stakeholder and public input. Phase 2 consisted of implementation and development of final design according to the recommendations from Phase 1.



#### SCHEDULE

ACTIVITY NAME	2015	2016	2017	2018	2019	2020
Design			1			
Construction						

#### COST STATUS

PHASE	*2020 Q2 ESTIMATE	EXPENDED TO DATE
Personnel	\$78,619.03	\$85,897.04
Design	\$278,709.85	\$230,472.27
Right of Way	\$3,360.00	\$3,360.00
Construction	\$941,298.50	\$663,085.71

#### PUBLIC STATUS

A final walkthrough was held, and the contractor is in the process of addressing punchlist items.

Activities since last period: The issues with the irrigation system have been resolved and the final walk through completed. Activities for next period: Contractor will resolve discrepancies and project will be closed out. Issues and resolutions:

## CANDLEWOOD NIP

Project 327 | District 08

#### SCOPE

The scope of the proposed neighborhood improvement project was determined in Phase 1 (concept phase) of this project. The project scope was selected directly from the approved Richland County Neighborhood Master Plan and refined based on public and stakeholder input and available funding. Phase 2 includes design and construction of the following: 1) Harrington Drive Sidewalk, 2) Athena Drive Sidewalk, and 3) Green Springs Drive Sidewalk. Phase 3 includes design and construction of the following: 1) Arcola Drive Sidewalk, 2) Concourse Drive Sidewalk, and 3) N. Chateau Drive Sidewalk.

Project Length: 2.23 MiDistrict: 08PM: Kim ToneyDesign: CECS, Inc.Construction: AOS Specialty (Ph. 2)\Corley (Ph. 3)



#### SCHEDULE

ACTIVITY NAME	2015	2016	2017	2018	2019	2020
Design						
Utilities						
Construction						

#### COST STATUS

PHASE	*2020 Q2 ESTIMATE	EXPENDED TO DATE
Personnel	\$86,856.34	\$64,601.54
Design	\$175,860.83	\$144,857.37
Right of Way	\$10,000.00	\$0
Construction	\$1,032,297.99	\$805 <i>,</i> 130.63

#### PUBLIC STATUS

Construction of 5' wide sidewalk is complete.

Activities since last period: Final Walkthrough

Activities for next period: Project Closeout

## **CRANE CREEK NIP**

Project 328 | District 04, 07

#### SCOPE

The scope of this project was determined in Phase 1 (concept phase) and was selected directly from the approved Richland County Neighborhood Master Plan and refined based public and stakeholder input and available funding. The project will be further broken down into two phases. Phase 2 will include (1) new sidewalk and streetscape improvements along Blue Ridge Terrace, Heyward Brockington Road, and Crane Church Road; and (2) streetscape improvements along Monticello Road. Phase 3 will include new sidewalks along Dakota Drive, Seagull Lane, Roberson Street, and Lincolnshire North Drive.

Project Length: 11.13 Mi

District: 04, 07

PM: Rasheed Muwwakkil, Sr.

Design: Cox & Dinkins, Inc.



#### SCHEDULE



#### COST STATUS

PHASE	*2020 Q2 ESTIMATE	EXPENDED TO DATE
Personnel	\$84,886.07	\$39,540.60
Design	\$2,076,000.00	\$558,272.84
Right of Way	\$71,500.00	\$0
Construction	\$4,735,315.94	\$0

## PUBLIC STATUS

The Concept Report was completed and approved by County Council on April 2, 2019. Design services for Blue Ridge Terrace, Heyward Brockington Road, and Crane Church Road are ongoing and are approximately 70% complete.

Activities since last period: : Council approved descopes. This project was not descoped except for the removal of landscaped medians, streetscaping, and lighting.

Activities for next period: OET to complete design.

## DECKER\WOODFIELD NIP

Project 326 | District 03, 08, 10

#### SCOPE

The scope of the proposed neighborhood improvement project was determined in Phase 1 (concept phase) of this project. The project scope was selected directly from the approved Richland County Neighborhood Master Plan and refined based on public and stakeholder input and available funding. The project will be further broken down into two phases. Phase 2 will include design and plan development for Brookfield Sidewalk, Faraway Sidewalk and the Chatsworth Pedestrian Connector. Phase 3 will include Decker Blvd Streetscape improvements including intersection improvements along Decker Blvd.

Project Length: 4.00 Mi

District: 03, 08, 10

PM: Mohammed Al-Tofan

**Design:** Holt Consulting Co.



#### SCHEDULE



#### COST STATUS

PHASE	*2020 Q2 ESTIMATE	EXPENDED TO DATE
Personnel	\$178,103.35	\$96,334.35
Design	\$1,027,869.40	\$708,269.42
Right of Way	\$970,020.00	\$8,520.00
Construction	\$5,824,007.25	\$0

## PUBLIC STATUS

Two public meetings have been conducted to-date to determine project scope as part of Ph. 1. Phase 2 design is approximately 99% complete and includes final construction plans of Brookfield Sidewalk, Faraway Sidewalk and Chatsworth Connector. Right-of-Way acquisition for Faraway Drive Sidewalk is complete. Phase 3 design is approximately 50% complete and includes Decker Blvd Streetscape and Decker Blvd Intersection Improvements.

Activities since last period: Council approved descopes. This project was not descoped except for the removal of landscaped medians, streetscaping, and lighting.

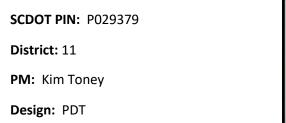
Activities for next period: OET to complete design.

### SERN NIP

Project 318 | District 11

#### SCOPE

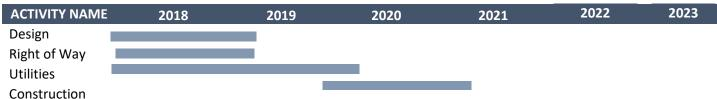
The Southeast Richland Neighborhood Master Plan includes three projects that are included in the Transportation Penny Program. The three projects are: (1) Multi-use path on Rabbit Run from Garners Park Road to Lower Richland Blvd; (2) Multi-use path on Lower Richland Blvd from Rabbit Run to the High School; (3) Garners Park Road: 2-lane road on new location from US 76/378 (Garners Ferry Road)/Garners Ferry Sports Complex to S-2089 (Rabbit Run), approximately 0.5 miles. A fourth project was included to correct an existing drainage problem with Rabbit Run.



Construction: McClam and Associates



#### SCHEDULE



#### COST STATUS

PHASE	*2020 Q2 ESTIMATE	EXPENDED TO DATE
Personnel	\$227,089.54	\$272,171.96
Design	\$591,370.04	\$521,579.47
Right of Way	\$263,856.43	\$263,856.43
Construction	\$5,613,684.00	\$2,043,536.31

#### PUBLIC STATUS

Construction of the project is approximately 40% complete.

Activities since last period:

Activities for next period:

## TRENHOLM ACRES\NEWCASTLE NIP

Project 329 | District 03

#### SCOPE

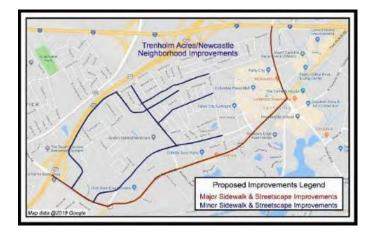
The scope of the proposed neighborhood improvement project(s) will be determined in Phase 1 (concept phase) of this project. Project(s) and scope options will be selected directly from the approved Richland County Neighborhood Master Plan and refined based upon public and stakeholder input and available funding.

#### Project Length: 8.83 Mi

District: 03

PM: Mohammed Al-Tofan

Design: Mead & Hunt



#### Name District(s) Status 1 Claudia Drive Sidewalk (Humphrey Dr to Roof St) 03 **Design Phase** 2 Humphrey Drive Sidewalk (Shakespeare Rd to Parkingson Dr) 03 **Design Phase** 3 Nancy Avenue Sidewalk (Humphrey Dr to Roof St) **Design Phase** 03 4 Shakespeare Road Sidewalk (Fontaine Rd to Roof St) 03 **Design Phase** 5 Sprott Street Sidewalk (Humphrey Dr to Hearn Dr) 03 Design Phase 6 Warner Drive Sidewalk (Fontaine Rd to Westmore Dr) 03 **Design Phase** 7 Westmore Drive Sidewalk (Frontage Rd to Humphrey Dr) 03 **Design Phase**

#### SCHEDULE

ACTIVITY NAME	2018	2019	2020	)
Design				
COST STATUS				
PHASE	*2020 Q2 ESTIMATE	EXPENDED T	TO DATE	
	40.000.00			
Personnel	\$9,893.09	-	\$2,343.36	
Design	\$697,000.00	\$10	09,525.04	
Right of Way	\$14,000.00		\$0	
Construction	\$5,573,106.91		\$0	

## PUBLIC STATUS

Activities since last period: Council approved descopes. This project was descoped to remove landscaped medians.

Activities for next period: Assign OET to begin design

### COLUMBIA MALL GREENWAY

Project 131 | District 03, 08

### SCOPE

The proposed project is a greenway which bypasses the congested areas around Columbia Mall, beginning at Trenholm Road North of O'Neil Ct. to Trenholm Road South of Dent Middle School.

### Project Length: 1.2 Mi

District: 03, 08

PM: Allison Steele

Design: TBD



### SCHEDULE

ACTIVITY NAME	2018	2019	2020	2021	2021 2022
Design					
COST STATUS					
PHASE	*2020 Q2 ESTIMATE	EXPENDED T	O DATE		
Personnel	\$2,864.24		έΩ		
Design	\$2,864.24 \$100,000.00		\$0 \$0		
Right of Way	\$25,000.00		\$0 \$0		
Construction	\$520,591.76		\$0		

### PUBLIC STATUS

County Council held a Greenway Work Session on July 23, 2019 regarding reallocation of funds within the Greenway Program. At the October 1, 2019 County Council meeting, Council decided that approval of the Greenway Recommendations requires three readings and a public hearing. All readings have been approved.

Activities since last period: Greenway Information Meeting was held on March 11, 2020

Activities for next period: Assign OET to begin design

### CRANE CREEK GREENWAY

Project 133 | District 04

### SCOPE

The scope of the proposed Greenway(s) will be determined in Phase 1 (concept phase) of this project and refined based on public and stakeholder input and available funding. Proposed project sections include: 1) Section A: Canal Riverwalk to Monticello Rd; 2) Section B: Canal Riverwalk to Mountain Drive; 3) Section C: Canal Riverwalk to CIU campus.

### Project Length: 0.76 Mi.

District: 04

PM: Mohammed Al-Tofan

Design: Cox & Dinkins, Inc.



#### SCHEDULE

ACTIVITY NAME	2018	2019	2020	2021	2022	2023
Design						

### COST STATUS

PHASE	*2020 Q2 ESTIMATE	EXPENDED TO DATE
Personnel	\$24,629.72	\$0
Design	\$313,820.51	\$124,583.12
Right of Way	\$176,000.00	\$0
Construction	\$1,760,997.02	\$0

### PUBLIC STATUS

The Concept Report was completed on February 15, 2019 and approved by County Council on April 2, 2019. County Council held a Greenway Work Session on July 23, 2019 regarding reallocation of funds within the Greenway Program. Council has approved changes at all three readings. Only Section B will be constructed and funding from Sections A and C will be transferred to this phase.

Activities since last period: Greenway Information Meeting was held on March 11, 2020

Activities for next period: Prepare full design scope and select the On-Call Engineering Team and negotiate the contract with the selected On-Call Engineering Team.

### **GILLS CREEK GREENWAY**

Project 136 | District 06

### SCOPE

The scope of this project was identified in Phase 1 (concept phase) of this project, and was based on public and stakeholder input, impact studies, and costs. Phase 2 scope includes approximately two thousand five hundred (2,500) linear feet of a greenway and trail with boardwalks and supporting facilities that extend along Gills Creek from S-2205 (Beecliff Drive) to S-407 (Mikell Lane). Phase 3 scope includes approximately two thousand four hundred fifty (2,450) linear feet of a greenway and trail with boardwalks and supporting facilities that extend along Gills Creek from SC 760 (Fort Jackson Boulevard) to S-2205 (Beecliff Drive).



#### 

### COST STATUS

PHASE	*2020 Q2 ESTIMATE	EXPENDED TO DATE
Personnel	\$77,373.51	\$34,247.87
Design	\$906,661.53	\$416,286.24
Right of Way	\$0	\$0
Construction	\$4,392,688.96	\$0

### PUBLIC STATUS

Council held a Greenway Work Session on July 23, 2019 regarding reallocation of funds within the Greenway Program. Council has approved changes at all three readings. Only Section A will be constructed and funding from Sections B and C will be transferred to this phase.

Activities since last period: Greenway Information Meeting was held on March 11, 2020 Activities for next period: Have OET finalize design.

Issues and resolutions: Plans need revision to extend greenway to Timberlane Dr.

### POLO RD\WINDSOR LAKE GREENWAY

Project 140 | District 08

### SCOPE

The scope of the proposed Greenway(s) will be a new 4,000 LF greenway from Windsor Lake Boulevard to the intersection of Alpine Road and Polo Road.

Project Length: 0. District: 08 PM: Ali Eliadorani Design: TBD			Of Provide a Fust Part	Columbia Columbia Columbia	Are for Are for Are for Polo/Windsor Lake Greenway where Creenway Cortex Soft/000 Cortex Soft/000 C	
SCHEDULE						
ΔΟΤΙΛΙΤΥ ΝΙΔΜΕ	2010	2010	2020	2021	2022	2023

#### S

ACTIVITY NAME	2018	2019	2020	2021	2022	2023
Design						

### COST STATUS

PHASE	*2020 Q2 ESTIMATE	EXPENDED TO DATE
Personnel	\$4,596.64	\$0
Design	\$196,308.96	\$0
Right of Way	\$35,000.00	\$0
Construction	\$371,052.40	\$0

### PUBLIC STATUS

Council held a Greenway Work Session on July 23, 2019 regarding reallocation of funds within the Greenway Program. Council has approved changes at all three readings. This project did not have changes to the scope; however, Council did approve to not proceed with the Dutchman Blvd. and the Old Leesburg Greenways so their funding will be added to this project.

Activities since last period: Greenway Information Meeting was held on March 11, 2020

Activities for next period: Assign the project to an OET

### SMITH\ROCKY BRANCH GREENWAY

Project 143 | District 04

### SCOPE

The scope of the proposed Greenway(s) will be determined in Phase 1 (concept phase) of this project and refined based on public and stakeholder input and available funding. Proposed project sections include: 1) Section A: Northern Three Rivers to Clement Road; 2) Section B: Clement Road to Colonial Drive;

3) Section C: Granby Park to Gervais Street.

 Project Length: 1.70 Mi.

 District: 04

 PM: Rasheed Muwwakkil, Sr.

 Design: Holt Consulting, Inc.

 Image: More and Carding State and Card

#### SCHEDULE

ACTIVITY NAME	2018	2019	2020	2021	2022	2023
Design						

### COST STATUS

PHASE	*2020 Q2 ESTIMATE	EXPENDED TO DATE
Personnel	\$33,031.85	\$0
Design	\$578,592.00	\$139,691.80
Right of Way	\$320,000.00	\$0
Construction	\$1,815,997.15	\$0

### PUBLIC STATUS

Council held a Greenway Work Session on July 23, 2019 regarding reallocation of funds within the Greenway Program. Council has approved changes at all three readings. Only Section C will be constructed and funding from Sections A and B will be transferred to this phase.

Activities since last period: Greenway Information Meeting was held on March 11, 2020

Activities for next period: Have OET restart design on this project

### THREE RIVERS GREENWAY

Project 144 | District 05

### SCOPE

The proposed Three Rivers Greenway Extension Ph. 1 project incorporates an 8-foot-wide concrete trail that undulates from I-26 along the Saluda River, and continues past Riverbanks Zoo to the confluence of the Saluda and Broad Rivers. Features of the greenway will include boardwalks, a maintenance building, security lighting, renovated boat ramp, parking lot, environmentally friendly public restrooms, signage and information kiosks.



#### SCHEDULE

ACTIVITY NAME	2015	2016	2017	2018	2019	2020
Design						
Right of Way						
Utilities			_			
Construction						

#### COST STATUS

PHASE	*2020 Q2 ESTIMATE	EXPENDED TO DATE
Personnel	\$746,120.11	\$573,511.22
Design	\$99,194.00	\$89,699.66
Right of Way	\$192,040.00	\$50,340.00
Construction	\$6,864,887.89	\$6,521,473.38

#### **PUBLIC STATUS**

Construction of the project is approximately 95% complete. Finalization of design and construction of approximately 500 feet of the concrete trail adjacent to the railroad continues due to requirements of the railroad.

Activities since last period: Fire\Rescue building completed

Activities for next period: As-builts\surveys, Connection to Boyd Island, Obtain CSX approval to construct in their ROW

Issues and resolutions: Project needs to be turned over to City

### ALPINE RD. SIDEWALK (TWO NOTCH RD TO PERCIVAL RD)

Project 146 | District 03, 08, 10

### SCOPE

Scope includes resurfacing of Alpine Rd from Two Notch Rd to Percival Rd and a sidewalk will be constructed on one side. Project includes SCDOT resurfacing funds.

Project Length: 2.4 Mi.

District: 03, 08, 10

PM: Rasheed Muwwakkil, Sr.

**Design:** Mead & Hunt



#### SCHEDULE



### COST STATUS

PHASE	*2020 Q2 ESTIMATE	EXPENDED TO DATE
Personnel	\$39,547.64	\$50,497.55
Design	\$620,000.00	\$307,716.52
Right of Way	\$29,176.80	\$20,730.00
Construction	\$4,604,864.33	\$178,326.86

\* Note: Funding includes \$803K in Federal Resurfacing funds and a \$180K Federal TAP Grant. Note: Referendum amount includes Sidewalk and Bikeway project funds.

### PUBLIC STATUS

Right-of-Way acquisition was certified on September 10, 2019. The PDT submitted a design Service Order Modification to the County on July 1, 2019 which was approved on September 24, 2019. The On-Call Engineering Team (OET) is finalizing the drainage report and will submit to PDT on October 11, 2019. PDT will in turn submit to SCDOT and request for authorization to proceed to construction.

### Activities since last period:

Activities for next period: OET to finalize plans, obtain ATP and MS4 Permit

### HARRISON RD. SIDEWALK (TWO NOTCH RD TO FOREST DR)

Project 164 | District 03

### SCOPE

Project consists of a 5 ft. wide sidewalk on one side of Harrison Road from Two Notch Road to Forest Drive.

Project Length: 1.2 Mi.

District: 03

PM: Rasheed Muwwakkil, Sr.

Design: Mead & Hunt

**Construction:** AOS Specialty



#### SCHEDULE

ACTIVITY NAME	2016	2017	2018	2019	2020	2021
Design						
Right of Way						
Utilities						
Construction						

#### COST STATUS

PHASE	*2020 Q2 ESTIMATE	EXPENDED TO DATE
Personnel	\$36,957.74	\$56,749.38
Design	\$270,000.00	\$216,755.88
Right of Way	\$96,240.00	\$92,165.00
Construction	\$1,507,122.22	\$251,042.05

PUBLIC STATUS - The pre-construction meeting for the project. The contractor is working on submittals and marking the right of way.

Activities since last period:

Activities for next period:

### PERCIVAL RD. SIDEWALK (FOREST DR TO DECKER BLVD)

Project 178 | District 06, 08, 10

### SCOPE

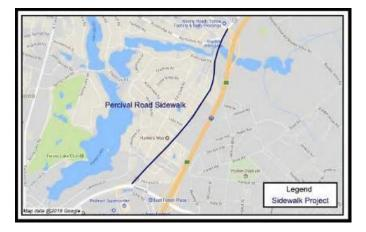
Project consists of a 5 ft. wide concrete sidewalk on one side along Percival Road from Forest Drive to Decker Boulevard.

#### Project Length: 1.5 Mi.

District: 06, 08, 10

PM: Mohammed Al-Tofan

Design: Holt Consulting



#### SCHEDULE

ACTIVITY NAME	2016	2017	2018	2019	2020	2021
Design						
Right of Way						
Utilities						
Construction						

### COST STATUS

PHASE	*2020 Q2 ESTIMATE	EXPENDED TO DATE		
Personnel	\$40,960.87	\$152,274.07	*	Note: Funding for this project includes \$2.5M in CTC funds.
Design	\$344,353.20	\$237,419.20		
Right of Way	\$7,140.00	\$1,350.00		
Construction	\$2,076,995.18	\$0		

### PUBLIC STATUS

70% Complete Final Right-of-Way plans have been prepared. Subsurface utility engineering services are complete. Service Order modification request from On-Call Engineering Team (OET) was submitted to County on September 19, 2019. Modification was requested due to analysis of new proposed drainage analysis. Waiting on Staff Augmentation contracts to be executed so that a new ROW manager can work on any ROW needed for this project.

#### Activities since last period:

Activities for next period:

### POLO RD. SIDEWALK (MALLET HILL RD TO ALPINE RD)

Project 180 | District 08, 09, 10

### SCOPE

Project consists of a shared-use path along the north side of Polo Rd. from Alpine Rd. to Mallet Hill Rd.

Project Length: 1.7 Mi.

District: 08, 09, 10

PM: Mohammed Al-Tofan

Design: Mead & Hunt

**Construction:** Palmetto Sitework



#### SCHEDULE

ACTIVITY NAME	2016	2017	2018	2019	2020	2021
Design						
Right of Way		-				
Utilities						
Construction					-	

#### COST STATUS

PHASE	*2020 Q2 ESTIMATE	EXPENDED TO DATE
Personnel	\$64,821.09	\$54,919.71
Design	\$235,000.00	\$181,159.52
Right of Way	\$251,690.00	\$208,458.88
Construction	\$2,076,200.79	\$491,000.02

PUBLIC STATUS - Construction began on March 23, 2020.

Activities since last period: Utility coord. and relocation, earthwork, drainage installation

Activities for next period: Begin sidewalk installation

**Issues and resolutions:** Many utility conflicts which require continuous coordination with all utilities including City of Columbia and SCDOT.

### SIDEWALK PACKAGE S-6 SCHOOL HOUSE RD\MAGNOLIA ST

Project 589 | District 08, 09, 10

### SCOPE

The scope of work for Sidewalk Package "S6" includes the construction of a sidewalk along one side of Magnolia Street (from Pinehurst Road to Two Notch Road) and School House Road (from Two Notch Rd to Ervin St).

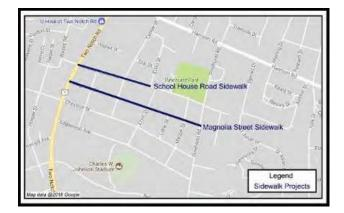
Project Length: 0.69 Mi.

District: 03

PM: Allison Steele

Design: Mead & Hunt

**Construction:** Armstrong Contractors



#### SCHEDULE

ACTIVITY NAME	2016	2017	2018	2019	2020	2021
Design						
Right of Way						
Utilities						
Construction						-

#### COST STATUS

PHASE	*2020 Q2 ESTIMATE	EXPENDED TO DATE
Personnel	\$38,459.28	\$16,587.51
Design	\$131,427.01	\$130,214.44
Right of Way	\$8,300.00	\$4,950.00
Construction	\$681,647.13	\$678,802.21

#### **PUBLIC STATUS**

Construction is 99% complete.

Activities since last period: A final walkthrough was held and a punchlist was created.

Activities for next period: An existing drainage issue at 2725 Magnolia will need to be addressed by the OET

Issues and resolutions: Once the OET comes up with a solution, Armstrong will need to submit a CO 4 to construct

### SIDEWALK PACKAGE S-10 CLEMSON RD. PH. 1 SIDEWALK

Project 769 | District 09, 10

### SCOPE

Project scope includes the design and construction of 5-foot concrete sidewalks along the following road: Clemson Road Phase 1 (Frontage Rd to Percival).

Project Length: 0.41 Mi.

District: 09, 10

PM: Rasheed Muwwakkil, Sr.

Design: PDT



#### SCHEDULE

ACTIVITY NAME	2018	2019	2020	2021	2022	2023
Construction						

### COST STATUS

PHASE	*2020 Q2 ESTIMATE	EXPENDED TO DATE
Personnel	\$11,310.12	\$227.34
Design	\$36,593.20	\$0
Right of Way	\$2,859.18	\$0
Construction	\$341,293.24	\$18,310.37

#### PUBLIC STATUS

Design was completed by the PDT, and a draft bid package is available.

### Activities since last period:

Activities for next period: Finalize bid package, check on SCDOT ATP and MS4 permit

### SIDEWALK PROGRAM

Project 41

### SCOPE

Scope includes the planning, design and construction of sidewalks in Richland County as identified in the 2012 Transportation Sales Tax Referendum.

1 Alpine Rd Sidewalk (Two Notch Rd to Percival Rd)	3, 8, 10	2021 Construction
2 Leesburg Rd. Sidewalk (Garners Ferry Rd to Semmes Rd)	11	2021 Construction
3 Percival Rd Sidewalk (Forest Dr to Decker Blvd)	6	2021 Construction
4 Polo Rd Sidewalk (Mallet Hill Rd to Alpine Rd)	8, 9, 10	Under Construction
5 Clemson Rd Sidewalk (Two Notch Rd to Percival Rd)	9, 10	Available to construct
6 Harrison Rd Sidewalk (Two Notch Rd to Forest Dr)	3	Under Construction
7 Clemson Rd Sidewalk (Longtown Rd to Two Notch Rd)	7, 8, 9	Project Complete
8 Atlas Rd Sidewalk (Fountain Lake Way to Garners Ferry Rd)	11	Construct with Widening
9 Prospect Rd Sidewalk (Wilmot Ave to Yale St)	5	Deferred by Council based on public input
10 Shandon St Sidewalk (Rosewood Dr to Heyward St)	5	Deferred by Council based on public input
11 Shandon St Sidewalk (Wilmot Ave to Wheat St)	5	Deferred by Council based on public input
12 Bluff Rd Sidewalk (Rosewood Dr to Beltline Blvd)	10	In Design. Construct with Widening.
13 Broad River Rd Sidewalk (Royal Tower Rd to Woodrow St)	1	In Design. Construct with Widening.
14 Lower Richland Sidewalk (Rabbit Run Rd to Garners Ferry Rd)	11	In Design. Construct with Widening.
15 Polo Rd Sidewalk (Two Notch Rd to Mallet Hill Rd)	8, 9, 10	In Design. Construct with Widening.
16 Sunset Dr Sidewalk (Elmhurst Rd to River Dr)	4	Design underway. 2020 Construction.
17 Magnolia St Sidewalk (Two Notch Rd to Pinehurst Rd)	3	Project Complete
18 School House Rd Sidewalk (Two Notch Rd to Ervin St)	3	Under Construction
19 Koon Rd Sidewalk (Malinda Rd to Farmview St)	3	Project Complete
20 Assembly St Sidewalk (Whaley St to Beltline Blvd)	5, 10	Planning (pending approval)
21 Broad River Rd Sidewalk (Harbison Blvd to Bush River Rd)	2, 4, 5	Planning (pending approval)
22 Broad River/LMB Sidewalk (I-26 to Harbison Blvd)	2	Planning (pending approval)
23 Fort Jackson Blvd Sidewalk (Wildcat Rd to I-77)	6	Planning (pending approval)
24 Huger St Sidewalk (Blossom St to Gervais St)	5	Planning (pending approval)
25 Two Notch Rd Sidewalk (Alpine Rd to Spears Creek Church)	3, 7, 8, 9	Planning (pending approval)
26 Blossom St. Sidewalk (Williams St to Huger St)	5	Project Complete
27 Blythewood Rd Sidewalk (I-77 to Main St)	2	Project Complete
28 Bratton St Sidewalk (King St to Maple St)	5	Project Complete
29 Broad River Rd Sidewalk (Greystone Blvd to Broad River	4, 5	Project Complete
30 Calhoun St Sidewalk (Gadsden St to Wayne St)	4	Project Complete
31 Colonial Dr Sidewalk (Harden St to Academy St)	4	Project Complete
32 Columbiana Dr Sidewalk (Lex. Co. Line to Lake Murray Blvd)	2	Project Complete
33 Franklin St Sidewalk (Sumter St. to Bull St)	4	Project Complete
34 Gervais St. Sidewalk (Gist St. to 450' w Gist)	5	Project Complete
35 Gervais St. Sidewalk (Gist St. to Huger St.)	5	Project Complete
36 Grand St Sidewalk (Shealy St to Hydrick St)	4	Project Complete
37 Jefferson St Sidewalk (Sumter St. to Bull St)	4	Project Complete

38 Laurel St Sidewalk (Gadsden St to Pulaski St)	4, 5	Project Complete
Name	District	Status
	(s)	
39 Lincoln St Sidewalk (Heyward St to Whaley St)	5	Project Complete
40 Lyon St Sidewalk (Gervais St. to Washington St)	5	Project Complete
41 Maple St Sidewalk (Kirby St to Gervais St)	6	Project Complete
42 Mildred Ave Sidewalk (Westwood Ave to Duke Ave)	4	Project Complete
43 Pelham Dr Sidewalk (Gills Creek Pkwy to Garners Ferry Rd)	6	Project Complete
44 Pinehurst Rd Sidewalk (Harrison Rd to Forest Dr)	3	Project Complete
45 Royster St Sidewalk (Capers Avenue))	10	Project Complete
46 Senate St Sidewalk (Gladden St to King St)	5,6	Project Complete
47 Superior St Sidewalk (Marion Street)	5,10	Project Complete
48 Tryon St Sidewalk (Catawba Ave to Heyward St)	5	Project Complete
49 Veterans Rd Sidewalk (Garners Ferry Rd to Wormwood Dr)	11	Project Complete
50 Veterans Rd Sidewalk (Coachmaker Rd to Coatsdale Rd)	6, 11	Project Complete
51 Wayne St Sidewalk (Calhoun St to Laurel St)	4, 5	Project Complete
52 Wildwood Ave Sidewalk (Monticello Rd to Ridgewood Ave)	4	Project Complete
53 Wiley St Sidewalk (Superior St to Edisto Ave)	10	Project Complete
54 Windover St Sidewalk (Two Notch Rd to Belvedere Dr)	3	Project Complete
55 Broad River Rd Sidewalk (Lake Murray Blvd to Western Ln)	1	Unfunded in Referendum
56 Park St Sidewalk (Gervais St to Senate St)	5	Assigned to City

### **Issues and resolutions:**

On August 1, 2019, County Council approved continuing project development, including construction, of all except for six sidewalks (currently with status of "Planning") within the Sidewalk Category. After construction begins on all other sidewalks, County will need to determine remaining available funding within the Sidewalk Category and make decisions regarding the remaining six.

### SUNSET DR. SIDEWALK (ELMHURST RD TO RIVER DR)

Project 187 | District 04

### SCOPE

Project consists of a 5 ft. wide sidewalk along the north side of Sunset Dr. from River Dr. to Elmhurst Rd.

SCDOT PIN: P029406

Project Length: 0.75 Mi.

District: 04

PM: Rasheed Muwwakkil, Sr.

**Design:** Mead & Hunt



#### SCHEDULE

ACTIVITY NAME	2017	2018	2019	2020	2021	2022
Design						
Right of Way						
Utilities						
Construction					-	

### COST STATUS

PHASE	*2020 Q2 ESTIMATE	EXPENDED TO DATE
Personnel	\$34,721.10	\$35,806.20
Design	\$346,155.83	\$366,324.52
Right of Way	\$82,613.00	\$23 <i>,</i> 580.00
Construction	\$1,965,510.35	\$102,464.46

### PUBLIC STATUS

Right-of-Way acquisition services are nearly complete. 95% Construction Plans were submitted to SCDOT on May 24, 2019. Awaiting SCDOT District Maintenance response regarding sanitary sewer outfall relocation.

Activities since last period:

Activities for next period: Get with OET to address remaining issues with sewer and drainage

Issues and resolutions: Catch basin cover SCDOT approval, sewer outfall, ROW finalizations

### **BIKEWAY PROGRAM – ROAD DIETS**

Project 785 | District 02, 04, 05

### SCOPE

Road Diets are projects where a four-lane road is restriped to create a two-lane road with a center turn lane; and sharrows, where vehicle and bike traffic share the road when there is not enough room for a bike lane. Originally, this project had six identified roads, but two were removed due to safety concerns and coordination with USC's bikeway planning program.

1 Calhoun St Bikeways (Wayne St to Harden St)	04	Deferred at 3/19/2019 Council Meeting
2 Columbiana Dr Bikeways (Lake Murray Blvd to Lexington County Line)	02	Removed from Program due to SCDOT design restrictions
3 Hampton St Bikeways (Pickens St to Harden St)	04	Deferred at 3/19/2019 Council Meeting
4 Pendleton St Bikeways (Lincoln St to Marion St)	04, 05	Funding provided to USC
5 Pickens St Bikeways (Washington St to Rosewood Dr)	04, 05	
6 Pickens St/Washington St/Wayne St Bikeways (Hampton St (west) to Hampton St (east))	04, 05	

### BIKEWAY PROGRAM - RESTRIPING

Project 787 | District 02, 03, 04, 05, 06, 07, 08, 10, 11

Name	Comments
1 Alpine Rd Bike Lanes (Two Notch Rd to Percival Rd)	Included in project 146- Alpine Rd. Sidewalk
2 Beltline Blvd Bikeways (Forest Dr to Valley Rd)	Removed from program by SCDOT due to design restrictions.
3 Beltline Blvd Bikeways (Rosewood Dr to Devine St)	Combine with future SCDOT Resurfacing Project. SCDOT to construct.
4 Beltline Blvd/Colonial Dr/Farrow Rd Bikeways (Harden St to Academy St)	Removed from program by SCDOT due to design restrictions.
5 Beltline Blvd/Devine St Bikeways (Rosewood Dr to	Combine with future SCDOT Resurfacing Project. SCDOT to
Chateau Dr)	construct.
6 Blossom St Bikeways (Assembly St to Sumter St)	Removed from program by SCDOT due to design restrictions.
7 Blossom St Bikeways (Huger St to Assembly St)	SCDOT to replace Blossom St. bridge over RR. SCDOT to construct.
8 Blythewood Rd Bikeways (Winnsboro Rd to Main St)	A segment is included as a part of project 273- Blythewood Rd. Widening
9 Broad River Rd Bikeways (Bush River Rd to Greystone	Removed from program by SCDOT due to design restrictions.
Blvd) 10 Broad River Rd Bike Lanes (Greystone Blvd to Broad	Removed from program by SCDOT due to design restrictions.
River Bridge)	_
11 Bull St Bikeways (Elmwood Ave to Victoria St)	Removed from program by SCDOT due to design restrictions.
12 Clemson Rd Bikeways (Brook Hollow Dr to Summit Pky)	Combine with future SCDOT Resurfacing Project. SCDOT to construct.
13 Clemson Rd Bikeways (Longtown Rd to Brook Hollow	Combine with future SCDOT Resurfacing Project. SCDOT to
Dr)	construct.
14 College St Bikeways (Lincoln St to Sumter St)	Funding provided to USC
15 Decker Blvd/Parklane Rd/Two Notch Rd Bikeways (Two Notch Rd to Percival Rd)	Removed from program by SCDOT due to design restrictions
16 Garners Ferry Rd Bikeways (Rosewood Dr to True St)	Removed from program by SCDOT due to design restrictions.
17 Huger St Bikeways (Blossom St to Gervais St)	Removed from program by SCDOT due to design restrictions.
18 Leesburg Rd Bikeways (Garners Ferry Rd to Semmes Rd)	SCDOT widening with bike lanes from Fairmont to Semmes.
19 Lincoln St Bikeways (Blossom St to Lady St)	Removed from program by SCDOT due to design restrictions.
20 Main St Bikeways (Pendleton St to Whaley St)	Funding provided to USC
21 Oneil Ct Bikeways (Decker Blvd to Parklane Rd)	Completed by SCDOT.
22 Rosewood Dr Bikeways (Bluff Rd to Garners Ferry Rd)	Removed from program by SCDOT due to design restrictions.
23 Shop Rd Bikeways (Beltline Blvd to Pineview Dr)	Removed from program by SCDOT due to design restrictions.
24 Sumter St Bikeways (Washington St to Senate St)	Removed from program by SCDOT due to design restrictions.
25 Whaley St Bike Lanes (Lincoln St to Pickens St)	Restripe from Main to Pickens.
26 Wheat St Bikeways (Harden St to King St)	Removed from program by SCDOT due to design restrictions

### BIKEWAY PROGRAM – SHARED USE PATHS

Project 786 | District 02, 03, 04, 05, 07, 08, 09, 10

### SCOPE

Shared Use Paths are paths over 5 feet wide used for bicyclists and pedestrians. Eight projects were identified in the 2012 Referendum. In 2019, Council voted to remove SUPs from future projects, so these projects listed below will focus on bikeway installation.

<u>Project</u>	<u>t</u>	<u>District</u>	<u>Status</u>
1.	Assembly St Bikeways (Blossom to Rosewood)	10	Concept Report Prepared
2.	Assembly St Bikeways (Blossom to Rosewood)	05, 10	Concept Report Prepared
3.	Broad River Rd. Bikeways (Harbison to Bush River)	02, 04, 05	Planning Phase
4.	Broad River\Lake Murray Blvd (I-26 to Harbison)	02	Planning Phase
5.	Clemson Rd Bikeways (Summit Pkwy to Percival)	08, 09, 10	Portion incl. in Clemson Widening
6.	Colonial Dr. Bikeways (Bull to Slighs)	04	Planning Phase
7.	Dutchman Blvd Bikeways (Broad River to Lake Murray)	02	Rem. Due to Development
8.	Polo Rd. Bikeways (Two Notch to 640' S. of Mallet Hill)	08, 09, 10	Incl. in Polo Rd. Widening
9.	Two Notch Rd Bikeways (Alpine to Spears Creek Church	)03,07,08,09	Planning Phase

### PEDESTRIAN IMPROVEMENT PROJECTS - Project 767

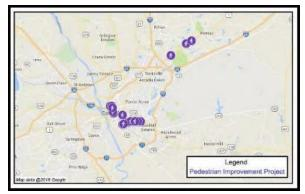
#### SCOPE

The following improvements are proposed to be made to these intersections: (1) Installation of ADA compliant handicap ramps where none currently exist and replacement of existing handicap ramps which are in a state of disrepair and/or do not meet standards; (2) Installation of pedestrian signal appurtenances with push buttons; (3) Installation or replacement of detectable warning surfaces; and (4) Installation or replacement of crosswalks.

PM: Kim Toney

Design: Mead & Hunt

Construction: AOS Specialty



Name	District(s)	Status
1 Assembly St and Calhoun St Pedestrian Improvements	04	<b>Construction Complete</b>
2 Assembly St and Gervais St Pedestrian Improvements	04,05	<b>Construction Complete</b>
3 Assembly St and Laurel St Pedestrian Improvements	04	Construction Complete
4 Assembly St and Washington St Pedestrian Improvements	04,05	<b>Construction Complete</b>
5 Blossom St and Saluda Ave Pedestrian Improvements	05	<b>Construction Complete</b>
6 Elmwood Ave and Park St Pedestrian Improvements	04	<b>Construction Complete</b>
7 Main St and Calhoun St Pedestrian Improvements	04	Construction Complete
8 Rosewood Dr and Beltline Blvd Pedestrian Improvements	05,06	<b>Construction Complete</b>
9 Rosewood Dr and Harden St Pedestrian Improvements	05	<b>Construction Complete</b>
10 Rosewood Dr and Holly St Pedestrian Improvements	05	Construction Complete
11 Rosewood Dr and Marion St Pedestrian Improvements	05,10	Construction Complete
12 Rosewood Dr and Ott Rd Pedestrian Improvements	05	<b>Construction Complete</b>
13 Rosewood Dr and Pickens St Pedestrian Improvements	05,10	<b>Construction Complete</b>
14 Two Notch Rd and Brickyard Rd Pedestrian Improvements	08,09	<b>Construction Complete</b>
15 Two Notch Rd and Maingate Dr/Windsor Lake Blvd Pedestrian Improvements	03	Construction Complete
16 Two Notch Rd and Sparkleberry Ln Pedestrian Improvements	09	Construction Complete

#### COST STATUS

PHASE	*2020 Q2 ESTIMATE	EXPENDED TO DATE
Personnel	\$57,655.76	\$30,860.24
Design	\$38,282.87	\$28,282.87
Construction	\$1,040,141.43	\$521,943.25

PUBLIC STATUS - Construction is complete. Waiting on approval of change order for price adjustments based on final quantities. Once this is done, the project can be closed out.

### DIRT ROAD PAVING PACKAGE "G" - Project 588

### SCOPE

The work consists of complete sitework and traffic control including, but not limited to: clearing and grubbing, demolition, unclassified excavation, borrow excavation, sub-base, earth base and aggregate base courses, hot mix asphalt, pavement markings, signage, storm drainage piping and structures, grassing and erosion control measures located within Richland County.

### Project Length: 0.55 Mi

District: 02

PM: Jeff McNesby

**Construction:** McClam & Assoc.

#### Name

1 Della Mae Court
2 La Brew Drive
3 London Avenue



### COST STATUS

PHASE	*2020 Q2 ESTIMATE	EXPENDED TO DATE
Personnel	\$80,000.00	\$27,559.43
Util\Const.	\$773,647.50	\$534,724.94

PUBLIC STATUS - All roads are substantially complete.

Activities since last period: Final walkthrough completed

Activities for next period: Project Closeout



### DIRT ROAD PAVING PACKAGE "H" - Project 719

### SCOPE

The work consists of complete sitework and traffic control including, but not limited to: clearing and grubbing, demolition, unclassified excavation, borrow excavation, sub-base, earth base and aggregate base courses, hot mix asphalt, pavement markings, signage, storm drainage piping and structures, grassing and erosion control measures located within Richland County.

Project Length: 0.54 Mi

District: 02, 04, 07, 10

PM: Jeff McNesby

**Construction:** McClam & Assoc.



#### Name

1 Minger Road
2 W Miriam Avenue
3 S Hask Jacobs Road
4 Net Dean Road

### COST STATUS

PHASE	*2020 Q2 ESTIMATE	EXPENDED TO DATE
Personnel	\$180,000.00	\$13,438.99
Util\Const.	\$1,051,599.96	\$659,747.22

PUBLIC STATUS - All roads are substantially complete.

Activities since last period: Final walkthrough completed in April 2020

Activities for next period: Project Closeout

**Issues and resolutions:** 

Construction Complete Construction Complete Construction Complete Construction Complete

### DIRT ROAD PAVING PACKAGE "I" - Project 747

### SCOPE

The work consists of complete sitework and traffic control including, but not limited to: clearing and grubbing, demolition, unclassified excavation, borrow excavation, sub-base, earth base and aggregate base courses, hot mix asphalt, pavement markings, signage, storm drainage piping and structures, grassing and erosion control measures located within Richland County.

Project Length: 1.23 Mi

**District:** 01, 03, 05, 10, 11

PM: Jeff McNesby

**Construction:** R & T Grading, Inc.



Name	District(s)	Status
1 Amick Dr	01	Construction Complete
2 Cadia Dr	03	Construction Complete
3 Julian Addy Cir	01	Construction Complete
4 Howard Coogler Rd	01	Construction Complete
5 Manus Rd	01	Construction Complete
6 Meadow Ln	11	<b>Construction Complete</b>
7 SE Sedgewood Rd	11	Construction Complete

### COST STATUS

PHASE	*2020 Q2 ESTIMATE	EXPENDED TO DATE
Personnel	\$95,281.18	\$3,185.25
Util\Const.	\$1,008,073.33	\$639,735.18

PUBLIC STATUS - All roads are substantially complete.

Activities since last period: Final walkthrough completed in April 2020

Activities for next period: Project Closeout

### DIRT ROAD PAVING PACKAGE "J" - Project 771

### SCOPE

The work consists of complete sitework and traffic control including, but not limited to: clearing and grubbing, demolition, unclassified excavation, borrow excavation, sub-base, earth base and aggregate base courses, hot mix asphalt, pavement markings, signage, storm drainage piping and structures, grassing and erosion control measures located within Richland County.

Project Length: 0.81 Mi

District: 01, 03, 05, 10

PM: Jeff McNesby

Construction: Cherokee, Inc.



Name	District(s)	Status
1 Ehrlich St	10	Construction Complete
2 Hall St	03	Construction Complete
3 Haven Cir	01	Construction Phase
4 Mrs Mack's Rd	01	Construction Complete
5 Summer Haven Dr	01	Construction Complete
6 Youngs Chapel Church Rd	05	Construction Complete

#### COST STATUS

PHASE	*2020 Q2 ESTIMATE	EXPENDED TO DATE
Personnel	\$2,750.00	\$1,959.94
Util\Const.	\$926,765.57	\$243,162.44

PUBLIC STATUS – All roads substantially complete except Haven Cir.

Activities since last period: Mrs. Mack Rd. paved, and drainage and guardrail installed.

Activities for next period: Pave Haven Cir.

### DIRT ROAD PAVING PACKAGE "K" - Project 788

### SCOPE

The work consists of complete sitework and traffic control including, but not limited to: clearing and grubbing, demolition, unclassified excavation, borrow excavation, sub-base, earth base and aggregate base courses, hot mix asphalt, pavement markings, signage, storm drainage piping and structures, grassing and erosion control measures located within Richland County.

Project Length: 1.86 Mi

**District:** 10, 11

PM: Jeff McNesby



Name	District	Status
1 Robert James Rd	10	Ready for advertisement
2 Rocky Rd	11	Ready for advertisement
3 Barkley Rd	11	Ready for advertisement
4 South Dr	10	Ready for advertisement

PUBLIC STATUS – Project is on hold pending Council guidance.

### Activities since last period:

Activities for next period:

### DIRT ROAD PAVING PROJECTS YEARS 1 & 2 - Project 331

### SCOPE

The work consists of complete sitework and traffic control including, but not limited to: clearing and grubbing, demolition, unclassified excavation, borrow excavation, sub-base, earth base and aggregate base courses, hot mix asphalt, pavement markings, signage, storm drainage piping and structures, grassing and erosion control measures located within Richland County.

Project Length: 8.47 Mi District: 01, 02, 07, 08, 09, 10, 11

PM: Jeff McNesby Design: TBD

Road	District	Road	<b>District</b>
1. Ashbury St	07	13. Ollie Daily Rd	01
2. Country Place Ln	10	14. Ravenbrook Rd	10
3. Dry Branch Way	10	15. Robert McKenzie Rd	10
4. Entzminger Rd	02	16. Rockerfella Ln	07
5. Goodwin Way	10	17. Sandhill Estates Rd	10
6. Grant Rd	11	18. Sassafras Rd	07
7. Jackson Rd	10	19. Smith Myers Rd	10
8. Ken Webber Rd	01	20. Smithcreek Rd	10
9. Lacaya Rd	02	21. South Scott Rd	10
10. Larger St	07	22. Spring Creek Rd	10
11. Nathan Ridge Ln	10	23. Taylor Arch Rd	10
12. Old Palmetto Cir	10	24. Twin Ponds Rd	02
		25. Sara Matthews Rd	07

PUBLIC STATUS - Project is on hold pending Council guidance.

Activities since last period: Per guidance from County Council, Transportation Department mailed consent/denial forms to property owners living on 21 dirt road previously cancelled to confirm whether they would like their roads reconsidered for paving

Activities for next period: Upon approval from County Council to move forward, Transportation Department staff to confirm projects for redesign

### DIRT ROAD PAVING PROJECTS YEARS 3 & 4 - Project 417

### SCOPE

The work consists of complete sitework and traffic control including, but not limited to: clearing and grubbing, demolition, unclassified excavation, borrow excavation, sub-base, earth base and aggregate base courses, hot mix asphalt, pavement markings, signage, storm drainage piping and structures, grassing and erosion control measures located within Richland County.

Project Length: 10.72 Mi District: 01, 02, 07, 08, 09, 10, 11

PM: Jeff McNesby Design: TBD

Road	District	Road	District
1. Bow String Rd	09	12. Pilgrim Church Rd	07
2. Cornell Adams Run	11	13. Rosa Dowdy Ln	10
3. Davis Smith Rd	07	14. Sam Dubard Rd	07
4. Dogwood Shores Ln	11	15. Sandy St	09
5. Faust St	03	16. Snow Rd	07
6. Governor Pond Rd	07	17. Stone House Rd	01
7. H L Clarkson Rd	10	18. Tall Oaks Dr	01
8. High Valley Trl	07	19. Vallenga Rd	09
9. Lake Dogwood Cir S	11	20. Wessinger Ln	07
10. Maggie Hipp Rd	02	21. Wider Rd	11
11. Melton Rd	09	22. Wilson McCoy Rd	10

PUBLIC STATUS – Project is on hold pending Council guidance.

### Activities since last period:

Activities for next period: Upon approval from County Council, Transportation Department to meet with design consultants to relaunch projects

### **RESURFACING PACKAGE "P" - Project 765**

#### SCOPE

Scope includes concrete pavement patching, cleaning and resealing of joints, and routing, cleaning and sealing of random cracks in pavements of approximately 3.05 miles of roadway (24 roads) and the milling, full depth patching, and/or resurfacing of approximately 9.42 miles of asphalt roadway (57 roads).

### Project Length: 12.47 Mi

**District:** 01, 02, 07, 08, 09, 10, 11

PM: Rasheed Muwwakkil, Sr.

**Construction:** Palmetto Corp. of Conway



Name	District(s)	Status	Name	District(s)	Status	Name	District(s)	Status
1 W Ashford Court	01	Complete	28 Arborland Court	02	Construction	55 Grayside Road	01	Complete
2 Billsdale Court	01	Complete	29 Ashleys Place	11	Complete	56 Grey Oak Lane	02	Complete
3 Billsdale Road	01	Complete	30 Azalea Circle	02	Complete	57 Greys Court	11	Complete
4 Bradford Lane	09	Complete	31 Ballentine Point Rd	01	Complete	58 Hawks Ridge Lane	01	Complete
5 Chadford Road	01	Complete	32 Battery Road	01	Complete	59 Jadetree Court	11	Complete
6 Crossthorn Road	01	Complete	33 Bedford Way	11	Complete	60 Key Road	10	Complete
7 Dowgate Hill Court	08	Complete	34 Bent Oak Court	07	Complete	61 Kristyben Court	01	Complete
8 Falmouth Rise Road	08	Complete	35 Berkeley Forest Ct	11	Complete	62 Lely Court	01	Construction
9 Hampstead Court	08	Complete	36 Birchbark Court	08	Complete	63 Maid Lynn Court	01	Complete
10 Ixworth Green	08	Complete	37 Blackburn Road	01	Complete	64 North Palace Court	02	Complete
11 Lambeth Walk	08	Complete	38 Blue Bird Trail	01	Complete	65 Oak Knoll Drive	02	Complete
12 Lyne Cove Court	01	Complete	39 Bonbon Lane	07	Complete	66 Oakleaf Circle	02	Complete
13 Newgate End	08	Complete	40 Boulters Lock Road	01	Complete	67 Old Garners Ferry	11	Complete
14 Oak Hampton Road	01	Complete	41 Bronlow Drive	01	Complete	68 Old Tree Court	02	Complete
15 Polo Ridge Circle	08, 09	Complete	42 Brook Hollow Drive	08	Complete	69 Padgett Woods Blvd	11	Complete
16 Rainsborough Way	08	Complete	43 Carolee Court	01	Complete	70 Penningail Court	01	Complete
17 Ramsbury Court	01	Complete	44 Cavendish Court	01	Complete	71 Raintree Drive	01	Complete
18 South Brick Road	08	Complete	45 Clouser Drive	01	Complete	72 Ramblewood Drive	11	Complete
19 Trinity Three Circle	01	Complete	46 Craven Arms Court	01	Complete	73 Regents Court	11	Complete
20 Trinity Three Court	01	Complete	47 Evelyn Court	02	Complete	74 Ridgetop Court	09	Complete
21 Trinity Three Road	01	Complete	48 Exton Shore Drive	11	Complete	75 Riverwalk Court	02	Complete
22 Upton Grey Court	01	Complete	49 Falbrook Court	01	Complete	76 Southhampton Dr	01	Complete
23 Upton Grey Road	01	Complete	50 Fincastle Avenue	10	Complete	77 Spring Hope Road	10	Complete
24 Wells Garden Court	01	Complete	51 Garland Street	10	Complete	78 Sugar Pine Court	09	Complete
25 Westport Drive	09	Complete	52 Gidding Court	01	Complete	79 Sutton Way	01	Complete
26 Anna B Lane	01	Complete	53 Gowham Court	01	Complete	80 Warly Court	07	Complete
27 Arborgate Court	02	Complete	54 Grantham Circle	01	Complete	81 Wheatstone	08	Complete

#### COST STATUS

PHASE	*2020 Q2 ESTIMATE	EXPENDED TO DATE
Personnel	\$380,000.00	\$73,284.88
Util\Const.	\$3,477,238.39	\$2,703,407.54

PUBLIC STATUS – The project is substantially completed, the last two roads Arborland Court and Lely Court were resurfaced.

Activities since last period: Resurfaced Arborland Ct and Lely Ct

Activities for next period: Final walkthrough and closeout

### RESURFACING PACKAGE "Q" - Project 770

### SCOPE

Milling, full depth patching, and/or resurfacing of approximately 16.74 miles of roadway located within Richland County.

### Project Length: 16.74 Mi

**District:** 02, 03, 07, 08, 09, 10, 11

**PM:** Rasheed Muwwakkil, Sr.

Construction: Palmetto Corp. of Conway



Name	District	Status	Name	District	Status	Name	District	Status
1 Almeda Drive	08	Construction	19 Hillvale Court	07	Construction	37 S Brighton Road	10	Construction
2 Ashley Brook Court	08	Construction	20 Hillvale Drive	07	Construction	38 Savannah Drive	07	Construction
3 Ashley Crest Drive	07	Construction	21 Holly Ridge Court	07	Construction	39 Shallow Brook Drive	09	Construction
4 Athena Drive	08	Construction	22 Holly Ridge Lane	07	Construction	40 Shallow Pond Road	08	Construction
5 Bombing Range Road	09	Construction	23 Humble Drive	08	Construction	41 Siegfried Lane	09	Construction
6 Bradbury Drive	07	Construction	24 Huntcliff Court	09	Construction	42 Sommerset Drive	08	Construction
7 Brickingham Way	08	Construction	25 Longtown Road W	07,09	Construction	43 Springsdans Lane	09	Construction
8 Briercliff Drive	07	Construction	26 Lost Tree Drive	08	Construction	44 Sprott Street	03	Construction
9 Carriage House Road	08	Construction	27 Meadowlake Court	07	Construction	45 Stafford Road	10	Construction
10 Centeridge Drive	10	Construction	28 N Chateau Drive	08	Construction	46 Summer Vale Court	07	Construction
11 Clover Bay Drive	07	Construction	29 Norse Way	09	Construction	47 Tea Olive Road	09	Construction
12 Cokesbury Drive	03	Construction	30 Oakmist Way	02	Construction	48 Viking Drive	09	Construction
13 Columbia Club Drive E	09	Construction	31 Old Iron Road	10	Construction	49 Wales Road	03	Construction
14 Decker Boulevard	08	Complete	32 Olde Springs Road	07	Construction	50 Watson Way	09	Construction
15 Decker Park Road	08	Construction	33 Petworth Court	07	Construction	51 Whitehurst Way	07	Construction
16 Foxfield Lane	09	Construction	34 Petworth Drive	07	Construction	52 Woodlands Village	09	Construction
17 Glen Green Drive	07	Construction	35 Rockwood Road	11	Construction	-		
18 Glenshire Drive	07	Construction	36 Rosewood Drive	10	Construction			

### COST STATUS

PHASE	*2020 Q2 ESTIMATE	EXPENDED TO DATE
Personnel	\$322,387.45	\$15,098.75
Design Util\Const.	\$375,000.00 \$4,341,103.87	\$375,000.00 \$2,994,712.52

PUBLIC STATUS – The project has been substantially completed except for Hillvale Dr.

Activities since last period: Completed resurfacing all roads, except for Hillvale Dr. Activities for next period: Resurface Hillvale Dr. Conduct final walk through and close out project. Issues and resolutions: Waiting on the City of Columbia to complete repairs on Hillvale Dr.

# TRANSPORTATION IMPROVEMENT CONTRACT 1 - Project 658 scope

The Transportation Improvement Contract 1 includes Resurfacing, Dirt Road Paving and Sidewalk projects. Resurfacing scope: milling, full depth cement stabilization, and/or resurfacing of 21 roads. Sidewalk scope: installation of a 5-foot-wide concrete sidewalk along Capers Avenue. Dirt Roads scope: asphalt paving of 16 dirt roads.

### Project Length: 8.50 Mi

PM: Kim Toney

Construction: Palmetto Corp. of Conway



Name	District(s)	Status	Name	District(s)	Status
1 Capers Ave Sidewalk	05	Construction Complete	20 Arborgate Circle Resurfacing	02	<b>Construction Complete</b>
2 Cedar Lake Road Resurfacing	07	<b>Construction Complete</b>	21 Beatty Downs Road Resurfacing	02	<b>Construction Complete</b>
3 Montreat Court Resurfacing	11	<b>Construction Complete</b>	22 Bentwood Court Resurfacing	09	
4 Amenity Ct Dirt Road Paving	01	Construction Complete	23 Calico Circle Resurfacing	02	Construction Complete
5 Archer Ave Dirt Road Paving	09	Construction Complete	24 Calico Lane Resurfacing	02	Construction Complete
6 Cabin Cove Rd Dirt Road Paving	01	<b>Construction Complete</b>	25 Frontier Road Resurfacing	02	<b>Construction Complete</b>
7 Deloach Dr Dirt Road Paving	11	Construction Complete	26 Gatlin Court Resurfacing	11	Construction Complete
8 Hattie Rd Dirt Road Paving	07	Construction Complete	27 Gatlin Drive Resurfacing	11	<b>Construction Complete</b>
9 Jeter St Dirt Road Paving	07	<b>Construction Complete</b>	28 Harwood Drive Resurfacing	11	<b>Construction Complete</b>
10 Miller Rd Dirt Road Paving	01	<b>Construction Complete</b>	29 Hickory Ridge Drive Resurfacing	10	<b>Construction Complete</b>
11 Nassau Dr Dirt Road Paving	09	Construction Complete	30 Irish Court Resurfacing	07	<b>Construction Complete</b>
12 Normandy Rd Dirt Road Paving	05	<b>Construction Complete</b>	31 Old Well Road Resurfacing	01	<b>Construction Complete</b>
13 Paul Rd Dirt Road Paving	02	<b>Construction Complete</b>	32 Padgett Road Resurfacing	11	<b>Construction Complete</b>
14 Pringle Rd Dirt Road Paving	11	Construction Complete	33 Parkingson Drive Resurfacing	03	<b>Construction Complete</b>
15 Robert James Rd Dirt Rd Paving	10	<b>Construction Complete</b>	34 Powers Court Resurfacing	11	<b>Construction Complete</b>
16 Shady Grove Church Rd Dirt Rd	01	Construction Complete	35 Sherry Court Resurfacing	03	<b>Construction Complete</b>
17 Tuck Ct Dirt Road Paving	09	Construction Complete	36 Stoopwood Court Resurfacing	02	<b>Construction Complete</b>
<u>18 Tucker Town Ct Dirt Rd Paving</u>	10	Construction Complete	37 Summit Parkway Resurfacing	08	<b>Construction Complete</b>
19 Westchester Ave Dirt Rd Paving	09	Construction Complete	38 W Ashford Way Resurfacing	01	Construction Complete

### COST STATUS

PHASE	*2020 Q2 ESTIMATE	EXPENDED TO DATE
Personnel	\$440,000.00	\$406,020.00
Util\Const.	\$6,809,245.33	\$5,048,296.36

Activities since last period: Activities for next period: Issues and resolutions:

### PUBLIC STATUS -

### **RESURFACING PACKAGE "R" - Project 783**

### SCOPE

Milling, full depth patching, and/or resurfacing of approximately 12.02 miles of roadway located within Richland County.

### Project Length: 12.02 Mi

PM: Rasheed Muwwakkil, Sr.



Name	District(	s) Status	Name	District(s)	Status
1 Ashleys Place	11	<b>Construction Phase</b>	24. Osbourne Ln	01	Construction Phase
2. Averill Lane	01	<b>Construction Phase</b>	25. Padgett Woods Blvd.	11	Construction Phase
3. Bedford Way	11	<b>Construction Phase</b>	26. Pear Tree Circle	11	Construction Phase
<u>4.</u> Belk Court	02	<b>Construction Phase</b>	27. Prince Charles Ct	11	<b>Construction Phase</b>
5. Bent Oak Court	07	<b>Construction Phase</b>	28. Radcot Ct	08	<b>Construction Phase</b>
6. Berkeley Forest Court	11	<b>Construction Phase</b>	29. Ragsdale Dr	11	<b>Construction Phase</b>
7. Berkeley Forest Drive	11	<b>Construction Phase</b>	30. Raintree Ct	11	<b>Construction Phase</b>
8. Bronlow Drive	01	<b>Construction Phase</b>	31. Raintree Ln	11	<b>Construction Phase</b>
<u>9.</u> Bucktail Way	01	<b>Construction Phase</b>	32. Ramblewood Dr	11	Construction Phase
10. Candlewood Drive	11	<b>Construction Phase</b>	33. Redington Way	01	<b>Construction Phase</b>
11. Cardington Drive	11	<b>Construction Phase</b>	34. Regents Ct	11	<b>Construction Phase</b>
12. Carolina Pines Drive	02	<b>Construction Phase</b>	35. Salusbury Ln	08	<b>Construction Phase</b>
13. Exton Shore Drive	11	<b>Construction Phase</b>	36. Spring Hope Rd	10	<b>Construction Phase</b>
<u>14.</u> Falbrook Court	01	<b>Construction Phase</b>	37. Staffwood Ct	01	<b>Construction Phase</b>
15. Flowerwood Drive	11	<b>Construction Phase</b>	38. Staffwood Dr	01	<b>Construction Phase</b>
<u>16.</u> Greys Court	11	<b>Construction Phase</b>	39. Stonemede Dr	01	<b>Construction Phase</b>
17. Jadetree Court	11	<b>Construction Phase</b>	40. Ventura Ct	08	<b>Construction Phase</b>
<u>18.</u> Kildare Drive	11	<b>Construction Phase</b>	41. W Royal Tower Dr	01	<b>Construction Phase</b>
<u>19.</u> Mountainbrook Drive	11	<b>Construction Phase</b>	42. Winding Creek Lane	08	<b>Construction Phase</b>
20. Muirfield Court W	09	<b>Construction Phase</b>	43. Woodhouse Ct	01	Construction Phase
21. N Royal Tower Drive	01	<b>Construction Phase</b>	44. Woodlands Ct	09	Construction Ph
22. Northpoint Boulevard	02	<b>Construction Phase</b>	45. Wyncliff Ct	01	Construction Phase
23. Oak Knoll Drive	02	<b>Construction Phase</b>			

PUBLIC STATUS – This is a draft list and some of these roads were paved in previous packages.

### Activities since last period:

Activities for next period: Finalize the road list and prepare the bid package Issues and resolutions:

## COMPLETED PROJECTS

Wideni	ng	Project Count	Length (miles)	District	Referendum	<sup>1</sup> Expended	<sup>2</sup> Substantial Completion
425	Bluff Rd Widening Phase 1	1	0.50	10	\$7,752,371.79	\$9,724,497.79	Aug-2017
_	Widening Total	1	0 50		\$7 752 371 79	\$9 774 497 79	
Inters	section	Project	Length	District	Referendum	<sup>1</sup> Expended	<sup>2</sup> Substantial
		Count	(miles)				Completion
292	Broad River Rd. and Rushmore Rd. Intersection	1		02	\$3,700,000.00	\$1,196,893.20	Jul-2016
294	Clemson Rd. and Rhame Rd./North Springs Rd. Intersection	1		08,09	\$3,500,000.00	\$3,852,225.29	Aug-2017
296	Farrow Rd. and Pisgah Church Rd. Intersection	1		07	\$3,600,000.00	\$2,068,722.09	Jul-2018
299	Kennerly Rd. and Coogler Rd./Steeple Ridge Rd. Intersection	1		01	\$1,900,000.00	\$2,598,628.78	Dec-2016
302	North Springs Rd. and Risdon Way Intersection	1		08, 09	\$1,800,000.00	\$1,883,942.69	Dec-2016
304	Summit Pkwy and Summit Ridge Dr Intersection	1		08, 09	\$500,000.00	\$1,407,818.76	Jul-2016
305	Wilson Blvd. and Killian Rd. Intersection	1		07	\$2,600,000.00	\$404.80	
306	Wilson Blvd. and Pisgah Church Rd. Intersection	1		07	\$3,600,000.00	\$404.81	
	Intersection Total	8	0		\$21,200,000.00	\$13,009,040.42	2

Specia	al	Project Count	Length (miles)	District	Referendum	<sup>1</sup> Expended	<sup>2</sup> Substantial Completion
289 290	Riverbanks Zoo Transportation-Related Projects 1 Shop Road Extension Phase 1	1	1.00	05 10	\$4,000,000.00 \$71,800,000.00	\$3,345,525.21	Aug-2016 Jul-2019
290	Special Total	2	<u>1.00</u> 1.00	10	\$75,800,000.00		
Neigh	borhood Improvement	Project Count	Length (miles)	District	Referendum	<sup>1</sup> Expended	<sup>2</sup> Substantial Completion
327	Candlewood Neighborhood Improvements	3			\$1,850,000.00	\$819,670.00	pending
759	Athena Drive Sidewalk (Harrington Dr. to Arcola Dr.)	1	0.06	08			
761	Green Springs Drive Sidewalk (Arcola Dr. to Seton Hall Dr.)	1	0.45	08			
762	Harrington Drive Sidewalk (North Springs Rd. to Athena Dr.)	1	0.44	08			
	Neighborhood Improvement Total	3	0.95		\$1,850,000.00	\$819,670.00	
Innovi	sta	Project Count	Length (miles)	District	Referendum	<sup>1</sup> Expended	<sup>2</sup> Substantial Completion
319	Innovista Transportation Related Projects 1 - Greene Street Phase 1	1	0.70	05	\$18,200,000.00 \$	\$17,897,970.34	Dec-2016
	Innovista Total	1	0.70		\$18,200,000.00	\$17,897,970.34	

April 2020

Green	way	Project Count	Length (miles)	District	Referendum	<sup>1</sup> Expended	<sup>2</sup> Substantial Completion
139	Lincoln Tunnel Greenway	1	0.60	04,05	\$892,739.00	\$1,512,060.93	Jul-2016
	Greenway Total	1	0.60		\$892,739.00	\$1,512,060.93	
Side	walk	Project Count	Length (miles)	District	Referendum	<sup>1</sup> Expended	<sup>2</sup> Substantial Completion
413	2015 Sidewalk Package "S1"	2	0.24		\$452,391.00	\$143,492.06	May-2016
194	Wildwood Ave Sidewalk (Monticello Rd to Ridgewood Ave)		0.14	04			
196	Windover St Sidewalk (Two Notch Rd to Belvedere Dr)		0.10	03			
414	2015 Sidewalk Package "S2"	2	0.14		\$284,038.00	\$194,348.71	Aug-2016
174	Maple St Sidewalk (Kirby St to Gervais St)		0.06	06			_
175	Mildred Ave Sidewalk (Westwood Ave to Duke Ave)		0.08	04			
415	2015 Sidewalk Package "S3"	2	0.43		\$1,166,827.00	\$313,136.25	Jul-2017
160	Franklin St Sidewalk (Bull St to N. Main St)		0.30	04			
166	Jefferson St Sidewalk (Bull St to Marion St)		0.13	04			
441	2015 Sidewalk Package "S4"	1	0.16		\$280,896.00	\$97,372.71	Aug-2016
195	Wiley St Sidewalk (Superior St to Edisto Ave)		0.16	10			-
420	Previously Completed Sidewalk Projects	15	4.63		\$4,840,750.00	)	
148	Blossom St Sidewalk (Williams St to Huger St)		0.10	05			
149	Blythewood Rd Sidewalk (I-77 to Main St)		0.54	02			
151	Broad River Rd Sidewalk (Greystone Blvd to Broad River Bridge)		0.48	04, 05			
154	Calhoun St Sidewalk (Gadsden St to Wayne St)		0.10	04			
157	Colonial Dr Sidewalk (Harden St to Academy St)		0.37	04			
158	Columbiana Dr Sidewalk (Lex. County Line to Lake Murray Blvd)		0.98	02			
161	Gervais St Sidewalk (450' west of Gist St to Gist St)		0.05	05			
162	Gervais St Sidewalk (Gist St to Huger St)		0.19	05			
168	Laurel St Sidewalk (Gadsden St to Pulaski St)		0.20	04, 05			
170	Lincoln St Sidewalk (Heyward St to Whaley St)		0.11	05			
172	Lyon St Sidewalk (Gervais St to Washington St)		0.21	05			
179	Pinehurst Sidewalk (Harrison Road to Forest Drive)		0.70	03			
191	Veterans Sidewalk (Coachmaker Road to Coatsdale Road)		0.06	06, 11			
192	Veterans Sidewalk (Garners Ferry Rd to Wormwood Dr)		0.34	11			
193	Wayne St Sidewalk (Calhoun St to Laurel St)		0.20	04,05			
442	Sidewalk Package "S5"	1	0.26		\$476,230.00	\$133,538.98	Mar-2017
184	Senate St Sidewalk (Gladden St to Kings St)		0.26	05,06	• •		

718	Sidewalk Package "S7"		3	0.75			\$1,880,076.00	\$181,606.42	Nov-2018
150	Bratton St Sidewalk (King St to Fairview (previously to Maple))			0.15		05			
163	Grand St Sidewalk (Shealy St to Hydrick St)			0.46		04			
188	Marion St Sidewalk (Dreher to Crestwood - previously			0.14	(	)5,10			
	Heyward/Marion/Superior/Holt)								
745	Sidewalk Package "S8"		2	0.16			\$701 <i>,</i> 220.00	\$113,209.52	Feb-2019
177	Pelham Dr Sidewalk (Gills Creek Parkway to Garners Ferry Rd)			0.09		06			
189	Tryon St Sidewalk (Catawba St to Heyward St)			0.07		05			
766	Sidewalk Package "S9"		1	0.33			\$92,891.00	\$193,406.14	Jul-2019
167	Koon Road Sidewalk (Malinda Road to Farmview Street)			0.33		03			
182	Capers Ave Sidewalk (S. Ravenel to S. Ott)(previously Royster St )		1	0.11		05	\$95,357.00	\$58,038.81	Feb-2019
	Sidewalk Total		30	7.21			\$10,270,676.00	\$1,428,149.60	
Bik	eway		Project	Length		District	Referendum	<sup>1</sup> Expended	<sup>2</sup> Substanti
			Count	(miles)					Completio
266	Two Notch Rd Bikeways (Head St to Albritton Rd - previously	1		3.50	03	\$	2,435,039.00		
	Beltline to Parklane)								
252	O'Neil Court Bikeway	1	1.35		03, 08	\$\$	85,675.00		
421	Previously Completed Bikeway Projects	5	1.93			\$3	393,706.00		
206	Blossom St Bikeways (Williams St to Huger St)		0.10		05				
238	Greene St Bikeways (Assembly St to 350' west of Lincoln St)		0.27		05				
			0.27		05				
250	Main St Bikeways (Elmwood Ave to Sunset Dr)		1.20		05 04				
	Main St Bikeways (Elmwood Ave to Sunset Dr)	7	1.20		04		\$2,914,420.00	\$0.00	
270	Main St Bikeways (Elmwood Ave to Sunset Dr) Wheat St Bikeways (Sumter St to Assembly St)	7	1.20	Length	04	District	\$2,914,420.00 <b>Referendum</b>	\$0.00 <sup>1</sup> Expended	<sup>2</sup> Substanti
270	Main St Bikeways (Elmwood Ave to Sunset Dr) Wheat St Bikeways (Sumter St to Assembly St) Bikeway Total	7	1.20 0.19	Length (miles)	04	District		-	<sup>2</sup> Substanti Completic
<u>270</u> Ped	Main St Bikeways (Elmwood Ave to Sunset Dr) Wheat St Bikeways (Sumter St to Assembly St) Bikeway Total	7	1.20 0.19 Project	-	04			-	
270 Ped	Main St Bikeways (Elmwood Ave to Sunset Dr) Wheat St Bikeways (Sumter St to Assembly St) Bikeway Total estrian Improvement		1.20 0.19 Project	-	04 05	5 \$	Referendum	-	
270 Ped 106 107	Main St Bikeways (Elmwood Ave to Sunset Dr) Wheat St Bikeways (Sumter St to Assembly St) Bikeway Total estrian Improvement Broad River Rd and Bush River Rd Pedestrian Improvements	1	1.20 0.19 Project	-	04 05 04, 05	5 ¢	<b>Referendum</b>	-	
270 Ped 106 107 108	Main St Bikeways (Elmwood Ave to Sunset Dr) Wheat St Bikeways (Sumter St to Assembly St) Bikeway Total estrian Improvement Broad River Rd and Bush River Rd Pedestrian Improvements Devine St and Harden St/Santee Ave Pedestrian	1 1	1.20 0.19 Project	-	04 05 04, 05 05	5 \$ \$ \$	<b>Referendum</b> 94,536.00 94,536.00	-	
270 Ped 106 107 108 110	Main St Bikeways (Elmwood Ave to Sunset Dr) Wheat St Bikeways (Sumter St to Assembly St) Bikeway Total estrian Improvement Broad River Rd and Bush River Rd Pedestrian Improvements Devine St and Harden St/Santee Ave Pedestrian Elmwood Ave and Bull St Pedestrian Improvements Harden St and Gervais St Pedestrian Improvements	1 1 1	1.20 0.19 Project	-	04 05 04, 05 04	5 \$ \$ 5 \$	<b>Referendum</b> 594,536.00 594,536.00 594,536.00	-	
270 Ped 106 107 108 110 111	Main St Bikeways (Elmwood Ave to Sunset Dr) Wheat St Bikeways (Sumter St to Assembly St) Bikeway Total estrian Improvement Broad River Rd and Bush River Rd Pedestrian Improvements Devine St and Harden St/Santee Ave Pedestrian Elmwood Ave and Bull St Pedestrian Improvements	1 1 1 1	1.20 0.19 Project	-	04 05 04, 05 04 04, 05	5 ¢ ¢ 5 ¢	<b>Referendum</b> 94,536.00 94,536.00 94,536.00 94,536.00	-	
270 Ped 106 107 108 110 111 112	Main St Bikeways (Elmwood Ave to Sunset Dr) Wheat St Bikeways (Sumter St to Assembly St) Bikeway Total estrian Improvement Broad River Rd and Bush River Rd Pedestrian Improvements Devine St and Harden St/Santee Ave Pedestrian Elmwood Ave and Bull St Pedestrian Improvements Harden St and Gervais St Pedestrian Improvements Huger St and Blossom St Pedestrian Improvements	1 1 1 1 1	1.20 0.19 Project	-	04 05 04, 05 05 04 04, 05 05		<b>Referendum</b> 94,536.00 94,536.00 94,536.00 94,536.00 94,536.00	-	
270 Ped 106 107 108 110 111 112 113	Main St Bikeways (Elmwood Ave to Sunset Dr) Wheat St Bikeways (Sumter St to Assembly St) Bikeway Total estrian Improvement Broad River Rd and Bush River Rd Pedestrian Improvements Devine St and Harden St/Santee Ave Pedestrian Elmwood Ave and Bull St Pedestrian Improvements Harden St and Gervais St Pedestrian Improvements Huger St and Blossom St Pedestrian Improvements Huger St and Gervais St Pedestrian Improvements	1 1 1 1 1 1	1.20 0.19 Project	-	04 05 04, 05 04 04, 05 05 05 05		<b>Referendum</b> 594,536.00 594,536.00 594,536.00 594,536.00 594,536.00 594,536.00	-	

April 2020

Dirt Ro	ad	Project	Length	District	Referendum	<sup>1</sup> Expended	<sup>2</sup> Substantia
	Pedestrian Improvement Total	28	0		\$2,647,008.00	\$580,894.52	
.30	Two Notch Rd and Sparkleberry Ln Pedestrian Improvements	1		09			
.29	Two Notch Rd and Maingate Dr/Windsor Lake Blvd Pedestrian Improvements	1		03			
.27	Two Notch Rd and Brickyard Rd Pedestrian Improvements	1		08, 09			
L25	Rosewood Dr and Pickens St Pedestrian Improvements	1		05, 10			
124	Rosewood Dr and Ott Rd Pedestrian Improvements	1		05			
123	Rosewood Dr and Marion St Pedestrian Improvements	1		05, 10			
L21	Rosewood Dr and Holly St Pedestrian Improvements	1		05			
.20	Rosewood Dr and Harden St Pedestrian Improvements	1		05			
.19	Rosewood Dr and Beltline Blvd Pedestrian Improvements	1		05,06			
16	Main St and Calhoun St Pedestrian Improvements	1		04			
.09	Elmwood Ave and Park St Pedestrian Improvements	1		04			
.05	Blossom St and Saluda Ave Pedestrian Improvements	1		05			
L04	Assembly St and Washington St Pedestrian Improvements	1		04, 05			
L03	Assembly St and Laurel St Pedestrian Improvements	1		04			
L02	Assembly St and Gervais St Pedestrian Improvements	1		04, 05			
L01	Assembly St and Calhoun St Pedestrian Improvements	1		04			Ū
67	Pedestrian Improvement Projects	16			\$1,512,576.00	\$580,894.52	Aug-2019
26	Rosewood Dr and Kilbourne Rd Pedestrian Improvements Two Notch Rd and Alpine Rd Pedestrian Improvements	1		05, 06 03, 07	\$94,536.00 \$94,536.00		

Dirt Road		Project	Length		District	Referendum	<sup>1</sup> Expen	ded	<sup>2</sup> Substantial
		Count	(miles)						Completion
2014 Dirt Road Paving Package "B"	10	2.51				\$1,192	,901.01	Nov-	2014
333 Ethels Avenue		0.20		07					
334 Harold Street		0.26		07					
335 India Street		0.25		07					
337 Peafowl Road		0.19		07					
336 Pilgrim Road		0.47		07					
338 Prestley Drive		0.24		07					
339 Tammy Drive		0.09		07					
340 Ted Street		0.17		07					

341	Townsend Street		0.04	07		
342	William Duffie Road		0.60	07		
16	2014 Dirt Road Paving Package "C"	12	1.68		\$1,380,537.72	Jan-2015
348	Annie Entzminger Court		0.13	02		
344	Cedar Grove Lane		0.30	01		
350	Cheek Street		0.07	09		
349	Christy Creek Court		0.15	11		
351	Clayton Street		0.14	09		
345	Cliff Anderson Road		0.05	02		
352	Griggs Street		0.07	09		
353	Polk Street		0.07	09		
354	Sarah Road		0.14	09		
343	Tiger Paw Lane		0.18	01		
347	Winterwood Court		0.25	02		
346	Zachary Lane		0.13	02		
12	2014 Dirt Road Paving Package "D"	3	1.22		\$999,637.05	Jan-2015
60	Boylston Road		0.34	07		
58	Dunes Point		0.08	09		
59	Overlook Drive		0.80	07,09		
14	2014 Dirt Road Paving Package "E"	5	0.72		\$626,908.98	Jul-2015
32	Kirk Road		0.10	10		
861	Pleasant Grove Lane		0.14	10		
62	PR Webber Road		0.22	10		
63	Simon Weston Road		0.13	10		
64	Sumpter Road		0.13	10		
31	2015 Dirt Road Paving Package "F" (Jouster St.)	1	0.12		\$166,004.01	Jun-2016
'95	Jouster St		0.12	09		
58	Transportation Improvement Contract 1	15	1.66		\$2,398,494.01	Feb-2019
559	Amenity Ct Dirt Road Paving		0.07	1		
60	Archer Ave Dirt Road Paving		0.38	9		
562	Cabin Cove Rd Dirt Road Paving		0.04	1		
64	Deloach Dr Dirt Road Paving		0.07	11		
	-					
565	Hattie Rd Dirt Road Paving		0.08	7		
567	Miller Rd Dirt Road Paving		0.04	1		

April 2020

	Count	(miles)				Completion
acing	Project	Length	District	Referendum	<sup>1</sup> Expended	<sup>2</sup> Substantia
Dirt Road Total	57	9.62		\$0.00	\$8,424,046.51	
	±		03		<i>↓</i> ,,,,,,,,,,,,,,,,,,,,,,,,,,,,,,,,,,,,	periority
-	1		11		\$51 947 28	pending
-						
-						
	5		01		3202'0T1'2A	pending
	E		07		¢202 017 50	nending
	3		02		\$552,/57.86	pending
	2		02			
	2				\$672,041.00	pending
-			9			
C C						
-						
			1			
			11			
Paul Rd Dirt Road Paving			2			
Normandy Rd Dirt Road Paving		0.04	5			
	Paul Rd Dirt Road Paving Pringle Rd Dirt Road Paving Shady Grove Church Rd Dirt Road Paving Tuck Ct Dirt Road Paving Tucker Town Ct Dirt Road Paving Westchester Ave Dirt Road Paving Dirt Road Paving Package "G" Della Mae Court La Brew Drive Dirt Road Paving Package "H" Minger Road W Miriam Avenue S Hask Jacobs Road Dirt Road Paving Package "I" Amick Dr Julian Addy Cir Howard Coogler Rd Manus Rd SE Sedgewood Rd Dirt Road Paving Package "J" Hall St Dirt Road Total	Normandy Rd Dirt Road PavingPaul Rd Dirt Road PavingPringle Rd Dirt Road PavingShady Grove Church Rd Dirt Road PavingTuck Ct Dirt Road PavingTucker Town Ct Dirt Road PavingWestchester Ave Dirt Road PavingDirt Road Paving Package "G"Dirt Road Paving Package "H"A Brew DriveDirt Road Paving Package "H"S Hask Jacobs RoadDirt Road Paving Package "I"S Hask Jacobs RoadDirt Road Paving Package "I"Julian Addy CirHoward Coogler RdManus RdSE Sedgewood RdDirt Road TotalStateDirt Road TotalStateStateStateStateStateStateStateS Sedgewood RdDirt Road TotalState<	Normandy Rd Dirt Road Paving0.04Paul Rd Dirt Road Paving0.1Pringle Rd Dirt Road Paving0.08Shady Grove Church Rd Dirt Road Paving0.23Tuck Ct Dirt Road Paving0.23Tucker Town Ct Dirt Road Paving0.21Dirt Road Paving Package "G"2Della Mae Court0.26La Brew Drive0.06Dirt Road Paving Package "H"3Minger Road0.30W Miriam Avenue0.02S Hask Jacobs Road0.15Dirt Road Paving Package "I"5Amick Dr0.04Julian Addy Cir0.10Howard Coogler Rd0.33Dirt Road Paving Package "J"1Amick Dr0.33Dirt Road Paving Package "J"1O.030.30Dirt Road Total57Optic Road Total57Optic Kage Total57Optic Kage Total57Optic Kage Total57Optic Kage Total57	Normandy Rd Dirt Road Paving     0.04     5       Paul Rd Dirt Road Paving     0.1     2       Pringle Rd Dirt Road Paving     0.08     11       Shady Grove Church Rd Dirt Road Paving     0.08     1       Tuck Ct Dirt Road Paving     0.23     9       Tucker Town Ct Dirt Road Paving     0.06     10       Westchester Ave Dirt Road Paving     0.21     9       Dirt Road Paving Package "G"     2     0.32       Della Mae Court     0.26     02       La Brew Drive     0.06     02       Dirt Road Paving Package "H"     3     0.47       Minger Road     0.30     02       W Miriam Avenue     0.02     04       S Hask Jacobs Road     0.15     07       Dirt Road Paving Package "I"     5     0.89       Amick Dr     0.04     01       Julian Addy Cir     0.10     01       Howard Coogler Rd     0.54     01       Manus Rd     0.03     03       SE Sedgewood Rd     0.13     11       Dirt Road Total	Normandy Rd Dirt Road Paving     0.04     5       Paul Rd Dirt Road Paving     0.1     2       Pringle Rd Dirt Road Paving     0.08     11       Shady Grove Church Rd Dirt Road Paving     0.23     9       Tuck Ct Dirt Road Paving     0.23     9       Tucker Town Ct Dirt Road Paving     0.21     9       Tucker Town Ct Dirt Road Paving     0.26     02       Della Mae Court     0.26     02       Della Mae Court     0.26     02       Dirt Road Paving Package "G"     0.30     02       Dirt Road Paving Package "H"     3     0.47       Minger Road     0.30     02       Dirt Road Paving Package "H"     3     0.47       Minger Road     0.30     02       W Miriam Avenue     0.02     04       S Hask Jacobs Road     0.15     07       Dirt Road Paving Package "I"     0.10     1       Julian Addy Cir     0.10     01       Howard Coogler Rd     0.13     11       Manus Rd     0.03     03       Dirt Road To	Normandy Rd Dirt Road Paving     0.04     5       Paul Rd Dirt Road Paving     0.1     2       Pringle Rd Dirt Road Paving     0.08     11       Shady Grove Church Rd Dirt Road Paving     0.08     1       Tuck Ct Dirt Road Paving     0.06     10       Tucker Town Ct Dirt Road Paving     0.11     9       Westchester Ave Dirt Road Paving     0.21     9       Dirt Road Paving Package "G"     2     0.32     \$672,041.00       Della Mae Court     0.26     02     552,757.86       Minger Road     0.30     02     \$552,757.86       Minger Road     0.15     07     \$382,817.59       Amick Dr     0.04     01     1       Julian Addy Cir     0.01     01     \$382,817.59       Amick Dr     0.02     04     5     \$382,817.59       Amick Dr     0.04     01     1     1       Julian Addy Cir     0.04     01     1     1       Manus Rd     0.08     01     \$51,947.28     1       Manus Rd

369	Murray Point Lane		0.14	01		
366	Muskrat Run		0.52	01		
367	Silver Fox Lane		0.64	01		
365	South Royal Tower Drive		0.27	01		
378	Southern Drive		0.18	10		
371	St. Albans Road		0.60	01		
372	St. Stephens East		0.05	01		
373	St. Stephens West		0.06	01		
375	Sweet Thorne Road		1.06	01		
315	2014 Resurfacing Package "B"	16	6.10		\$1,677,016.94	Jun-2015
389	American Italian Way		0.85	10		
384	Arcola Drive		0.56	08		
392	Beaver Dam Road		0.73	09		
386	Constable Lane		0.08	08		
382	Harrington Drive		0.44	08		
381	Harvest Hill Avenue		0.07	10		
387	Hibernia Street		0.07	08		
385	Inway Drive		0.43	08		
390	Quaker Road		0.24	10		
437	Roundtree Road		0.40	07		
391	Sagemont Drive		0.46	10		
383	Splendora Drive		0.13	08		
587	Valhalla Court		0.02	09		
379	Windmill Orchard Road		0.19	09		
380	Windridge Road		0.19	09		
388	Wotan Road		1.24	09		
320	2014 Resurfacing Package "C"	15	2.36		\$1,490,665.17	Dec-2015
407	Baker House Court		0.03	07		
401	Baker House Road		0.17	07		
404	Blakesmoor Road		0.17	07		
405	Calley Court		0.03	07		
398	Claey Court		0.02	07		
397	Finn Court		0.04	07		
395	Firebridge Road		0.21	07		
396	Gale River Road		0.14	07		

394	Great North Road		0.71	07		
402	Halton Court		0.11	07		
400	King Maker Court		0.06	07		
403	South Shields Road		0.20	07		
393	Trader Mill Road		0.43	07		
406	Tweed Court		0.02	07		
586	2016 Resurfacing Package "H"	125	23.41		\$6,650,809.28	Nov-2017
470	Abberton Court		0.04	07		
471	Ashbourne Road		0.17	01		
472	Baldur Court		0.10	09		
473	Beckton Court		0.07	07		
474	Brookwood Drive		0.40	10		
475	Business Park Boulevard		0.37	07		
476	Camino Court		0.08	10		
477	Cape Lookout Court		0.08	02		
478	Chanwood Court		0.27	11		
479	Chanwood Drive		0.44	11		
480	Charles Towne Court		0.36	11		
481	Chimneyridge Drive		0.17	10		
482	Chukker Hill Court		0.02	09		
483	Cockspur Road		0.22	01		
484	Columbia Ave		0.21	02		
485	Commerce Drive NE		0.24	03		
486	Corby Court		0.03	07		
487	Cowdray Park		0.20	09		
488	Craigwood Drive		0.42	09		
489	Cranley Court		0.02	07		
490	Cranley Road		0.25	07		
491	Creekfield Court		0.06	07		
492	Crown Point Court		0.12	02		
493	Denbeck Road		0.24	01		
494	Doncaster Drive		0.56	01		
495	Durham Creek Court		0.14	07		
496	Esther Circle		0.02	07		
497	Fairfield Park Road		0.02	07		
498	Finley Road		0.21	07		
			0.21	Page 74		

499	Flagbury Road	0.06	01
500	Fontaine Center Drive	0.30	03
501	Foxwood Knl	0.08	09
502	Freya Court	0.03	09
503	Green Rose Road	0.12	07
504	Green Springs Circle	0.04	08
505	Green Springs Court	0.18	08
585	Greengate Court	0.02	03
586	Greengate Drive	0.31	03
506	Grinders Mill Road	0.25	07
507	Gristmill Court	0.09	07
508	Halling Court	0.04	09
509	Halling Drive	0.34	09
510	Hamilton Drive	0.36	07
511	Hexham Circle	0.17	01
512	Hurlingham Drive	0.16	09
513	Kelly Court	0.04	07
514	Lansing Circle	0.26	07
515	Lee Hills Drive	0.29	11
516	Leila Lane	0.11	07
517	Lindevon Lane	0.07	07
518	Locklier Road	0.17	07
590	Loki Court	0.05	09
519	Lowescroft Circle	0.15	01
587	Maingate Drive	0.25	03
520	Midgard Court	0.02	09
521	Millhouse Circle	0.02	07
522	Millhouse Court	0.16	07
523	Millstone Court	0.09	07
524	Millwood Court	0.08	11
525	Millwood Drive	0.62	11
526	Moss Field Court	0.03	07
527	Moss Field Road	0.23	07
528	Mountain Laurel Court	0.13	08
529	Mountain Laurel Lane.	0.16	08

531	N Donar Court	0.05	09
532	N Donar Drive	0.96	09
533	N Highland Forest Drive	0.47	07
534	Newworth Court	0.08	07
591	Norse Drive	0.17	09
535	Northbrown Court	0.03	10
536	Northbrown Road	0.09	10
537	Northfield Court	0.07	07
538	Oak Brook Court	0.04	09
539	Oak Brook Drive	0.66	09
540	Oakleaf Road	0.24	08
541	Odin Court	0.05	09
542	Ola Street	0.05	07
543	Ouida Street	0.10	03
544	Paddock Place	0.03	09
545	Penelope Lane	0.12	07
546	Pioneers Point Court	0.09	02
547	Pond Ridge Road E	0.21	09
548	Ralph Court	0.07	07
549	Roxann Drive	0.05	03
550	Runneymede Court	0.03	09
551	Runneymede Drive	0.07	09
552	Saddleback Ledge Court	0.09	02
553	Saddletrail Road	0.32	07
554	Saint Albans Court	0.07	01
555	Settlers Way	0.10	02
556	Sheridan Drive	0.34	08
557	Shetford Road	0.25	01
558	Smithfield Road	0.23	03
559	Split Rock Court	0.08	02
560	Springwoods Lake Drive	0.17	07
561	Springwoods Lake Point	0.14	07
562	Stanford Ridge Court	0.07	01
563	Stockport Road	0.16	07
588	Stonegate Drive	0.36	03
564	Surfwood Drive	0.24	10

age 76

566     Sweet Thorne Court     0.09     01       567     Tea Rose Court     0.06     08       568     Thornfield Court     0.03     07       569     Thornfield Court     0.04     035     07       570     Thornfield Court     0.04     01     573       571     Timber Knoll Drive     0.40     01     573       573     Valhalla Circle     0.25     09       594     Valhalla Circle     0.25     09       592     Valkyrie Bivd     0.27     09       573     Valley End Court     0.06     01       574     Wallbrook Court     0.03     07       574     Walkyrie Bivd     0.27     09       575     Wats Lane     0.23     07       576     Wayland Court     0.11     09       577     Whiteask Ridge Road     0.17     07       580     Wionslow Court     0.16     07       581     Wionslow Court     0.11     09       582 <th>565</th> <th>Sweet Thorne Circle</th> <th></th> <th>0.48</th> <th>01</th> <th></th> <th></th>	565	Sweet Thorne Circle		0.48	01		
568   Thornfield Court   0.03   07     569   Thornfield Road   0.06   09     571   Timber Knoll Drive   0.40   01     572   Tomafield Court   0.40   01     572   Tomafield Court   0.40   07     572   Tomafield Court   0.40   07     573   Valhalla Circle   0.25   09     594   Valhalla Drive   0.63   07     575   Wallbrok Court   0.03   07     574   Wallbrok Court   0.03   07     575   Wayland Court   0.05   09     576   Wayland Court   0.05   09     577   Whiteoak Ridge Road   0.11   09     578   Wildwood Club Court   0.03   09     579   Wildwood Club Court   0.11   03     580   Woodshore Court   0.11   03     581   Winslow Court   0.11   03     582   Woodshore Cricle   0.40   08     584   Woodshore Court   0.11   03							
569   Thornfield Road   0.35   07     570   Thornfield Road   0.64   09     571   Timber Knoll Drive   0.40   01     572   Tomafield Court   0.04   07     593   Valhalla Circle   0.25   09     594   Valhalla Drive   1.66   09     592   Valkyrie Blvd   0.27   09     573   Vatley End Court   0.23   07     574   Vallbrook Court   0.66   01     575   Watts Lane   0.23   07     576   Walyand Court   0.66   01     577   Whiteoak Ridge Road   0.17   07     578   Wildewood Club Court   0.11   09     579   Wilsow Court   0.16   07     580   Woodshore Court   0.11   03     581   Winslow Way   0.79   07     582   Woodshore Court   0.06   08     583   Woodshore Court   0.04   08     584   Woodshore Court   0.04   01  <							
570   Thornridge Road   0.06   09     571   Timber Knoll Drive   0.04   01     572   Tomafield Court   0.04   07     593   Valhalla Circle   0.25   09     594   Valhalla Drive   0.06   07     595   Valhalla Drive   0.03   07     573   Valley End Court   0.03   07     574   Wallbrook Court   0.03   07     575   Wayland Court   0.03   07     576   Wayland Court   0.11   09     577   Whilewood Club Court   0.11   09     578   Wildewood Club Court   0.11   09     579   Wildewood Club Court   0.11   03     580   Winslow Court   0.16   07     581   Winslow Court   0.16   07     582   Woodshore Circle   0.10   08     584   Woodshore Circle   0.14   01     597   Resurfacing Package 'I''   9   1.73   \$1,016,782.77   Nov-2017     597 <t< td=""><td></td><td></td><td></td><td></td><td></td><td></td><td></td></t<>							
571   Timber Knoll Drive   0.40   01     572   Tomafield Court   0.04   07     593   Valhalla Circle   0.25   09     594   Valhalla Drive   1.66   09     592   Valkyrie Blvd   0.03   07     593   Valkyrie Blvd   0.06   01     574   Wallbrook Court   0.06   01     575   Watts Lane   0.05   09     576   Wayland Court   0.05   09     577   Whiteoak Ridge Road   0.11   09     578   Wildewood Club Court   0.11   09     578   Wildewood Club Court   0.11   09     580   Winslow Way   0.79   07     581   Winslow Way   0.04   08     582   Woodshore Curte   0.04   08     583   Woodshore Curte   0.11   03     584   Woodshore Curte   0.14   08     584   Woodshore Curte   0.46   01     597   Resurfacing Package "I"   9   1.73   <							
572   Tomafield Court   0.04   07     593   Valhalla Circle   0.25   09     594   Valkyire Blvd   0.66   09     573   Valley End Court   0.06   01     574   Wallbrook Court   0.06   01     575   Wayland Court   0.05   09     576   Wayland Court   0.01   07     577   Whilewood Club Court   0.03   07     578   Wildewood Club Court   0.01   09     579   Willewood Club Court   0.03   09     579   Willewood Club Court   0.11   09     580   Wonslow Court   0.16   07     581   Winslow Court   0.11   03     582   Woodshore Circle   0.06   08     583   Woodshore Cortle   0.04   08     584   Woodshore Cortle   0.41   08     597   Resurfacing Package "I"   9   1.73   \$1,016,782.77   Nov-2017     597   Resurfacing Package "I"   0.41   01   144   144 <td></td> <td>÷</td> <td></td> <td></td> <td>09</td> <td></td> <td></td>		÷			09		
593   Valhalla Circle   0.25   09     594   Valhalla Drive   1.66   09     592   Valley End Court   0.03   07     574   Wallbrook Court   0.06   01     575   Watls Lane   0.05   09     576   Wayland Court   0.05   09     577   Whiteoak Ridge Road   0.17   07     578   Wildewood Club Court   0.03   09     579   Willow Bend Court   0.10   03     580   Winslow Court   0.16   07     581   Winslow Court   0.10   03     582   Woodgate Drive   0.11   03     583   Woodshore Court   0.06   08     584   Woodshore Court   0.04   08     583   Woodshore Court   0.04   08     597   Resurfacing Package "I"   9   1.73     597   Resurfacing Package "I"   9   1.73     597   Resurfacing Package "I"   0.04   01     597   Resurfacing Package "I"   0.14	571	Timber Knoll Drive		0.40	01		
594   Valhalla Drive   1.66   09     592   Valkyrie Blvd   0.27   09     573   Valley End Court   0.03   07     574   Wallbrook Court   0.06   01     575   Watts Lane   0.23   07     576   Watts Lane   0.05   09     577   Whiteoak Ridge Road   0.17   07     578   Wildewood Club Court   0.11   09     579   Willow Bend Court   0.13   09     579   Willow Bend Court   0.16   07     580   Winslow Court   0.11   03     581   Winslow Court   0.11   03     582   Woodshore Court   0.04   08     583   Woodshore Court   0.41   08     584   Woodshore Drive   0.46   01     597   Resurfacing Package "!"   9   1.73   \$1,016,782.77   Nov-2017     597   Resurfacing Package "!"   9   1.73   \$1,016,782.77   Nov-2017     444   Brickling Road   0.04   01							
592   Valkyrie Blvd   0.27   09     573   Valley End Court   0.03   07     574   Wallbrook Court   0.06   01     575   Wats Lane   0.23   07     576   Wayland Court   0.05   09     577   Whiteoak Ridge Road   0.17   07     578   Wildowood Club Court   0.03   09     579   Willow Bend Court   0.16   07     580   Winslow Court   0.16   07     581   Winslow Way   0.79   07     582   Woodshore Circle   0.06   08     583   Woodshore Circle   0.04   08     584   Woodshore Circle   0.04   08     585   Woodshore Circle   0.04   08     584   Woodshore Circle   0.04   08     585   Resurfacing Package "I"   9   1.73   \$1,016,782.77   Nov-2017     444   Brickling Road   0.46   01   444   Cores View Drive   0.16   01     444   Cores View Drive	593	Valhalla Circle		0.25	09		
573   Valley End Court   0.03   07     574   Wallbrook Court   0.06   01     575   Wats Lane   0.23   07     576   Wayland Court   0.05   09     577   Whiteoak Ridge Road   0.17   07     578   Wildewood Club Court   0.11   09     579   Wildewood Club Court   0.16   07     580   Winslow Way   0.79   07     581   Winslow Way   0.79   07     582   Woodshore Circle   0.06   08     583   Woodshore Court   0.04   08     584   Woodshore Circle   0.04   08     585   Woodshore Court   0.04   08     584   Woodshore Court   0.04   01     597   Resurfacing Package "!"   9   1.3   \$1,016,782.77   Nov-2017     444   Brickling Road   0.04   01   1   1   1     444   Core View Drive   0.06   01   1   1   1     444   Brickling Road </td <td>594</td> <td>Valhalla Drive</td> <td></td> <td>1.66</td> <td>09</td> <td></td> <td></td>	594	Valhalla Drive		1.66	09		
574   Wallbrook Court   0.06   01     575   Watts Lane   0.23   07     576   Walcoukt Court   0.05   09     577   Whiteoak Ridge Road   0.11   09     578   Wildewood Club Court   0.11   09     579   Willow Bend Court   0.16   07     580   Winslow Court   0.16   07     581   Winslow Way   0.79   07     582   Woodshore Cricle   0.06   08     583   Woodshore Court   0.04   08     584   Woodshore Court   0.41   08     583   Woodshore Court   0.41   08     584   Woodshore Drive   0.41   08     583   Woodshore Drive   0.41   08     597   Resurfacing Package "I"   9   1.73   \$473,079.92   Jul-2015     597   Resurfacing Package "I"   9   1.73   \$1,016,782.77   Nov-2017     444   Brickling Road   0.46   01   4444   Cove Court   0.07   01	592	Valkyrie Blvd		0.27	09		
575   Wats Lane   0.23   07     576   Wayland Court   0.05   09     577   Whiteoak Ridge Road   0.17   07     578   Wildewood Club Court   0.03   09     579   Willow Bend Court   0.16   07     580   Winslow Court   0.16   07     581   Winslow Way   0.79   07     582   Woodshore Court   0.11   03     582   Woodshore Court   0.06   08     583   Woodshore Court   0.04   08     584   Woodshore Court   0.41   08     597   Resurfacing Package "I"   9   1.73   \$473,079.92   Jul-2015     597   Resurfacing Package "I"   9   1.73   \$1,016,782.77   Nov-2017     444   Brickling Road   0.04   01   1   1   1     445   Cove Court   0.04   01   1   1   1     444   Brickling Road   0.07   01   1   1   1     444   Cove Court   <	573	Valley End Court		0.03	07		
576   Wayland Court   0.05   09     577   Whiteoak Ridge Road   0.17   07     578   Wildewood Club Court   0.11   09     579   Willow Bend Court   0.03   09     578   Winslow Court   0.16   07     580   Winslow Court   0.16   07     581   Winslow Court   0.11   03     582   Woodshore Circle   0.06   08     583   Woodshore Court   0.04   08     584   Woodshore Drive   0.41   08     584   Woodshore Drive   0.41   08     597   Resurfacing Package "I"   9   1.73   Nov-2017     597   Resurfacing Road   0.06   01   104     444   Brickling Road   0.46   01   104   101     444   Brickling Road   0.07   01   144   104     444   Cove View Drive   0.16   01   144   144     444   Grokupt Drive   0.16   01   1444   1444   144	574	Wallbrook Court		0.06	01		
577   Whiteoak Ridge Road   0.17   07     578   Wildewood Club Court   0.11   09     579   Willow Bend Court   0.03   09     580   Winslow Court   0.16   07     581   Winslow Way   0.79   07     582   Woodgate Drive   0.11   03     582   Woodshore Circle   0.06   08     583   Woodshore Court   0.04   08     584   Woodshore Drive   0.41   08     585   Woodshore Court   0.04   08     584   Woodshore Drive   0.41   08     597   Resurfacing Package "I"   9   1.73   \$1,016,782.77   Nov-2017     597   Resurfacing Package "I"   9   1.73   \$1,016,782.77   Nov-2017     444   Brickling Road   0.46   01   444   60x Court   0.07   01     444   Brickling Road   0.16   01   444   60x Court   0.16   01     444   Brickling Road   0.16   01   1   45   1	575	Watts Lane		0.23	07		
578   Wildewood Cub Court   0.11   09     579   Willow Bend Court   0.03   09     580   Winslow Court   0.16   07     581   Winslow Way   0.79   07     582   Woodgate Drive   0.11   03     582   Woodshore Circle   0.06   08     583   Woodshore Court   0.04   08     584   Woodshore Drive   0.41   08     584   Woodshore Drive   0.41   08     585   Resurfacing Package "I"   9   1.73   \$1,016,782.77   Nov-2017     597   Resurfacing Package "I"   9   1.73   \$1,016,782.77   Nov-2017     444   Brickling Road   0.04   01   1   1   1   1   1     444   Cove Court   0.07   01   1<	576	Wayland Court		0.05	09		
579   Willow Bend Court   0.03   09     580   Winslow Court   0.16   07     581   Winslow Way   0.79   07     589   Woodgate Drive   0.11   03     582   Woodshore Circle   0.06   08     583   Woodshore Court   0.04   08     584   Woodshore Drive   0.41   08     408   Pavement Management System   1   \$473,079.92   Jul-2015     597   Resurfacing Package "I"   9   1.73   \$1,016,782.77   Nov-2017     444   Brickling Road   0.04   01   4444   Cove Court   0.07   01     445   Cove View Drive   0.07   01   1   1   1     446   Cotswold Court   0.04   01   1   1   1     447   Cove Court   0.07   01   1   1   1     448   Cove View Drive   0.14   01   1   1   1     452   Hayburg Drive   0.27   01   1   1   1	577	Whiteoak Ridge Road		0.17	07		
580   Winslow Court   0.16   07     581   Winslow Way   0.79   07     589   Woodgate Drive   0.11   03     582   Woodshore Circle   0.06   08     583   Woodshore Court   0.04   08     584   Woodshore Drive   0.41   08     408   Pavement Management System   1   ALL   \$473,079.92   Jul-2015     597   Resurfacing Package "I"   9   1.73   \$1,016,782.77   Nov-2017     444   Brickling Road   0.04   01   444   6 cove View Drive   0.06   01     445   Cove Court   0.07   01   444   5473,079.92   Jul-2015     444   Brickling Road   0.046   01   1   1   1     446   Cove View Drive   0.16   01   1   1   1     452   Hayburg Drive   0.16   01   1   1   1     453   Headwater Circle   0.27   01   1   1   1     453   Headwater Circle	578	Wildewood Club Court		0.11	09		
581   Winslow Way   0.79   07     589   Woodgate Drive   0.11   03     582   Woodshore Circle   0.06   08     583   Woodshore Court   0.04   08     584   Woodshore Drive   0.41   08     408   Pavement Management System   1   ALL   \$473,079.92   Jul-2015     597   Resurfacing Package "J"   9   1.73   \$1,016,782.77   Nov-2017     444   Brickling Road   0.04   01   444   6 cotswold Court   0.07   01     445   Cove View Drive   0.16   01   445   445   0.14   01     452   Hayburg Drive   0.14   01   453   464   0.14   01     453   Headwater Circle   0.27   01   455   Shell Cracker Court   0.04   01     468   Wells Point Drive   0.19   01   01   01	579	Willow Bend Court		0.03	09		
589   Woodgate Drive   0.11   03     582   Woodshore Circle   0.06   08     583   Woodshore Court   0.04   08     584   Woodshore Drive   0.41   08     408   Pavement Management System   1	580	Winslow Court		0.16	07		
582   Woodshore Circle   0.06   08     583   Woodshore Court   0.04   08     584   Woodshore Drive   0.41   08     408   Pavement Management System   1   ALL   \$473,079.92   Jul-2015     597   Resurfacing Package "I"   9   1.73   \$1,016,782.77   Nov-2017     444   Brickling Road   0.04   01   <	581	Winslow Way		0.79	07		
583   Woodshore Court   0.04   08     584   Woodshore Drive   0.41   08     408   Pavement Management System   1   ALL   \$473,079.92   Jul-2015     597   Resurfacing Package "I"   9   1.73   \$1,016,782.77   Nov-2017     444   Brickling Road   0.04   01   1 </td <td>589</td> <td>Woodgate Drive</td> <td></td> <td>0.11</td> <td>03</td> <td></td> <td></td>	589	Woodgate Drive		0.11	03		
584Woodshore Drive0.4108408Pavement Management System1ALL\$473,079.92Jul-2015597Resurfacing Package "I"91.73\$1,016,782.77Nov-2017444Brickling Road0.460111446Cotswold Court0.040111447Cove Court0.070111448Cove View Drive0.160111452Hayburg Drive0.140111453Headwater Circle0.270111465Shell Cracker Court0.090111	582	Woodshore Circle		0.06	08		
408   Pavement Management System   1   ALL   \$473,079.92   Jul-2015     597   Resurfacing Package "I"   9   1.73   \$1,016,782.77   Nov-2017     444   Brickling Road   0.46   01   1	583	Woodshore Court		0.04	08		
597   Resurfacing Package "I"   9   1.73   \$1,016,782.77   Nov-2017     444   Brickling Road   0.46   01     446   Cotswold Court   0.04   01     447   Cove Court   0.07   01     448   Cove View Drive   0.16   01     452   Hayburg Drive   0.14   01     453   Headwater Circle   0.27   01     465   Shell Cracker Court   0.04   01     468   Wells Point Drive   0.19   01	584	Woodshore Drive		0.41	08		
444Brickling Road0.4601446Cotswold Court0.0401447Cove Court0.0701448Cove View Drive0.1601452Hayburg Drive0.1401453Headwater Circle0.2701465Shell Cracker Court0.0401468Wells Point Drive0.1901	408	Pavement Management System	1		ALL	\$473,079.92	Jul-2015
446Cotswold Court0.0401447Cove Court0.0701448Cove View Drive0.1601452Hayburg Drive0.1401453Headwater Circle0.2701465Shell Cracker Court0.0401468Wells Point Drive0.1901	597	Resurfacing Package "I"	9	1.73		\$1,016,782.77	Nov-2017
447Cove Court0.0701448Cove View Drive0.1601452Hayburg Drive0.1401453Headwater Circle0.2701465Shell Cracker Court0.0401468Wells Point Drive0.1901	444	Brickling Road		0.46	01		
448Cove View Drive0.1601452Hayburg Drive0.1401453Headwater Circle0.2701465Shell Cracker Court0.0401468Wells Point Drive0.1901	446	Cotswold Court		0.04	01		
452Hayburg Drive0.1401453Headwater Circle0.2701465Shell Cracker Court0.0401468Wells Point Drive0.1901	447	Cove Court		0.07	01		
453Headwater Circle0.2701465Shell Cracker Court0.0401468Wells Point Drive0.1901	448	Cove View Drive		0.16	01		
465     Shell Cracker Court     0.04     01       468     Wells Point Drive     0.19     01	452	Hayburg Drive		0.14	01		
468Wells Point Drive0.1901	453	Headwater Circle		0.27	01		
	465	Shell Cracker Court		0.04	01		
	468	Wells Point Drive		0.19			
	469	Wychwood Road					

443	Avocet Court		0.10	02		
449	Egret Court		0.06	02		
454	Heron Court		0.01	02		
455	Heron Drive		0.62	02		
460	Merganser Court		0.05	02		
463	Peregrine Court		0.06	02		
464	Plover Court		0.07	02		
467	Swallow Court		0.07	02		
599	Resurfacing Package "K"	8	0.98		\$549,839.64	Nov-2017
450	Golden Court		0.02	07		
451	Golden Oak Circle		0.03	07		
456	Leaf Circle		0.04	07		
457	Lincolnshire Boulevard		0.12	07		
458	Lincolnshire Court		0.07	07		
459	Meadowlake Drive		0.65	07		
462	Oak Timber Circle		0.03	07		
466	Silver Oak Circle		0.02	07		
596	Resurfacing Package "M"	57	10.28		\$2,805,724.19	Nov-2018
601	Addy Court		0.05	07		
602	Aiken Hunt Circle		0.98	09		
603	Avenel Court		0.03	09		
604	Balfour Court		0.06	07		
605	Brafield Place		0.21	01, 02		
606	Brookline Court		0.03	09		
607	Bucktail Drive		0.14	01		
608	Chasewood Court		0.07	07		
609	Clay Court		0.03	01		
610	, Clearidge Court		0.03	07		
611	Clearwell Court		0.04	07		
612	Darcy Court		0.03	02		
613	Den Hague Court		0.05	09		
614	Deuce Court		0.06	01		
615	Doral Court		0.03	09		
616	Elton Court		0.04	07		
617	Fawnwood Court		0.07	07		
618	Firestone Court		0.03	09		
				Page 78		

619	Forty Love Point	0.55	01
620	Glen Ridge Court	0.10	01
621	Gleneagle Circle (NE section)	0.63	01
622	Glenhawk Loop	0.26	01
623	Green Rose Road	0.81	07
624	Kenmure Court	0.03	09
625	Lancer Court	0.07	07
626	Lionburg Court	0.02	07
627	Marway Court	0.02	01
628	Match Point Drive	0.31	01
629	Meadow Creek Drive	0.17	07
630	Misty Glen Court	0.11	01
631	Newcourt Place	0.04	07
632	North Crossing Court	0.06	09
633	North Crossing Drive	0.15	09
634	Persimmon Wood Court	0.19	01
635	Pintail Lane	0.11	09
636	Pond Edge Lane	0.10	01
637	Racket Road	0.29	01
638	Riverwalk Way	0.26	01, 02
639	Ruthberry Court	0.07	07
640	Sagamare Road	0.20	07
641	Sawgrass Court	0.03	09
642	Set Point Court	0.04	01
643	Spyglass Court	0.08	09
644	Staffwood Drive	0.54	01
645	Stamhope Court	0.14	07
646	Teal Way	0.08	09
647	Tennis Court	0.07	01
648	Tillbury Drive	0.10	07
649	Tipton Circle	0.10	01
650	Toms Chase Road	0.00	01
651	Torwood Drive	1.02	07
652	Touchfield Court	0.08	07
653	Ultra Way	0.08	07
005	Olua way	0.11	UI

655	Windward Court		0.03	07		
656	Woodlands Ridge Road		0.37	09		
657	Yorkton Court		0.08	07		
764	Resurfacing Package "O"	39	4.57		\$1,264,981.11	Nov-2019
822	Baying Hound Way		0.09	09		
823	Berry Ridge Court		0.05	08		
839	Brook Hollow Drive		0.40	08		
824	Carty Drive		0.22	07		
825	Charring Drive		0.06	07		
826	Coland Court		0.09	07		
827	Fair Oaks Drive		0.05	07		
828	Fenwick Court		0.06	08		
829	Firebrick Lane		0.10	10		
830	Fonthill Court		0.06	09		
831	Gateway Corporate Blvd		0.10	07		
832	Gyle Court		0.08	07		
833	Harwell Drive		0.29	09		
834	Joye Circle		0.04	08		
835	Larry Court		0.05	07		
836	Loblolly Drive		0.05	07		
837	Lost Trees Court		0.04	08		
838	Maple Ridge Road		0.45	07		
840	Muirfield Court West		0.18	09		
841	Oak Forest Circle		0.08	07		
842	Pembury Court		0.03	07		
843	Portchester Court		0.03	07		
844	Radcot Court		0.06	08		
845	Salusbury Lane		0.34	08		
846	, Sly Fox Run		0.08	09		
847	Springtree Road		0.11	07		
848	Sprucewood Lane		0.03	07		
849	Staffort Court		0.03	10		
850	Summer Vale Drive		0.24	07		
851	Surrey Lane		0.06	08		
852	Sutter Mills Court		0.06	10		
853	Twin Eagles Drive		0.32	07	_	
	-0			Page 80		
				rage ou		

854	Ventura Court		0.13	08			
855	Ward Court		0.03	03			
856	Wheatridge Court		0.09	08			
857	Whiteoak Ridge Lane		0.04	07			
858	Whitfield Court		0.17	07			
859	Winding Creek Lane		0.11	08			
860	Woodlands Ridge Lane		0.07	09			
658	Transportation Improvement Contract 1	21	6.73			\$2,838,162.46	Feb-2019
678	Arborgate Circle Resurfacing		0.36	02			
679	Beatty Downs Road Resurfacing		0.13	02			
680	Bentwood Court Resurfacing		0.06	09			
681	Calico Circle Resurfacing		0.31	02			
682	Calico Lane Resurfacing		0.74	02			
445	Cedar Lake Road Resurfacing		0.19	07			
684	Frontier Road Resurfacing		0.32	02			
685	Gatlin Court Resurfacing		0.04	11			
686	Gatlin Drive Resurfacing		0.44	11			
687	Harwood Drive Resurfacing		0.20	11			
688	Hickory Ridge Drive Resurfacing		0.59	10			
689	Irish Court Resurfacing		0.04	07			
461	Montreat Court Resurfacing		0.06	11			
690	Old Well Road Resurfacing		0.91	01			
691	Padgett Road Resurfacing		0.23	11			
692	Parkingson Drive Resurfacing		0.18	03			
693	Powers Court Resurfacing		0.06	11			
694	Sherry Court Resurfacing		0.04	03			
695	Stoopwood Court Resurfacing		0.03	02			
696	Summit Parkway Resurfacing		1.24	08			
697	W Ashford Way Resurfacing		0.56	01			
765	Resurfacing Package "P"	1	0.12			\$721,482.97	
698	W Ashford Court		0.12	01			
	Resurfacing Total	314	62.15		\$0.00	\$21,413,299.94	
Progra	m Summary	Project Count	Length (miles)	District	Referendum	<sup>1</sup> Expended	<sup>2</sup> Substantial Completion

	April 2020		
Completed Projects	452	89.51	\$141,527,214.79 \$110,602,020.92
<sup>1</sup> "Expended" amounts are expenditures to date and may not indicate f	inal cost at project close-out.		
<sup>2</sup> The contractor may continue to finalize minor project details beyond	the date of substantial completion		

# **RIGHT-OF-WAY ACQUISITION SUMMARY**

Project		Total Tracts	Offers Made	Tracts Acquired	Condem-		
				, logan ca	nations	Relocations	% Complet
Widening							
271	Atlas Rd Widening	147	110	147	30	0	99%
425	Bluff Rd Widening Phase 1	12	9	8	4	0	100%
273	Blythewood Rd Widening (Syrup Mill Road to I-77)	22	22	15	7	0	95%
276	Clemson Rd Widening	27	25	25	2	0	100%
280	North Main Street Widening	97	69	76	20	1	100%
283	Shop Rd Widening ( <i>R/W stopped per County Direction</i> )	39	39	5	0	0	13%
ersection							
293	Bull Street and Elmwood Avenue Intersection	8	3	7	0	0	88%
297	Garners Ferry Road and Harmon Road Intersection	4	4	4	0	0	100%
301	N. Springs Road and Harrington Road Intersection	11	5	11	0	0	100%
303	Screaming Eagle Road and Percival Road Intersection	6	2	6	0	0	100%
295	Clemson Road/Sparkleberry Lane Intersection (early acquisition)	1	1	1	0	0	100%
292	Broad River Rd. and Rushmore Rd. Intersection	2	2	2	0	0	100%
296	Farrow Rd. and Pisgah Church Rd. Intersection	3	3	2	1	0	100%
299	Kennerly Rd. and Coogler Rd./Steeple Ridge Rd. Intersection	7	7	4	3	0	100%
302	North Springs Rd. and Risdon Way Intersection	8					
304	Summit Pkwy and Summit Ridge Dr Intersection						
294	Clemson Rd. and Rhame Rd./North Springs Rd. Intersection	18			5		100%
pecial							
90	Shop Road Extension Phase 1	10	8	9	1	0	100%
nnovista							
21	Innovista Transportation Related Projects 2 - Greene Street Phase 2	20	8	20	0	1	90%
Neighborh	nood Improvement						
325	Broad River Neighborhood Improvements	1	0	1	0	0	100%
7e 83							
<sup>ge 83</sup> Greenway		4		4		0	4000/
144	Three Rivers Greenway Extension Ph. 1	1	1	1	0	0	100%

April	2020
Aprii	2020

326	Decker Blvd/Woodfield Park Neighborhood Improvements	5	0	5	0	0	100%
318	Southeast Richland Neighborhood Improvements	19	18	19	1	0	100%
Sidewall							
178	Percival Road Sidewalk (Forest Drive to Northshore Road)	3	0	0	0	0	0%
164	Harrison Road Sidewalk (Two Notch Road to Forest Drive)	20	14	20	0	0	100%
180	Polo Rd Sidewalk (Mallet Hill Road to Alpine Road)	7	7	7	0	0	100%
595	Clemson Road Sidewalk (Frontage Road to Percival Road)	1	0	1	0	0	100%
595	Two Notch Road Sidewalk (Lionsgate to Pine Springs)	5	0	5	0	0	100%
167	Koon Road Sidewalk (Malinda Road to Farmview Street)	2	0	2	0	0	100%
412	Alpine Road Sidewalk (Two Notch Rd to Percival Rd)	5	4	5	0	0	100%
160	Franklin Street Sidewalk						
187	Sunset Drive Sidewalk (Elmhurst Road to River Drive)	17	3	16	0	0	94%
183	School House Road Sidewalk	1	1	1	0	0	100%
	Total	524	362	426	73	2	

# UTILITY SUMMARY (active projects)

				m/Letter St		Relocat	ion Status		Baseline Co	st Estimate			Forecast/A	Actual Cost		
Name	Prior Rights	*Form Type	To Utility	Final Form Utility	Form to County	Start	Complete	DOT	County	Utility	Total	DOT	County	Utility	Total	Variance
146 - Alpine Rd Sidewalk (Two I	lotch Rd to Per	cival Rd)														
% CE Place Holder		,							240,929		240,929					-240,92
AT&T-D									210,020		210)525					2.0,52
Charter/ TWC/ Spectrum																
City of Columbia - Water																
East Richland County Public Servce District (ERCPSD)	No	NCL														
SCE&G - Distribution																
SCE&G Gas																
Spirit Communications																
·									240,929		240,929					-240,92
271 - Atlas Rd Widening																
AT&T-D	Yes	UAF			10/24/16				100.000		100,000					-100,00
AT&T-D	No	NCL			10, 2 ., 10				200,000		1,000,000					-1,000,00
AT&T-T	No	NCL								2,000,000	2,000,000					2,000,00
CenturyLink	No	NCL														
Charter/ TWC/ Spectrum	No	NCL														
City of Columbia - Sewer									172,500	172.500	345,000					-345,00
City of Columbia - Water	Yes	UAF									5,315,876					-5,315,87
Level 3/ CenturyLink									/	/ /						- / / -
MCI	No	NCF														
SCDOT - Traffic Signal	No	NCL														
SCE&G - Distribution	Yes	UAF							2,769,293		2,769,293					-2,769,29
SCE&G - Transmission	Yes	NCF														
SCE&G Gas	No	NCL														
Spirit Communications	No	NCL														
TWC/Spectrum (Now Charter)	No	NCL														
									5,699,731	3,830,438	9,530,169					-9,530,16
272 - Bluff Road Phase 2 Improv	omonts															
AT&T-D	No	NCL														
AT&T-D	No	UAF														
Charter/ TWC/ Spectrum	No	UAF														
City of Columbia - Sewer	No	NCL							382,950	382 950	765,900					-765,90
City of Columbia - Water	Yes	UAF									2,586,293					-2,586,29
East Richland County Public Servce District (ERCPSD)	No	UAF							1,233,140	1,233,140	2,500,255					2,500,25
Level 3/ CenturyLink	No	NCL														
SCDOT - Fiber	Yes	UAF														
SCDOT - Traffic Signal	Yes	UAF														
SCE&G - Distribution	No	UAF							1,200,000	300.000	1,500,000					-1,500,00
SCE&G - Transmission	No	UAF							.,,500		,,					_,,

				m/Letter Sta	atus	Relocat	ion Status		Baseline Co	st Estimate	: l		Forecast/A	Actual Cost		
Name	Prior Rights	*Form Type	To Utility	Final Form Utility	Form to County	Start	Complete	DOT	County	Utility	Total	DOT	County	Utility	Total	Variance
SCE&G Gas	No	NCL														
Spirit Communications	No	NCL														
University of South Carolina	No	UAF														
									2.876.096	1.976.096	4,852,193					-4,852,19
	1	1							,- ,	//	, , ,					,,-
273 - Blythewood Rd Widening (	Syrup Mill Roa	ad to I-77)														
% CE Place Holder	<u> </u>															
AT&T-D	No	UAF														
Fairfield Electric Cooperative -	No	UAF							350,000		350,000					-350,00
Blythewood	NO	UAI							550,000		330,000					-550,00
Fairfield/Truvista	No	UAF							75,000		75,000					-75,00
Communications	INO	UAF							75,000		75,000					-75,00
	N	1145														
NI America (Palmetto Utilities)	No	UAF														
Richland School District Two	No	NCL														
SCE&G Gas	No	UAF														
Town of Winnsboro	No	UAF							75,000		75,000					-75,00
TWC/Spectrum (Now Charter)	No	UAF														
									500,000		500,000					-500,00
325 - Broad River Neighborhood	Improvement	s														
% CE Place Holder									5,000		5,000					-5,00
AT&T-D																
Charter/ TWC/ Spectrum																
City of Columbia - Sewer																
City of Columbia - Water																
SCE&G - Distribution	No	NCL	07/01/16							5,000	5,000					-5,00
SCE&G Gas	No	UAF	07/01/16													
SCE&G Gas High Pressure																
									5,000	5,000	10,000					-10,00
									3,000	5,000	10,000					10,00
275 - Broad River Rd Widening																
AT&T-D	Yes	UAF														
City of Columbia - Water	Yes	UAF					_		1 620 200	1 620 200	3,240,600					-3,240,60
Level 3/ CenturyLink	No	NCL							1,020,300	1,020,500	5,240,000					-5,240,00
· · ·									1 247 500	1 247 500	2.005.000					2.005.00
Mid-Carolina Electric	Yes	UAF							1,347,500	1,347,500	2,695,000					-2,695,00
Cooperative							_									
PBT Telecom (Comporium)	No	NCL														
Richland County Utilities - Sewer		UAF							808,500	808,500	1,617,000					-1,617,00
SCE&G - Distribution	No	NCL					_									
SCE&G Gas	No	UAF							123,750	1,113,750	1,237,500					-1,237,50
JCLOG Gas																
Spirit Communications	No	UAF														
	No No	UAF UAF							577,500		577,500					-577,50

#### 293 - Bull St. and Elmwood Ave. Intersection

			For	m/Letter St	atus	Relocati	on Status		Baseline Cos	st Estimate			Forecast/A	Actual Cost		
Name	Prior Rights	*Form Type	To Utility	Final Form Utility	Form to County	Start	Complete	DOT	County	Utility	Total	DOT	County	Utility	Total	Variance
AT&T-D																
Charter/ TWC/ Spectrum																
City of Columbia - Sewer																
City of Columbia - Traffic Signal																
City of Columbia - Water																
SC State Government																
SCE&G - Distribution									350,000		350,000					-350,00
SCE&G Gas																
Spirit Communications	No	NCL														
									350,000		350,000					-350,00
227 Conditioned No. (1964)																
327 - Candlewood Neighborhoo % CE Place Holder	a improvemen	its							7,630		7,630					-7,63
AT&T-D	No	NCL							7,050		7,050					-7,03
Charter/ TWC/ Spectrum	No	NCL														
City of Columbia - Water	No	NCF							_							
Ni America (Palmetto of	No	UAF														
Richland County)																
SCE&G - Distribution	No	UAF														
SCE&G Gas	No	UAF							7,630		7,630					7.62
276 - Clemson Rd Widening									7,030		7,030					-7,63
AT&T-D	No	NCL				10/15/17	02/01/18									
Charter/ TWC/ Spectrum	No	NCL			12/02/16		04/01/18									
City of Columbia - Traffic Signal	No	UAF			12/02/10	03/01/18	04/01/18									
City of Columbia - Water	Yes	UAF				00/02/17	02/28/18		1,393,800		1,393,800					-1,393,80
NI America (Palmetto Utilities)	Yes	UAF					11/15/17		360,291		360,291					-1,395,80
	No	NCL		03/28/17			07/01/17		500,291		500,291					-300,29
Richland School District Two	-			03/28/1/					220.000		220.000					220.00
SCE&G - Distribution	Yes	UAF					02/01/18		239,066		239,066					-239,06
SCE&G Gas	No	NCL					06/15/17									
Spirit Communications	No	NCL				02/01/18	03/01/18		1 002 157		1 002 157					1 002 15
295 - Clemson Rd. and Sparklebe	rnuln (to Ma	llot Hill Pd \ Ir	torsoction						1,993,157		1,993,157					-1,993,15
•		liet fill Ku.j li	litersection													
% CE Place Holder									_							
AT&T-D	No	NCL														
City of Columbia - Water	No	NCL							345,000		345,000					-345,00
East Richland County Public Servce District (ERCPSD)	No	NCL														
SCDOT - Fiber	No	NCL														
SCE&G - Distribution	No	NCL														
SCE&G - Transmission	No	UAF							150,000		150,000					-150,00
SCE&G Gas	No	NCL							130,000		130,000					-130,00
	NU	INCL														-

			Forr	n/Letter St		Relocat	ion Status		Baseline Co	st Estimate	3		Forecast/	Actual Cost		
Name	Prior Rights	*Form Type	To Utility	Final Form Utility	Form to County	Start	Complete	DOT	County	Utility	Total	DOT	County	Utility	Total	Variance
									495,000		495,000					-495,000
326 - Decker Blvd/Woodfield Pa	rk Neighborho	od Improvem	ents						1 105 061		4 4 9 5 9 5 4					1 105 001
% CE Place Holder									1,105,061		1,105,061					-1,105,061
AT&T-D																
Charter/ TWC/ Spectrum																
City of Columbia - Sewer																
City of Columbia - Water																
East Richland County Public Servce District (ERCPSD)																
Richland School District Two																
SCDOT - Traffic Signal																
SCE&G - Distribution																
SCE&G Gas																
									1,105,061		1,105,061					-1,105,061
747 - Dirt Road Paving Package '	"1"															
% CE Place Holder																
AT&T-D																
Charter/ TWC/ Spectrum																
East Richland County Public																
Servce District (ERCPSD)																
Level 3/ CenturyLink																
MCI																
Mid-Carolina Electric Cooperative																
Richland County Utilities - Sewer	r						_									
SCE&G - Distribution	I						_									
SCE&G Gas																
297 - Garners Ferry Rd. and Harr	mon Rd. Inters	ection														
% CE Place Holder																
% CE Place Holder									42,950		42,950					-42,950
AT&T-D																
CenturyLink																
Charter/ TWC/ Spectrum																
City of Columbia - Sewer																
City of Columbia - Water																
Level 3/ CenturyLink		NCF														
SCE&G - Distribution		UAF											11,629		11,629	11,629
SCE&G Gas																
Spirit Communications																
									42,950		42,950		11,629		11,629	-31,321

h/Letter Status Final Form Form to Utility County		on Status Complete		seline Co County	st Estimate Utility	Total	Forecast/A DOT	Actual Cost County	Utility	Total	variar
	-										
				107,935		107,935					-107
02/14/18											
								155,210		155,210	155
				107,935		107,935		155,210		155,210	47
2											
<u> </u>				40,000		40,000	)				-40
				40,000		40,000					-40
				350,000		350,000					-350
				150,000		150,000					-150
				40,000		40,000					-40
				40,000		40,000					-40
				700.000		700.000		011 227		011 227	111
				700,000		700,000		811,327		811,327	111
				40.000							
				40,000		40,000					-40
				150,000		150,000					-150
				60,000		60,000					-60
			1,	,570,000		1,570,000		811,327		811,327	-758
				300,000		300,000	)				-300
				,		,					
				300,000		300,000	)				-300
a. /a= /. a							1				
01/25/16		08/15/17									
		11/30/18	3,	,151,061		3,151,061					-3,151
		04/25/19			5,784,706	5,784,706					-5,784
		06/01/17									
	06/01/17	11/30/18	1,	,050,354		1,050,354					-1,050
	07/01/16	08/15/17	8,	,268,929		8,268,929					-8,268
02/11/16	05/15/17	08/15/17									
			3.	,137,003		3,137,003					-3,13
											-1,05
	, 10, 17	, - 0, 20		, ,						-22,442,407	1,000
	02/11/16	02/16/18	02/11/16 05/15/17 08/15/17 02/16/18 09/18/19 06/15/17 11/30/18	02/16/18     09/18/19     3       06/15/17     11/30/18     1	02/16/18     09/18/19     3,137,003       06/15/17     11/30/18     1,050,354	02/16/18     09/18/19     3,137,003       06/15/17     11/30/18     1,050,354	02/16/18 09/18/19 3,137,003 3,137,003	02/16/18     09/18/19     3,137,003     3,137,003       06/15/17     11/30/18     1,050,354     1,050,354	02/16/18     09/18/19     3,137,003     3,137,003       06/15/17     11/30/18     1,050,354     1,050,354	02/16/18     09/18/19     3,137,003     3,137,003       06/15/17     11/30/18     1,050,354     1,050,354	02/16/18     09/18/19     3,137,003     3,137,003     3,137,003       06/15/17     11/30/18     1,050,354     1,050,354     1,050,354     1

				m/Letter Sta	atus	Relocat	ion Status		Baseline Co	st Estimate	2		Forecast/A	Actual Cost		
Name	Prior Rights	*Form Type	To Utility	Final Form Utility	Form to County	Start	Complete	DOT	County	Utility	Total	DOT	County	Utility	Total	Variance
301 - North Springs Rd. and Harri	ngton Rd. Int	ersection														
% CE Place Holder									48,920		48,920					-48,92
AT&T-D									.0,020							.0,51
Charter/ TWC/ Spectrum																
City of Columbia - Water																
NI America (Palmetto Utilities)																
Richland School District Two		NCF														
SCE&G - Distribution													_			
SCE&G Gas													_			
									48,920		48,920					-48,92
178 - Percival Road Sidewalk (For % CE Place Holder	est Dr to Nor	thshore Rd, pi	reviously D	ecker Blvd)					220.000		220 690					220.00
	N	UAF							220,680		220,680					-220,68
AT&T-D	No	-														
City of Columbia - Sewer	No	UAF														
City of Columbia - Water	No	UAF														
Richland County Utilities - Sewer	No	NCL														
SCE&G - Distribution	No	UAF														
SCE&G Gas	No	UAF														
Spirit Communications	No	NCL														
TWC/Spectrum (Now Charter)	No	NCL														
									220,680		220,680					-220,68
281 - Pineview Rd Improvements																
AT&T-D	No	NCL														
AT&T-T	No	NCL														
CenturyLink	No	NCF														
Charter/ TWC/ Spectrum	No	NCL											_			
City of Columbia - Sewer	NO	INCL							114,669	114,669	229,338					-229,33
City of Columbia - Water	Yes	UAF									3,560,895		-			-3,560,89
Level 3/ CenturyLink	No	NCL							1,780,447	1,780,447	3,300,893		_			-3,300,85
MCI	No	NCL														
SCE&G - Distribution		UAF							2 5 5 0 000		2 5 5 0 000					2 550 00
SCE&G - Distribution SCE&G - Transmission	Yes Yes	UAF							2,550,000		2,550,000					-2,550,00
SCE&G - Transmission SCE&G Gas		NCL														
	No															
Spirit Communications	No	NCL							A AAE 116	1 005 110	6 240 222					-6,340,23
									4,445,110	1,090,110	6,340,233					-0,340,23
180 - Polo Rd Sidewalk (Mallet Hi	ill Rd to Alpin	e Rd)														
% CE Place Holder									131,418		131,418					-131,41
AT&T-D	Yes	NCL														
City of Columbia - Water	Yes	UAF														
East Richland County Public		NCF														
Servce District (ERCPSD)																

			For	m/Letter St	atus	Relocat	ion Status		Baseline Co	st Estimate			Forecast/A	Actual Cost		
Name	Prior Rights	*Form Type	To Utility	Final Form Utility	Form to County	Start	Complete	DOT	County	Utility	Total	DOT	County	Utility	Total	Variance
Level 3/ CenturyLink	No	NCF														
Richland School District Two	No	UAF														
SCE&G - Distribution	Yes	UAF												8,556	8,556	8,55
SCE&G Gas	No	NCL														
Spirit Communications																
TWC/Spectrum (Now Charter)	No	NCL														
									131,418		131,418			8,556	8,556	-122,86
282 - Polo Rd Widening																
% CE Place Holder									800,000		800,000					-800,00
AT&T-D	Yes	UAF														
Charter/ TWC/ Spectrum																
City of Columbia - Water	Yes	UAF														
SCE&G - Distribution	Yes	UAF														
									800,000		800,000					-800,00
303 - Screaming Eagle Rd. and P	ercival Rd. Inte	ersection							115 002		115 002					115.00
% CE Place Holder							_		115,903		115,903					-115,90
AT&T-D	No	NCL														
SCE&G - Distribution									115,903		115,903					-115,90
<b>283 - Shop Rd Widening</b> % CE Place Holder																
AT&T-D	No	NCL							495,000		495,000					-495,00
AT&T-T	No	NCL							155,000		155,000					155,00
CenturyLink	No	NCL														
Charter/ TWC/ Spectrum	110	INCL														
City of Columbia - Sewer									1 0/15 000	1 0/15 000	2,090,000					-2,090,00
City of Columbia - Water	Yes	UAF									8,360,000					-8,360,00
East Richland County Public	No	UAF							4,427,500	3,332,300	8,300,000					-0,500,00
Service District (ERCPSD)	No	NCL														
Level 3/ CenturyLink SC State Government	No	NCL														
SCDOT - Fiber	Yes	UAF	00/00/17				_		1 250 250	1 250 250	2 700 500					2 700 50
SCE&G - Distribution	Yes	UAF	08/09/17						1,350,250	1,350,250	2,700,500					-2,700,50
SCE&G - Transmission	NI-	NG							E45.050	4 740 000	2 264 652					2 264 65
SCE&G Gas	No	NCL							515,650	1,749,000	2,264,650					-2,264,65
SCE&G Gas High Pressure	No	NCL														
Spirit Communications	No	NCL														
University of South Carolina	No	NCL							7 022 400	9 076 750	15 010 150					15 010 15
									7,833,400	8,076,750	15,910,150					-15,910,15
290 - Shop Road Extension Phas	e 1															
AT&T-D	No	NCL		07/24/15			5 03/01/16						1			

				m/Letter St		Relocation	on Status		Baseline Cos	st Estimate			Forecast//	Actual Cost		
Name	Prior Rights	*Form Type	To Utility	Final Form Utility	Form to County	Start	Complete	DOT	County	Utility	Total	DOT	County	Utility	Total	Variance
AT&T-D	No	NCL		08/27/15	08/27/15	12/28/16	02/15/17									
City of Columbia - Water	Yes	UAF				02/15/17	05/31/17		212,654	281,890	494,544					-494,54
Level 3/ CenturyLink	No	NCL				01/25/17	02/15/17									
SCE&G - Distribution	Yes	UAF	08/14/15			11/16/16	01/25/17		142,094	17,476	159,570					-159,57
SCE&G - Transmission	Yes	UAF		08/13/15					3,400		3,400					-3,40
SCE&G Gas	No	NCF														
									358,148	299,366	657,514					-657,51
324 - Shop Road Extension Phase	2															
AT&T-D																
CenturyLink																
Charter/ TWC/ Spectrum																
City of Columbia - Sewer																
City of Columbia - Water																
CSX Traffic Fiber																
Dominion Carolina Gas																
Transmission																
Level 3/ CenturyLink																
MCI																
Richland County Utilities - Sewer																
SCE&G - Distribution																
SCE&G Gas																
SCE&G Gas High Pressure																
Spirit Communications																
589 - Sidewalk Package "S6" SCE&G - Distribution	Yes	UAF							6,015		6,015					-6,01
SCE&G - DISTIBUTION	Tes	UAF							6,015		6,015					-6,01
									0,015		0,015					-0,01
318 - Southeast Richland Neighb	orhood Impro	vements														
AT&T-D	No	UAF														
CenturyLink	No	NCL														
Charter/ TWC/ Spectrum	No	NCL			02/07/18				86,900		86,900			86,900	86,900	
City of Columbia - Sewer		UAF							59,200	35,200	94,400					-94,40
City of Columbia - Sewer		NCL														
City of Columbia - Water	No	UAF							1,650	1,650	3,300					-3,30
Level 3/ CenturyLink	No	UAF														
Palmetto Net - Spirit	No	UAF														
SCE&G - Distribution	Yes	UAF	06/23/17						144,480	48,160	192,640					-192,64
SCE&G - Transmission	No	UAF														
SCE&G Gas	No	UAF														
Spirit Communications																
									292,230	85,010	377,240			86,900	86,900	-290,34

				m/Letter Sta	atus	Relocat	tion Status		Baseline Cos	t Estimate			Forecast/A	ctual Cost		
Name	Prior Rights	*Form Type	To Utility	Final Form Utility	Form to County	Start	Complete	DOT	County	Utility	Total	DOT	County	Utility	Total	Variance
284 - Spears Creek Church Rd W	idening															
% CE Place Holder									2,400,000		2,400,000		3,225,000		3,225,000	825,00
AT&T-D		UAF					_		2,100,000		2,100,000		150,000		150,000	150,00
AT&T-D		07.1											200,000		100,000	200,00
Charter/ TWC/ Spectrum							_						_			
City of Columbia - Traffic Signal																
City of Columbia - Water																
Fairfield/Truvista																
Communications																
MCI																
NI America (Palmetto Utilities)																
Richland School District Two																
SCE&G - Distribution																
SCE&G Gas																
SCE&G Gas High Pressure																
Secure dus high ressure									2,400,000		2,400,000		3,375,000		3,375,000	975,00
187 - Sunset Sidewalk (Elmhurst	Road to River	Drive)														
% CE Place Holder									114,965		114,965					-114,96
AT&T-D	No	NCL								1,000	1,000					-1,00
City of Columbia - Sewer	No	NCL														
City of Columbia - Water	No	NCL								85,000	85,000					-85,00
SCE&G - Distribution	No	NCL								15,000	15,000					-15,00
SCE&G Gas	No	NCL								25,000	25,000					-25,00
Spirit Communications	No	NCL														
TWC/Spectrum (Now Charter)	No	NCL														
									114,965	126,000	240,965					-240,96
144 - Three Rivers Greenway Ext	tension Ph. 1								E 0.00		F 000				1	
% CE Place Holder									5,000		5,000					-5,00
City of Columbia - Sewer	Yes	NCF					_									
City of Columbia - Water	Yes	NCF														
Level 3/ CenturyLink	Yes	NCF														
Santee Cooper - Transmission	Yes	UAF					_									
SCE&G - Distribution							_									
SCE&G - Transmission	Yes	NCF														
									5,000		5,000					-5,00

### CONSTRUCTION PROCUREMENT SUMMARY

#### Project Name

12014 Dirt Road Paving Package "A"   Dirt Road   13-Mar-2014   -   Notak   Notak     12014 Dirt Road Paving Package "B"   Dirt Road   31-Mar-2014   Lane Construction   1,066,720.61   10-Jun-2014   Compl     12014 Dirt Road Paving Package "C"   Dirt Road   1-Mar-2014   Eagle Construction   1,079,265.46   27-Jun-2014   Compl     12014 Dirt Road Paving Package "C"   Dirt Road   19-Jun-2014   Lane Construction   760,547.74   13-Aug-2014   Compl     12014 Resurfacing Package "C"   Dirt Road   2-Oct-2014   Sloan Construction Company   96,517.165   23-Feb-2015   Compl     2014 Resurfacing Package "C"   Resurfacing   23-Oct-2014   Sloan Construction Company   1,204,393.90   12-Mar-2015   Compl     2014 Resurfacing Package "C"   Resurfacing   18-Dec-2014   LAD Corp.   13,014,182.98   1-Mar-2015   Compl     10novista - Greene Street Ph 1   Special   18-Dec-2014   LAD Corp.   13,014,182.98   1-Mar-2015   Compl     Rerow Rd. and Rushmore Rd. Intersection   Intersection   8-May-2015   C.R. Jackson, Inc.   1,469,460.00   28-Sep-2015   Compl     Kennerly							
<sup>1</sup> 2014 Dirt Road Paving Package "B"     Dirt Road     31-Mar-2014     Lane Construction     1,066,720.61     10-Jun-2014     Compl <sup>1</sup> 2014 Dirt Road Paving Package "C"     Dirt Road     19-Jun-2014     Lane Construction     760,547.74     13-Aug-2014     Compl <sup>1</sup> 2014 Dirt Road Paving Package "C"     Dirt Road     19-Jun-2014     C.R. Jackson, Inc.     494,521.47     22-Jan-2015     Compl       2014 Dirt Road Paving Package "E"     Dirt Road     2-Oct-2014     C.R. Jackson, Inc.     494,521.47     22-Jan-2015     Compl       2014 Resurfacing Package "A"     Resurfacing     23-Oct-2014     Sloan Construction Company     966,171.65     23-Feb-2015     Compl       2014 Resurfacing Package "C"     Resurfacing     18-Dec-2014     Carolina Bridge Company, Inc.     1,182,876.63     1-Jun-2015     Compl       Innovista - Greene Street Ph 1     Special     18-Dec-2014     LAD Corp.     13,014,182.98     11-May-2015     Compl       Ferrow Rd. and Rhame Rd. Morth Springs Rd.     Intersection     8-May-2015     C.R. Jackson, Inc.     1,606,740.00     28-Sep-2015     Compl       Ferrow Rd. and Pisgo Church Rd. Intersection     I	2014 Dirt Road Paving Package "A"	Dirt Road	Procurement 13-Mar-2014	-	Contract Amount /	Nistias to -	No Award
<sup>1</sup> 2014 Dirt Road Paving Package "C"   Dirt Road   1-May-2014   Eagle Construction   1,079,265.46   27-1un-2014   Compl <sup>1</sup> 2014 Dirt Road Paving Package "D"   Dirt Road   19-Jun-2014   Lane Construction   760,547.74   13-Aug-2014   Compl <sup>1</sup> 2014 Dirt Road Paving Package "E"   Dirt Road   2-Oct-2014   Sloan Construction Company   966,171.65   23-Feb-2015   Compl     2014 Resurfacing Package "B"   Resurfacing   23-Oct-2014   Sloan Construction Company   1,204,393.90   12-Mar-2015   Compl     2014 Resurfacing Package "C"   Resurfacing   18-Dec-2014   Carolina Bridge Company, Inc.   1,482,976.63   1-Jun-2015   Compl     10novista - Greene Street Ph 1   Special   18-Dec-2014   LAD Corp.   13,014,182.98   11-May-2015   Compl     10novista - Greene Street Ph 1   Special   14-Sec-2015   C.R. Jackson, Inc.   1,469,740.00   28-Sep-2015   Compl     10renson Rd. and Rhame Rd /North Springs Rd.   Intersection   8-May-2015   C.R. Jackson, Inc.   1,469,740.00   28-Sep-2015   Compl     10rent Ng Rd. and Risdon Way Intersection   Intersection   8-May-2015   C.R. Jackson, Inc.   1,370,700.00<		Dirt Road	31-Mar-2014	Lane Construction	1,066,720.61	10-Jun-2014	Complete
*2014 Dirt Road Paving Package "D"   Dirt Road   19-Jun-2014   Lane Construction   760,547.74   13-Aug-2014   Compl     2014 Dirt Road Paving Package "E"   Dirt Road   2-Oct-2014   Sloan Construction Company   966,171.65   23-Feb-2015   Compl     2014 Resurfacing Package "B"   Resurfacing   23-Oct-2014   Sloan Construction Company   9,204,393.90   12-Mar-2015   Compl     2014 Resurfacing Package "C"   Resurfacing   18-Dec-2014   Carolina Bridge Company, Inc.   1,182,876.63   1-Jun-2015   Compl     2014 Resurfacing Package "C"   Resurfacing   18-Dec-2014   Carolina Bridge Company, Inc.   1,304,182.98   11-May-2015   Compl     2014 Resurfacing Package "C"   Resurfacing   8-May-2015   C.R. Jackson, Inc.   879,200.00   28-Sep-2015   Compl     2014 Resurfacing Package "C"   Intersection   8-May-2015   C.R. Jackson, Inc.   1,469,740.00   28-Sep-2015   Compl     2014 Sterede Ridge Rd.   Intersection   8-May-2015   C.R. Jackson, Inc.   1,491,516.50   28-Sep-2015   Compl     2015 Nicr Road Paving Package "F" (Jouster St.)   Dirt Road   21-Oct-2015   C.R. Jackson, Inc.   1,494,104.94		Dirt Road	1-May-2014	Eagle Construction	1,079,265.46	27-Jun-2014	Complete
2014 Resurfacing Package "A"Resurfacing23-Oct-2014Sloan Construction Company966,171.6523-Feb-2015Comp2014 Resurfacing Package "B"Resurfacing23-Oct-2014Sloan Construction Company1,204,393.9012-Mar-2015Comp2014 Resurfacing Package "C"Resurfacing18-Dec-2014Carolina Bridge Company, Inc.1,182,876.631-Jun-2015CompInnovista - Greene Street Ph 1Special18-Dec-2014LAD Corp.13,014,182.9811-May-2015CompBroad River Rd. and Rushmore Rd. IntersectionIntersection8-May-2015C.R. Jackson, Inc.2,660,860.0028-Sep-2015ComplFarrow Rd. and Pisgah Church Rd. IntersectionIntersection8-May-2015C.R. Jackson, Inc.1,497,1536.5028-Sep-2015ComplNorth Springs Rd.Intersection8-May-2015C.R. Jackson, Inc.1,971,536.5028-Sep-2015ComplNorth Springs Rd. and Risdon Way IntersectionIntersection8-May-2015C.R. Jackson, Inc.1,971,536.5028-Sep-2015ComplSummit Rkw and Summit Ridge Dr IntersectionIntersection8-May-2015C.R. Jackson, Inc.1,049,104.9428-Sep-2015Compl2015 Dirt Road Paving Package "F"Oister St.Dirt Road21-Oct-2015Armstrong Contractors, Inc.1,77,129.9623-Nov-2015Compl2015 Sidewalk Package "S1"Sidewalk23-Oct-2015Armstrong Contractors, Inc.1,449,104.9428-Sep-2015Compl2015 Dirt Road Paving Package "S1"Sidewalk23-Oct-2015Ar		Dirt Road	19-Jun-2014	Lane Construction	760,547.74	13-Aug-2014	Complete
2014 Resurfacing Package "B"Resurfacing23-Oct-2014Sloan Construction Company1,204,393.9012-Mar-2015Compl2014 Resurfacing Package "C"Resurfacing18-Dec-2014Carolina Bridge Company, Inc.1,182,876.631-Jun-2015Compl2014 Resurfacing Package "C"Special18-Dec-2014LAD Corp.13,014,182.9811-May-2015ComplInnovista - Greene Street Ph 1Special18-Dec-2014LAD Corp.13,014,182.9811-May-2015ComplClemson Rd. and Rhamore Rd. IntersectionIntersection8-May-2015C.R. Jackson, Inc.2,660,860.0028-Sep-2015ComplClemson Rd. and Pisgah Church Rd. IntersectionIntersection8-May-2015C.R. Jackson, Inc.1,469,740.0028-Sep-2015ComplKennerly Rd. and Cogler Rd./Steeple Ridge Rd.Intersection8-May-2015C.R. Jackson, Inc.1,049,104.9428-Sep-2015ComplSummit Pkwy and Summit Ridge Dr IntersectionIntersection8-May-2015C.R. Jackson, Inc.1,177,129.9623-Nov-2015ComplSummit Package "S"Greenway31-Jul-2015AOS Specialty Contractors, Inc.1,177,129.9623-Nov-2015Compl2015 Sidewalk Package "S"Sidewalk21-Oct-2015Armstrong Contractors, ILC148,257.3128-Apr-2016Compl2015 Sidewalk Package "S"Sidewalk18-Nov-2015CBD Inc.148,257.3128-Apr-2016Compl2015 Sidewalk Package "S4"Sidewalk15-Dec-2015Orion Construction Co.69,797.972-May-2016C	2014 Dirt Road Paving Package "E"	Dirt Road	2-Oct-2014	C.R. Jackson, Inc.	494,521.47	22-Jan-2015	Complete
2014 Resurfacing Package "C"Resurfacing18-Dec-2014Carolina Bridge Company, Inc.1,182,876.631-Jun-2015ComplInnovista - Greene Street Ph 1Special18-Dec-2014LAD Corp.13,014,182.9811-May-2015ComplBroad River Rd. and Rushmore Rd. IntersectionIntersection8-May-2015C.R. Jackson, Inc.879,200.0028-Sep-2015ComplClemson Rd. and Pisgah Church Rd. IntersectionIntersection8-May-2015C.R. Jackson, Inc.1,469,740.0028-Sep-2015ComplKennerly Rd. and Pisgah Church Rd. IntersectionIntersection8-May-2015C.R. Jackson, Inc.1,971,536.5028-Sep-2015ComplNorth Springs Rd. and Risdon Way IntersectionIntersection8-May-2015C.R. Jackson, Inc.1,971,536.5028-Sep-2015ComplSummit Pkwy and Summit Ridge Dr IntersectionIntersection8-May-2015C.R. Jackson, Inc.1,177,129.9623-Nov-2015Compl2015 Dirt Road Paving Package "F" (Jouster St.)Dirt Road21-Oct-2015Armstrong Contractors, ILC127,504.1521-Mar-2016Compl2015 Sidewalk Package "S1"Sidewalk18-Nov-2015CBD Inc.148,257.3128-Apr-2016Compl2016 Resurfacing Package "F"Resurfacing18-Nov-2015CBD Inc.148,257.3128-Apr-2016Compl2015 Sidewalk Package "S2"Sidewalk18-Nov-2015CBD Inc.148,257.3128-Apr-2016Compl2015 Sidewalk Package "S4"Sidewalk15-Dec-2015Orion Construction Co.69,797.69 <td< td=""><td>2014 Resurfacing Package "A"</td><td>Resurfacing</td><td>23-Oct-2014</td><td>Sloan Construction Company</td><td>966,171.65</td><td>23-Feb-2015</td><td>Complete</td></td<>	2014 Resurfacing Package "A"	Resurfacing	23-Oct-2014	Sloan Construction Company	966,171.65	23-Feb-2015	Complete
Innovista - Greene Street Ph 1Special18-Dec-2014LAD Corp.13,014,182.9811-May-2015ComplBroad River Rd. and Rushmore Rd. IntersectionIntersection8-May-2015C.R. Jackson, Inc.879,200.0028-Sep-2015ComplClemson Rd. and Rhame Rd./North Springs Rd.Intersection8-May-2015C.R. Jackson, Inc.1,469,740.0028-Sep-2015ComplFarrow Rd. and Pisgah Church Rd. IntersectionIntersection8-May-2015C.R. Jackson, Inc.1,971,536.5028-Sep-2015ComplKennerly Rd. and Coogler Rd./Steeple Ridge Rd.Intersection8-May-2015C.R. Jackson, Inc.1,971,536.5028-Sep-2015ComplNorth Springs Rd. and Risdon Way IntersectionIntersection8-May-2015C.R. Jackson, Inc.1,049,104.9428-Sep-2015ComplSummit Pkwy and Summit Ridge Dr IntersectionIntersection8-May-2015C.R. Jackson, Inc.1,049,104.9428-Sep-2015Compl2015 Dirt Road Paving Package "F" (Jouster St.)Dirt Road21-Oct-2015Armstrong Contractors, ILC1,277,04.1521-Mar-2016Compl2015 Sidewalk Package "S1"Sidewalk23-Oct-2015Armstrong Contractors, ILC148,257.3128-Apr-2016Compl2015 Sidewalk Package "S4"Sidewalk18-Nov-2015CNo Aw2016 Resurfacing Package "G"Resurfacing18-Nov-2015Orion Construction Co.69,797.692-May-2016Compl2016 Resurfacing Package "G"Resurfacing22-Jan-2016No Aw	2014 Resurfacing Package "B"	Resurfacing	23-Oct-2014	Sloan Construction Company	1,204,393.90	12-Mar-2015	Complete
Broad River Rd. and Rushmore Rd. IntersectionIntersection8-May-2015C.R. Jackson, Inc.879,200.0028-Sep-2015ComplClemson Rd. and Pisgah Church Rd. IntersectionIntersection8-May-2015C.R. Jackson, Inc.1,469,740.0028-Sep-2015ComplFarrow Rd. and Pisgah Church Rd. IntersectionIntersection8-May-2015C.R. Jackson, Inc.1,469,740.0028-Sep-2015ComplKennerly Rd. and Coogler Rd./Steeple Ridge Rd.Intersection8-May-2015C.R. Jackson, Inc.1,971,536.5028-Sep-2015ComplNorth Springs Rd. and Risdon Way IntersectionIntersection8-May-2015C.R. Jackson, Inc.1,970,00028-Sep-2015ComplSummit Ridge Dr IntersectionIntersection8-May-2015C.R. Jackson, Inc.1,049,104.9428-Sep-2015ComplLincoln Tunnel GreenwayGreenway31-Jul-2015AOS Specialty Contractors, Inc.1,177,129.9623-Nov-2015Compl2015 Sidewalk Package "S1"Sidewalk23-Oct-2015Armstrong Contractors, LLC127,504.1521-Mar-2016Compl2015 Sidewalk Package "S1"Sidewalk18-Nov-2015Armstrong Contractors, LLC98,548.7229-Feb-2016Compl2015 Sidewalk Package "S4"Sidewalk15-Dec-2015Orion Construction Co.69,797.692-May-2016Compl2016 Resurfacing Package "F"Resurfacing12-Jan-2016No Aw2015 Gidewalk Package "S4"Sidewalk15-Dec-2015Orion Construction Co.69,797.692-May-2016Compl </td <td>2014 Resurfacing Package "C"</td> <td>Resurfacing</td> <td>18-Dec-2014</td> <td>Carolina Bridge Company, Inc.</td> <td>1,182,876.63</td> <td>1-Jun-2015</td> <td>Complete</td>	2014 Resurfacing Package "C"	Resurfacing	18-Dec-2014	Carolina Bridge Company, Inc.	1,182,876.63	1-Jun-2015	Complete
Clemson Rd. and Rhame Rd./North Springs Rd.Intersection8-May-2015C.R. Jackson, Inc.2,660,860.0028-Sep-2015ComplFarrow Rd. and Pisgah Church Rd. IntersectionIntersection8-May-2015C.R. Jackson, Inc.1,469,740.0028-Sep-2015ComplKennerly Rd. and Coogler Rd./Steeple Ridge Rd.Intersection8-May-2015C.R. Jackson, Inc.1,971,536.5028-Sep-2015ComplNorth Springs Rd. and Risdon Way IntersectionIntersection8-May-2015C.R. Jackson, Inc.1,370,700.0028-Sep-2015ComplSummit Pkwy and Summit Ridge Dr IntersectionIntersection8-May-2015C.R. Jackson, Inc.1,049,104.9428-Sep-2015ComplLincoln Tunnel GreenwayGreenway31-Jul-2015AOS Specialty Contractors, Inc.1,177,129.9623-Nov-2015Compl2015 Dirt Road Paving Package "S1"Sidewalk23-Oct-2015Armstrong Contractors, ILC127,504.1521-Mar-2016Compl2015 Sidewalk Package "S2"Sidewalk18-Nov-2015CBD Inc.148,257.3128-Apr-2016Compl2016 Resurfacing Package "S4"Sidewalk15-Dec-2015Orion Construction Co.69,797.692-May-2016Compl2016 Resurfacing Package "S4"Resurfacing22-Jan-2016No Aw2016 Resurfacing Package "F"Resurfacing22-Jan-2016No Aw2016 Resurfacing Package "G"Resurfacing1-Mar-2016No Aw2016 Resurfacing Package "G"Resurfacing1-Mar-2016- <td>nnovista - Greene Street Ph 1</td> <td>Special</td> <td>18-Dec-2014</td> <td>LAD Corp.</td> <td>13,014,182.98</td> <td>11-May-2015</td> <td>Complete</td>	nnovista - Greene Street Ph 1	Special	18-Dec-2014	LAD Corp.	13,014,182.98	11-May-2015	Complete
Farrow Rd. and Pisgah Church Rd. IntersectionIntersection8-May-2015C.R. Jackson, Inc.1,469,740.0028-Sep-2015ComplKennerly Rd. and Coogler Rd./Steeple Ridge Rd.Intersection8-May-2015C.R. Jackson, Inc.1,971,536.5028-Sep-2015ComplNorth Springs Rd. and Risdon Way IntersectionIntersection8-May-2015C.R. Jackson, Inc.1,370,700.0028-Sep-2015ComplSummit Ridge Dr IntersectionIntersection8-May-2015C.R. Jackson, Inc.1,049,104.9428-Sep-2015ComplLincoln Tunnel GreenwayGreenway31-Jul-2015AOS Specialty Contractors, Inc.1,177,129.9623-Nov-2015Compl2015 Dirt Road Paving Package "F" (Jouster St.)Dirt Road23-Oct-2015Armstrong Contractors, ILC127,504.1521-Mar-2016Compl2015 Sidewalk Package "S2"Sidewalk18-Nov-2015CBD Inc.148,257.3128-Apr-2016Compl2015 Resurfacing Package "S4"Sidewalk15-Dec-2015Orion Construction Co.69,797.692-May-2016Compl2016 Resurfacing Package "F"Resurfacing22-Jan-2016No Aw2016 Resurfacing Package "G"Resurfacing1-Mar-2016No Aw2016 Resurfacing Package "G"Resurfacing1-Mar-2016No Aw2016 Resurfacing Package "G"Resurfacing1-Mar-2016No Aw2016 Resurfacing Package "G"Resurfacing1-Mar-2016No Aw2016 Resurfacing Package "G"<	Broad River Rd. and Rushmore Rd. Intersection	Intersection	8-May-2015	C.R. Jackson, Inc.	879,200.00	28-Sep-2015	Complete
Kennerly Rd. and Coogler Rd./Steeple Ridge Rd.Intersection8-May-2015C.R. Jackson, Inc.1,971,536.5028-Sep-2015ComplNorth Springs Rd. and Risdon Way IntersectionIntersection8-May-2015C.R. Jackson, Inc.1,370,700.0028-Sep-2015ComplSummit Pkwy and Summit Ridge Dr IntersectionIntersection8-May-2015C.R. Jackson, Inc.1,049,104.9428-Sep-2015ComplLincoln Tunnel GreenwayGreenway31-Jul-2015AOS Specialty Contractors, Inc.1,177,129.9623-Nov-2015Compl2015 Dirt Road Paving Package "F" (Jouster St.)Dirt Road21-Oct-2015Armstrong Contractors, LLC127,504.1521-Mar-2016Compl2015 Sidewalk Package "S1"Sidewalk23-Oct-2015Armstrong Contractors, LLC98,548.7229-Feb-2016Compl2015 Sidewalk Package "S1"Sidewalk18-Nov-2015CBD Inc.148,257.3128-Apr-2016Compl2016 Resurfacing Package "D"Resurfacing18-Nov-2015Orion Construction Co.69,797.692-May-2016Compl2016 Resurfacing Package "F"Resurfacing22-Jan-2016No Aw2016 Resurfacing Package "G"Resurfacing22-Jan-2016No Aw2016 Resurfacing Package "G"Resurfacing1-Mar-2016No Aw2016 Resurfacing Package "G"Resurfacing1-Mar-2016No Aw2016 Resurfacing Package "G"Resurfacing1-Mar-2016No Aw2016 Resurfacing Package "G	Clemson Rd. and Rhame Rd./North Springs Rd.	Intersection	8-May-2015	C.R. Jackson, Inc.	2,660,860.00	28-Sep-2015	Complete
North Springs Rd. and Risdon Way IntersectionIntersection8-May-2015C.R. Jackson, Inc.1,370,700.0028-Sep-2015ComplSummit Pkwy and Summit Ridge Dr IntersectionIntersection8-May-2015C.R. Jackson, Inc.1,049,104.9428-Sep-2015ComplLincoln Tunnel GreenwayGreenway31-Jul-2015AOS Specialty Contractors, Inc.1,177,129.9623-Nov-2015Compl2015 Dirt Road Paving Package "F" (Jouster St.)Dirt Road21-Oct-2015Armstrong Contractors, LLC127,504.1521-Mar-2016Compl2015 Sidewalk Package "S1"Sidewalk23-Oct-2015Armstrong Contractors, LLC98,548.7229-Feb-2016Compl2015 Sidewalk Package "S2"Sidewalk18-Nov-2015CBD Inc.148,257.3128-Apr-2016Compl2016 Resurfacing Package "S4"Sidewalk15-Dec-2015Orion Construction Co.69,797.692-May-2016Compl2016 Resurfacing Package "S4"Resurfacing22-Jan-2016No Aw2016 Resurfacing Package "G"Resurfacing1-Mar-2016No Aw2016 Resurfacing Package "H"Resurfacing1-Mar-2016	arrow Rd. and Pisgah Church Rd. Intersection	Intersection	8-May-2015	C.R. Jackson, Inc.	1,469,740.00	28-Sep-2015	Complete
Summit Pkwy and Summit Ridge Dr IntersectionIntersection8-May-2015C.R. Jackson, Inc.1,049,104.9428-Sep-2015ComplLincoln Tunnel GreenwayGreenway31-Jul-2015AOS Specialty Contractors, Inc.1,177,129.9623-Nov-2015Compl2015 Dirt Road Paving Package "F" (Jouster St.)Dirt Road21-Oct-2015Armstrong Contractors, LLC127,504.1521-Mar-2016Compl2015 Sidewalk Package "S1"Sidewalk23-Oct-2015Armstrong Contractors, LLC98,548.7229-Feb-2016Compl2015 Sidewalk Package "S2"Sidewalk18-Nov-2015CBD Inc.148,257.3128-Apr-2016Compl2016 Resurfacing Package "S4"Sidewalk15-Dec-2015Orion Construction Co.69,797.692-May-2016Compl2016 Resurfacing Package "F"Resurfacing22-Jan-2016No Aw2016 Resurfacing Package "F"Resurfacing1-Mar-2016No Aw2016 Resurfacing Package "G"Resurfacing1-Mar-2016No Aw2016 Resurfacing Package "G"Resurfacing1-Mar-2016No Aw2016 Resurfacing Package "G"Resurfacing1-Mar-2016No Aw2016 Resurfacing Package "G"Resurfacing1-Mar-2016No Aw2016 Resurfacing Package "H"Resurfacing1-Mar-2016Lane Construction\$5,730,297.3913-Oct-2016Compl2 <sup>1</sup> Riverbanks Zoo Transportation-Related Projects 1Special-Rodgers Builders, Inc.<	Kennerly Rd. and Coogler Rd./Steeple Ridge Rd.	Intersection	8-May-2015	C.R. Jackson, Inc.	1,971,536.50	28-Sep-2015	Complete
Lincoln Tunnel GreenwayGreenway31-Jul-2015AOS Specialty Contractors, Inc.1,177,129.9623-Nov-2015Compl2015 Dirt Road Paving Package "F" (Jouster St.)Dirt Road21-Oct-2015Armstrong Contractors, LLC127,504.1521-Mar-2016Compl2015 Sidewalk Package "S1"Sidewalk23-Oct-2015Armstrong Contractors, LLC98,548.7229-Feb-2016Compl2015 Sidewalk Package "S2"Sidewalk18-Nov-2015CBD Inc.148,257.3128-Apr-2016Compl2016 Resurfacing Package "D"Resurfacing18-Nov-2015No Aw2015 Sidewalk Package "S4"Sidewalk15-Dec-2015Orion Construction Co.69,797.692-May-2016Compl2016 Resurfacing Package "E"Resurfacing22-Jan-2016No Aw2016 Resurfacing Package "G"Resurfacing22-Jan-2016No Aw2016 Resurfacing Package "G"Resurfacing1-Mar-2016No Aw2016 Resurfacing Package "G"Resurfacing1-Mar-2016No Aw2016 Resurfacing Package "G"Resurfacing1-Mar-2016No Aw2016 Resurfacing Package "G"Resurfacing1-Mar-2016No Aw2016 Resurfacing Package "H"Resurfacing1-Mar-2016No Aw2016 Resurfacing Package "H"Resurfacing1-Mar-2016No Aw2016 Resurfacing Package "H"Resurfacing1-Mar-2016 <td>North Springs Rd. and Risdon Way Intersection</td> <td>Intersection</td> <td>8-May-2015</td> <td>C.R. Jackson, Inc.</td> <td>1,370,700.00</td> <td>28-Sep-2015</td> <td>Complete</td>	North Springs Rd. and Risdon Way Intersection	Intersection	8-May-2015	C.R. Jackson, Inc.	1,370,700.00	28-Sep-2015	Complete
2015 Dirt Road Paving Package "F" (Jouster St.)Dirt Road21-Oct-2015Armstrong Contractors, LLC127,504.1521-Mar-2016Compl2015 Sidewalk Package "S1"Sidewalk23-Oct-2015Armstrong Contractors, LLC98,548.7229-Feb-2016Compl2015 Sidewalk Package "S2"Sidewalk18-Nov-2015CBD Inc.148,257.3128-Apr-2016Compl2016 Resurfacing Package "D"Resurfacing18-Nov-2015No Aw2015 Sidewalk Package "S4"Sidewalk15-Dec-2015Orion Construction Co.69,797.692-May-2016Compl2016 Resurfacing Package "E"Resurfacing22-Jan-2016No Aw2016 Resurfacing Package "G"Resurfacing22-Jan-2016No Aw2016 Resurfacing Package "G"Resurfacing1-Mar-2016No Aw2016 Resurfacing Package "H"Resurfacing1-Mar-2016No Aw2016 Resurfacing Package "H"Resurfacing1-Mar-2016No Aw <td>Summit Pkwy and Summit Ridge Dr Intersection</td> <td>Intersection</td> <td>8-May-2015</td> <td>C.R. Jackson, Inc.</td> <td>1,049,104.94</td> <td>28-Sep-2015</td> <td>Complete</td>	Summit Pkwy and Summit Ridge Dr Intersection	Intersection	8-May-2015	C.R. Jackson, Inc.	1,049,104.94	28-Sep-2015	Complete
2015 Sidewalk Package "S1"Sidewalk23-Oct-2015Armstrong Contractors, LLC98,548.7229-Feb-2016Compl2015 Sidewalk Package "S2"Sidewalk18-Nov-2015CBD Inc.148,257.3128-Apr-2016Compl2016 Resurfacing Package "D"Resurfacing18-Nov-2015No Aw2015 Sidewalk Package "S4"Sidewalk15-Dec-2015Orion Construction Co.69,797.692-May-2016Compl2016 Resurfacing Package "E"Resurfacing22-Jan-2016No Aw2016 Resurfacing Package "F"Resurfacing22-Jan-2016No Aw2016 Resurfacing Package "G"Resurfacing1-Mar-2016No Aw2016 Resurfacing Package "H"Resurfacing1-Mar-2016No Aw2016 Resurfacing Package "H"Resurfacing1-Mar-2016No Aw2016 Resurfacing Package "H"Resurfacing-Rodgers Builders, Inc.2,976,495.00-Compl2nd Resurfacing Package "H"Special-Palmetto Corp. of Conway, Inc.29,860,800.00-Undern <tr<tr>North Main Street Widen</tr<tr>	incoln Tunnel Greenway	Greenway	31-Jul-2015	AOS Specialty Contractors, Inc.	1,177,129.96	23-Nov-2015	Complete
2015 Sidewalk Package "S2"Sidewalk18-Nov-2015CBD Inc.148,257.3128-Apr-2016Compl2016 Resurfacing Package "D"Resurfacing18-Nov-2015No Aw2015 Sidewalk Package "S4"Sidewalk15-Dec-2015Orion Construction Co.69,797.692-May-2016Compl2016 Resurfacing Package "E"Resurfacing22-Jan-2016No Aw2016 Resurfacing Package "F"Resurfacing22-Jan-2016No Aw2016 Resurfacing Package "G"Resurfacing1-Mar-2016No Aw2016 Resurfacing Package "H"Resurfacing1-Mar-2016No Aw2016 Resurfacing Package "H"Resurfacing-Rodgers Builders, Inc.2,976,495.00-Compl2nd ResurfacingPalmetto Corp. of Conway, Inc.29,860,800.00-UnderNo Aw3-Jun-2016No Aw-No Aw2nth Main Street WideningWidening3-Jun-2016No Aw <td>2015 Dirt Road Paving Package "F" (Jouster St.)</td> <td>Dirt Road</td> <td>21-Oct-2015</td> <td>Armstrong Contractors, LLC</td> <td>127,504.15</td> <td>21-Mar-2016</td> <td>Complete</td>	2015 Dirt Road Paving Package "F" (Jouster St.)	Dirt Road	21-Oct-2015	Armstrong Contractors, LLC	127,504.15	21-Mar-2016	Complete
2016 Resurfacing Package "D"Resurfacing18-Nov-2015No Aw2015 Sidewalk Package "S4"Sidewalk15-Dec-2015Orion Construction Co.69,797.692-May-2016Compl2016 Resurfacing Package "E"Resurfacing22-Jan-2016No Aw2016 Resurfacing Package "F"Resurfacing22-Jan-2016No Aw2016 Resurfacing Package "G"Resurfacing1-Mar-2016No Aw2016 Resurfacing Package "G"Resurfacing1-Mar-2016No Aw2016 Resurfacing Package "H"Resurfacing1-Mar-2016Lane Construction\$5,730,297.3913-Oct-2016Compl2016 Resurfacing Package "H"Resurfacing1-Mar-2016Lane Construction\$5,730,297.3913-Oct-2016Compl2na construction -Related Projects 1Special-Rodgers Builders, Inc.2,976,495.00-Compl3Hardscrabble Road WideningWidening-Palmetto Corp. of Conway, Inc.29,860,800.00-UnderNorth Main Street WideningWidening3-Jun-2016No Aw	2015 Sidewalk Package "S1"	Sidewalk	23-Oct-2015	Armstrong Contractors, LLC	98,548.72	29-Feb-2016	Complete
2015 Sidewalk Package "S4"Sidewalk15-Dec-2015Orion Construction Co.69,797.692-May-2016Compl2016 Resurfacing Package "E"Resurfacing22-Jan-2016No Aw2016 Resurfacing Package "F"Resurfacing22-Jan-2016No Aw2016 Resurfacing Package "G"Resurfacing1-Mar-2016No Aw2016 Resurfacing Package "G"Resurfacing1-Mar-2016No Aw2016 Resurfacing Package "H"Resurfacing1-Mar-2016Lane Construction\$5,730,297.3913-Oct-2016Compl2016 Resurfacing Package "H"Resurfacing1-Mar-2016Lane Construction\$5,730,297.3913-Oct-2016Compl2° Itier banks Zoo Transportation-Related Projects 1Special-Rodgers Builders, Inc.2,976,495.00-Compl3° Hardscrabble Road WideningWidening-Palmetto Corp. of Conway, Inc.29,860,800.00-UnderNorth Main Street WideningWidening3-Jun-2016No Aw	2015 Sidewalk Package "S2"	Sidewalk	18-Nov-2015	CBD Inc.	148,257.31	28-Apr-2016	Complete
2016 Resurfacing Package "E"Resurfacing22-Jan-2016No Aw2016 Resurfacing Package "F"Resurfacing22-Jan-2016No Aw2016 Resurfacing Package "G"Resurfacing1-Mar-2016No Aw2016 Resurfacing Package "G"Resurfacing1-Mar-2016No Aw2016 Resurfacing Package "H"Resurfacing1-Mar-2016Lane Construction\$5,730,297.3913-Oct-2016Compl2016 Resurfacing Package "H"Resurfacing1-Mar-2016Lane Construction\$5,730,297.3913-Oct-2016Compl2 <sup>2</sup> Riverbanks Zoo Transportation-Related Projects 1Special-Rodgers Builders, Inc.2,976,495.00-Compl <sup>3</sup> Hardscrabble Road WideningWidening-Palmetto Corp. of Conway, Inc.29,860,800.00-UnderNorth Main Street WideningWidening3-Jun-2016No Aw	2016 Resurfacing Package "D"	Resurfacing	18-Nov-2015	-	-	-	No Award
2016 Resurfacing Package "F"Resurfacing22-Jan-2016No Aw2016 Resurfacing Package "G"Resurfacing1-Mar-2016No Aw2016 Resurfacing Package "H"Resurfacing1-Mar-2016Lane Construction\$5,730,297.3913-Oct-2016Compl2016 Resurfacing Package "H"Resurfacing1-Mar-2016Lane Construction\$5,730,297.3913-Oct-2016Compl2016 Resurfacing Package "H"Special-Rodgers Builders, Inc.2,976,495.00-Compl2Riverbanks Zoo Transportation-Related Projects 1Special-Palmetto Corp. of Conway, Inc.29,860,800.00-Under3Hardscrabble Road WideningWidening3-Jun-2016No Aw	2015 Sidewalk Package "S4"	Sidewalk	15-Dec-2015	Orion Construction Co.	69,797.69	2-May-2016	Complete
2016 Resurfacing Package "G"Resurfacing1-Mar-2016No Aw2016 Resurfacing Package "H"Resurfacing1-Mar-2016Lane Construction\$5,730,297.3913-Oct-2016Compl2Riverbanks Zoo Transportation-Related Projects 1Special-Rodgers Builders, Inc.2,976,495.00-Compl <sup>3</sup> Hardscrabble Road WideningWidening-Palmetto Corp. of Conway, Inc.29,860,800.00-UnderNorth Main Street WideningWidening3-Jun-2016No Aw	2016 Resurfacing Package "E"	Resurfacing	22-Jan-2016	-	-	-	No Award
2016 Resurfacing Package "H"Resurfacing1-Mar-2016Lane Construction\$5,730,297.3913-Oct-2016Compl2Riverbanks Zoo Transportation-Related Projects 1Special-Rodgers Builders, Inc.2,976,495.00-Compl3Hardscrabble Road WideningWidening-Palmetto Corp. of Conway, Inc.29,860,800.00-UnderNorth Main Street WideningWidening3-Jun-2016No Aw	2016 Resurfacing Package "F"	Resurfacing	22-Jan-2016	-	-	-	No Award
<sup>2</sup> Riverbanks Zoo Transportation-Related Projects 1Special-Rodgers Builders, Inc.2,976,495.00-Compl <sup>3</sup> Hardscrabble Road WideningWidening-Palmetto Corp. of Conway, Inc.29,860,800.00-UnderNorth Main Street WideningWidening3-Jun-2016No Aw	2016 Resurfacing Package "G"	Resurfacing	1-Mar-2016	-	-	-	No Award
<sup>3</sup> Hardscrabble Road WideningWideningPalmetto Corp. of Conway, Inc.29,860,800.00UnderNorth Main Street WideningWidening3-Jun-2016No Aw	2016 Resurfacing Package "H"	Resurfacing	1-Mar-2016	Lane Construction	\$5,730,297.39	13-Oct-2016	Complete
North Main Street Widening Widening 3-Jun-2016 No Aw	Riverbanks Zoo Transportation-Related Projects 1	Special	-	Rodgers Builders, Inc.	2,976,495.00	-	Complete
	Hardscrabble Road Widening	Widening	-	Palmetto Corp. of Conway, Inc.	29,860,800.00	-	Underway
	North Main Street Widening	Widening	3-Jun-2016	-	-	-	No Award
Sidewalk Package SS Sidewalk 19-Jul-2016 Armstrong Contractors, LLC 104,789.76 16-Jan-2017 Compl	idewalk Package "S5"	Sidewalk	19-Jul-2016	Armstrong Contractors, LLC	104,789.76	16-Jan-2017	Complete
Shop Road Extension Phase 1 Special 20-Jul-2016 McClam and Associates 25,963,674.40 12-Feb-2017 Compl	Shop Road Extension Phase 1	Special	20-Jul-2016	McClam and Associates	25,963,674.40	12-Feb-2017	Complete
Bluff Road Widening Phase 1 Widening 8-Aug-2016 Cherokee, Inc. 5,594,406.93 5-Dec-2016 Compl	Bluff Road Widening Phase 1	Widening	8-Aug-2016	Cherokee, Inc.	5,594,406.93	5-Dec-2016	Complete
Sidewalk Package "S3" Sidewalk 15-Aug-2016 Orion Construction Co. 252,931.80 30-Jan-2017 Compl	idewalk Package "S3"	Sidewalk	15-Aug-2016	Orion Construction Co.	252,931.80	30-Jan-2017	Complete
North Main Street Widening (re-advertise) Widening 26-Sep-2016 L-J Incorporated 36,772,698.57 9-Feb-2017 Under	North Main Street Widening (re-advertise)	Widening	26-Sep-2016	L-J Incorporated	36,772,698.57	9-Feb-2017	Underway
Three Rivers GreenwayGreenway13-Jan-2017AOS Specialty Contractors, Inc.\$6,208,832.8624-Jul-2017Underw	Three Rivers Greenway	Greenway	13-Jan-2017	AOS Specialty Contractors, Inc.	\$6,208,832.86	24-Jul-2017	Underway

Project Name	Project Type	Procurement Advertisement	Contractor	Contract Amount / Estimate	Notice-to- Proceed Date	Construction Status
Resurfacing Package "I"	Resurfacing	8-Feb-2017	LCI-Lineberger Construction,	855,329.74	31-Jul-2017	Complete
Resurfacing Package "J"	Resurfacing	8-Feb-2017	LCI-Lineberger Construction,	452,081.83	31-Jul-2017	Complete
Resurfacing Package "K"	Resurfacing	8-Feb-2017	LCI-Lineberger Construction,	460,472.72	31-Jul-2017	Complete
Resurfacing Package "L"	Resurfacing	8-Feb-2017			-	No Award
Resurfacing Package "M"	Resurfacing	15-Feb-2017	C.R. Jackson, Inc.	2,758,180.42	24-Jul-2017	Complete
Transportation Improvement Contract 1	Multi	5-May-2017	Palmetto Corp. of Conway, Inc.	5,762,753.75	28-Aug-2017	-
Sidewalk Package "S7"	Sidewalk	13-Oct-2017	AOS Specialty Contractors, Inc.	179,688.91	15-Jun-2018	Complete
Resurfacing Package "N"	Resurfacing	14-Nov-2017	-	-	-	No Award
Candlewood Neighborhood Improvements Ph. 2	Neighborhood	15-Dec-2017	AOS Specialty Contractors, Inc.	403,880.48	15-Jun-2018	Complete
Pedestrian Intersection Improvements Projects	Ped Improvement	11-Apr-2018	-	-	-	No Award
Sidewalk Package "S6"	Sidewalk	11-Apr-2018	Armstrong Contractors, LLC	605,926.70	1-Oct-2018	Underway
Dirt Road Package "H"	Dirt Road	18-Apr-2018	McClam and Associates	897,491.25	1-Oct-2018	Underway
Dirt Road Package "G"	Dirt Road	19-Apr-2018	McClam and Associates	723,696.15	1-Oct-2018	Underway
Sidewalk Package "S8"	Sidewalk	9-May-2018	Corley Construction	102,040.62	1-Oct-2018	Complete
Resurfacing Package "O"	Resurfacing	11-May-2018	C.R. Jackson, Inc.	1,161,605.36	5-Sep-2018	Complete
Resurfacing Package "P"	Resurfacing	4-Jun-2018	Palmetto Corp. of Conway, Inc.	3,477,238.39	19-Nov-2018	Underway
Sidewalk Package "S9"	Sidewalk	1-Aug-2018	Orion Construction Co.	201,405.00	18-Mar-2019	Complete
Pedestrian Intersection Improvements (re-advertise)	Ped Improvement	29-Aug-2018	AOS Specialty Contractors, Inc.	697,886.48	15-Feb-2019	Complete
Candlewood Neighborhood Improvements Ph. 3	Neighborhood	17-Oct-2018	Corley Construction	\$719,845.00	18-Mar-2019	Underway
Clemson Road Widening	Widening	5-Nov-2018	C.R. Jackson, Inc.	\$10,265,200.30	28-Jan-2019	Underway
Broad River Neighborhood Improvements	Neighborhood	12-Dec-2018	Cherokee, Inc.	858,063.50	6-May-2019	Underway
Dirt Road Package "I"	Dirt Road	19-Dec-2018	R&T Grading, Inc.	952,811.84	1-May-2019	Underway
Southeast Richland Neighborhood Improvements	Neighborhood	18-Jan-2019	McClam and Associates	3,660,326.82	6-May-2019	Underway
Dirt Road Package "J"	Dirt Road	5-Mar-2019	Cherokee, Inc.	829,941.57	12-Aug-2019	Underway
Sidewalk Package "S11" (Harrison Rd and Polo Rd)	Sidewalk	16-Apr-2019	-	-	-	No Award
Resurfacing Package "Q"	Resurfacing	24-May-2019	Palmetto Corp. of Conway, Inc.	4,294,813.87	pending	pending
North Springs Rd and Harrington Rd Intersection	Intersection	12-Jun-2019	Palmetto Corp. of Conway, Inc.	960,931.00	pending	pending
Greene Street Phase II	Special	7-Aug-2019	Crowder Construction Company	16,046,190.35	pending	pending
Polo Rd Sidewalk (Mallet Hill Rd to Alpine Rd)	Sidewalk	tentative	pending	3,000,000.00	pending	pending
<sup>1</sup> Harrison Road Sidewalk (Two Notch to Forest Dr.)	Sidewalk	tentative	pending	2,000,000.00	pending	pending
Garners Ferry Rd. and Harmon Rd. Intersection	Intersection	tentative	pending	700,000.00	pending	pending

Project Name		Procurement				-
	Project Type	Advertisement	Contractor	Contract Amount / Estimate	Notice-to- Proceed Date	Construction Status
<sup>4</sup> Clemson Rd Sidewalk (Longtown Rd to Two Notch)	Sidewalk	tentative	pending	250,000.00	pending	pending
<sup>4</sup> Atlas Rd Widening	Widening	tentative	pending	25,000,000.00	pending	pending
<sup>4</sup> Blythewood Rd Widening (Syrup Mill Road to I-77)	Widening	tentative	pending	8,000,000.00	pending	pending
<sup>4,5</sup> Dirt Road Paving Package "K" (4 roads)	Dirt Road	tentative	pending	2,000,000.00	pending	pending
<sup>4,5</sup> Resurfacing Package "R" (45 roads)	Resurfacing	tentative	pending	5,100,000.00	pending	pending
<sup>4</sup> Decker/Woodfield Neighborhood - Faraway N	leighborhood	tentative	pending	400,000.00	pending	pending

<sup>1</sup> Project procured by Richland County.

<sup>2</sup> Project procured and managed by Riverbanks Zoo. Value in Contract Amount column is Richland Penny funding commitment to-date.

<sup>3</sup> Project procured and managed by South Carolina Department of Transportation (SCDOT). Value in Contract Amount column is Richland Penny funding commitment to-date.

<sup>4</sup> Projects prepared for advertisement prior to November 2019 have been included and shown as tentative awaiting County staff and/or County Council decision to advertise.

<sup>5</sup> The number of roads in this Package are tentative. Estimated cost pending final package determination.