


RICHLAND COUNTY TRANSPORTATION PENNY PROGRAM


Monthly Progress Report



<u>Polo Rd.</u> Roadway Paving



<u>Greene St.</u> Rebar Installation



<u>Greene St.</u> Bridge Installation

TABLE OF CONTENTS

PROGRAM OVERVIEW	5
PROGRAM MANAGEMENT SUMMARY	5
PROGRAM FINANCIAL SUMMARY	7
ATLAS ROAD WIDENING	8
272 BLUFF ROAD PHASE 2 IMPROVEMENT	9
BLYTHEWOOD ROAD WIDENING (SYRUP MILL ROAD TO 1-77)	10
BLYTHEWOOD ROAD AREA IMPROVEMENTS	11
BROAD RIVER RD. WIDENING	12
CLEMSON RD. WIDENING	13
HARDSCRABBLE RD. WIDENING	14
LEESBURG RD. WIDENING	15
LOWER RICHLAND BLVD. WIDENING	16
N. MAIN ST. WIDENING	17
PINEVIEW RD. WIDENING	18
POLO RD. WIDENING	19
SHOP RD. WIDENING	20
SPEARS CREEK CHURCH RD. WIDENING	21
BULL ST. AND ELMWOOD AVE. INTERSECTION	22
CLEMSON RD. AND SPARKLEBERRY LN. INTERSECTION	23
GARNERS FERRY RD. AND HARMON RD. INTERSECTION	24
NORTH SPRINGS RD. AND HARRINGTON RD. INTERSECTION	25
SCREAMING EAGLE RD. AND PERCIVAL RD. INTERSECTION	26
SHOP RD. EXTENSION PHASE 2	27
INNOVISTA – GREENE ST. PHASE 2	28
BROAD RIVER CORRIDOR NIP	
CRANE CREEK NIP	30

DECKER\WOODFIELD NIP	31
SERN NIP	32
TRENHOLM ACRES\NEWCASTLE NIP	33
COLUMBIA MALL GREENWAY	34
CRANE CREEK GREENWAY	35
GILLS CREEK GREENWAY	36
POLO RD\WINDSOR LAKE GREENWAY	37
SMITH\ROCKY BRANCH GREENWAY	38
THREE RIVERS GREENWAY	39
ALPINE RD. SIDEWALK (TWO NOTCH RD TO PERCIVAL RD)	40
HARRISON RD. SIDEWALK Package S12(TWO NOTCH RD TO FOREST DR)	41
PERCIVAL RD. SIDEWALK (FOREST DR TO DECKER BLVD)	42
POLO RD. SIDEWALK Package S13 (MALLET HILL RD TO ALPINE RD)	43
SIDEWALK PACKAGE S-10 CLEMSON RD. PH. 1 SIDEWALK	44
SIDEWALK PROGRAM	45
SUNSET DR. SIDEWALK (ELMHURST RD TO RIVER DR)	47
BIKEWAY PROGRAM – ROAD DIETS	48
BIKEWAY PROGRAM - RESTRIPING	49
BIKEWAY PROGRAM – SHARED USE PATHS	50
PEDESTRIAN IMPROVEMENT PROJECTS - Project 767	51
DIRT ROAD PAVING PACKAGE "J" - Project 771	52
DIRT ROAD PAVING PACKAGE "K" - Project 788	53
DIRT ROAD PAVING PROJECTS YEARS 1 & 2 - Project 331	54
DIRT ROAD PAVING PROJECTS YEARS 3 & 4 - Project 417	55
RESURFACING PACKAGE "P" - Project 765	56
RESURFACING PACKAGE "Q" - Project 770	57
RESURFACING PACKAGE "R" - Project 783	58
COMPLETED PROJECTS	60

January 2021

RIGHT-OF-WAY ACQUISITION SUMMARY	75
UTILITY SUMMARY (active projects)	96
CONSTRUCTION PROCUREMENT SUMMARY	105

PROGRAM OVERVIEW

MILESTONES	DATE
Referendum approving sales tax approved by voters	6-Nov-12
Transportation Penny Advisory Committee (TPAC) appointed by Council	9-Apr-13
Sales tax collections begin	1-May-13
Cooperative Intergovernmental Agreement (IGA) between County and SCDOT approved	7-Feb-14
Program Development Team Notice of Intent to Award issued	2-Jul-14
Richland Penny Office established	11-Aug-14
Project rankings approved by Council	7-Oct-14
Program Development Team full contract approved	3-Nov-14
2015 CTIP approved by County Council	9-Dec-14
Dirt road paving LNTP	23-Dec-14
"State of the Penny" for CY 2014 address by TPAC presented to public	26-Jan-15
Five On-Call Engineering Teams (OETs) under contract	2-Mar-15
Contract and service agreement process and procedure for OETs approved by Council	21-Apr-15
Richland Penny Program releases 2015 Annual Report	27-Jan-16
2016 CTIP approved by County Council	15-Mar-16
Richland County Council votes to transition program in-house	5-Mar-19
Program Development Team's joint venture contract ends	3-Nov-19
Greenway Re-alignment Ordinance Passed by Council, 056-19HR	7-Jan-20
Penny Project De-scope Plan Approved by Council	5-May-2020

PROGRAM MANAGEMENT SUMMARY

Program Planning and Project Development:

On March 5, 2019, Richland County Council voted to permit staff to begin the implementation of its transition of the Penny Program in-house. The Program Development Team's Joint Venture contract ended Nov. 3, 2019. Effective Nov. 4, 2019, Richland County Transportation staff has assumed full management of the program. This includes individual project management, Right-Of-Way (ROW), Utility Coordination and coordinating with stakeholders to ensure an inclusive approach to the planning and development of Richland Penny projects. These stakeholders include community leaders, other government entities, and special-interest groups and organizations. The team is currently coordinating on active projects with the following: Central Midlands Transit (COMET), the River Alliance, the University of South Carolina, the Gills Creek Watershed Association, the City of Columbia, Sustainable Midland, Town of Blythewood, and the South Carolina Department of Transportation (SCDOT).

Pre-Construction:

Design continues on the following projects:

- Widenings: Blythewood Rd. Widening and Area Improvements, Atlas Rd., Polo Rd., Spears Creek Church Rd.
- Intersections: Bull\Elmwood
- Neighborhood Improvements: Crane Creek and Decker Boulevard/Woodfield Park
- Special: None
- **Greenways:** Gills Creek, Crane Creek, Rocky Branch
- Sidewalks: Alpine Road, Sunset Dr., Percival Rd.
- Dirt Roads: Year 1-2 roads and Year 3-4 roads are evaluated and moving into design

Right-of-Way:

- The Bull\Elmwood Intersection project requires one final ROW to be obtained before the project can begin.
- Blythewood Road Widening project requires four ROWs to be obtained.

- Review of Right of Way obtained for the Atlas Road Widening is underway to confirm remaining requirements.
- Sunset Dr. Sidewalk requires 3 permissions before design is finalized.
- Blythewood Rd. Area Improvements require several permissions before boring samples can be obtained to assist with design.

Procurement:

- Bids were received for Resurfacing Package R, and the award will go Committee for approval on 2/23.
- Bids were received for Clemson Rd. Ph. 1 Sidewalk; however, the low bidder did not submit all required paperwork along with their bid so the project could not be awarded to them. The second lowest bidder was more than 10% higher than the low bidder so this solicitation was canceled. The project was re-advertised and the award will go to Committee for approval on 2/23.

Construction:

Construction continues on the following projects:

- 1. Clemson Road Widening (final punchlist items)
- 2. Southeast Richland Neighborhood Improvements (SERN)
- 3. Three Rivers Greenway
- 4. North Main Street Widening
- 5. Hardscrabble Road Widening
- 6. Polo Rd. SUP
- 7. Harrison Rd. Sidewalk Project (final punchlist items)
- 8. Innovista Greene St. Ph. II
- 9. North Springs/Harrington Intersection (final punchlist items)
- 10. Faraway Dr. Sidewalk (part of the Decker\Woodfield NIP)
- 11. Dirt Road Package K

Financial Management:

A bonding model was received from the County financial advisors in July 2019. Based on the data provided, the PDT finalized the draft 2019 CTIP and quarterly financial cost estimates, cash flow plans and expenditure summaries and submitted to the County in August 2019.

A partial payback bonding model was developed between County Staff and the County financial advisors in the Fall of 2019. The partial payback option was approved by County Council and a Bond Anticipation Note (BAN) was sold by the County in the amount of \$125,000,000 in February 2020. \$55,250,000 of the BAN was used to pay back the previous BAN and interest. The remaining money is available for program costs.

On December 8, 2020 Council approved to pay down \$25M of the existing debt and to Bond for \$100M, which will be paid down over the next 7 years. The Bond will be issued in February 2021.

PROGRAM FINANCIAL SUMMARY

Transportation Monthly Reporting

January 2021

REVENUES	PREVIOUS PERIOD	Current Period	TO DATE
Federal Funds	\$13,162,981.96	\$0.00	\$13,162,981.96
State Funds	\$98,850.00	\$0.00	\$98,850.00
Sales Tax Collections	\$462,749,157.50	\$18,391,645.78	\$481,140,803.26
Other Sources	\$6,023,028.80	\$0.00	\$6,023,028.80
Interest earned	\$3,959,857.64	\$18,222.79	\$3,978,080.43
Total Revenue	\$485,993,875.88	\$18,409,868.57	\$504,403,744.45
EXPENSES	PREVIOUS PERIOD	CURRENT PERIOD	TO DATE
CMRTA (COMET)	\$124,087,340.76	\$0.00	\$124,087,340.76
Mitigation Bank	\$16,254,346.42	\$0.00	\$16,254,346.42
Bond Debt Service	\$3,363,042.05	\$0.00	\$3,363,042.0
County Transportation	\$4,669,896.86	\$115,820.17	\$4,785,717.0
County OSBO/SLBE	\$990,992.97	\$0.00	\$990,992.9
PDT LNTP	\$2,168,175.75	\$0.00	\$2,168,175.7
PDT Operations	\$5,498,473.47	\$0.00	\$5,498,473.4
Dirt Road Paving Management	\$3,784,959.96	\$0.00	\$3,784,959.9
Planning and Delivery	\$23,897,007.53	\$50,930.64	\$23,947,938.1
Pesign	\$51,584,576.89	\$143,580.98	\$51,728,157.8
Right-Of-Way	\$10,149,797.02	\$1,073.10	\$10,150,870.1
Itilities	\$22,219,554.85	\$0.00	\$22,219,554.8
Construction	\$172,933,291.95	\$2,912,963.69	\$175,846,255.64
Total Expenses	\$447,223,961.43	\$3,224,368.58	\$450,448,330.03

ATLAS ROAD WIDENING

Project 271 | Districts 10, 11

SCOPE

The revised descope recommends a widening Atlas Rd from 2 lanes to 5 lanes between Shop Rd. and Garners Ferry Rd. and to include pedestrian improvements only between Bluff Rd. and Shop Rd.

SCDOT PIN: P029310

Project Length: 2.80 Mi

District: 10,11

PM: Jeff McNesby

Design: Cox & Dinkins, Inc.



SCHEDULE

ACTIVITY NAME	2015	2016	2017	2018	2019	2020	2021	2022
Design								
Right of Way								
Utilities								
Construction								

COST STATUS

PHASE	*2021 Q1 ESTIMATE	EXPENDED TO DATE
Personnel	\$1,030,000.00	\$996,726.79
Professional Srvs	\$2,301,635.53	\$1,173,322.96
Right of Way	\$3,209,443.88	\$1,920,617.00
$Construction \ \ RR \ \ Util.$	\$30,104,362.60	\$325,680.08

PUBLIC STATUS – Design is 85% complete. This project will be broken into two phases: phase 1 will be the widening from Shop to Garners Ferry and phase 2 will be the pedestrian improvements between Bluff and Shop.

Activities since last period: HGB has received City approval for the water\sewer relocation plans and has submitted draft easements to the City for review.

Activities for next period: Finalize Ph. 1 plans and prepare for advertisement.

272 BLUFF ROAD PHASE 2 IMPROVEMENT

Project 272 | District 10

SCOPE

The proposed descope for this project includes installing a traffic signal at Bluff\Bluff Industrial, perform intersection improvements as needed, and then resurface the road.

SCDOT PIN: P028861

Project Length: 2.00 Mi

District: 10

PM: Kim Toney

Design: Parrish & Partners, LLC



SCHEDULE

ACTIVITY NAME	2015	2016	2017	2018	2019	2020	2021	2022
Design								
Right of Way								
Utilities								
Construction								

COST STATUS

PHASE	*2029 Q2 ESTIMATE	EXPENDED TO DATE
Personnel	\$192,573.71	\$181,976.11
Professional Srvs	\$2,098,652.45	\$1,426,194.71
Right of Way	\$518,760.00	\$4,500.00
Construction	\$1,302,926.29	\$0

PUBLIC STATUS

Activities since last period:

Activities for next period: Reach out to OET to finalize design

BLYTHEWOOD ROAD WIDENING (SYRUP MILL ROAD TO 1-77)

Project 273 | District 2

SCOPE

The proposed scope recommends a 5-lane (4 travel lanes with a center turn lane) improvement from I-77 west to Syrup Mill Road. Provisions for bicycle and pedestrian accommodation are proposed through construction of offset, shared-use paths. This project also includes a double-lane roundabout at the intersection of Community Road and Cobblestone. Leftover funds from Blythewood Area Improvements will be moved over to cover the shortage on this project once approved by County

Council.

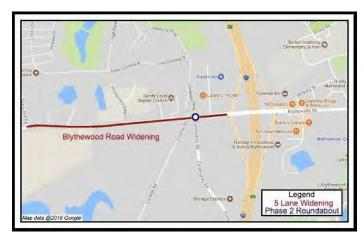
SCDOT PIN: P030152

Project Length: 0.80 Mi

District: 02

PM: Mohammed Al-Tofan

Design: Parrish & Partners, LLC



SCHEDULE

ACTIVITY NAME	2017	2018	2019	2020	2021	2022
Design						
Right of Way						
Utilities						
Construction						

COST STATUS

PHASE	*2021 Q1 ESTIMATE	EXPENDED TO DATE
Personnel	\$316,630.32	\$237,967.42
Professional Srvs	\$969,419.36	\$841,085.44
Right of Way	\$1,128,490.39	\$496,994.70
Construction	\$10,793,587.37	\$643,516.14

PUBLIC STATUS – Design is 98% complete and ROW Acquisition is 68% complete. Once ROW is finalized the design can be finalized.

Activities since last period: Discussion is ongoing to coordinate a waterline conflict belonging to the Town of Winnsboro.

Activities for next period: Prepare a SO Modification adding bidding and construction phase services to the OET

Issues and resolutions: ROW is still needed from 4 parcels. This is currently being negotiated.

BLYTHEWOOD ROAD AREA IMPROVEMENTS

Project 274 | District 02

SCOPE

The proposed scope recommends roadway improvements in the Blythewood Road area specific to a prioritized listing as provided by the Town of Blythewood.

- Priority #1- Widen and improve McNulty Street from Main Street to Blythewood Road;
- Priority #2- Widen, extend and improve Creech Road from Blythewood Road to Main Street;
- Priority #3- Widen and improve Blythewood Road from I-77 to Main Street;
- Priority #4- Widen and improve Blythewood Road from Syrup Mill to Fulmer Road.

SCDOT PIN: P038205

District: 02

PM: Mohammed Al-Tofan

Design: Parrish & Partners, LLC



SCHEDULE

ACTIVITY NAME	2019	2020	2021
Design			

COST STATUS

PHASE	*2021 Q1 ESTIMATE	EXPENDED TO DATE
Personnel	\$44,263.59	\$72,616.40
Professional Srvs	\$1,057,717.39	\$320,547.15
Right of Way	\$5,141,152.44	\$0
Construction	\$13,302,063.64	\$0

PUBLIC STATUS – Creech Rd: Preliminary plans 95% and ROW plans 80%. McNulty St: Preliminary plans 100%, ROW plans 95%, construction plans 45%

Activities since last period: Boring samples for roadway design are still needed for Creech.

Activities for next period: OET to continue design. Geotech to obtain bores and complete soil analysis.

Issues and resolutions: Richland School District has not yet signed permission to obtain boring samples on their property, stating that they did not know anything about this project.

BROAD RIVER RD. WIDENING

Project 275 | District 01

SCOPE

The proposed scope recommends a 5-lane section (4 travel lanes and a center turn lane) between Royal Tower Drive and Dutch Fork Road. Bicycle and pedestrian accommodations shall include on-street bike lanes and sidewalks.

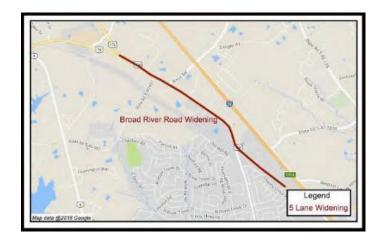
SCDOT PIN: P029344

Project Length: 2.50 Mi

District: 01

PM: Jeff McNesby

Design: CECS, Inc.



SCHEDULE

ACTIVITY NAME	2018	2019	2020
Design			

COST STATUS

PHASE	*2020 Q2 ESTIMATE	EXPENDED TO DATE
Personnel	\$319,311.30	\$207,898.50
Professional Srvs	\$2,944,071.99	\$1,428,147.26
Right of Way	\$5,220,601.75	\$0
Construction	\$21,579,771.33	\$0

PUBLIC STATUS

Based on Council's approval, this project will be descoped to widen the road to 3 lanes (2 driving lanes and a median) and also provide turning lanes at the intersections that are missing them at this time.

Activities since last period: Council approved descopes.

Activities for next period: Reach out to OET to finalize design

CLEMSON RD. WIDENING

Project 276 | District 09,10

SCOPE

The proposed scope recommends a 5-lane section (4 travel lanes and a center turn lane) from Old Clemson Road to Sparkleberry Crossing with shared-use paths for bicyclists and pedestrians between Old Clemson Road and Chimneyridge Drive.

SCDOT PIN: P08858

Project Length: 1.90 Mi

District: 09, 10

PM: Kim Toney

Design: Holt Consulting Co., LLC

Construction: CR Jackson



SCHEDULE

ACTIVITY NAME	2016	2017	2018	2019	2020	2021
Design						
Right of Way						
Utilities						
Construction						

COST STATUS

PHASE	2021 QI ESTIMATE	EXPENDED TO DATE
Personnel	\$587,138.26	\$31,871.09
Professional Srvs	\$1,451,209.84	\$1,060,124.18
Right of Way	\$598,055.00	\$164,733.47
Construction	\$11,037,271.88	\$10,582,606.90

PUBLIC STATUS —Construction is complete.

Activities since last period: Contractor addressing punchlist items.

Activities for next period: Contractor to finalize punchlist items.

HARDSCRABBLE RD. WIDENING

Project 277 | District 02, 07, 08, 09

SCOPE

The proposed scope includes widening Hard Scrabble Road to four travel lanes and adding a center merge/turn lane. The project will extend from Farrow Road to Kelly Mill Road. Sidewalks, bicycle lanes, and intersection improvements are included. The Richland Penny Program is funding \$29.86 million towards this \$90 million construction contract. SCDOT/COATS is funding the remaining costs. This project is being managed by the South Carolina Department of Transportation (SCDOT) and the Richland Penny Program is providing limited CEI services.

Project Length: 7.20 Mi

District: 02, 07, 08, 09

PM: SCDOT

Construction: Palmetto Corp.



SCHEDULE

ACTIVITY NAME	2019	2020	2021
Construction			

COST STATUS

PHASE	*2021 Q1 ESTIMATE	EXPENDED TO DATE
Construction	\$29,860,000.00	\$28,240,529.00

PUBLIC STATUS

The South Carolina Department of Transportation (SCDOT) is managing this project and it is currently 50% complete. This project is scheduled for completion in late 2022.

LEESBURG RD. WIDENING

Project 278 | District 10,11

SCOPE

This project is being managed by the South Carolina Department of Transportation (SCDOT). The proposed improvements consist of widening Leesburg Road from a two-lane section to a five- lane section from Fairmont Road to Lower Richland Boulevard and to include sidewalks along a portion of the project. The proposed project includes two travel lanes in each direction, a two-way left turn lane, a bridge replacement over Mill Creek, intersection realignments, sidewalks, widened outside lanes, and curb and gutters. The Richland Transportation Program is funding \$4 million towards this estimated \$49 million construction contract (per the current SCDOT STIP). SCDOT/COATS will fund all remaining costs.

Project Length: 3.70 Mi

District: 10, 11

PM: SCDOT



SCHEDULE

ACTIVITY NAME	2020	2021	2022
Construction			

COST STATUS

PHASE	*2021 Q1 ESTIMATE	EXPENDED TO DATE
Construction	\$4,000,000.00	\$0

PUBLIC STATUS

SCDOT anticipates letting the project in the summer of 2021.

LOWER RICHLAND BLVD. WIDENING

Project 279 | District 11

SCOPE

The proposed scope recommends a 5-lane section (4 travel lanes and a center turn lane) between Rabbit Run and Garners Ferry Road and will include bicycle and pedestrian accommodations.

SCDOT PIN: P038202

Project Length: 0.60 Mi

District: 11

PM: Ali Eliadorani

Design: Mead & Hunt



SCHEDULE

ACTIVITY NAME	2020	2021	2022
Design			

COST STATUS

PHASE	*2020 Q2 ESTIMATE	EXPENDED TO DATE
Personnel	\$47,713.61	\$14,066.82
Professional Srvs	\$1,122,239.83	\$329,022.89
Right of Way	\$291,860.00	\$0
Construction	\$3,538,186.56	\$0

PUBLIC STATUS

Based on Council's approval, this project will be descoped to perform intersection improvements by installing dedicated left-turn lanes at Garners Ferry and to install 5' sidewalks on both sides of the road from Rabbit Run to Garners Ferry.

Activities since last period: Council approved descopes
Activities for next period: Reach out to OET to finalize design

N. MAIN ST. WIDENING

Project 280 | District 04

SCOPE

The proposed scope recommends improving the existing deteriorating roadway surface by repaving, improving roadway aesthetics by using imprinted and textured pavement stamping for designated crosswalks and landscape improvements where appropriate, improving night safety with street lighting, and improving pedestrian routes and crosswalks. Other proposed improvements include relocating overhead utilities to underground. In addition to \$35.4M in funding from the Richland Transportation Penny program (\$5.4M from Intersections), this project is also being funded with a \$16.7M Tiger Grant, a \$1.3M Federal Earmark and \$5.8M from the City of Columbia for water and sewer work.

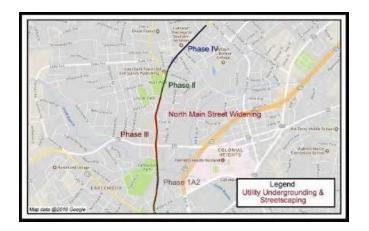
Project Length: 1.70 Mi

District: 04

PM: Kim Toney

Design: City of Columbia

Construction: L-J Construction, Inc.



SCHEDULE

ACTIVITY NAME	2019	2020	2021
Construction			

COST STATUS

PHASE	*2021 Q1 ESTIMATE	EXPENDED TO DATE
Personnel	\$60,000.00	\$34,153.78
Professional Srvs	\$6,110,736.96	\$55,056,835.80
Right of Way	\$2,120,914.09	\$1,854,704.14
Construction	\$53,686,257.62	\$50,457,118.45

* Note: Additional funding for this project includes a \$16.7M Tiger Grant, a \$1.3M Earmark, \$5.8M from City of Columbia for water and sewer work, and \$5.4M from Richland Penny Intersections.

PUBLIC STATUS - Overall the project is 95% complete.

Activities since last period: Curb & gutter, sidewalk construction, concrete median and landscaping underway for phases III and IV.

Activities for next period: Finish street light installation, finish roadwork between Sunset and Monticello Ph. II & II, III, and complete Ph. IV of project.

Issues and resolutions: Asphalt base exploration needed from Monticello Rd. to Fuller Ave.

PINEVIEW RD. WIDENING

Project 281 | District 10, 11

SCOPE

The proposed scope recommends a 3-lane (2 travel lanes with center turn lane) widened roadway from Bluff Road to Shop Road and a 5-lane (4 travel lanes with a center turn lane) roadway from Shop Road to Garners Ferry Road. These improvements will accommodate bicyclists through the use of 4 foot on-street bike lanes and provide for pedestrians through the use of 5 foot sidewalks constructed behind the curb.

SCDOT PIN: P029306

Project Length: 2.90 Mi

District: 10, 11

PM: Rasheed Muwwakkil

Design: TBD



SCHEDULE

ACTIVITY NAME	2020	2021	2022
Design			

COST STATUS

PHASE	*2020 Q2 ESTIMATE	EXPENDED TO DATE
Personnel	\$221,741.76	\$311,690.90
Professional Srvs	\$2,187,333.23	\$1,596,932.65
Right of Way	\$954,220.50	\$0
Construction	\$4,636,704.51	\$0

PUBLIC STATUS

Based on Council's approval, the scope will be revised to only widen Pineview between Shop and Garners Ferry to a 3 lane and to include bike\pedestrian improvements.

Activities since last period:

Activities for next period: Assign the project to an OET

POLO RD. WIDENING

Project 282 | District 08, 09, 10

SCOPE

The proposed scope recommends a three-lane (two lanes with center turn lane) widened roadway from Two Notch Road to Mallet Hill Road with bicycle and pedestrian accommodations. Based on Council's approval, the scope will be revised to only provide intersection improvements (turning lanes) at the locations of the four intersections (Polo Rd. with Two Notch Rd., Running Fox Rd., Miles Rd., and Mallet Hill Rd), and then include bikeways and 5' sidewalks

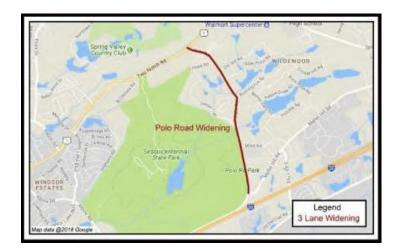
SCDOT PIN: P038201

Project Length: 1.90 Mi

District: 08, 09, 10

PM: Allison Steele

Design: Cox & Dinkins, Inc.



SCHEDULE

ACTIVITY NAME	2020	2021	2022
Design			

COST STATUS

PHASE	*2021 Q1 ESTIMATE	EXPENDED TO DATE
Personnel	\$30,000.00	\$126.32
Professional Srvs	\$1,585,748.14	\$382,286.80
Right of Way	\$1,740,987.06	\$0
Construction	\$7,666,759.02	\$0

PUBLIC STATUS – Data collection and surveying has begun.

Activities since last period: Surveying\data collection.

Activities for next period: OET to continue surveying\data collection.

SHOP RD. WIDENING

Project 283 | District 10

SCOPE

The proposed scope recommends a 5-lane (4 travel lanes with a center turn lane) widened roadway with offset, shared use paths along both sides of the road (for bicycle and pedestrian accommodations) on Shop Road from George Rogers Boulevard to Mauney Drive. Based on Council's approval, the scope will be revised to widen the road to a 3-lane (2 travel lanes and one median) and include the bike lanes and sidewalks.

SCDOT PIN: P028862

Project Length: 2.50 Mi

District: 10

PM: Ali Eliadorani

Design: Mead & Hunt



SCHEDULE

ACTIVITY NAME	2018	2019	2020	2021	2022	2023
Design						
Right of Way						
Utilities						
Construction						

COST STATUS

PHASE	*2020 Q2 ESTIMATE	EXPENDED TO DATE
Personnel	\$336,048.45	\$589,300.20
Professional Srvs	\$2,670,089.57	\$1,899,542.35
Right of Way	\$6,689,668.88	\$104,265.00
Construction	\$22,050,941.35	\$0

PUBLIC STATUS -

Activities since last period:

Activities for next period: Reach out to the OET to resume design according to the descope.

SPEARS CREEK CHURCH RD. WIDENING

Project 284 | District 09 10

SCOPE

The proposed descope is to widen the road to a 3-lane in order to provide a median from Two Notch Rd. to Jacobs Mill Pond Rd.

SCDOT PIN: P038203

Project Length: 2.20 Mi

District: 09 10

PM: Allison Steele

Design: Holt Consulting, Inc.



SCHEDULE

ACTIVITY NAME	2020	2021	2022
Design			

COST STATUS

PHASE	*2021 Q1 ESTIMATE	EXPENDED TO DATE
Personnel	\$71,541.37	\$407.30
Professional Srvs	\$2,424,509.39	\$73,638.14
Right of Way	\$3,375,000	\$0
Construction	\$19,555,500.00	\$0

PUBLIC STATUS

Activities since last period: OET has begun surveying\data collection.

Activities for next period: OET to continue surveying\data collection.

BULL ST. AND ELMWOOD AVE. INTERSECTION

Project 293 | District 04

SCOPE

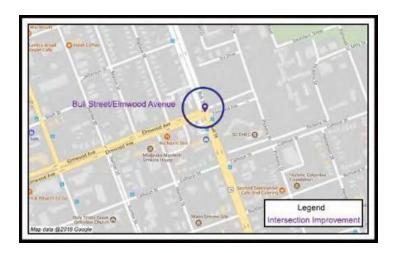
The proposed scope recommends that Elmwood Avenue have an additional lane constructed on the south side of Elmwood Avenue beginning at Marion Street and ending at the Bull Street intersection to provide eight lanes and a raised concrete median. The existing southbound right- turn lane from Bull Street to Elmwood Avenue is proposed to be converted to a channelized free flow movement. Bull Street is proposed to be restriped to add an additional northbound through lane and remove the southbound dedicated right turn onto Calhoun Street. The leg of Elmwood Avenue that is used as the entrance to the old Department of Mental Health Facility will retain the existing lane configurations.

SCDOT PIN: P032047

District: 04

PM: Rasheed Muwwakkil, Sr.

Design: CECS, Inc.



SCHEDULE

ACTIVITY NAME	2018	2019	2020	2021	2022	2023
Design						
Right of Way						
Utilities	1					
Construction						

COST STATUS

PHASE	*2020 Q4 ESTIMATE	EXPENDED TO DATE
Personnel	\$76,060.75	\$40,683.87
Professional Srvs	\$395,486.81	\$331,125.89
Right of Way	\$185,885.00	\$43,089.80
Construction	\$3,141,378.46	\$0

PUBLIC STATUS - The design for this project is complete.

Activities since last period: There is a possible water line conflict that needs to be addressed in the final construction plans. The OET has been directed to investigate the issue which will require potholing the area to determine the depth of the existing waterline. Finalize waterline investigation and obtain utility relocation approval.

Activities for next period: Finalize the ROW, and have the OET finalize the bid documents.

CLEMSON RD. AND SPARKLEBERRY LN. INTERSECTION

Project 295 | District 09, 10

SCOPE

The proposed scope recommends improvements to the Clemson Road and Sparkleberry Lane intersection to increase intersection capacity. The project limits along Clemson Road begin at the Corporate Park Drive/Frontage Road Intersection and end at Sparkleberry Crossing Road intersection and the limits along Sparkleberry Lane begin at Clemson Road and end at Mallet Hill Drive.

SCDOT PIN: P029311

District: 09, 10

PM: Allison Steele

Design: Cox & Dinkins, Inc.



SCHEDULE

ACTIVITY NAME	2018	2019	2020	2021	2022	2023
Design						
Right of Way						
Utilities						
Construction						

COST STATUS

PHASE	*2020 Q2 ESTIMATE	EXPENDED TO DATE
Personnel	\$497,493.97	\$544,653.84
Professional Srvs	\$1,414,864.15	\$627,631.84
Right of Way	\$3,917,888.00	\$3,229,910.40
Construction	\$6,669,753.88	\$0

PUBLIC STATUS

A value engineering study was performed and has received approval from SCDOT.

Activities since last period:

Activities for next period: Reach out to OET to begin design of this project.

GARNERS FERRY RD. AND HARMON RD. INTERSECTION

Project 297 | District 11

SCOPE

The proposed scope recommends that Garners Ferry Road be widened to provide a dedicated right turn lane onto Harmon Road. It is also proposed to provide widening along Harmon Road to provide turn lanes. No modifications to Horrell Hill Road are proposed with this project. A new traffic signal is to be installed with the proposed project.

SCDOT PIN: P030839

District: 11

PM: Mohammed Al-Tofan

Design: Cox & Dinkins, Inc.



SCHEDULE

ACTIVITY NAME	2018	2019	2020	2021	2022	2023
Design						

COST STATUS

PHASE *2020 Q2 ESTIMATE EXPENDED TO DATE

PUBLIC STATUS

Council has approved descope recommendations. This project was descoped to only perform a detailed traffic study at this time. Based on Council's approval, a traffic study will be performed in order to determine a suitable recommendation for this intersection. The project has a 98% complete design; however, it does not address all the issues at the intersection.

Activities since last period: The OET has been made aware that the design doesn't address all issues, and they have been asked to discuss it with the firm that performed the traffic study to either perform a new traffic study or use the current data to provide a more complete design. Staff met with the OET on 1/19 to discuss the project. It was determined that the original scope is the best solution for the funds available.

Activities for next period: Present to Ad Hoc Committee on 2/23 to approve going back to original scope.

NORTH SPRINGS RD. AND HARRINGTON RD. INTERSECTION

Project 301 | District 08, 09

SCOPE

The proposed scope recommends that North Springs Road be widened to provide a left turn lane for both the northbound and southbound directions while providing additional widening along Harrington Road to increase turning storage.

SCDOT PIN: P030841

District: 08, 09

PM: Jeff McNesby

Design: Cox & Dinkins, Inc.

Construction: Palmetto Corp. of Conway



SCHEDULE

ACTIVITY NAME	2018	2019	2020	2021	2022	2023
Design						
Right of Way						
Utilities						
Construction						

COST STATUS

PHASE	*2020 Q4 ESTIMATE	EXPENDED TO DATE
Personnel	\$120,000.00	\$109,306.90
Professional Srvs	\$171,138.08	\$164,572.68
Right of Way	\$48,348.00	\$48,348.00
Construction	\$939,038.00	\$864,763.91

PUBLIC STATUS - Construction is now 100% complete.

Activities since last period: Punchlist items addressed by contractor

Activities for next period: Contractor to submit closeout documents

SCREAMING EAGLE RD. AND PERCIVAL RD. INTERSECTION

Project 303 | District 09, 10

SCOPE

The proposed scope recommends realigning Screaming Eagle Road to bring the angle of the intersection closer to 90 degrees which will improve safety as well as widening Screaming Eagle Road to provide left and right turn lanes to improve capacity. Percival Road will also be widened to provide a left turn lane onto Screaming Eagle Road.

SCDOT PIN: P030840

District: 09, 10

PM: Mohammed Al-Tofan

Design: Cox & Dinkins, Inc.



SCHEDULE

ACTIVITY NAME	2018	2019	2020	2021	2022	2023
Design						

COST STATUS

PHASE	*2020 Q2 ESTIMATE	EXPENDED TO DATE
Personnel	\$64,284.54	\$58,383.94
Professional Srvs	\$307,217.50	\$225,881.71
Right of Way	\$22,525.00	\$22,525.00
Construction	\$1,205,972.96	\$0

PUBLIC STATUS

Based on Council approval, this project will be descoped to leaving it in its current location and improve the current intersection by adding a turning lane to address the LOS at the 4th leg, which is the only one with capacity issues. Install the traffic signal as planned. Staff met with the OET on 1/19 to discuss the project. It was determined that there may be better options for this intersection so the OET will review and determine the best one.

Activities since last period: Once OET determines best layout option, their scope will be modified to finish design.

Activities for next period:

SHOP RD. EXTENSION PHASE 2

Project 324 | District 10, 11

SCOPE

The proposed descope includes proceeding with Alternate 4 from Shop Rd. Ext. Ph. 1 to Montgomery Ln. and then allow traffic to continue on Montgomery. Also, perform any needed intersection improvements along Montgomery\Old Hopkins, and add improve safety at existing railroad crossing.

SCDOT PIN: P038204

District: 10, 11

PM: Kim Toney

Design: TBD



SCHEDULE

ACTIVITY NAME	2018	2019	2020	2021	2022	2023
Design						

COST STATUS

PHASE	*2020 Q2 ESTIMATE	EXPENDED TO DATE
Personnel	\$87,194.10	\$70,002.85
Professional Srvs	\$2,916,524.00	\$827,283.65
Right of Way	\$4,155,000.00	\$0
Construction	\$19,841,281.90	\$0

PUBLIC STATUS

Activities since last period: PM has reached out to OET CECS, Inc. to provide a final scope for this project.

Activities for next period: OET to submit final scope service order and fee proposal.

INNOVISTA – GREENE ST. PHASE 2

Project 321 | District 05

SCOPE

This project consists of converting Greene Street from a 4-lane and 2-lane roadway to a 3-lane curb and gutter roadway with sidewalks and dedicated bike lanes from Huger Street to Gadsden Street. Additionally, this project includes a new bridge over the Norfolk Southern and CSX railroads to reconnect Greene Street. The project also includes permanently closing Devine Street between Pulaski Street and Gadsden Street and Gadsden Street behind the USC Greek Village at the Norfolk Southern crossings once the Greene Street roadway and bridge are open to traffic.

SCDOT PIN: P038231

District: 05

PM: Ali Eliadorani

Design: HDR

Construction: Crowder



SCHEDULE

ACTIVITY NAME	2018	2019	2020	2021	2022	2023
Design						
Right of Way						
Utilities						
Construction						

COST STATUS

PHASE	*2021 Q1 ESTIMATE	EXPENDED TO DATE
Personnel	\$800,000.00	\$721,387.04
Professional Srvs	\$1,322,404.00	\$1,582,541.14
Right of Way	\$2,098,821.00	\$1624,111.64
Util.\Const.\RR	\$20,479,949.96	\$8,604,241.64

PUBLIC STATUS - Construction is approximately 29% complete with Roadway/Flatwork at 28%. Utilities continue with relocating. Storm drainage installation is in progress.

Activities since last period: Continued installing panel for MSE Wall #6. Began and Continued installation of drainage system along MSE Walls #1, #2, #3, and #4. Began and continued placing structural fill utilizing screenings from off-site source. Utility relocation continued. Continued installing panels along MSE Walls #1, #2, #3, and #4.

Activities for next period: Continue installation of MSE walls 1-4 and End Bent 1. Electrical and signal installation on Gadsden St., Greene St. and Huger St. Set girders spans A and C.

Issues and resolutions: All issues causing delays have been addressed. Delays will be accounted for with a change order.

BROAD RIVER CORRIDOR NIP

Project 330 | District 02, 04, 05

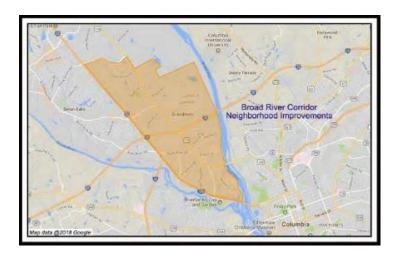
SCOPE

The scope of the proposed neighborhood improvement project(s) will be determined in Phase 1 (concept phase) of this project. Project(s) and scope options will be selected directly from the approved Richland County Neighborhood Master Plan and refined based upon public and stakeholder input and available funding.

District: 02, 04, 05

PM: Allison Steele

Design: Parrish & Partners, LLC



SCHEDULE

ACTIVITY NAME	2018	2019	2020	2021	2022	2023
Design						

COST STATUS

PHASE	*2020 Q4 ESTIMATE	EXPENDED TO DATE
Personnel	\$30,000.00	\$1,170.89
Professional Srvs	\$2,000,000.00	\$99,204.58
Right of Way	\$5,600,000.00	\$0
Construction	\$14,200,397.71	\$0

PUBLIC STATUS - The Concept Report was completed on April 8, 2019 and approved by County Council on May 7, 2019. The plan proposes intersection improvements at Bush River Rd., St. Andrews Rd., and Greystone Blvd. SCDOT also currently has a proposed safety improvement project along this corridor, with improvements broken up into short, mid and long-term solutions. The County will discuss with SCDOT the option of adding some of their solutions to our project since they do not currently have enough funding to complete all of them.

Activities since last period: Met with SCDOT on Nov. 23 to finalize items to add to scope.

Activities for next period: Reach out to OET to begin design.

CRANE CREEK NIP

Project 328 | District 04, 07

SCOPE

The scope of this project was determined in Phase 1 (concept phase) and was selected directly from the approved Richland County Neighborhood Master Plan and refined based public and stakeholder input and available funding. The project will be further broken down into two phases. Phase 2 will include (1) new sidewalk and streetscape improvements along Blue Ridge Terrace, Heyward Brockington Road, and Crane Church Road; and (2) streetscape improvements along Monticello Road. Phase 3 will include new sidewalks along Dakota Drive, Seagull Lane, Roberson Street, and Lincolnshire North Drive.

Project Length: 11.13 Mi

District: 04, 07

PM: Rasheed Muwwakkil, Sr.

Design: Cox & Dinkins, Inc.



SCHEDULE

ACTIVITY NAME	2018	2019	2020	2021	2022	2023
Design						
Right of Way					_	
Utilities						
Construction						

COST STATUS

PHASE	*2021 Q1 ESTIMATE	EXPENDED TO DATE
Personnel	\$84,886.07	\$39,540.60
Professional Srvs	\$1,645,297.88	\$910,051.54
Right of Way	\$71,500.00	\$0
Construction	\$4,735,315.94	\$0

PUBLIC STATUS - Design services for both phases 2 and 3 are underway.

Activities since last period: For Dakota Drive, the survey is completed and the OET is working on plans and preliminary layout to determine the best alignment. Secondly, for Seagull Lane, the survey control set and research are almost complete. The ROW data is almost complete. Thirdly, for Roberson Street, the survey control set and research are almost complete. The ROW data is almost complete. Lastly, for Lincolnshire North Drive, the fieldwork is complete and the OET is finalizing the survey. They have started on the preliminary plan set.

Activities for next period: Continue with design. Waiting on SCDOT to approve the Phase II plans.

DECKER\WOODFIELD NIP

Project 326 | District 03, 08, 10

SCOPE

The scope of the proposed neighborhood improvement project was determined in Phase 1 (concept phase) of this project. The project scope was selected directly from the approved Richland County Neighborhood Master Plan and refined based on public and stakeholder input and available funding. The project will be further broken down into two phases. Phase 2 will include design and plan development for Brookfield Sidewalk, Faraway Sidewalk and the Chatsworth Pedestrian Connector. Phase 3 will include Decker Blvd Streetscape improvements including intersection improvements along Decker Blvd.

Project Length: 4.00 Mi

District: 03, 08, 10

PM: Mohammed Al-Tofan

Design: Holt Consulting Co.



SCHEDULE

ACTIVITY NAME	2018	2019	2020	2021	2022	2023
Design						
Design Right of Way	_					
Utilities						
Construction						

COST STATUS

PHASE	*2021 Q1 ESTIMATE	EXPENDED TO DATE
Personnel	\$178,103.35	\$96,334.35
Professional Srvs	\$1,027,869.40	\$708,776.52
Right of Way	\$970,020.00	\$8,520.00
Construction	\$5,824,007.25	\$0

PUBLIC STATUS - Faraway Dr. Sidewalk is ready to begin construction and design of Brookfield\Chatsworth Sidewalk is 96% complete.

Activities since last period: Faraway Dr pre-con is scheduled for Feb. 2nd.

Activities for next period: A pre-con for Faraway Dr. OET to finalize design for Brookfield\Chatsworth.

Issues and resolutions: The Recreation Commission is drafting an agreement to take over future maintenance of the Chatsworth Connector.

SERN NIP

Project 318 | District 11

SCOPE

The Southeast Richland Neighborhood Master Plan includes three projects that are included in the Transportation Penny Program. The three projects are: (1) Multi-use path on Rabbit Run from Garners Park Road to Lower Richland Blvd; (2) Multi-use path on Lower Richland Blvd from Rabbit Run to the High School; (3) Garners Park Road: 2-lane road on new location from US 76/378 (Garners Ferry Road)/Garners Ferry Sports Complex to S-2089 (Rabbit Run), approximately 0.5 miles. A fourth project was included to correct an existing drainage problem with Rabbit Run.

SCDOT PIN: P029379

District: 11

PM: Kim Toney

Design: PDT

Construction: McClam and Associates



SCHEDULE

ACTIVITY NAME	2018	2019	2020	2021	2022	2023
Design						
Right of Way						
Utilities		_				
Construction						

COST STATUS

PHASE	*2021 Q1 ESTIMATE	EXPENDED TO DATE
Personnel	\$300,000.00	\$273,345.89
Professional Srvs	\$952,812.03	\$784,686.59
Right of Way	\$263,856.43	\$263,856.43
Construction	\$3,850,464.80	\$2,950,903.58

PUBLIC STATUS - Construction of the project is approximately 90% complete.

Activities since last period: Lower Richland Blvd. SUP construction is complete.

Activities for next period: Completion of Connector Road SUP, completion of Garners Ferry Rd. median and asphalt work, completion of Lower Richland Blvd. fence railing work.

TRENHOLM ACRES\NEWCASTLE NIP

Project 329 | District 03

SCOPE

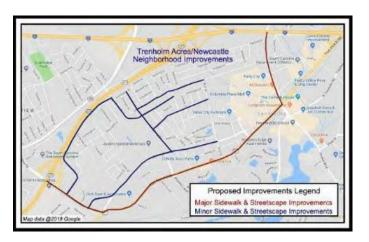
The scope of the proposed neighborhood improvement project(s) will be determined in Phase 1 (concept phase) of this project. Project(s) and scope options will be selected directly from the approved Richland County Neighborhood Master Plan and refined based upon public and stakeholder input and available funding.

Project Length: 8.83 Mi

District: 03

PM: Mohammed Al-Tofan

Design: Chao & Associates



Name	District(s)	Status
1 Claudia Drive Sidewalk (Humphrey Dr to Roof St)	03	Design Phase
2 Humphrey Drive Sidewalk (Shakespeare Rd to Parkingson Dr)	03	Design Phase
3 Nancy Avenue Sidewalk (Humphrey Dr to Roof St)	03	Design Phase
4 Shakespeare Road Sidewalk (Fontaine Rd to Roof St)	03	Design Phase
5 Sprott Street Sidewalk (Humphrey Dr to Hearn Dr)	03	Design Phase
6 Warner Drive Sidewalk (Fontaine Rd to Westmore Dr)	03	Design Phase
7 Westmore Drive Sidewalk (Frontage Rd to Humphrey Dr)	03	Design Phase

SCHEDULE

ACTIVITY NAME	2018	2019	2020	2021	2022	2023
Design						

COST STATUS

PHASE	*2020 Q2 ESTIMATE	EXPENDED TO DATE
Personnel	\$9,893.09	\$2,343.36
Professional Srvs	\$697,000.00	\$109,525.04
Right of Way	\$14,000.00	\$0
Construction	\$4,179,106.91	\$0

PUBLIC STATUS

Activities since last period:

Activities for next period: Finalize and execute a service order for the OET

COLUMBIA MALL GREENWAY

Project 131 | District 03, 08

SCOPE

The proposed project is a greenway which bypasses the congested areas around Columbia Mall, beginning at Trenholm Road North of O'Neil Ct. to Trenholm Road South of Dent Middle School.

Project Length: 1.2 Mi

District: 03, 08

PM: Allison Steele

Design: TBD



SCHEDULE

ACTIVITY NAME	2018	2019	2020	2021	2022	2023
Design						

COST STATUS

PHASE	*2020 Q2 ESTIMATE	EXPENDED TO DATE
Personnel	\$2,864.24	\$0
Professional Srvs	\$100,000.00	\$0
Right of Way	\$25,000.00	\$0
Construction	\$520,591.76	\$0

PUBLIC STATUS – This project is being evaluated to determine what can be accomplished with the funding approved for it.

Activities since last period:

Activities for next period:

CRANE CREEK GREENWAY

Project 133 | District 04

SCOPE

The scope of the proposed Greenway(s) will be determined in Phase 1 (concept phase) of this project and refined based on public and stakeholder input and available funding. Proposed project sections include: 1) Section A: Canal Riverwalk to Monticello Rd; 2) Section B: Canal Riverwalk to Mountain Drive; 3) Section C: Canal Riverwalk to CIU campus. Council has approved changes to this greenway. Only Section B will be constructed and funding from Sections A and C will be transferred to this phase.

Project Length: 0.76 Mi.

District: 04

PM: Mohammed Al-Tofan

Design: Cox & Dinkins, Inc.



SCHEDULE

ACTIVITY NAME	2018	2019	2020	2021	2022	2023
Design						

COST STATUS

PHASE	*2020 Q2 ESTIMATE	EXPENDED TO DATE
Personnel	\$24,629.72	\$270.92
Professional Srvs	\$313,820.51	\$124,583.12
Right of Way	\$176,000.00	\$0
Construction	\$1,760,997.02	\$0

PUBLIC STATUS – Staff is working with the OET to develop a final scope and to address any City concept comments.

Activities since last period: Phase 2 design scope finalization. The City of Columbia provided comments for the scope so it has been updated to address these comments.

Activities for next period: Negotiate a fee with the OET and execute a service order with them.

GILLS CREEK GREENWAY

Project 136 | District 06

SCOPE

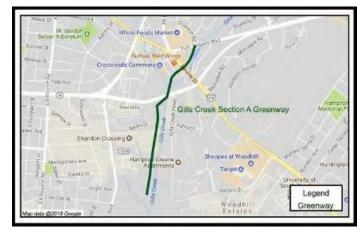
The scope of this project was identified in Phase 1 (concept phase) of this project, and was based on public and stakeholder input, impact studies, and costs. Phase 2 scope includes approximately two thousand five hundred (2,500) linear feet of a greenway and trail with boardwalks and supporting facilities that extend along Gills Creek from S-2205 (Beecliff Drive) to S-407 (Mikell Lane). Phase 3 scope includes approximately two thousand four hundred fifty (2,450) linear feet of a greenway and trail with boardwalks and supporting facilities that extend along Gills Creek from SC 760 (Fort Jackson Boulevard) to S-2205 (Beecliff Drive). Phase 4 includes approximately 2,600' of greenway and boardwalks from S-2205 (Beecliff Drive) down to Timberlane Dr.

Project Length: 1.0 Mi.

District: 06

PM: Jeff McNesby

Design: Holt Consulting Company, LLC



SCHEDULE

ACTIVITY NAME	2018	2019	2020	2021	2022	2023
Design	-					
Right of Way						
Utilities						_
Construction						_

COST STATUS

PHASE	*2021 Q1 ESTIMATE	EXPENDED TO DATE
Personnel	\$77,373.51	\$36,398.43
Professional Srvs	\$1,819,177.27	\$490,982.19
Right of Way	\$0	\$0
Construction	\$4,392,688.96	\$231,527.16

PUBLIC STATUS – Phase 2 design is 70% complete, and Phase 3 design is 70%.

Activities since last period: A site visit was held on January 27th with the OET and the City to determine a final layout for the greenway.

Activities for next period: OET to finalize design. OET to analyze the use of an existing portion of Timberlane Dr. as part of the pathway. The majority of roads on this portion of road were bought out after the 2015 flood.

POLO RD\WINDSOR LAKE GREENWAY

Project 140 | District 08

SCOPE

The scope of the proposed Greenway(s) will be a new 4,000 LF greenway from Windsor Lake Boulevard to the intersection of Alpine Road and Polo Road.

Project Length: 0.76 Mi.

District: 08

PM: Ali Eliadorani

Design: TBD



SCHEDULE

ACTIVITY NAME	2018	2019	2020	2021	2022	2023
Design						

COST STATUS

PHASE	*2020 Q2 ESTIMATE	EXPENDED TO DATE
Personnel	\$4,596.64	\$0
Professional Srvs	\$196,308.96	\$0
Right of Way	\$35,000.00	\$0
Construction	\$371,052.40	\$0

PUBLIC STATUS

Council held a Greenway Work Session on July 23, 2019 regarding reallocation of funds within the Greenway Program. Council has approved changes at all three readings. This project did not have changes to the scope; however, Council did approve to not proceed with the Dutchman Blvd. and the Old Leesburg Greenways so their funding will be added to this project.

Activities since last period: Greenway Information Meeting was held on March 11, 2020

Activities for next period: Assign the project to an OET

SMITH\ROCKY BRANCH GREENWAY

Project 143 | District 04

SCOPE

The scope of the proposed Greenway(s) will be determined in Phase 1 (concept phase) of this project and refined based on public and stakeholder input and available funding. Proposed project sections include: 1) Section A: Northern Three Rivers to Clement Road; 2) Section B: Clement Road to Colonial Drive; 3) Section C: Granby Park to Gervais Street. Council held a Greenway Work Session on July 23, 2019 regarding reallocation of funds within the Greenway Program.

Council has approved changes at all three readings. Only Section C will be constructed and funding from Sections A and B will be transferred to this phase.

Project Length: 1.70 Mi.

District: 04

PM: Rasheed Muwwakkil, Sr.

Design: Holt Consulting, Inc.



SCHEDULE

ACTIVITY NAME	2018	2019	2020	2021	2022	2023
Design						

COST STATUS

PHASE	*2020 Q2 ESTIMATE	EXPENDED TO DATE
Personnel	\$33,031.85	\$0
Professional Srvs	\$630,844.57	\$139,691.80
Right of Way	\$320,000.00	\$0
Construction	\$1,815,997.15	\$0

PUBLIC STATUS – OET has begun the complete design for this project.

Activities since last period: The OET has held meetings with all stakeholders including the City, Vulcan, NS and CSX. They have also performed a site visit with their surveyor, environmental specialist to review the alignment. Rights-of-Entry and insurance for railroad survey work is in place and field surveying has begun.

Activities for next period: Finalize survey work.

THREE RIVERS GREENWAY

Project 144 | District 05

SCOPE

The proposed Three Rivers Greenway Extension Ph. 1 project incorporates an 8-foot-wide concrete trail that undulates from I-26 along the Saluda River, and continues past Riverbanks Zoo to the confluence of the Saluda and Broad Rivers. Features of the greenway will include boardwalks, a maintenance building, security lighting, renovated boat ramp, parking lot, environmentally friendly public restrooms, signage and information kiosks.

Project Length: 3.2 Mi.

District: 05

PM: Kim Toney

Design: Ken Simmons

Construction: AOS Specialty



SCHEDULE

ACTIVITY NAME	2015	2016	2017	2018	2019	2020
Design	-		-			
Right of Way						
Utilities						
Construction			_			

COST STATUS

PHASE	*2021 Q1 ESTIMATE	EXPENDED TO DATE
Personnel	\$746,120.11	\$575,503.17
Professional Srvs	\$99,194.00	\$89,699.66
Right of Way	\$192,040.00	\$50,340.00
Construction	\$6,864,887.89	\$6,541,210.88

PUBLIC STATUS - Construction of the project is approximately 95% complete. The project has been broken into two phases, Phase 1A is the completed portion from I-26 to the railroad scoured area, and Phase 1B is from the railroad scoured area to the Boyd Island Connector.

Activities since last period: Council approved annexation of 2 properties into the City in order for City to maintain. The City zoning commission voted yes during the first and second readings, and third reading will be 2/2/21.

Activities for next period: Finalize as-builts, execute IGA, and turn Ph. 1A over to the City. Begin construction of Ph. 1B.

Issues and resolutions: The Phase 1B Boyd Island Connection has encountered a delay due to the high water levels of the Saluda River and cannot install the cofferdam. It is estimated that this work will begin when the river water levels recede in <u>late Spring</u> and early Summer. The estimated completion date is September 30, 2021.

ALPINE RD. SIDEWALK (TWO NOTCH RD TO PERCIVAL RD)

Project 146 | District 03, 08, 10

SCOPE

Scope includes resurfacing of Alpine Rd from Two Notch Rd to Percival Rd and a sidewalk will be constructed on one side. Project includes SCDOT resurfacing funds.

Project Length: 2.4 Mi.

District: 03, 08, 10

PM: Rasheed Muwwakkil, Sr.

Design: Mead & Hunt



SCHEDULE

ACTIVITY NAME	2016	2017	2018	2019	2020	2021
Design						
Design Right of Way						
Utilities						
Construction						

COST STATUS

PHASE	*2020 Q2 ESTIMATE	EXPENDED TO DATE
Personnel	\$39,547.64	\$50,497.55
Professional Srvs	\$620,000.00	\$307,716.52
Right of Way	\$29,176.80	\$59,100.00
Construction	\$4,604,864.33	\$181,298.77

^{*} Note: Funding includes \$803K in Federal Resurfacing funds and a \$180K Federal TAP Grant. Note: Referendum amount includes Sidewalk and Bikeway project funds.

PUBLIC STATUS - The County is in the process of putting the necessary documents together to prepare the project for advertisement. The final design has been approved, and signed\sealed plans have been received by the County.

Activities since last period: OET has submitted plans for MS4 approval.

Activities for next period: Once the land disturbance permit is obtained this project will be advertised.

HARRISON RD. SIDEWALK Package S12(TWO NOTCH RD TO FOREST DR)

Project 164 | District 03

SCOPE

Project consists of a 5 ft. wide sidewalk on one side of Harrison Road from Two Notch Road to Forest Drive.

Project Length: 1.2 Mi.

District: 03

PM: Rasheed Muwwakkil, Sr.

Design: Mead & Hunt

Construction: AOS Specialty



SCHEDULE

ACTIVITY NAME	2016	2017	2018	2019	2020	2021
Design						
Right of Way						
Utilities						
Construction						

COST STATUS

PHASE	*2021 Q1 ESTIMATE	EXPENDED TO DATE
Personnel	\$90,000.00	\$83,102.28
Professional Srvs	\$270,000.00	\$247,937.53
Right of Way	\$96,240.00	\$92,165.00
Construction	\$1,739,477.95	\$1,704,124.01

PUBLIC STATUS – The construction is approximately 99% complete.

Activities since last period: The Contractor has completed the construction of the Concrete Sidewalk, Concrete Curb & Gutter and Concrete Driveway. They also completed the installation of Smooth Pipe, Drop Inlets, Catch Basins and Junction Boxes. This project is substantially complete. Richland County, the contractor and SCDOT conducted the final inspection. The contractor is currently working on correcting the punch list items.

Activities for next period: Contractor to submit closeout documents and final pay app.

Issues and resolutions: Richland County is waiting on a decision from SCDOT on two of the punch list items due to decisions made by the SCDOT Pre-construction that classified the project to meet existing conditions.

PERCIVAL RD. SIDEWALK (FOREST DR TO DECKER BLVD)

Project 178 | District 06, 08, 10

SCOPE

Project consists of a 5 ft. wide concrete sidewalk on one side along Percival Road from Forest Drive to Decker Boulevard.

Project Length: 1.5 Mi.

District: 06, 08, 10

PM: Mohammed Al-Tofan

Design: Holt Consulting



SCHEDULE

ACTIVITY NAME	2016	2017	2018	2019	2020	2021
Design						
Right of Way			'			
Utilities						
Construction						

COST STATUS

PHASE	*2021 Q1 ESTIMATE	EXPENDED TO DATE		
Personnel	\$170,000.00	\$152,680.44	*	Note: Funding for this project includes \$2.5M in CTC funds.
Professional Srvs	\$344,353.20	\$237,419.20		
Right of Way	\$7,140.00	\$1,350.00		
Construction	\$2,076,995.18	\$0		

PUBLIC STATUS - 70% Complete Final Right-of-Way plans have been prepared. Staff now has a ROW Manager available through staff augmentation to finalize any outstanding ROW issues for this project.

Activities since last period: OET is still working to finalize construction plans.

Activities for next period: OET to finalize plans and receive SCDOT approval.

Issues and resolutions: Any remaining utility coordination will need to be finalized before the project is advertised.

POLO RD. SIDEWALK Package S13 (MALLET HILL RD TO ALPINE RD)

Project 180 | District 08, 09, 10

SCOPE

Project consists of a shared-use path along the north side of Polo Rd. from Alpine Rd. to Mallet Hill Rd.

Project Length: 1.7 Mi.

District: 08, 09, 10

PM: Mohammed Al-Tofan

Design: Mead & Hunt

Construction: Palmetto Sitework



SCHEDULE

ACTIVITY NAME	2016	2017	2018	2019	2020	2021
Design						
Right of Way		_				
Utilities						
Construction					_	

COST STATUS

PHASE	*2021 Q1 ESTIMATE	EXPENDED TO DATE
Personnel	\$150,000.00	\$137,713.26
Professional Srvs	\$235,000.00	\$202,235.87
Right of Way	\$251,690.00	\$186,844.07
Construction	\$1,919,781.50	\$1,407,348.79

PUBLIC STATUS - Construction is 87% complete and ahead of schedule.

Activities since last period: Sidewalk installation, grading the slopes and ditches, backfilling between the curb and sidewalk.

Activities for next period: Finalize construction and prepare for final walkthrough.

SIDEWALK PACKAGE S-10 CLEMSON RD. PH. 1 SIDEWALK

Project 769 | District 09, 10

SCOPE

Project scope includes the design and construction of 5-foot concrete sidewalks along the following road: Clemson Road Phase 1 (Frontage Rd to Percival).

Project Length: 0.41 Mi.

District: 09, 10

PM: Rasheed Muwwakkil, Sr.

Design: PDT



SCHEDULE

ACTIVITY NAME	2018	2019	2020	2021	2022	2023
Construction						

COST STATUS

PHASE	*2021 Q1 ESTIMATE	EXPENDED TO DATE
Personnel	\$11,310.12	\$3,223.31
Professional Srvs	\$36,593.20	\$22,281.80
Right of Way	\$2,859.18	\$0
Construction	\$341,293.24	\$18,310.37

PUBLIC STATUS - The lower bidder from the first advertisement did not submit all required paperwork so the project had to be re-advertised.

Activities since last period: The project was re-advertised and the second bid opening will be held February 15th.

Activities for next period: Submit to Committee to award to new lowest, responsive, responsible bidder.

SIDEWALK PROGRAM

Project 41

SCOPE

Scope includes the planning, design and construction of sidewalks in Richland County as identified in the 2012 Transportation Sales Tax Referendum.

1 Alpine Rd Sidewalk (Two Notch Rd to Percival Rd)	3, 8, 10	2021 Construction
2 Leesburg Rd. Sidewalk (Garners Ferry Rd to Semmes Rd)	11	2021 Construction
3 Percival Rd Sidewalk (Forest Dr to Decker Blvd)	6	2021 Construction
4 Polo Rd Sidewalk (Mallet Hill Rd to Alpine Rd)	8, 9, 10	Under Construction
5 Clemson Rd Sidewalk (Two Notch Rd to Percival Rd)	9, 10	Advertised
6 Harrison Rd Sidewalk (Two Notch Rd to Forest Dr)	3	Under Construction
7 Clemson Rd Sidewalk (Longtown Rd to Two Notch Rd)	7, 8, 9	Project Complete
8 Atlas Rd Sidewalk (Fountain Lake Way to Garners Ferry Rd)	11	Construct with Widening
9 Prospect Rd Sidewalk (Wilmot Ave to Yale St)	5	Deferred by Council based on public input
10 Shandon St Sidewalk (Rosewood Dr to Heyward St)	5	Deferred by Council based on public input
11 Shandon St Sidewalk (Wilmot Ave to Wheat St)	5	Deferred by Council based on public input
12 Bluff Rd Sidewalk (Rosewood Dr to Beltline Blvd)	10	In Design. Construct with Widening.
13 Broad River Rd Sidewalk (Royal Tower Rd to Woodrow St)	1	In Design. Construct with Widening.
14 Lower Richland Sidewalk (Rabbit Run Rd to Garners Ferry Rd)	11	In Design. Construct with Widening.
15 Polo Rd Sidewalk (Two Notch Rd to Mallet Hill Rd)	8, 9, 10	In Design. Construct with Widening.
16 Sunset Dr Sidewalk (Elmhurst Rd to River Dr)	4	Design underway. 2021 Construction.
17 Magnolia St Sidewalk (Two Notch Rd to Pinehurst Rd)	3	Project Complete
18 School House Rd Sidewalk (Two Notch Rd to Ervin St)	3	Project Complete
19 Koon Rd Sidewalk (Malinda Rd to Farmview St)	3	Project Complete
20 Assembly St Sidewalk (Whaley St to Beltline Blvd)	5, 10	Planning (pending approval)
21 Broad River Rd Sidewalk (Harbison Blvd to Bush River Rd)	2, 4, 5	Planning (pending approval)
22 Broad River/LMB Sidewalk (I-26 to Harbison Blvd)	2	Planning (pending approval)
23 Fort Jackson Blvd Sidewalk (Wildcat Rd to I-77)	6	Planning (pending approval)
24 Huger St Sidewalk (Blossom St to Gervais St)	5	Planning (pending approval)
25 Two Notch Rd Sidewalk (Alpine Rd to Spears Creek Church)	3, 7, 8, 9	Planning (pending approval)
26 Blossom St. Sidewalk (Williams St to Huger St)	5	Project Complete
27 Blythewood Rd Sidewalk (I-77 to Main St)	2	Project Complete
28 Bratton St Sidewalk (King St to Maple St)	5	Project Complete
29 Broad River Rd Sidewalk (Greystone Blvd to Broad River	4, 5	Project Complete
30 Calhoun St Sidewalk (Gadsden St to Wayne St)	4	Project Complete
31 Colonial Dr Sidewalk (Harden St to Academy St)	4	Project Complete
32 Columbiana Dr Sidewalk (Lex. Co. Line to Lake Murray Blvd)	2	Project Complete
33 Franklin St Sidewalk (Sumter St. to Bull St)	4	Project Complete
34 Gervais St. Sidewalk (Gist St. to 450' w Gist)	5	Project Complete
35 Gervais St. Sidewalk (Gist St. to Huger St.)	5	Project Complete
36 Grand St Sidewalk (Shealy St to Hydrick St)	4	Project Complete
37 Jefferson St Sidewalk (Sumter St. to Bull St)	4	Project Complete

38 Laurel St Sidewalk (Gadsden St to Pulaski St)	4, 5	Project Complete
Name	District (s)	Status
39 Lincoln St Sidewalk (Heyward St to Whaley St)	5	Project Complete
40 Lyon St Sidewalk (Gervais St. to Washington St)	5	Project Complete
41 Maple St Sidewalk (Kirby St to Gervais St)	6	Project Complete
42 Mildred Ave Sidewalk (Westwood Ave to Duke Ave)	4	Project Complete
43 Pelham Dr Sidewalk (Gills Creek Pkwy to Garners Ferry Rd)	6	Project Complete
44 Pinehurst Rd Sidewalk (Harrison Rd to Forest Dr)	3	Project Complete
45 Royster St Sidewalk (Capers Avenue))	10	Project Complete
46 Senate St Sidewalk (Gladden St to King St)	5, 6	Project Complete
47 Superior St Sidewalk (Marion Street)	5,10	Project Complete
48 Tryon St Sidewalk (Catawba Ave to Heyward St)	5	Project Complete
49 Veterans Rd Sidewalk (Garners Ferry Rd to Wormwood Dr)	11	Project Complete
50 Veterans Rd Sidewalk (Coachmaker Rd to Coatsdale Rd)	6, 11	Project Complete
51 Wayne St Sidewalk (Calhoun St to Laurel St)	4, 5	Project Complete
52 Wildwood Ave Sidewalk (Monticello Rd to Ridgewood Ave)	4	Project Complete
53 Wiley St Sidewalk (Superior St to Edisto Ave)	10	Project Complete
54 Windover St Sidewalk (Two Notch Rd to Belvedere Dr)	3	Project Complete
55 Broad River Rd Sidewalk (Lake Murray Blvd to Western Ln)	1	Unfunded in Referendum
56 Park St Sidewalk (Gervais St to Senate St)	5	Assigned to City

Issues and resolutions:

On August 1, 2019, County Council approved continuing project development, including construction, of all except for six sidewalks (currently with status of "Planning") within the Sidewalk Category. After construction begins on all other sidewalks, County will need to determine remaining available funding within the Sidewalk Category and make decisions regarding the remaining six.

SUNSET DR. SIDEWALK (ELMHURST RD TO RIVER DR)

Project 187 | District 04

SCOPE

Project consists of a 5 ft. wide sidewalk along the north side of Sunset Dr. from River Dr. to Elmhurst Rd.

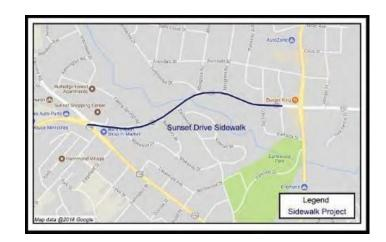
SCDOT PIN: P029406

Project Length: 0.75 Mi.

District: 04

PM: Jeff McNesby

Design: Mead & Hunt



SCHEDULE

ACTIVITY NAME	2017	2018	2019	2020	2021	2022
Design						
Right of Way						
Utilities						
Construction					_	

COST STATUS

PHASE	*2020 Q2 ESTIMATE	EXPENDED TO DATE
Personnel	\$34,721.10	\$36,314.35
Professional Srvs	\$346,155.83	\$366,324.52
Right of Way	\$82,613.00	\$23,580.00
Construction	\$1,965,510.35	\$102,464.46

PUBLIC STATUS

Right-of-Way acquisition services are nearly complete. 95% Construction Plans were submitted to SCDOT on May 24, 2019. Awaiting SCDOT District Maintenance response regarding sanitary sewer outfall relocation.

Activities since last period:

Activities for next period: Get with OET to address remaining issues with sewer and drainage

Issues and resolutions: Catch basin cover SCDOT approval, sewer outfall, ROW finalizations

BIKEWAY PROGRAM - ROAD DIETS

Project 785 | District 02, 04, 05

SCOPE

Road Diets are projects where a four-lane road is restriped to create a two-lane road with a center turn lane; and sharrows, where vehicle and bike traffic share the road when there is not enough room for a bike lane. Originally, this project had six identified roads, but two were removed due to safety concerns and coordination with USC's bikeway planning program.

1 Calhoun St Bikeways (Wayne St to Harden St)	04	Deferred at 3/19/2019 Council Meeting
2 Columbiana Dr Bikeways (Lake Murray Blvd to Lexington County Line)	02	Removed from Program due to SCDOT design restrictions
3 Hampton St Bikeways (Pickens St to Harden St)	04	Deferred at 3/19/2019 Council Meeting
4 Pendleton St Bikeways (Lincoln St to Marion St)	04, 05	Funding provided to USC
5 Pickens St Bikeways (Washington St to Rosewood Dr)	04, 05	
6 Pickens St/Washington St/Wayne St Bikeways (Hampton St (west) to Hampton St (east))	04, 05	

BIKEWAY PROGRAM - RESTRIPING

Project 787 | District 02, 03, 04, 05, 06, 07, 08, 10, 11

Name	Comments
1 Alpine Rd Bike Lanes (Two Notch Rd to Percival Rd)	Included in project 146- Alpine Rd. Sidewalk
2 Beltline Blvd Bikeways (Forest Dr to Valley Rd)	Removed from program by SCDOT due to design restrictions.
3 Beltline Blvd Bikeways (Rosewood Dr to Devine St)	Combine with future SCDOT Resurfacing Project. SCDOT to construct.
4 Beltline Blvd/Colonial Dr/Farrow Rd Bikeways (Harden St to Academy St)	Removed from program by SCDOT due to design restrictions.
5 Beltline Blvd/Devine St Bikeways (Rosewood Dr to	Combine with future SCDOT Resurfacing Project. SCDOT to
Chateau Dr)	construct.
6 Blossom St Bikeways (Assembly St to Sumter St)	Removed from program by SCDOT due to design restrictions.
7 Blossom St Bikeways (Huger St to Assembly St)	SCDOT to replace Blossom St. bridge over RR. SCDOT to construct.
8 Blythewood Rd Bikeways (Winnsboro Rd to Main St)	A segment is included as a part of project 273- Blythewood Rd. Widening
9 Broad River Rd Bikeways (Bush River Rd to Greystone	Removed from program by SCDOT due to design restrictions.
Blvd)	
10 Broad River Rd Bike Lanes (Greystone Blvd to Broad	Removed from program by SCDOT due to design restrictions.
River Bridge)	_
11 Bull St Bikeways (Elmwood Ave to Victoria St)	Removed from program by SCDOT due to design restrictions.
12 Clemson Rd Bikeways (Brook Hollow Dr to Summit Pky)	Combine with future SCDOT Resurfacing Project. SCDOT to construct.
13 Clemson Rd Bikeways (Longtown Rd to Brook Hollow	Combine with future SCDOT Resurfacing Project. SCDOT to
Dr)	construct.
14 College St Bikeways (Lincoln St to Sumter St)	Funding provided to USC
15 Decker Blvd/Parklane Rd/Two Notch Rd Bikeways (Two Notch Rd to Percival Rd)	Removed from program by SCDOT due to design restrictions
16 Garners Ferry Rd Bikeways (Rosewood Dr to True St)	Removed from program by SCDOT due to design restrictions.
17 Huger St Bikeways (Blossom St to Gervais St)	Removed from program by SCDOT due to design restrictions.
18 Leesburg Rd Bikeways (Garners Ferry Rd to Semmes Rd)	SCDOT widening with bike lanes from Fairmont to Semmes.
19 Lincoln St Bikeways (Blossom St to Lady St)	Removed from program by SCDOT due to design restrictions.
20 Main St Bikeways (Pendleton St to Whaley St)	Funding provided to USC
21 Oneil Ct Bikeways (Decker Blvd to Parklane Rd)	Completed by SCDOT.
22 Rosewood Dr Bikeways (Bluff Rd to Garners Ferry Rd)	Removed from program by SCDOT due to design restrictions.
23 Shop Rd Bikeways (Beltline Blvd to Pineview Dr)	Removed from program by SCDOT due to design restrictions.
24 Sumter St Bikeways (Washington St to Senate St)	Removed from program by SCDOT due to design restrictions.
25 Whaley St Bike Lanes (Lincoln St to Pickens St) 26 Wheat St Bikeways (Harden St to King St)	Restripe from Main to Pickens.
25 Wheat St Bineways (Hardell St to King St)	Removed from program by SCDOT due to design restrictions

BIKEWAY PROGRAM – SHARED USE PATHS

Project 786 | District 02, 03, 04, 05, 07, 08, 09, 10

SCOPE

Shared Use Paths are paths over 5 feet wide used for bicyclists and pedestrians. Eight projects were identified in the 2012 Referendum. In 2019, Council voted to remove SUPs from future projects, so these projects listed below will focus on bikeway installation.

<u>Project</u>	<u>t</u>	<u>District</u>	<u>Status</u>
1.	Assembly St Bikeways (Blossom to Rosewood)	10	Concept Report Prepared
2.	Assembly St Bikeways (Blossom to Rosewood)	05, 10	Concept Report Prepared
3.	Broad River Rd. Bikeways (Harbison to Bush River)	02, 04, 05	Planning Phase
4.	Broad River\Lake Murray Blvd (I-26 to Harbison)	02	Planning Phase
5.	Clemson Rd Bikeways (Summit Pkwy to Percival)	08, 09, 10	Portion incl. in Clemson Widening
6.	Colonial Dr. Bikeways (Bull to Slighs)	04	Planning Phase
7.	Dutchman Blvd Bikeways (Broad River to Lake Murray)	02	Rem. Due to Development
8.	Polo Rd. Bikeways (Two Notch to 640' S. of Mallet Hill)	08, 09, 10	Incl. in Polo Rd. Widening
9.	Two Notch Rd Bikeways (Alpine to Spears Creek Church) 03, 07, 08, 09	Planning Phase

PEDESTRIAN IMPROVEMENT PROJECTS - Project 767

SCOPE

The following improvements are proposed to be made to these intersections: (1) Installation of ADA compliant handicap ramps where none currently exist and replacement of existing handicap ramps which are in a state of disrepair and/or do not meet standards; (2) Installation of pedestrian signal appurtenances with push buttons; (3) Installation or replacement of detectable warning surfaces; and (4) Installation or replacement of crosswalks.

PM: Kim Toney

Design: Mead & Hunt

Construction: AOS Specialty



Name	District(s)	Status
1 Assembly St and Calhoun St Pedestrian Improvements	04	Construction Complete
2 Assembly St and Gervais St Pedestrian Improvements	04, 05	Construction Complete
3 Assembly St and Laurel St Pedestrian Improvements	04	Construction Complete
4 Assembly St and Washington St Pedestrian Improvements	04, 05	Construction Complete
5 Blossom St and Saluda Ave Pedestrian Improvements	05	Construction Complete
6 Elmwood Ave and Park St Pedestrian Improvements	04	Construction Complete
7 Main St and Calhoun St Pedestrian Improvements	04	Construction Complete
8 Rosewood Dr and Beltline Blvd Pedestrian Improvements	05, 06	Construction Complete
9 Rosewood Dr and Harden St Pedestrian Improvements	05	Construction Complete
10 Rosewood Dr and Holly St Pedestrian Improvements	05	Construction Complete
11 Rosewood Dr and Marion St Pedestrian Improvements	05, 10	Construction Complete
12 Rosewood Dr and Ott Rd Pedestrian Improvements	05	Construction Complete
13 Rosewood Dr and Pickens St Pedestrian Improvements	05, 10	Construction Complete
14 Two Notch Rd and Brickyard Rd Pedestrian Improvements	08, 09	Construction Complete
15 Two Notch Rd and Maingate Dr/Windsor Lake Blvd Pedestrian Improvements	03	Construction Complete
16 Two Notch Rd and Sparkleberry Ln Pedestrian Improvements	09	Construction Complete

COST STATUS

PHASE	*2020 Q2 ESTIMATE	EXPENDED TO DATE
Personnel	\$57,655.76	\$30,860.24
Professional Srvs	\$38,282.87	\$28,282.87
Construction	\$1,040,141.43	\$521,943.25

PUBLIC STATUS – Final inspection complete. Project to be closed out.

DIRT ROAD PAVING PACKAGE "J" - Project 771

SCOPE

The work consists of complete sitework and traffic control including, but not limited to: clearing and grubbing, demolition, unclassified excavation, borrow excavation, sub-base, earth base and aggregate base courses, hot mix asphalt, pavement markings, signage, storm drainage piping and structures, grassing and erosion control measures located within Richland County.

Project Length: 0.81 Mi

District: 01, 03, 05, 10

PM: Jeff McNesby

Construction: Cherokee, Inc.



Name	District(s)	Status
1 Ehrlich St	10	Construction Complete
2 Hall St	03	Construction Complete
3 Haven Cir	01	Construction Complete
4 Mrs Mack's Rd	01	Construction Complete
5 Summer Haven Dr	01	Construction Complete
6 Youngs Chapel Church Rd	05	Construction Complete

COST STATUS

PHASE	*2020 Q4 ESTIMATE	EXPENDED TO DATE
Personnel	\$2,750.00	\$1,959.94
Util\Const.	\$874,197.57	\$765,163.16

PUBLIC STATUS – All roads substantially complete.

Activities since last period: Punchlist items completed.

Activities for next period: Contractor to submit closeout documents

DIRT ROAD PAVING PACKAGE "K" - Project 788

SCOPE

The work consists of complete sitework and traffic control including, but not limited to: clearing and grubbing, demolition, unclassified excavation, borrow excavation, sub-base, earth base and aggregate base courses, hot mix asphalt, pavement markings, signage, storm drainage piping and structures, grassing and erosion control measures located within Richland County.

Project Length: 0.952 Mi

District: 10, 11

PM: Jeff McNesby



Name	District	Status
1 Robert James Rd	10	Ready for advertisement
2 Rocky Rd	11	Ready for advertisement
3 Barkley Rd	11	Ready for advertisement
4 South Dr	10	Ready for advertisement

PUBLIC STATUS – Construction plans were advertised and bid opening was held on November 16, 2020.

Activities since last period: Pre-con has been scheduled for Feb. 9th.

Activities for next period: Contractor to begin construction.

DIRT ROAD PAVING PROJECTS YEARS 1 & 2 - Project 331

SCOPE

The work consists of complete sitework and traffic control including, but not limited to: clearing and grubbing, demolition, unclassified excavation, borrow excavation, sub-base, earth base and aggregate base courses, hot mix asphalt, pavement markings, signage, storm drainage piping and structures, grassing and erosion control measures located within Richland County.

Project Length: 8.47 Mi **District:** 01, 02, 07, 08, 09, 10, 11

PM: Jeff McNesby **Design:** TBD

Road	District	Road	District
 Ashbury St 	07	13. Ollie Daily Rd	01
Country Place Ln	10	14. Ravenbrook Rd	10
3. Dry Branch Way	10	15. Robert McKenzie Rd	10
4. Entzminger Rd	02	16. Rockerfella Ln	07
5. Goodwin Way	10	17. Sandhill Estates Rd	10
6. Grant Rd	11	18. Sassafras Rd	07
7. Jackson Rd	10	19. Smith Myers Rd	10
8. Ken Webber Rd	01	20. Smithcreek Rd	10
9. Lacaya Rd	02	21. South Scott Rd	10
10. Larger St	07	22. Spring Creek Rd	10
11. Nathan Ridge Ln	10	23. Taylor Arch Rd	10
12. Old Palmetto Cir	10	24. Twin Ponds Rd	02
		25. Sara Matthews Rd	07

PUBLIC STATUS – Design is 70% complete. Consent\denial comments received from property owners along 21 roads

Activities since last period: Staff has reviewed remaining roads for ROW and has forwarded a list to Public Works to verify and to obtain ROW as needed.

Activities for next period: Staff is working with the current OETs to finalize design on Ken Webber, Larger, Nathan Ridge, Ollie Daily, Ravenbrook and Sara Matthews.

DIRT ROAD PAVING PROJECTS YEARS 3 & 4 - Project 417

SCOPE

The work consists of complete sitework and traffic control including, but not limited to: clearing and grubbing, demolition, unclassified excavation, borrow excavation, sub-base, earth base and aggregate base courses, hot mix asphalt, pavement markings, signage, storm drainage piping and structures, grassing and erosion control measures located within Richland County.

Project Length: 10.72 Mi **District:** 01, 02, 07, 08, 09, 10, 11

PM: Jeff McNesby Design: TBD

Road	District	Road	District
 Bow String Rd 	09	12. Pilgrim Church Rd	07
2. Cornell Adams Run	11	13. Rosa Dowdy Ln	10
3. Davis Smith Rd	07	14. Sam Dubard Rd	07
4. Dogwood Shores Ln	11	15. Sandy St	09
5. Faust St	03	16. Snow Rd	07
6. Governor Pond Rd	07	17. Stone House Rd	01
7. H L Clarkson Rd	10	18. Tall Oaks Dr	01
8. High Valley Trl	07	19. Vallenga Rd	09
9. Lake Dogwood Cir S	11	20. Wessinger Ln	07
Maggie Hipp Rd	02	21. Wider Rd	11
11. Melton Rd	09	22. Wilson McCoy Rd	10

PUBLIC STATUS – Council directed staff to relaunch projects. Design is 70% complete.

Activities since last period: OET has begun to finalize design on roads were ROW has been obtained.

Activities for next period: OET to finalize designs for Bow String, Cornell Adams, Dogwood Shores, Lake Dogwood, and Vallenga

RESURFACING PACKAGE "P" - Project 765

SCOPE

Scope includes concrete pavement patching, cleaning and resealing of joints, and routing, cleaning and sealing of random cracks in pavements of approximately 3.05 miles of roadway (24 roads) and the milling, full depth patching, and/or resurfacing of approximately 9.42 miles of asphalt roadway (57 roads).

Project Length: 12.47 Mi

District: 01, 02, 07, 08, 09, 10, 11

PM: Rasheed Muwwakkil, Sr.

Construction: Palmetto Corp. of Conway



Name	District(s)	Status	Name	District(s)	Status	Name	District(s)	Status
1 W Ashford Court	01	Complete	28 Arborland Court	02	Complete	55 Grayside Road	01	Complete
2 Billsdale Court	01	Complete	29 Ashleys Place	11	Complete	56 Grey Oak Lane	02	Complete
3 Billsdale Road	01	Complete	30 Azalea Circle	02	Complete	57 Greys Court	11	Complete
4 Bradford Lane	09	Complete	31 Ballentine Point Rd	01	Complete	58 Hawks Ridge Lane	01	Complete
5 Chadford Road	01	Complete	32 Battery Road	01	Complete	59 Jadetree Court	11	Complete
6 Crossthorn Road	01	Complete	33 Bedford Way	11	Complete	60 Key Road	10	Complete
7 Dowgate Hill Court	08	Complete	34 Bent Oak Court	07	Complete	61 Kristyben Court	01	Complete
8 Falmouth Rise Road	08	Complete	35 Berkeley Forest Ct	11	Complete	62 Lely Court	01	Complete
9 Hampstead Court	08	Complete	36 Birchbark Court	08	Complete	63 Maid Lynn Court	01	Complete
10 Ixworth Green	08	Complete	37 Blackburn Road	01	Complete	64 North Palace Court	02	Complete
11 Lambeth Walk	08	Complete	38 Blue Bird Trail	01	Complete	65 Oak Knoll Drive	02	Complete
12 Lyne Cove Court	01	Complete	39 Bonbon Lane	07	Complete	66 Oakleaf Circle	02	Complete
13 Newgate End	08	Complete	40 Boulters Lock Road	01	Complete	67 Old Garners Ferry	11	Complete
14 Oak Hampton Road	01	Complete	41 Bronlow Drive	01	Complete	68 Old Tree Court	02	Complete
15 Polo Ridge Circle	08, 09	Complete	42 Brook Hollow Drive	08	Complete	69 Padgett Woods Blvd	11	Complete
16 Rainsborough Way	08	Complete	43 Carolee Court	01	Complete	70 Penningail Court	01	Complete
17 Ramsbury Court	01	Complete	44 Cavendish Court	01	Complete	71 Raintree Drive	01	Complete
18 South Brick Road	08	Complete	45 Clouser Drive	01	Complete	72 Ramblewood Drive	11	Complete
19 Trinity Three Circle	01	Complete	46 Craven Arms Court	01	Complete	73 Regents Court	11	Complete
20 Trinity Three Court	01	Complete	47 Evelyn Court	02	Complete	74 Ridgetop Court	09	Complete
21 Trinity Three Road	01	Complete	48 Exton Shore Drive	11	Complete	75 Riverwalk Court	02	Complete
22 Upton Grey Court	01	Complete	49 Falbrook Court	01	Complete	76 Southhampton Dr	01	Complete
23 Upton Grey Road	01	Complete	50 Fincastle Avenue	10	Complete	77 Spring Hope Road	10	Complete
24 Wells Garden Court	01	Complete	51 Garland Street	10	Complete	78 Sugar Pine Court	09	Complete
25 Westport Drive	09	Complete	52 Gidding Court	01	Complete	79 Sutton Way	01	Complete
26 Anna B Lane	01	Complete	53 Gowham Court	01	Complete	80 Warly Court	07	Complete
27 Arborgate Court	02	Complete	54 Grantham Circle	01	Complete	81 Wheatstone	08	Complete

COST STATUS

PHASE	*2020 Q2 ESTIMATE	EXPENDED TO DATE	PUBLIC STATUS – The project is substantially completed. All roads have been inspected.
Personnel Util\Const.	\$380,000.00 \$3,477,238.39	\$73,284.88 \$3,048,300.54	

Activities since last period: The contractor has submitted the proper closeout documents.

Activities for next period: Closeout the project.

RESURFACING PACKAGE "Q" - Project 770

SCOPE

Milling, full depth patching, and/or resurfacing of approximately 16.74 miles of roadway located within Richland County.

Project Length: 16.74 Mi

District: 02, 03, 07, 08, 09, 10, 11

PM: Rasheed Muwwakkil, Sr.

Construction: Palmetto Corp. of Conway



Name	District	Status	Name	District	Status	Name	District	Status
1 Almeda Drive	08	Complete	19 Hillvale Court	07	Complete	37 S Brighton Road	10	Complete
2 Ashley Brook Court	80	Complete	20 Hillvale Drive	07	Complete	38 Savannah Drive	07	Complete
3 Ashley Crest Drive	07	Complete	21 Holly Ridge Court	07	Complete	39 Shallow Brook Drive	09	Complete
4 Athena Drive	08	Complete	22 Holly Ridge Lane	07	Complete	40 Shallow Pond Road	08	Complete
5 Bombing Range Road	09	Package R	23 Humble Drive	08	Complete	41 Siegfried Lane	09	Complete
6 Bradbury Drive	07	Complete	24 Huntcliff Court	09	Complete	42 Sommerset Drive	08	Complete
7 Brickingham Way	80	Complete	25 Longtown Road W	07, 09	Package R	43 Springsdans Lane	09	Complete
8 Briercliff Drive	07	Package R	26 Lost Tree Drive	08	Complete	44 Sprott Street	03	Complete
9 Carriage House Road	80	Complete	27 Meadowlake Court	07	Complete	45 Stafford Road	10	Complete
10 Centeridge Drive	10	Complete	28 N Chateau Drive	08	Complete	46 Summer Vale Court	07	Complete
11 Clover Bay Drive	07	Complete	29 Norse Way	09	Complete	47 Tea Olive Road	09	Complete
12 Cokesbury Drive	03	Complete	30 Oakmist Way	02	Complete	48 Viking Drive	09	Complete
13 Columbia Club Drive E	09	Package R	31 Old Iron Road	10	Complete	49 Wales Road	03	Complete
14 Decker Boulevard	80	Complete	32 Olde Springs Road	07	Package R	50 Watson Way	09	Complete
15 Decker Park Road	08	Complete	33 Petworth Court	07	Complete	51 Whitehurst Way	07	Complete
16 Foxfield Lane	09	Complete	34 Petworth Drive	07	Complete	_52 Woodlands Village	09	Complete
17 Glen Green Drive	07	Complete	35 Rockwood Road	11	Complete			
18 Glenshire Drive	07	Complete	36 Rosewood Drive	10	Package R			

^{* 6} roads moved to Resurfacing Package R

COST STATUS

PHASE	*2021 Q1 ESTIMATE	EXPENDED TO DATE
Personnel	\$322,387.45	\$15,098.75
Professional Srvs	\$375,000.00	\$375,000.00
Util\Const.	\$4,341,103.87	\$4,103,737.72

PUBLIC STATUS – The project has been substantially completed.

Activities since last period: The project is substantially completed. SCDOT has installed new traffic loops, and the contractor will need to finish addressing final punchlist items.

Activities for next period: The Contractor will complete all of the punchlist items. After this is completed, the County will close the project out.

RESURFACING PACKAGE "R" - Project 783

SCOPE

Milling, full depth patching, and/or resurfacing of approximately 18.22 miles of roadway located within Richland County.

Project Length: 18.22 Mi

District: 01, 02, 07, 08, 09, 10, 11

PM: Ali Eliadorani



Name	District(s	s) Status
1. Ashleys Place	11	Construction Phase
2. Averill Lane	01	Construction Phase
3. Bedford Way	11	Construction Phase
4. Belk Court	02	Construction Phase
5. Bent Oak Court	07	Construction Phase
6. Berkeley Forest Court	11	Construction Phase
7. Berkeley Forest Drive	11	Construction Phase
8. Bombing Range Rd	01	Construction Phase
9. Briercliff Dr	09	Construction Phase
10. Bucktail Way	01	Construction Phase
11. Candlewood Drive	11	Construction Phase
12. Cardington Drive	11	Construction Phase
13. Carolina Pines Drive	02	Construction Phase
14. Columbia Club Dr E	09	Construction Phase
15. Exton Shore Drive	11	Construction Phase
16. Flowerwood Drive	11	Construction Phase
17. Garner Lane	01	Construction Phase
18. Greys Court	11	Construction Phase
19. Harper Park Road	02	Construction Phase
20. Jadetree Court	11	Construction Phase
21. Jadetree Drive	08	Construction Phase
22. Kildare Drive	11	Construction Phase
23. Kip Court	02	Construction Phase
24. Little Hamilton Road	11	Construction Phase
25. Longtown Road w	07,09	Construction Phase
26. Mountainbrook Drive	11	Construction Phase

	Name	District(s)	Status
е	27. Muirfield Court W	09	Construction Phase
е	28. Northpoint Blvd	02	Construction Phase
е	29. Oak Knoll Drive	02	Construction Phase
е	30. Olde Springs Rd.	07	Construction Phase
е	31. Osbourne Lane	01	Construction Phase
е	32. Padgett Woods Blvd	11	Construction Phase
е	33. Pear Tree Circle	11	Construction Phase
е	34. Prince Charles Lane	11	Construction Phase
е	35. Radcot Court	08	Construction Phase
е	36. Ragsdale Drive	11	Construction Phase
е	37. Raintree Court	11	Construction Phase
е	38. Raintree Lane	11	Construction Phase
е	39. Ramblewood Drive	11	Construction Phase
<u> </u>	40. Redington Way	01	Construction Phase
е	41. Regents Court	11	Construction Phase
е	42. Salusbury Lane	08	Construction Phase
е	43. Staffwood Court	01	Construction Phase
е	44. Staffwood Drive	01	Construction Phase
е	45. S. Royal Tower Dr	01	Construction Phase
е	46. Stonemeade Drive	01	Construction Phase
е	47. Ventura Court	08	Construction Phase
e	48. W. Royal Tower Dr	01	Construction Phase
е	49. Winding Creek Lane	08	Construction Phase
е	50. Woodlands West	09	Construction Phase
е	51. Wycliff Court	01	Construction Phase
е	52. Rosewood Dr.	10	Construction Phase

COST STATUS

PHASE	*2020 Q4 ESTIMATE	EXPENDED TO DATE
Personnel	\$10,000.00	
Util\Const.	\$5,493,804.00	\$0.00

PUBLIC STATUS – This project has been advertised, and bids have been received.

Activities since last period: Award of this contract to Palmetto Corp. of Conway will go to Committee for approval on 2/23.

Activities for next period: After Committee approval this will go to Council approval on 3/2.

COMPLETED PROJECTS

Wideni	ing		Length (miles)	District	Referendum	¹ Expended	² Substantial Completion
425	Bluff Rd Widening Phase 1	1	0.50	10	\$7,752,371.79	\$9,724,497.79	Aug-2017
	Widening Total	1	0.50		\$7,752,371.79	\$9,724,497.79	
Interse	ection	Project Count	Length (miles)	District	Referendum	¹ Expended	² Substantial Completion
292	Broad River Rd. and Rushmore Rd. Intersection	1		02	\$3,700,000.00	\$1,196,893.20	Jul-2016
294	Clemson Rd. and Rhame Rd./North Springs Rd. Intersection	1		08, 09	\$3,500,000.00	\$3,852,225.29	Aug-2017
296	Farrow Rd. and Pisgah Church Rd. Intersection	1		07	\$3,600,000.00	\$2,068,722.09	Jul-2018
299	Kennerly Rd. and Coogler Rd./Steeple Ridge Rd. Intersection	1		01	\$1,900,000.00	\$2,598,628.78	Dec-2016
302	North Springs Rd. and Risdon Way Intersection	1		08, 09	\$1,800,000.00	\$1,883,942.69	Dec-2016
304	Summit Pkwy and Summit Ridge Dr Intersection	1		08, 09	\$500,000.00	\$1,407,818.76	Jul-2016
305	Wilson Blvd. and Killian Rd. Intersection	1		07	\$2,600,000.00	\$404.80	
306	Wilson Blvd. and Pisgah Church Rd. Intersection	1		07	\$3,600,000.00	\$404.81	
	Intersection Total	8	0		\$21,200,000.00	\$13,009,040.42	
Specia	l e e e e e e e e e e e e e e e e e e e	Project Count	Length (miles)	District	Referendum	¹ Expended	² Substantial Completion
289	Riverbanks Zoo Transportation-Related Projects 1	1		05	\$4,000,000.00	\$3,345,525.21	Aug-2016
290	Shop Road Extension Phase 1	1	1.00	10	\$71,800,000.00	\$32,446,865.66	_
	Special Total	2	1.00		\$75,800,000.00		
Neighl	porhood Improvement	Project Count	Length (miles)	District	Referendum	¹ Expended	² Substantial Completion
327	Candlewood Neighborhood Improvements	3			\$1,850,000.00	\$947,956.52	June-2020
759	Athena Drive Sidewalk (Harrington Dr. to Arcola Dr.)	1	0.06	08			
761	Green Springs Drive Sidewalk (Arcola Dr. to Seton Hall Dr.)	1	0.45	08			
762	Harrington Drive Sidewalk (North Springs Rd. to Athena Dr.)	1	0.44	08			
325	Broad River Rd. NIP	4	0.90	04		\$753,154.65	May 2020
	Neighborhood Improvement Total	3	0.95		\$63,000,000.0	\$1,701,111.17	7
Innovist	a a	Project Count	Length (miles)	District	Referendum	¹ Expended	² Substantial Completion
319	Innovista Transportation Related Projects 1 - Greene Street	1	0.70	05	\$18,200,000.00 \$	\$17,897,970.34	Dec-2016

D	hace	1

Project Count Co		Phase 1		0.70		¢40,200,000,00,¢47,007,070,24		4
Sidewalk Fackage State		Innovista Total	1 Puninat	0.70	District			
139 Lincoln Tunnel Greenway Total 1 0.60 04,05 \$892,739,00 \$1,512,060.93 Jul-2016 Sidewalk roll of Greenway Total Project Cannel (miles) Company Sept. 239,00 \$1,512,060.93 Jul-2016 43 2015 Sidewalk Package "51" 2 0.24 \$452,391.0 \$143,492.06 May-201 194 Wildwood Ave Sidewalk (Monticello Rd to Ridgewood Ave) 0.14 0 4 \$452,391.0 \$143,492.06 May-201 414 2015 Sidewalk Package "52" 2 0.14 0 0 0 0 1 \$284,038.0 \$194,348.71 Aug-201 174 Majle St Sidewalk Package "52" 2 0.14 0 <	Greenway	у			DISTRICT	Referendum	Expended	
Sidewalk Package "S1" Count Co	139	Lincoln Tunnel Greenway	_		04, 05	\$892,739.00	\$1,512,060.93	_
Count				0.60				
Count	Sidewal	k	Project	Length	District	Referendum	¹ Expended	² Substantial
194 Wildwood Ave Sidewalk (Monticello Rd to Ridgewood Ave) 0.14 04 196	0.00000	•	_		2.50.100			Completion
196 Windover St Sidewalk (Two Notch Rd to Belvedere Dr) 0.10 03 414 2015 Sidewalk Package "S2" 2 0.14 \$284,038.00 \$194,348.71 Aug-201 174 Maple St Sidewalk (Kirby St to Gervais St) 0.06 06 175 Mildred Ave Sidewalk (Westwood Ave to Duke Ave) 0.08 04 415 2015 Sidewalk Package "S3" 2 0.43 \$1,166,827.00 \$313,136.25 Jul-2017 160 Franklin St Sidewalk (Bull St to N. Main St) 0.30 04 161 Jefferson St Sidewalk (Bull St to Marion St) 0.13 04 441 2015 Sidewalk Package "S4" 1 0.16 \$280,896.00 \$97,372.71 195 Wiley St Sidewalk (Superior St to Edisto Ave) 0.16 10 420 Previously Completed Sidewalk Projects 15 4.63 \$4,840,750.00 148 Blossom St Sidewalk (Williams St to Huger St) 0.10 05 149 Blythewood Rd Sidewalk (I-77 to Main St) 0.54 02 151 Broad River Rd Sidewalk (Greystone Blvd to Broad River Bridge) 0.48 04,05 154 Calhoun St Sidewalk (Gadsden St to Wayne St) 0.10 04 157 Colonial Dr Sidewalk (Harden St to Academy St) 0.37 04 158 Columbiana Dr Sidewalk (Lex. County Line to Lake Murray Blvd) 0.98 02 161 Gervais St Sidewalk (Gadsden St to Huger St) 0.19 05 162 Gervais St Sidewalk (Gadsden St to Wayne St) 0.11 05 163 Laurel St Sidewalk (Gadsden St to Whaley St) 0.11 05 170 Lincoln St Sidewalk (Gadsden St to Whaley St) 0.21 05 170 Lincoln St Sidewalk (Harrison Road to Forest Drive) 0.70 03 171 Veterans Sidewalk (Garrers Ferry Rd to Wormwood Dr) 0.34 11	413	2015 Sidewalk Package "S1"	2	0.24		\$452,391.00	\$143,492.06	May-2016
414 2015 Sidewalk Package "S2" 2 0.14 \$284,038.00 \$194,348.71 Aug-201 174 Maple St Sidewalk (Kirby St to Gervais St) 0.06 06 175 Mildred Ave Sidewalk (Westwood Ave to Duke Ave) 0.08 04 415 2015 Sidewalk Package "S3" 2 0.43 \$1,166,827.00 \$313,136.25 Jul-2017 160 Franklin St Sidewalk (Bull St to N. Main St) 0.30 04 441 2015 Sidewalk Package "S4" 1 0.16 \$280,896.00 \$97,372.71 Aug-201 441 2015 Sidewalk (Superior St to Edisto Ave) 0.16 10 \$280,896.00 \$97,372.71 Aug-201 441 2015 Sidewalk (Superior St to Edisto Ave) 0.16 10 \$4,840,750.00 \$97,372.71 Aug-201 420 Previously Completed Sidewalk Projects 15 4.63 \$4,840,750.00 \$4,840,750.00 \$4,840,750.00 \$4,840,750.00 \$4,840,750.00 \$4,840,750.00 \$4,840,750.00 \$4,840,750.00 \$4,840,750.00 \$4,840,750.00 \$4,840,750.00 \$4,840,750.00 \$4,840,750.00 \$4,840,750.00 \$4,840,750.00 \$4,840,750.00 \$4,840,750.00 \$4,840,750.00 <td>194</td> <td>Wildwood Ave Sidewalk (Monticello Rd to Ridgewood Ave)</td> <td></td> <td>0.14</td> <td>04</td> <td></td> <td></td> <td></td>	194	Wildwood Ave Sidewalk (Monticello Rd to Ridgewood Ave)		0.14	04			
174 Maple St Sidewalk (Kirby St to Gervais St) 0.06 06 175 Mildred Ave Sidewalk (Westwood Ave to Duke Ave) 0.08 04 415 2015 Sidewalk Package "S3" 2 0.43 \$1,166,827.00 \$313,136.25 Jul-2017 160 Franklin St Sidewalk (Bull St to N. Main St) 0.30 04 166 Jefferson St Sidewalk (Bull St to Marion St) 0.13 04 441 2015 Sidewalk Package "S4" 1 0.16 \$280,896.00 \$97,372.71 Aug-201 195 Wiley St Sidewalk (Superior St to Edisto Ave) 0.16 10 \$280,896.00 \$97,372.71 Aug-201 420 Previously Completed Sidewalk Projects 15 4.63 \$4,840,750.00 \$4	196	Windover St Sidewalk (Two Notch Rd to Belvedere Dr)		0.10	03			
175 Mildred Ave Sidewalk (Westwood Ave to Duke Ave) 0.08 04	414	2015 Sidewalk Package "S2"	2	0.14		\$284,038.00	\$194,348.71	Aug-2016
415 2015 Sidewalk Package "S3" 2	174	Maple St Sidewalk (Kirby St to Gervais St)		0.06	06			
415 2015 Sidewalk Package "S3" 2	175	Mildred Ave Sidewalk (Westwood Ave to Duke Ave)		0.08	04			
166 Jefferson St Sidewalk (Bull St to Marion St) 0.13 04 441 2015 Sidewalk Package "S4" 1 0.16 \$280,896.00 \$97,372.71 Aug-201 195 Wiley St Sidewalk (Superior St to Edisto Ave) 0.16 10 420 Previously Completed Sidewalk Projects 15 4.63 \$4,840,750.00 48 Blossom St Sidewalk (Williams St to Huger St) 0.10 05 49 Blythewood Rd Sidewalk (I-77 to Main St) 0.54 02 511 Broad River Rd Sidewalk (Greystone Blvd to Broad River Bridge) 0.48 04,05 154 Calhoun St Sidewalk (Gadsden St to Wayne St) 0.10 04 157 Colonial Dr Sidewalk (Harden St to Academy St) 0.37 04 158 Columbiana Dr Sidewalk (Lex. County Line to Lake Murray Blvd) 0.98 02 161 Gervais St Sidewalk (450' west of Gist St to Gist St) 0.05 05 162 Gervais St Sidewalk (Gadsden St to Pulaski St) 0.19 05 163 Laurel St Sidewalk (Gadsden St to Pulaski St) 0.20 04,05 170 Lincoln St Sidewalk (Gervais St to Whaley St) 0.11 05 171 Lyon St Sidewalk (Gervais St to Washington St) 0.21 05 172 Lyon St Sidewalk (Harrison Road to Forest Drive) 0.70 03 191 Veterans Sidewalk (Coachmaker Road to Coatsdale Road) 0.06 06,11 192 Veterans Sidewalk (Garners Ferry Rd to Wormwood Dr) 0.34 11	415	2015 Sidewalk Package "S3"	2	0.43		\$1,166,827.00	\$313,136.25	Jul-2017
166 Jefferson St Sidewalk (Bull St to Marion St) 0.13 04	160	Franklin St Sidewalk (Bull St to N. Main St)		0.30	04			
441 2015 Sidewalk Package "S4" 1 0.16 \$280,896.00 \$97,372.71 Aug-201 195 Wiley St Sidewalk (Superior St to Edisto Ave) 0.16 10 \$4,840,750.00	166			0.13	04			
195Wiley St Sidewalk (Superior St to Edisto Ave)0.1610420Previously Completed Sidewalk Projects154.63\$4,840,750.00148Blossom St Sidewalk (Williams St to Huger St)0.1005149Blythewood Rd Sidewalk (I-77 to Main St)0.5402151Broad River Rd Sidewalk (Greystone Blvd to Broad River Bridge)0.4804, 05154Calhoun St Sidewalk (Gadsden St to Wayne St)0.1004157Colonial Dr Sidewalk (Harden St to Academy St)0.3704158Columbiana Dr Sidewalk (Lex. County Line to Lake Murray Blvd)0.9802161Gervais St Sidewalk (Goist St to Huger St)0.0505162Gervais St Sidewalk (Gadsden St to Pulaski St)0.1905168Laurel St Sidewalk (Gadsden St to Pulaski St)0.2004, 05170Lincoln St Sidewalk (Heyward St to Whaley St)0.1105172Lyon St Sidewalk (Gervais St to Washington St)0.2105179Pinehurst Sidewalk (Harrison Road to Forest Drive)0.7003191Veterans Sidewalk (Garners Ferry Rd to Wormwood Dr)0.3411		· · · · · · · · · · · · · · · · · · ·	1	0.16		\$280,896.00	\$97,372.71	Aug-2016
420Previously Completed Sidewalk Projects154.63\$4,840,750.00148Blossom St Sidewalk (Williams St to Huger St)0.1005149Blythewood Rd Sidewalk (I-77 to Main St)0.5402151Broad River Rd Sidewalk (Greystone Blvd to Broad River Bridge)0.4804,05154Calhoun St Sidewalk (Gadsden St to Wayne St)0.1004157Colonial Dr Sidewalk (Harden St to Academy St)0.3704158Columbiana Dr Sidewalk (Lex. County Line to Lake Murray Blvd)0.9802161Gervais St Sidewalk (450' west of Gist St to Gist St)0.0505162Gervais St Sidewalk (Gist St to Huger St)0.1905168Laurel St Sidewalk (Gadsden St to Pulaski St)0.2004,05170Lincoln St Sidewalk (Heyward St to Whaley St)0.1105172Lyon St Sidewalk (Gervais St to Washington St)0.2105179Pinehurst Sidewalk (Harrison Road to Forest Drive)0.7003191Veterans Sidewalk (Garners Ferry Rd to Wormwood Dr)0.3411					10			G
148Blossom St Sidewalk (Williams St to Huger St)0.1005149Blythewood Rd Sidewalk (I-77 to Main St)0.5402151Broad River Rd Sidewalk (Greystone Blvd to Broad River Bridge)0.4804, 05154Calhoun St Sidewalk (Gadsden St to Wayne St)0.1004157Colonial Dr Sidewalk (Harden St to Academy St)0.3704158Columbiana Dr Sidewalk (Lex. County Line to Lake Murray Blvd)0.9802161Gervais St Sidewalk (450' west of Gist St to Gist St)0.0505162Gervais St Sidewalk (Gadsden St to Pulaski St)0.1905168Laurel St Sidewalk (Gadsden St to Pulaski St)0.2004, 05170Lincoln St Sidewalk (Heyward St to Whaley St)0.1105172Lyon St Sidewalk (Gervais St to Washington St)0.2105179Pinehurst Sidewalk (Harrison Road to Forest Drive)0.7003191Veterans Sidewalk (Garners Ferry Rd to Wormwood Dr)0.3411	420	, , , , , , , , , , , , , , , , , , , ,	15	4.63		\$4,840,750.00		
Blythewood Rd Sidewalk (I-77 to Main St) Broad River Rd Sidewalk (Greystone Blvd to Broad River Bridge) Calhoun St Sidewalk (Gadsden St to Wayne St) Colonial Dr Sidewalk (Harden St to Academy St) Columbiana Dr Sidewalk (Lex. County Line to Lake Murray Blvd) Gervais St Sidewalk (450' west of Gist St to Gist St) Gervais St Sidewalk (Gist St to Huger St) Carvais St Sidewalk (Gadsden St to Pulaski St) Laurel St Sidewalk (Gadsden St to Pulaski St) Lincoln St Sidewalk (Heyward St to Whaley St) Lyon St Sidewalk (Gervais St to Washington St) Pinehurst Sidewalk (Harrison Road to Forest Drive) Veterans Sidewalk (Coachmaker Road to Coatsdale Road) Veterans Sidewalk (Garners Ferry Rd to Wormwood Dr) O.48 O.40 O.40 O.50 O.50 O.40 O.50 O.51 O.5					05	. , ,		
151 Broad River Rd Sidewalk (Greystone Blvd to Broad River Bridge) 154 Calhoun St Sidewalk (Gadsden St to Wayne St) 157 Colonial Dr Sidewalk (Harden St to Academy St) 158 Columbiana Dr Sidewalk (Lex. County Line to Lake Murray Blvd) 159 Columbiana Dr Sidewalk (Lex. County Line to Lake Murray Blvd) 160 Gervais St Sidewalk (450' west of Gist St to Gist St) 161 Gervais St Sidewalk (Gist St to Huger St) 162 Gervais St Sidewalk (Gist St to Huger St) 163 Laurel St Sidewalk (Gadsden St to Pulaski St) 164 Lincoln St Sidewalk (Heyward St to Whaley St) 170 Lincoln St Sidewalk (Heyward St to Whaley St) 171 Lyon St Sidewalk (Gervais St to Washington St) 172 Lyon St Sidewalk (Harrison Road to Forest Drive) 173 Pinehurst Sidewalk (Coachmaker Road to Coatsdale Road) 174 Veterans Sidewalk (Garners Ferry Rd to Wormwood Dr) 175 Veterans Sidewalk (Garners Ferry Rd to Wormwood Dr) 176 O.44 177 O.47 178 Veterans Sidewalk (Garners Ferry Rd to Wormwood Dr) 179 O.48 170 O.40 170 O.40 171 O.50 171 O.50 172 O.60 173 O.60 174 O.60 175 O.60 176 O.60 177 O.60 178 O.60 179 Veterans Sidewalk (Garners Ferry Rd to Wormwood Dr) 170 O.60 171 O.60 171 O.60 172 O.60 173 O.60 174 O.60 175 O.60 176 O.60 177 O.60 178 O.60 179 O.60 170 O.6								
154 Calhoun St Sidewalk (Gadsden St to Wayne St) 157 Colonial Dr Sidewalk (Harden St to Academy St) 158 Columbiana Dr Sidewalk (Lex. County Line to Lake Murray Blvd) 159 Columbiana Dr Sidewalk (Lex. County Line to Lake Murray Blvd) 160 Gervais St Sidewalk (450' west of Gist St to Gist St) 161 Gervais St Sidewalk (Gist St to Huger St) 162 Gervais St Sidewalk (Gist St to Huger St) 163 Laurel St Sidewalk (Gadsden St to Pulaski St) 164 Lincoln St Sidewalk (Heyward St to Whaley St) 175 Lincoln St Sidewalk (Heyward St to Whaley St) 176 Lyon St Sidewalk (Gervais St to Washington St) 177 Pinehurst Sidewalk (Harrison Road to Forest Drive) 178 Pinehurst Sidewalk (Coachmaker Road to Coatsdale Road) 179 Veterans Sidewalk (Garners Ferry Rd to Wormwood Dr) 170 Veterans Sidewalk (Garners Ferry Rd to Wormwood Dr) 171 Veterans Sidewalk (Garners Ferry Rd to Wormwood Dr) 172 Veterans Sidewalk (Garners Ferry Rd to Wormwood Dr) 173 Veterans Sidewalk (Garners Ferry Rd to Wormwood Dr) 174 Veterans Sidewalk (Garners Ferry Rd to Wormwood Dr) 175 Veterans Sidewalk (Garners Ferry Rd to Wormwood Dr) 176 Veterans Sidewalk (Garners Ferry Rd to Wormwood Dr)	151	, , , , , , , , , , , , , , , , , , ,	2)	0.48	04, 05			
157 Colonial Dr Sidewalk (Harden St to Academy St) 158 Columbiana Dr Sidewalk (Lex. County Line to Lake Murray Blvd) 159 O.98 O.99 160 Gervais St Sidewalk (450' west of Gist St to Gist St) 161 Gervais St Sidewalk (Gist St to Huger St) 162 Gervais St Sidewalk (Gadsden St to Pulaski St) 163 Laurel St Sidewalk (Gadsden St to Pulaski St) 164 Uincoln St Sidewalk (Heyward St to Whaley St) 175 Lyon St Sidewalk (Heyward St to Whaley St) 176 Pinehurst Sidewalk (Gervais St to Washington St) 177 Pinehurst Sidewalk (Harrison Road to Forest Drive) 178 Veterans Sidewalk (Coachmaker Road to Coatsdale Road) 179 Veterans Sidewalk (Garners Ferry Rd to Wormwood Dr) 170 Veterans Sidewalk (Garners Ferry Rd to Wormwood Dr) 171 O.34 172 Veterans Sidewalk (Garners Ferry Rd to Wormwood Dr) 173 O.34		, ,	•					
Columbiana Dr Sidewalk (Lex. County Line to Lake Murray Blvd) Gervais St Sidewalk (450' west of Gist St to Gist St) Gervais St Sidewalk (Gist St to Huger St) Laurel St Sidewalk (Gadsden St to Pulaski St) Lincoln St Sidewalk (Heyward St to Whaley St) Lyon St Sidewalk (Gervais St to Washington St) Lyon St Sidewalk (Harrison Road to Forest Drive) Pinehurst Sidewalk (Coachmaker Road to Coatsdale Road) Veterans Sidewalk (Garners Ferry Rd to Wormwood Dr) O.98 O.98 O.90 O.95 O.95 O.40 O.40 O.5 O.5 O.21 O.5 O.70 O.3 O.70 O.3 O.70 O.3 O.70 O.3 O.70 O	157	, , ,		0.37	04			
161Gervais St Sidewalk (450' west of Gist St to Gist St)0.0505162Gervais St Sidewalk (Gist St to Huger St)0.1905168Laurel St Sidewalk (Gadsden St to Pulaski St)0.2004, 05170Lincoln St Sidewalk (Heyward St to Whaley St)0.1105172Lyon St Sidewalk (Gervais St to Washington St)0.2105179Pinehurst Sidewalk (Harrison Road to Forest Drive)0.7003191Veterans Sidewalk (Coachmaker Road to Coatsdale Road)0.0606, 11192Veterans Sidewalk (Garners Ferry Rd to Wormwood Dr)0.3411)		02			
162Gervais St Sidewalk (Gist St to Huger St)0.1905168Laurel St Sidewalk (Gadsden St to Pulaski St)0.2004, 05170Lincoln St Sidewalk (Heyward St to Whaley St)0.1105172Lyon St Sidewalk (Gervais St to Washington St)0.2105179Pinehurst Sidewalk (Harrison Road to Forest Drive)0.7003191Veterans Sidewalk (Coachmaker Road to Coatsdale Road)0.0606, 11192Veterans Sidewalk (Garners Ferry Rd to Wormwood Dr)0.3411	161		•	0.05	05			
Laurel St Sidewalk (Gadsden St to Pulaski St) Lincoln St Sidewalk (Heyward St to Whaley St) Lyon St Sidewalk (Gervais St to Washington St) Pinehurst Sidewalk (Harrison Road to Forest Drive) Veterans Sidewalk (Coachmaker Road to Coatsdale Road) Veterans Sidewalk (Garners Ferry Rd to Wormwood Dr) 0.20 0.4, 05 0.5 0.5 0.70 0.3 191 Veterans Sidewalk (Harrison Road to Coatsdale Road) 0.06 06, 11 192		·						
Lincoln St Sidewalk (Heyward St to Whaley St) Lyon St Sidewalk (Gervais St to Washington St) Pinehurst Sidewalk (Harrison Road to Forest Drive) Veterans Sidewalk (Coachmaker Road to Coatsdale Road) Veterans Sidewalk (Garners Ferry Rd to Wormwood Dr) 0.11 05 0.21 05 0.70 03 191 Veterans Sidewalk (Coachmaker Road to Coatsdale Road) 0.06 06, 11 192	168			0.20	04, 05			
Lyon St Sidewalk (Gervais St to Washington St) Pinehurst Sidewalk (Harrison Road to Forest Drive) Veterans Sidewalk (Coachmaker Road to Coatsdale Road) Veterans Sidewalk (Garners Ferry Rd to Wormwood Dr) 0.21 05 0.70 03 06, 11		,						
Pinehurst Sidewalk (Harrison Road to Forest Drive) Veterans Sidewalk (Coachmaker Road to Coatsdale Road) Veterans Sidewalk (Garners Ferry Rd to Wormwood Dr) 0.70 03 06, 11 192 Veterans Sidewalk (Garners Ferry Rd to Wormwood Dr) 0.34 11								
191 Veterans Sidewalk (Coachmaker Road to Coatsdale Road) 0.06 06, 11 192 Veterans Sidewalk (Garners Ferry Rd to Wormwood Dr) 0.34 11		,						
192 Veterans Sidewalk (Garners Ferry Rd to Wormwood Dr) 0.34 11		,						
		· · · · · · · · · · · · · · · · · · ·						
155 Wayne St Side Walk (California St to Eduler St)	193	Wayne St Sidewalk (Calhoun St to Laurel St)		0.20	04, 05			

442	Sidewalk Package "S5"		1	0.26		\$476,230.00	\$133,538.98	Mar-2017
184	Senate St Sidewalk (Gladden St to Kings St)		_	0.26	05	5, 06	¥ 200,000.00	
589	Sidewalk Package "S6"		2	0.73		\$1,311,340.00	\$673,453.30	Oct-2020
	Magnolia St Sidewalk			0.44	03		. ,	
	School House Rd. Sidewalk			0.29	03	3		
718	Sidewalk Package "S7"		3	0.75		\$1,880,076.00	\$181,606.42	Nov-2018
150	Bratton St Sidewalk (King St to Fairview (previously to Map	le))		0.15	0.	5		
163	Grand St Sidewalk (Shealy St to Hydrick St)			0.46	04	4		
188	Marion St Sidewalk (Dreher to Crestwood - previously Heyward/Marion/Superior/Holt)			0.14	05,	10		
745	Sidewalk Package "S8"		2	0.16		\$701,220.00	\$113,209.52	Feb-2019
177	Pelham Dr Sidewalk (Gills Creek Parkway to Garners Ferry F	Rd)		0.09	00	6		
189	Tryon St Sidewalk (Catawba St to Heyward St)			0.07	0.5	5		
766	Sidewalk Package "S9"		1	0.33		\$92,891.00	\$193,406.14	Jul-2019
167	Koon Road Sidewalk (Malinda Road to Farmview Street)			0.33	03	3		
182	Capers Ave Sidewalk (S. Ravenel to S. Ott)(previously Royste	r St	1	0.11	0.	5 \$95,357.00	\$58,038.81	Feb-2019
	Sidewalk Total		30	7.21		\$10,270,676.00	\$1,428,149.60	
					5.	Defended Defended	1	20 1
Bike	eway		Project Count	Length (miles)	Di	strict Referendum	¹ Expended	² Substantial Completion
266	Two Notch Rd Bikeways (Head St to Albritton Rd - previously Beltline to Parklane)	1	Count	(miles)	03	\$2,435,039.00	Expended	Completion
	Two Notch Rd Bikeways (Head St to Albritton Rd - previously	1	Count	(miles) 3.50			Expended	
266	Two Notch Rd Bikeways (Head St to Albritton Rd - previously Beltline to Parklane)		Count	(miles) 3.50	03	\$2,435,039.00	Expended	
266 252	Two Notch Rd Bikeways (Head St to Albritton Rd - previously Beltline to Parklane) O'Neil Court Bikeway	1	Count 1.35	(miles) 3.50	03	\$2,435,039.00 \$85,675.00	Expended	
266 252 421	Two Notch Rd Bikeways (Head St to Albritton Rd - previously Beltline to Parklane) O'Neil Court Bikeway Previously Completed Bikeway Projects	1	1.35 1.93	(miles) 3.50	03 03, 08	\$2,435,039.00 \$85,675.00	Expended	
266 252 421 206	Two Notch Rd Bikeways (Head St to Albritton Rd - previously Beltline to Parklane) O'Neil Court Bikeway Previously Completed Bikeway Projects Blossom St Bikeways (Williams St to Huger St)	1	1.35 1.93 0.10	(miles) 3.50	03 03, 08 05	\$2,435,039.00 \$85,675.00	Expended	
266 252 421 206 238 250	Two Notch Rd Bikeways (Head St to Albritton Rd - previously Beltline to Parklane) O'Neil Court Bikeway Previously Completed Bikeway Projects Blossom St Bikeways (Williams St to Huger St) Greene St Bikeways (Assembly St to 350' west of Lincoln St)	1	1.35 1.93 0.10 0.27	(miles) 3.50	03 03, 08 05 05	\$2,435,039.00 \$85,675.00	Expended	
266 252 421 206 238 250	Two Notch Rd Bikeways (Head St to Albritton Rd - previously Beltline to Parklane) O'Neil Court Bikeway Previously Completed Bikeway Projects Blossom St Bikeways (Williams St to Huger St) Greene St Bikeways (Assembly St to 350' west of Lincoln St) Main St Bikeways (Elmwood Ave to Sunset Dr)	1	1.35 1.93 0.10 0.27 1.20	(miles) 3.50	03 03, 08 05 05 04	\$2,435,039.00 \$85,675.00		
266 252 421 206 238 250 270	Two Notch Rd Bikeways (Head St to Albritton Rd - previously Beltline to Parklane) O'Neil Court Bikeway Previously Completed Bikeway Projects Blossom St Bikeways (Williams St to Huger St) Greene St Bikeways (Assembly St to 350' west of Lincoln St) Main St Bikeways (Elmwood Ave to Sunset Dr) Wheat St Bikeways (Sumter St to Assembly St)	1 5	1.35 1.93 0.10 0.27 1.20	(miles) 3.50	03 03, 08 05 05 04 05	\$2,435,039.00 \$85,675.00 \$393,706.00		
252 421 206 238 250 270	Two Notch Rd Bikeways (Head St to Albritton Rd - previously Beltline to Parklane) O'Neil Court Bikeway Previously Completed Bikeway Projects Blossom St Bikeways (Williams St to Huger St) Greene St Bikeways (Assembly St to 350' west of Lincoln St) Main St Bikeways (Elmwood Ave to Sunset Dr) Wheat St Bikeways (Sumter St to Assembly St) Bikeway Total	1 5	1.35 1.93 0.10 0.27 1.20 0.19	(miles) 3.50 Length	03 03, 08 05 05 04 05	\$2,435,039.00 \$85,675.00 \$393,706.00 \$2,914,420.00) \$0.00	Completion ² Substantial
266 252 421 206 238 250 270 Peda 106	Two Notch Rd Bikeways (Head St to Albritton Rd - previously Beltline to Parklane) O'Neil Court Bikeway Previously Completed Bikeway Projects Blossom St Bikeways (Williams St to Huger St) Greene St Bikeways (Assembly St to 350' west of Lincoln St) Main St Bikeways (Elmwood Ave to Sunset Dr) Wheat St Bikeways (Sumter St to Assembly St) Bikeway Total	1 5	1.35 1.93 0.10 0.27 1.20 0.19	(miles) 3.50 Length	03 03, 08 05 05 04 05	\$2,435,039.00 \$85,675.00 \$393,706.00 \$2,914,420.00) \$0.00	Completion ² Substantial
266 252 421 206 238 250 270 Ped 106 107	Two Notch Rd Bikeways (Head St to Albritton Rd - previously Beltline to Parklane) O'Neil Court Bikeway Previously Completed Bikeway Projects Blossom St Bikeways (Williams St to Huger St) Greene St Bikeways (Assembly St to 350' west of Lincoln St) Main St Bikeways (Elmwood Ave to Sunset Dr) Wheat St Bikeways (Sumter St to Assembly St) Bikeway Total estrian Improvement Broad River Rd and Bush River Rd Pedestrian Improvements	1 5	1.35 1.93 0.10 0.27 1.20 0.19	(miles) 3.50 Length	03 03, 08 05 05 04 05 Di	\$2,435,039.00 \$85,675.00 \$393,706.00 \$2,914,420.00 strict Referendum \$94,536.00) \$0.00	Completion ² Substantial
266 252 421 206 238 250 270 Ped 106 107 108	Two Notch Rd Bikeways (Head St to Albritton Rd - previously Beltline to Parklane) O'Neil Court Bikeway Previously Completed Bikeway Projects Blossom St Bikeways (Williams St to Huger St) Greene St Bikeways (Assembly St to 350' west of Lincoln St) Main St Bikeways (Elmwood Ave to Sunset Dr) Wheat St Bikeways (Sumter St to Assembly St) Bikeway Total estrian Improvement Broad River Rd and Bush River Rd Pedestrian Improvements Devine St and Harden St/Santee Ave Pedestrian	1 5	1.35 1.93 0.10 0.27 1.20 0.19	(miles) 3.50 Length	03 03, 08 05 05 04 05 Di	\$2,435,039.00 \$85,675.00 \$393,706.00 \$2,914,420.00 strict Referendum \$94,536.00 \$94,536.00) \$0.00	Completion ² Substantial
266 252 421 206 238 250 270 Ped 106 107 108 110	Two Notch Rd Bikeways (Head St to Albritton Rd - previously Beltline to Parklane) O'Neil Court Bikeway Previously Completed Bikeway Projects Blossom St Bikeways (Williams St to Huger St) Greene St Bikeways (Assembly St to 350' west of Lincoln St) Main St Bikeways (Elmwood Ave to Sunset Dr) Wheat St Bikeways (Sumter St to Assembly St) Bikeway Total estrian Improvement Broad River Rd and Bush River Rd Pedestrian Improvements Devine St and Harden St/Santee Ave Pedestrian Elmwood Ave and Bull St Pedestrian Improvements	1 5	1.35 1.93 0.10 0.27 1.20 0.19	(miles) 3.50 Length	03 03, 08 05 05 04 05 Di 04, 05 05	\$2,435,039.00 \$85,675.00 \$393,706.00 \$2,914,420.00 Strict Referendum \$94,536.00 \$94,536.00 \$94,536.00) \$0.00	Completion ² Substantial

112 H	uger St and Gervais St Pedestrian Improvements	1		05	\$94,536.00		
113 H	uger St and Greene St Pedestrian Improvements	1		05	\$94,536.00		
114 H	uger St and Lady St Pedestrian Improvements	1		05	\$94,536.00		
117 N	lain St and Elmwood Ave Pedestrian Improvements	1		04	\$94,536.00		
122	Rosewood Dr and Kilbourne Rd Pedestrian Improvements	1		05, 06	\$94,536.00		
126	Two Notch Rd and Alpine Rd Pedestrian Improvements	1		03, 07	\$94,536.00		
767	Pedestrian Improvement Projects	16			\$1,512,576.00	\$580,894.52	Aug-2019
101	Assembly St and Calhoun St Pedestrian Improvements	1		04			
102	Assembly St and Gervais St Pedestrian Improvements	1		04, 05			
103	Assembly St and Laurel St Pedestrian Improvements	1		04			
104	Assembly St and Washington St Pedestrian Improvements	1		04, 05			
105	Blossom St and Saluda Ave Pedestrian Improvements	1		05			
109	Elmwood Ave and Park St Pedestrian Improvements	1		04			
116	Main St and Calhoun St Pedestrian Improvements	1		04			
119	Rosewood Dr and Beltline Blvd Pedestrian Improvements	1		05, 06			
120	Rosewood Dr and Harden St Pedestrian Improvements	1		05			
121	Rosewood Dr and Holly St Pedestrian Improvements	1		05			
123	Rosewood Dr and Marion St Pedestrian Improvements	1		05, 10			
124	Rosewood Dr and Ott Rd Pedestrian Improvements	1		05			
125	Rosewood Dr and Pickens St Pedestrian Improvements	1		05, 10			
127	Two Notch Rd and Brickyard Rd Pedestrian Improvements	1		08, 09			
129	Two Notch Rd and Maingate Dr/Windsor Lake Blvd Pedestrian Improvements	1		03			
130	Two Notch Rd and Sparkleberry Ln Pedestrian Improvements	1		09			
	Pedestrian Improvement Total	28	0		\$2,647,008.00	\$580,894.52	

Dirt Road		Project Count	Length (miles)	District	Referendum	¹Expend	ded ² Substantial Completion
2014 Dirt Road Paving Package "B"	10	2.51			\$1,192	,901.01	Nov-2014
333 Ethels Avenue		0.20		07			
334 Harold Street		0.26		07			
335 India Street		0.25		07			
337 Peafowl Road		0.19		07			

338 339	Pilgrim Road Prestley Drive Tammy Drive Ted Street		0.47 0.24 0.09 0.17		07 07 07 07			
341	Townsend Street			0.04	07			
342	William Duffie Road			0.60	07			
316	2014 Dirt Road Paving Package "C"	12		1.68	•		\$1,380,537.72	Jan-2015
348	Annie Entzminger Court			0.13	02		<i>+</i> =/0 00/00 · · · =	
344	Cedar Grove Lane			0.30	01			
350	Cheek Street			0.07	09			
349	Christy Creek Court			0.15	11			
351	Clayton Street			0.14	09			
345	Cliff Anderson Road			0.05	02			
352	Griggs Street			0.07	09			
353	Polk Street			0.07	09			
354	Sarah Road			0.14	09			
343	Tiger Paw Lane			0.18	01			
347	Winterwood Court			0.25	02			
346	Zachary Lane			0.13	02			
312	2014 Dirt Road Paving Package "D"	3		1.22			\$999,637.05	Jan-2015
360	Boylston Road			0.34	07			
358	Dunes Point			0.08	09			
359	Overlook Drive			0.80	07, 09			
314	2014 Dirt Road Paving Package "E"	5		0.72			\$626,908.98	Jul-2015
432	Kirk Road			0.10	10			
361	Pleasant Grove Lane			0.14	10			
362	PR Webber Road			0.22	10			
363	Simon Weston Road			0.13	10			
364	Sumpter Road			0.13	10			
431	2015 Dirt Road Paving Package "F" (Jouster St.)	1		0.12			\$166,004.01	Jun-2016
795	Jouster St			0.12	09			
658	Transportation Improvement Contract 1	15		1.66			\$2,398,494.01	Feb-2019
659	Amenity Ct Dirt Road Paving			0.07	1			
660	Archer Ave Dirt Road Paving			0.38	9			
662	Cabin Cove Rd Dirt Road Paving			0.04	1			
664	Deloach Dr Dirt Road Paving			0.07	11			
307	20.0001 Directional avents			0.07		6.4		
					P:	age 64		

665	Hattie Rd Dirt Road Paving		0.08	7			
667	Miller Rd Dirt Road Paving		0.04	1			
669	Nassau Dr Dirt Road Paving		0.13	9			
670	Normandy Rd Dirt Road Paving		0.04	5			
671	Paul Rd Dirt Road Paving		0.1	2			
672	Pringle Rd Dirt Road Paving		0.08	11			
674	Shady Grove Church Rd Dirt Road Paving		0.08	1			
675	Tuck Ct Dirt Road Paving		0.23	9			
676	Tucker Town Ct Dirt Road Paving		0.06	10			
677	Westchester Ave Dirt Road Paving		0.21	9			
588	Dirt Road Paving Package "G"	3	0.59			\$750,293.14	
663	Della Mae Court		0.26	02			
849	La Brew Drive		0.06	02			
	London Avenue		0.27	02			
719	Dirt Road Paving Package "H"	4	0.54			\$810,234.96	
668	Minger Road		0.30	02			
852	W Miriam Avenue		0.02	04			
853	S Hask Jacobs Road		0.15	07			
	Net Dean Road		0.07	10			
719	Dirt Road Paving Package "I"	7	1.23			\$838,678.37	
699	Amick Dr		0.04	01			
704	Julian Addy Cir		0.10	01			
789	Howard Coogler Rd		0.54	01			
807	Manus Rd		0.08	01			
838	SE Sedgewood Rd		0.13	11			
	Cadia Dr		0.16	03			
	Meadow Ln		0.19	11			
771	Dirt Road Paving Package "J"	1	0.03			\$51,947.28	pending
777	Hall St		0.03	03			
	Dirt Road Total	57	9.62		\$0.00	\$8,424,046.51	

Resurf	acing	Project Count	Length (miles)	District	Referendum	¹ Expended	² Substantial Completion
313	2014 Resurfacing Package "A"	14	4.83			\$1,379,767.10	Jun-2015
370	Brookview Lane		0.20	01			
377	Chelveston Drive		0.11	02			
368	Cheryse Court		0.16	01			
374	Concord Place Road		0.76	01			
376	Market Hall Court		0.08	01			
369	Murray Point Lane		0.14	01			
366	Muskrat Run		0.52	01			
367	Silver Fox Lane		0.64	01			
365	South Royal Tower Drive		0.27	01			
378	Southern Drive		0.18	10			
371	St. Albans Road		0.60	01			
372	St. Stephens East		0.05	01			
373	St. Stephens West		0.06	01			
375	Sweet Thorne Road		1.06	01			
315	2014 Resurfacing Package "B"	16	6.10			\$1,677,016.94	Jun-2015
389	American Italian Way		0.85	10			
384	Arcola Drive		0.56	08			
392	Beaver Dam Road		0.73	09			
386	Constable Lane		0.08	08			
382	Harrington Drive		0.44	08			
381	Harvest Hill Avenue		0.07	10			
387	Hibernia Street		0.07	08			
385	Inway Drive		0.43	08			
390	Quaker Road		0.24	10			
437	Roundtree Road		0.40	07			
391	Sagemont Drive		0.46	10			
383	Splendora Drive		0.13	08			
587	Valhalla Court		0.02	09			
379	Windmill Orchard Road		0.19	09			
380	Windridge Road		0.19	09			
388	Wotan Road		1.24	09			
320	2014 Resurfacing Package "C"	15	2.36			\$1,490,665.17	Dec-2015
407	Baker House Court	_3	0.03	07		, , = =,====	

401 404 405 398 397 395 396 394	Baker House Road Blakesmoor Road Calley Court Claey Court Finn Court Firebridge Road Gale River Road Great North Road		0.17 0.17 0.03 0.02 0.04 0.21 0.14 0.71	07 07 07 07 07 07 07		
402	Halton Court		0.11	07		
400	King Maker Court		0.06	07		
403	South Shields Road		0.20	07		
393	Trader Mill Road		0.43	07		
406	Tweed Court		0.02	07		
586	2016 Resurfacing Package "H"	125	23.41		\$6,650,809.28	Nov-2017
470	Abberton Court		0.04	07	¥ 5,55 2,55 55	
471	Ashbourne Road		0.17	01		
472	Baldur Court		0.10	09		
473	Beckton Court		0.07	07		
474	Brookwood Drive		0.40	10		
475	Business Park Boulevard		0.37	07		
476	Camino Court		0.08	10		
477	Cape Lookout Court		0.08	02		
478	Chanwood Court		0.27	11		
479	Chanwood Drive		0.44	11		
480	Charles Towne Court		0.36	11		
481	Chimneyridge Drive		0.17	10		
482	Chukker Hill Court		0.02	09		
483	Cockspur Road		0.22	01		
484	Columbia Ave		0.21	02		
485	Commerce Drive NE		0.24	03		
486	Corby Court		0.03	07		
487	Cowdray Park		0.20	09		
488	Craigwood Drive		0.42	09		
489	Cranley Court		0.02	07		
490	Cranley Road		0.25	07		

491	Creekfield Court	0.06	07
492	Crown Point Court	0.12	02
493	Denbeck Road	0.24	01
494	Doncaster Drive	0.56	01
495	Durham Creek Court	0.14	07
496	Esther Circle	0.02	07
497	Fairfield Park Road	0.09	07
498	Finley Road	0.21	07
499	Flagbury Road	0.06	01
500	Fontaine Center Drive	0.30	03
501	Foxwood Knl	0.08	09
502	Freya Court	0.03	09
503	Green Rose Road	0.12	07
504	Green Springs Circle	0.04	08
505	Green Springs Court	0.18	08
585	Greengate Court	0.02	03
586	Greengate Drive	0.31	03
506	Grinders Mill Road	0.25	07
507	Gristmill Court	0.09	07
508	Halling Court	0.04	09
509	Halling Drive	0.34	09
510	Hamilton Drive	0.36	07
511	Hexham Circle	0.17	01
512	Hurlingham Drive	0.16	09
513	Kelly Court	0.04	07
514	Lansing Circle	0.26	07
515	Lee Hills Drive	0.29	11
516	Leila Lane	0.11	07
517	Lindevon Lane	0.07	07
518	Locklier Road	0.17	07
590	Loki Court	0.05	09
519	Lowescroft Circle	0.15	01
587	Maingate Drive	0.25	03
520	Midgard Court	0.02	09
521	Millhouse Circle	0.02	07
522	Millhouse Court	0.16	07
			Page 68

523 524 525 526 527 528 529	Millstone Court Millwood Court Millwood Drive Moss Field Court Moss Field Road Mountain Laurel Court Mountain Laurel Lane.	0.09 0.08 0.62 0.03 0.23 0.13 0.16	07 11 11 07 07 08 08
531	N Donar Court	0.05	09
532	N Donar Drive	0.96	09
533	N Highland Forest Drive	0.47	07
534	Newworth Court	0.08	07
591	Norse Drive	0.17	09
535	Northbrown Court	0.03	10
536	Northbrown Road	0.09	10
537	Northfield Court	0.07	07
538	Oak Brook Court	0.04	09
539	Oak Brook Drive	0.66	09
540	Oakleaf Road	0.24	08
541	Odin Court	0.05	09
542	Ola Street	0.05	07
543	Ouida Street	0.10	03
544	Paddock Place	0.03	09
545	Penelope Lane	0.12	07
546	Pioneers Point Court	0.09	02
547	Pond Ridge Road E	0.21	09
548	Ralph Court	0.07	07
549	Roxann Drive	0.05	03
550	Runneymede Court	0.03	09
551	Runneymede Drive	0.07	09
552	Saddleback Ledge Court	0.09	02
553	Saddletrail Road	0.32	07
554	Saint Albans Court	0.07	01
555	Settlers Way	0.10	02
556	Sheridan Drive	0.34	08
557	Shetford Road	0.25	01

558	Smithfield Road		0.23	03		
559	Split Rock Court		0.08	02		
560	Springwoods Lake Drive		0.17	07		
561	Springwoods Lake Point		0.14	07		
562	Stanford Ridge Court		0.07	01		
563	Stockport Road		0.16	07		
588	Stonegate Drive		0.36	03		
564	Surfwood Drive		0.24	10		
565	Sweet Thorne Circle		0.48	01		
566	Sweet Thorne Court		0.09	01		
567	Tea Rose Court		0.06	08		
568	Thornfield Court		0.03	07		
569	Thornfield Road		0.35	07		
570	Thornridge Road		0.06	09		
571	Timber Knoll Drive		0.40	01		
572	Tomafield Court		0.04	07		
593	Valhalla Circle		0.25	09		
594	Valhalla Drive		1.66	09		
592	Valkyrie Blvd		0.27	09		
573	Valley End Court		0.03	07		
574	Wallbrook Court		0.06	01		
575	Watts Lane		0.23	07		
576	Wayland Court		0.05	09		
577	Whiteoak Ridge Road		0.17	07		
578	Wildewood Club Court		0.11	09		
579	Willow Bend Court		0.03	09		
580	Winslow Court		0.16	07		
581	Winslow Way		0.79	07		
589	Woodgate Drive		0.11	03		
582	Woodshore Circle		0.06	08		
583	Woodshore Court		0.04	08		
584	Woodshore Drive		0.41	08		
408	Pavement Management System	1		ALL	\$473,079.92	Jul-2015
597	Resurfacing Package "I"	9	1.73		\$1,016,782.77	Nov-2017
444	Brickling Road		0.46	01		
446	Cotswold Court		0.04	01		
				Page 70		

447 448 452 453 465 468 469 443	Cove Court Cove View Drive Hayburg Drive Headwater Circle Shell Cracker Court Wells Point Drive Wychwood Road Avocet Court		0.07 0.16 0.14 0.27 0.04 0.19 0.36 0.10	01 01 01 01 01 01 01 02		
449	Egret Court		0.06	02		
454	Heron Court		0.01	02		
455	Heron Drive		0.62	02		
460	Merganser Court		0.05	02		
463	Peregrine Court		0.06	02		
464	Plover Court		0.07	02		
467	Swallow Court		0.07	02		
599	Resurfacing Package "K"	8	0.98		\$549,839.64	Nov-2017
450	Golden Court		0.02	07		
451	Golden Oak Circle		0.03	07		
456	Leaf Circle		0.04	07		
457	Lincolnshire Boulevard		0.12	07		
458	Lincolnshire Court		0.07	07		
459	Meadowlake Drive		0.65	07		
462	Oak Timber Circle		0.03	07		
466	Silver Oak Circle		0.02	07		
596	Resurfacing Package "M"	57	10.28		\$2,805,724.19	Nov-2018
601	Addy Court		0.05	07		
602	Aiken Hunt Circle		0.98	09		
603	Avenel Court		0.03	09		
604	Balfour Court		0.06	07		
605	Brafield Place		0.21	01, 02		
606	Brookline Court		0.03	09		
607	Bucktail Drive		0.14	01		
608	Chasewood Court		0.07	07		
609	Clay Court		0.03	01		
610	Clearidge Court		0.03	07		

611	Clearwell Court	0.04	07
612	Darcy Court	0.03	02
613	Den Hague Court	0.05	09
614	Deuce Court	0.06	01
615	Doral Court	0.03	09
616	Elton Court	0.04	07
617	Fawnwood Court	0.07	07
618	Firestone Court	0.03	09
619	Forty Love Point	0.55	01
620	Glen Ridge Court	0.10	01
621	Gleneagle Circle (NE section)	0.63	01
622	Glenhawk Loop	0.26	01
623	Green Rose Road	0.81	07
624	Kenmure Court	0.03	09
625	Lancer Court	0.07	07
626	Lionburg Court	0.02	07
627	Marway Court	0.02	01
628	Match Point Drive	0.31	01
629	Meadow Creek Drive	0.17	07
630	Misty Glen Court	0.11	01
631	Newcourt Place	0.04	07
632	North Crossing Court	0.06	09
633	North Crossing Drive	0.15	09
634	Persimmon Wood Court	0.19	01
635	Pintail Lane	0.11	09
636	Pond Edge Lane	0.10	01
637	Racket Road	0.29	01
638	Riverwalk Way	0.26	01, 02
639	Ruthberry Court	0.07	07
640	Sagamare Road	0.20	07
641	Sawgrass Court	0.03	09
642	Set Point Court	0.04	01
643	Spyglass Court	0.08	09
644	Staffwood Drive	0.54	01
645	Stamhope Court	0.14	07
646	Teal Way	0.08	09
			D 72

Second Street	647 648 649 650 651 652 653 655	Tennis Court Tillbury Drive Tipton Circle Toms Chase Road Torwood Drive Touchfield Court Ultra Way Windward Court		0.07 0.10 0.06 0.12 1.02 0.08 0.11 0.03	01 07 01 09 07 07 01		
657 Yorkton Court 0.08 07 764 Resurfacing Package "O" 39 4.57 \$1,264,981.11 Nov-20 822 Baying Hound Way 0.09 09 823 Berry Ridge Court 0.05 08 839 Brook Hollow Drive 0.40 08 824 Carty Drive 0.22 07 825 Charring Drive 0.06 07 826 Coland Court 0.09 07 827 Fair Oaks Drive 0.05 07 828 Femwick Court 0.06 08 829 Firebrick Lane 0.10 10 830 Fonthill Court 0.06 09 831 Gateway Corporate Blvd 0.10 07 832 Gyle Court 0.08 07 833 Harwell Drive 0.29 09 834 Joye Circle 0.04 08 835 Larry Court 0.05 07 836	656	Woodlands Ridge Road		0.37	09		
822 Baying Hound Way 0.09 09 823 Berry Ridge Court 0.05 08 839 Brook Hollow Drive 0.40 08 824 Carty Drive 0.22 07 825 Charring Drive 0.06 07 826 Coland Court 0.09 07 827 Fair Oaks Drive 0.05 07 828 Fenwick Court 0.06 08 829 Firebrick Lane 0.10 10 830 Fonthill Court 0.06 09 831 Gateway Corporate Blvd 0.10 07 832 Gyle Court 0.08 07 833 Harwell Drive 0.29 09 834 Joye Circle 0.04 08 835 Larry Court 0.05 07 836 Loblolly Drive 0.05 07 837 Lost Trees Court 0.04 08 838 Maple Ridge Road 0.45 07 840 Muirfield Court West 0.18 09				0.08	07		
822 Baying Hound Way 0.09 09 823 Berry Ridge Court 0.05 08 839 Brook Hollow Drive 0.40 08 824 Carty Drive 0.22 07 825 Charring Drive 0.06 07 826 Coland Court 0.09 07 827 Fair Oaks Drive 0.05 07 828 Fenwick Court 0.06 08 829 Firebrick Lane 0.10 10 830 Fonthill Court 0.06 09 831 Gateway Corporate Blvd 0.10 07 832 Gyle Court 0.08 07 833 Harwell Drive 0.29 09 834 Joye Circle 0.04 08 835 Larry Court 0.05 07 836 Loblolly Drive 0.05 07 837 Lost Trees Court 0.04 08 838 Maple Ridge Road 0.45 07 840 Muirfield Court West 0.18 09	764	Resurfacing Package "O"	39	4.57		\$1,264,981.11	Nov-2019
839 Brook Hollow Drive 0.40 08 824 Carty Drive 0.22 07 825 Charring Drive 0.06 07 826 Coland Court 0.09 07 827 Fair Oaks Drive 0.05 07 828 Fenwick Court 0.06 08 829 Firebrick Lane 0.10 10 830 Fonthill Court 0.06 09 831 Gateway Corporate Blvd 0.10 07 832 Gyle Court 0.08 07 833 Harwell Drive 0.29 09 834 Joye Circle 0.04 08 835 Larry Court 0.05 07 836 Loblolly Drive 0.05 07 837 Lost Trees Court 0.04 08 838 Maple Ridge Road 0.45 07 840 Muirfield Court West 0.18 09 841 Oak Forest Circle 0.08 07 842 Pembury Court 0.03 07	822			0.09	09		
824 Carty Drive 0.22 07 825 Charring Drive 0.06 07 826 Coland Court 0.09 07 827 Fair Oaks Drive 0.05 07 828 Fenwick Court 0.06 08 829 Firebrick Lane 0.10 10 830 Fonthill Court 0.06 09 831 Gateway Corporate Blvd 0.10 07 832 Gyle Court 0.08 07 833 Harwell Drive 0.29 09 834 Joye Circle 0.04 08 835 Larry Court 0.05 07 836 Loblolly Drive 0.05 07 837 Lost Trees Court 0.04 08 838 Maple Ridge Road 0.45 07 840 Muirfield Court West 0.18 09 841 Oak Forest Circle 0.08 07 842 Pembury Court 0.03 07 843 Portchester Court 0.03 07	823	Berry Ridge Court		0.05	08		
825 Charring Drive 0.06 07 826 Coland Court 0.09 07 827 Fair Oaks Drive 0.05 07 828 Fenwick Court 0.06 08 829 Firebrick Lane 0.10 10 830 Fonthill Court 0.06 09 831 Gateway Corporate Blvd 0.10 07 832 Gyle Court 0.08 07 833 Harwell Drive 0.29 09 834 Joye Circle 0.04 08 835 Larry Court 0.05 07 836 Loblolly Drive 0.05 07 837 Lost Trees Court 0.04 08 838 Maple Ridge Road 0.45 07 840 Muirfield Court West 0.18 09 841 Oak Forest Circle 0.08 07 842 Pembury Court 0.03 07 843 Portchester Court 0.03 07 844 Radcot Court 0.06 08	839	Brook Hollow Drive		0.40	08		
826 Coland Court 0.09 07 827 Fair Oaks Drive 0.05 07 828 Fenwick Court 0.06 08 829 Firebrick Lane 0.10 10 830 Fonthill Court 0.06 09 831 Gateway Corporate Blvd 0.10 07 832 Gyle Court 0.08 07 833 Harwell Drive 0.29 09 834 Joye Circle 0.04 08 835 Larry Court 0.05 07 836 Loblolly Drive 0.05 07 837 Lost Trees Court 0.04 08 838 Maple Ridge Road 0.45 07 840 Muirfield Court West 0.18 09 841 Oak Forest Circle 0.08 07 842 Pembury Court 0.03 07 843 Portchester Court 0.03 07 844 Radcot Court 0.06 08	824	Carty Drive		0.22	07		
827 Fair Oaks Drive 0.05 07 828 Fenwick Court 0.06 08 829 Firebrick Lane 0.10 10 830 Fonthill Court 0.06 09 831 Gateway Corporate Blvd 0.10 07 832 Gyle Court 0.08 07 833 Harwell Drive 0.29 09 834 Joye Circle 0.04 08 835 Larry Court 0.05 07 836 Loblolly Drive 0.05 07 837 Lost Trees Court 0.04 08 838 Maple Ridge Road 0.45 07 840 Muirfield Court West 0.18 09 841 Oak Forest Circle 0.08 07 842 Pembury Court 0.03 07 843 Portchester Court 0.03 07 844 Radcot Court 0.06 08	825	Charring Drive		0.06	07		
828 Fenwick Court 0.06 08 829 Firebrick Lane 0.10 10 830 Fonthill Court 0.06 09 831 Gateway Corporate Blvd 0.10 07 832 Gyle Court 0.08 07 833 Harwell Drive 0.29 09 834 Joye Circle 0.04 08 835 Larry Court 0.05 07 836 Loblolly Drive 0.05 07 837 Lost Trees Court 0.04 08 838 Maple Ridge Road 0.45 07 840 Muirfield Court West 0.18 09 841 Oak Forest Circle 0.08 07 842 Pembury Court 0.03 07 843 Portchester Court 0.03 07 844 Radcot Court 0.06 08	826	Coland Court		0.09	07		
829 Firebrick Lane 0.10 10 830 Fonthill Court 0.06 09 831 Gateway Corporate Blvd 0.10 07 832 Gyle Court 0.08 07 833 Harwell Drive 0.29 09 834 Joye Circle 0.04 08 835 Larry Court 0.05 07 836 Loblolly Drive 0.05 07 837 Lost Trees Court 0.04 08 838 Maple Ridge Road 0.45 07 840 Muirfield Court West 0.18 09 841 Oak Forest Circle 0.08 07 842 Pembury Court 0.03 07 843 Portchester Court 0.03 07 843 Radcot Court 0.06 08	827	Fair Oaks Drive		0.05	07		
830 Fonthill Court 0.06 09 831 Gateway Corporate Blvd 0.10 07 832 Gyle Court 0.08 07 833 Harwell Drive 0.29 09 834 Joye Circle 0.04 08 835 Larry Court 0.05 07 836 Loblolly Drive 0.05 07 837 Lost Trees Court 0.04 08 838 Maple Ridge Road 0.45 07 840 Muirfield Court West 0.18 09 841 Oak Forest Circle 0.08 07 842 Pembury Court 0.03 07 843 Portchester Court 0.03 07 843 Portchester Court 0.03 07 844 Radcot Court 0.06 08	828	Fenwick Court		0.06	08		
831 Gateway Corporate Blvd 0.10 07 832 Gyle Court 0.08 07 833 Harwell Drive 0.29 09 834 Joye Circle 0.04 08 835 Larry Court 0.05 07 836 Loblolly Drive 0.05 07 837 Lost Trees Court 0.04 08 838 Maple Ridge Road 0.45 07 840 Muirfield Court West 0.18 09 841 Oak Forest Circle 0.08 07 842 Pembury Court 0.03 07 843 Portchester Court 0.03 07 844 Radcot Court 0.06 08	829	Firebrick Lane		0.10	10		
832 Gyle Court 0.08 07 833 Harwell Drive 0.29 09 834 Joye Circle 0.04 08 835 Larry Court 0.05 07 836 Loblolly Drive 0.05 07 837 Lost Trees Court 0.04 08 838 Maple Ridge Road 0.45 07 840 Muirfield Court West 0.18 09 841 Oak Forest Circle 0.08 07 842 Pembury Court 0.03 07 843 Portchester Court 0.03 07 844 Radcot Court 0.06 08	830	Fonthill Court		0.06	09		
833 Harwell Drive 0.29 09 834 Joye Circle 0.04 08 835 Larry Court 0.05 07 836 Loblolly Drive 0.05 07 837 Lost Trees Court 0.04 08 838 Maple Ridge Road 0.45 07 840 Muirfield Court West 0.18 09 841 Oak Forest Circle 0.08 07 842 Pembury Court 0.03 07 843 Portchester Court 0.03 07 844 Radcot Court 0.06 08	831	Gateway Corporate Blvd		0.10	07		
834 Joye Circle 0.04 08 835 Larry Court 0.05 07 836 Loblolly Drive 0.05 07 837 Lost Trees Court 0.04 08 838 Maple Ridge Road 0.45 07 840 Muirfield Court West 0.18 09 841 Oak Forest Circle 0.08 07 842 Pembury Court 0.03 07 843 Portchester Court 0.03 07 844 Radcot Court 0.06 08	832	Gyle Court		0.08			
835 Larry Court 0.05 07 836 Loblolly Drive 0.05 07 837 Lost Trees Court 0.04 08 838 Maple Ridge Road 0.45 07 840 Muirfield Court West 0.18 09 841 Oak Forest Circle 0.08 07 842 Pembury Court 0.03 07 843 Portchester Court 0.03 07 844 Radcot Court 0.06 08	833	Harwell Drive		0.29	09		
836 Loblolly Drive 0.05 07 837 Lost Trees Court 0.04 08 838 Maple Ridge Road 0.45 07 840 Muirfield Court West 0.18 09 841 Oak Forest Circle 0.08 07 842 Pembury Court 0.03 07 843 Portchester Court 0.03 07 844 Radcot Court 0.06 08	834	Joye Circle		0.04			
837 Lost Trees Court 0.04 08 838 Maple Ridge Road 0.45 07 840 Muirfield Court West 0.18 09 841 Oak Forest Circle 0.08 07 842 Pembury Court 0.03 07 843 Portchester Court 0.03 07 844 Radcot Court 0.06 08		Larry Court					
838 Maple Ridge Road 0.45 07 840 Muirfield Court West 0.18 09 841 Oak Forest Circle 0.08 07 842 Pembury Court 0.03 07 843 Portchester Court 0.03 07 844 Radcot Court 0.06 08	836	Loblolly Drive		0.05	07		
840 Muirfield Court West 0.18 09 841 Oak Forest Circle 0.08 07 842 Pembury Court 0.03 07 843 Portchester Court 0.03 07 844 Radcot Court 0.06 08	837	Lost Trees Court		0.04	08		
841 Oak Forest Circle 0.08 07 842 Pembury Court 0.03 07 843 Portchester Court 0.03 07 844 Radcot Court 0.06 08	838	Maple Ridge Road		0.45	07		
842 Pembury Court 0.03 07 843 Portchester Court 0.03 07 844 Radcot Court 0.06 08	840	Muirfield Court West		0.18	09		
843 Portchester Court 0.03 07 844 Radcot Court 0.06 08		Oak Forest Circle		0.08			
844 Radcot Court 0.06 08							
845 Salusbury Lane 0.34 08							
	845	Salusbury Lane		0.34	08		

846	Sly Fox Run		0.08	09		
847	Springtree Road		0.11	07		
848	Sprucewood Lane		0.03	07		
849	Staffort Court		0.03	10		
850	Summer Vale Drive		0.24	07		
851	Surrey Lane		0.06	08		
852	Sutter Mills Court		0.06	10		
853	Twin Eagles Drive		0.32	07		
854	Ventura Court		0.13	08		
855	Ward Court		0.03	03		
856	Wheatridge Court		0.09	08		
857	Whiteoak Ridge Lane		0.04	07		
858	Whitfield Court		0.17	07		
859	Winding Creek Lane		0.11	08		
860	Woodlands Ridge Lane		0.07	09		
658	Transportation Improvement Contract 1	21	6.73		\$2,838,162.46	Feb-2019
678	Arborgate Circle Resurfacing		0.36	02		
679	Beatty Downs Road Resurfacing		0.13	02		
680	Bentwood Court Resurfacing		0.06	09		
681	Calico Circle Resurfacing		0.31	02		
682	Calico Lane Resurfacing		0.74	02		
445	Cedar Lake Road Resurfacing		0.19	07		
684	Frontier Road Resurfacing		0.32	02		
685	Gatlin Court Resurfacing		0.04	11		
686	Gatlin Drive Resurfacing		0.44	11		
687	Harwood Drive Resurfacing		0.20	11		
688	Hickory Ridge Drive Resurfacing		0.59	10		
689	Irish Court Resurfacing		0.04	07		
461	Montreat Court Resurfacing		0.06	11		
690	Old Well Road Resurfacing		0.91	01		
691	Padgett Road Resurfacing		0.23	11		
692	Parkingson Drive Resurfacing		0.18	03		
693	Powers Court Resurfacing		0.06	11		
694	Sherry Court Resurfacing		0.04	03		
695	Stoopwood Court Resurfacing		0.03	02		
696	Summit Parkway Resurfacing		1.24	08		
				Page 74		

Page 74

697	W Ashford Way Resurfacing		0.56	01		
765	Resurfacing Package "P"	1	0.12			\$721,482.97
698	W Ashford Court		0.12	01		
	Resurfacing Total	314	62.15		\$0.00	\$21,413,299.94
	Completed Projects	452	89.51		\$141,527,214.7	9 \$110,602,020.92

¹"Expended" amounts are expenditures to date and may not indicate final cost at project close-out.

RIGHT-OF-WAY ACQUISITION SUMMARY

Project		Total Tracts	Offers Made	Tracts Acquired	Condem- nations	Relocations	% Complete
Widening							
271	Atlas Rd Widening	147	110	147	30	0	99%
425	Bluff Rd Widening Phase 1	12	9	8	4	0	100%
273	Blythewood Rd Widening (Syrup Mill Road to I-77)	22	22	15	7	0	95%
276	Clemson Rd Widening	27	25	25	2	0	100%
280	North Main Street Widening	97	69	76	20	1	100%
283	Shop Rd Widening (R/W stopped per County Direction)	39	39	5	0	0	13%
tersection							
293	Bull Street and Elmwood Avenue Intersection	8	3	7	0	0	88%
297	Garners Ferry Road and Harmon Road Intersection	4	4	4	0	0	100%
301	N. Springs Road and Harrington Road Intersection	11	5	11	0	0	100%
303	Screaming Eagle Road and Percival Road Intersection	6	2	6	0	0	100%
295	Clemson Road/Sparkleberry Lane Intersection (early acquisition)	1	1	1	0	0	100%
292	Broad River Rd. and Rushmore Rd. Intersection	2	2	2	0	0	100%
296	Farrow Rd. and Pisgah Church Rd. Intersection	3	3	2	1	0	100%
299	Kennerly Rd. and Coogler Rd./Steeple Ridge Rd. Intersection	7	7	4	3	0	100%
302	North Springs Rd. and Risdon Way Intersection	8					
304	Summit Pkwy and Summit Ridge Dr Intersection						
294	Clemson Rd. and Rhame Rd./North Springs Rd. Intersection	18			5		100%

²The contractor may continue to finalize minor project details beyond the date of substantial completion.

Special							
290	Shop Road Extension Phase 1	10	8	9	1	0	100%
Innovista							
321	Innovista Transportation Related Projects 2 - Greene Street Phase 2	20	8	20	0	1	90%
Neighbo	orhood Improvement						
325	Broad River Neighborhood Improvements	1	0	1	0	0	100%
326	Decker Blvd/Woodfield Park Neighborhood Improvements	5	0	5	0	0	100%
318 Greenw	Southeast Richland Neighborhood Improvements	19	18	19	1	0	100%
SideWall	Three Rivers Greenway Extension Ph. 1	1	1	1	0	0	100%
178	Percival Road Sidewalk (Forest Drive to Northshore Road)	3	0	0	0	0	0%
164	Harrison Road Sidewalk (Two Notch Road to Forest Drive)	20	14	20	0	0	100%
180	Polo Rd Sidewalk (Mallet Hill Road to Alpine Road)	7	7	7	0	0	100%
595	Clemson Road Sidewalk (Frontage Road to Percival Road)	1	0	1	0	0	100%
595	Two Notch Road Sidewalk (Lionsgate to Pine Springs)	5	0	5	0	0	100%
167	Koon Road Sidewalk (Malinda Road to Farmview Street)	2	0	2	0	0	100%
412	Alpine Road Sidewalk (Two Notch Rd to Percival Rd)	5	4	5	0	0	100%
160	Franklin Street Sidewalk						
187	Sunset Drive Sidewalk (Elmhurst Road to River Drive)	17	3	16	0	0	94%
183	School House Road Sidewalk	1	1	1	0	0	100%
	Total	524	362	426	73	2	

UTILITY SUMMARY (active projects)

				m/Letter Sta		Relocat	ion Status		Baseline Co	st Estimate			Forecast/	Actual Cost		
Name	Prior Rights	*Form Type	To Utility	Final Form Utility	Form to County	Start	Complete	DOT	County	Utility	Total	DOT	County	Utility	Total	Variance
146 - Alpine Rd Sidewalk (Two N	Notch Rd to Per	cival Rd)														
% CE Place Holder									240,929		240,929					-240,929
AT&T-D											,					
Charter/ TWC/ Spectrum																
City of Columbia - Water																
East Richland County Public Servce District (ERCPSD)	No	NCL														
SCE&G - Distribution																
SCE&G Gas																
Spirit Communications																
									240,929		240,929					-240,929
271 - Atlas Rd Widening																
AT&T-D	Yes	UAF			10/24/16				100,000		100,000					-100,000
AT&T-D	No	NCL			-, ,				,	1.000.000	1,000,000					-1,000,000
AT&T-T	No	NCL								, ,	, ,					,,,,,,,,,,,,,,,,,,,,,,,,,,,,,,,,,,,,,,,
CenturyLink	No	NCL														
Charter/ TWC/ Spectrum	No	NCL														
City of Columbia - Sewer									172,500	172,500	345,000					-345,000
City of Columbia - Water	Yes	UAF									5,315,876					-5,315,876
Level 3/ CenturyLink	163	0711							2,037,330	2,037,330	3,313,676					3,313,07
MCI	No	NCF														
SCDOT - Traffic Signal	No	NCL														
SCE&G - Distribution	Yes	UAF							2,769,293		2,769,293					-2,769,293
SCE&G - Transmission	Yes	NCF							2,703,233		2,703,233					2,703,23
SCE&G Gas	No	NCL														
Spirit Communications	No	NCL														
TWC/Spectrum (Now Charter)	No	NCL														
Two/spectrum (Now Charter)	140	IVCL							5,699,731	3,830,438	9,530,169					-9,530,169
			'						, , ,							
272 - Bluff Road Phase 2 Improv		1101														
AT&T-D	No	NCL														
AT&T-D	No	UAF														
Charter/ TWC/ Spectrum	No	UAF														
City of Columbia - Sewer	No	NCL							382,950	,						-765,900
City of Columbia - Water	Yes	UAF							1,293,146	1,293,146	2,586,293					-2,586,293
East Richland County Public Servce District (ERCPSD)	No	UAF														
Level 3/ CenturyLink	No	NCL														
SCDOT - Fiber	Yes	UAF														
SCDOT - Traffic Signal	Yes	UAF														
SCE&G - Distribution	No	UAF							1,200,000	300,000	1,500,000					-1,500,000
SCE&G - Transmission	No	UAF														

				m/Letter Sta		Relocat	ion Status		Baseline Co	st Estimate			Forecast//	Actual Cost		
Name	Prior Rights	*Form Type	To Utility	Final Form Utility	Form to County	Start	Complete	DOT	County	Utility	Total	DOT	County	Utility	Total	Variance
SCE&G Gas	No	NCL														
Spirit Communications	No	NCL														
University of South Carolina	No	UAF														
									2,876,096	1,976,096	4,852,193					-4,852,193
273 - Blythewood Rd Widening (S	Syrun Mill Ros	ad to I-77)														
% CE Place Holder	yrup miii noc															
AT&T-D	No	UAF														
Fairfield Electric Cooperative -	No	UAF							350,000		350,000					-350,000
Blythewood	110	0711							330,000		330,000					330,000
Fairfield/Truvista	No	UAF							75,000		75,000					-75,000
Communications	110	OAI							73,000		75,000					75,000
NI America (Palmetto Utilities)	No	UAF														
Richland School District Two	No	NCL														
SCE&G Gas	No	UAF														
Town of Winnsboro	No	UAF							75,000		75,000					-75,000
		UAF							75,000		75,000					-75,000
TWC/Spectrum (Now Charter)	No	UAF							F00 000		F00 000					F00.000
									500,000		500,000					-500,000
225 Bured Birrar Neighborhood		-														
325 - Broad River Neighborhood	improvement	.S											1			
% CE Place Holder									5,000		5,000					-5,000
AT&T-D																
Charter/ TWC/ Spectrum																
City of Columbia - Sewer																
City of Columbia - Water																
City of Columbia - Water SCE&G - Distribution	No	NCL	07/01/16							5,000	5,000					-5,000
City of Columbia - Water SCE&G - Distribution SCE&G Gas	No No	NCL UAF	07/01/16 07/01/16							5,000	5,000					-5,000
City of Columbia - Water SCE&G - Distribution										5,000	5,000					-5,000
City of Columbia - Water SCE&G - Distribution SCE&G Gas									5,000							-5,000 -10,000
City of Columbia - Water SCE&G - Distribution SCE&G Gas SCE&G Gas High Pressure									5,000							
City of Columbia - Water SCE&G - Distribution SCE&G Gas SCE&G Gas High Pressure 275 - Broad River Rd Widening	No	UAF							5,000							
City of Columbia - Water SCE&G - Distribution SCE&G Gas SCE&G Gas High Pressure 275 - Broad River Rd Widening AT&T-D	No	UAF								5,000	10,000					-10,000
City of Columbia - Water SCE&G - Distribution SCE&G Gas SCE&G Gas High Pressure 275 - Broad River Rd Widening AT&T-D City of Columbia - Water	Yes Yes	UAF UAF UAF								5,000						
City of Columbia - Water SCE&G - Distribution SCE&G Gas SCE&G Gas High Pressure 275 - Broad River Rd Widening AT&T-D City of Columbia - Water Level 3/ CenturyLink	No	UAF UAF UAF NCL							1,620,300	5,000	10,000					-10,000
City of Columbia - Water SCE&G - Distribution SCE&G Gas SCE&G Gas High Pressure 275 - Broad River Rd Widening AT&T-D City of Columbia - Water	Yes Yes	UAF UAF UAF							1,620,300	5,000	10,000					-10,000
City of Columbia - Water SCE&G - Distribution SCE&G Gas SCE&G Gas High Pressure 275 - Broad River Rd Widening AT&T-D City of Columbia - Water Level 3/ CenturyLink Mid-Carolina Electric Cooperative	Yes Yes No	UAF UAF UAF NCL							1,620,300	5,000	10,000					-10,000
City of Columbia - Water SCE&G - Distribution SCE&G Gas SCE&G Gas High Pressure 275 - Broad River Rd Widening AT&T-D City of Columbia - Water Level 3/ CenturyLink Mid-Carolina Electric	Yes Yes No	UAF UAF UAF NCL							1,620,300	5,000 1,620,300 1,347,500	10,000 3,240,600 2,695,000					-10,000
City of Columbia - Water SCE&G - Distribution SCE&G Gas SCE&G Gas High Pressure 275 - Broad River Rd Widening AT&T-D City of Columbia - Water Level 3/ CenturyLink Mid-Carolina Electric Cooperative	Yes Yes No Yes	UAF UAF UAF NCL UAF							1,620,300	5,000 1,620,300 1,347,500	10,000					-10,000
City of Columbia - Water SCE&G - Distribution SCE&G Gas SCE&G Gas High Pressure 275 - Broad River Rd Widening AT&T-D City of Columbia - Water Level 3/ CenturyLink Mid-Carolina Electric Cooperative PBT Telecom (Comporium)	Yes Yes Yes No Yes	UAF UAF NCL UAF							1,620,300	5,000 1,620,300 1,347,500	10,000 3,240,600 2,695,000					-10,000 -3,240,600 -2,695,000
City of Columbia - Water SCE&G - Distribution SCE&G Gas SCE&G Gas High Pressure 275 - Broad River Rd Widening AT&T-D City of Columbia - Water Level 3/ CenturyLink Mid-Carolina Electric Cooperative PBT Telecom (Comporium) Richland County Utilities - Sewer	Yes Yes No Yes No No No	UAF UAF UAF NCL UAF NCL UAF							1,620,300 1,347,500 808,500	5,000 1,620,300 1,347,500 808,500	10,000 3,240,600 2,695,000					-10,000 -3,240,600 -2,695,000
City of Columbia - Water SCE&G - Distribution SCE&G Gas SCE&G Gas High Pressure 275 - Broad River Rd Widening AT&T-D City of Columbia - Water Level 3/ CenturyLink Mid-Carolina Electric Cooperative PBT Telecom (Comporium) Richland County Utilities - Sewer SCE&G - Distribution SCE&G Gas	Yes Yes No Yes No No No	UAF UAF NCL UAF NCL UAF NCL							1,620,300 1,347,500 808,500	5,000 1,620,300 1,347,500 808,500	10,000 3,240,600 2,695,000 1,617,000					-10,000 -3,240,600 -2,695,000 -1,617,000
City of Columbia - Water SCE&G - Distribution SCE&G Gas SCE&G Gas High Pressure 275 - Broad River Rd Widening AT&T-D City of Columbia - Water Level 3/ CenturyLink Mid-Carolina Electric Cooperative PBT Telecom (Comporium) Richland County Utilities - Sewer SCE&G - Distribution	Yes Yes No Yes No No No No	UAF UAF UAF NCL UAF NCL UAF NCL UAF							1,620,300 1,347,500 808,500	5,000 1,620,300 1,347,500 808,500 1,113,750	10,000 3,240,600 2,695,000 1,617,000					-10,000 -3,240,600 -2,695,000 -1,617,000

			For	m/Letter Sta	atus	Relocation	on Status		Baseline Co	st Estimat	e		Forecast/A	Actual Cost		
Name	Prior Rights	*Form Type		Final Form Utility		Start	Complete	DOT	County	Utility	Total	DOT	County	Utility	Total	Variance
AT&T-D																
Charter/ TWC/ Spectrum																
City of Columbia - Sewer																
City of Columbia - Traffic Signal																
City of Columbia - Water																
SC State Government																
SCE&G - Distribution									350,000		350,000					-350,00
SCE&G Gas																
Spirit Communications	No	NCL							250.000		252.000					250.00
									350,000		350,000					-350,00
327 - Candlewood Neighborhood % CE Place Holder	Improvemen	ts							7,630		7,630					-7,63
AT&T-D	No	NCL							7,030		7,030					-7,03
Charter/ TWC/ Spectrum	No	NCL														
	No	NCF														
City of Columbia - Water	No	UAF														
Ni America (Palmetto of	INO	UAF														
Richland County)	NI-	UAF														
SCE&G - Distribution	No															
SCE&G Gas	No	UAF							7,630		7,630					-7,63
276 - Clemson Rd Widening									,,,,,,		.,,,,,,					.,,,,,
AT&T-D	No	NCL				10/15/17	02/01/18									
Charter/ TWC/ Spectrum	No	NCL			12/02/16	03/01/18	04/01/18									
City of Columbia - Traffic Signal	No	UAF														
City of Columbia - Water	Yes	UAF				09/02/17	02/28/18		1,393,800		1,393,800					-1,393,80
NI America (Palmetto Utilities)	Yes	UAF				09/01/17	11/15/17		360,291		360,291					-360,29
Richland School District Two	No	NCL		03/28/17		06/01/17	07/01/17									
SCE&G - Distribution	Yes	UAF				11/02/17	02/01/18		239,066		239,066					-239,06
SCE&G Gas	No	NCL				05/15/17	06/15/17									
Spirit Communications	No	NCL				02/01/18	03/01/18									
									1,993,157		1,993,157					-1,993,15
295 - Clemson Rd. and Sparklebe	rry Ln. (to Ma	llet Hill Rd.) In	tersection													
% CE Place Holder																
AT&T-D	No	NCL														
City of Columbia - Water	No	NCL							345,000		345,000					-345,00
East Richland County Public Servce District (ERCPSD)	No	NCL														
SCDOT - Fiber	No	NCL														
SCE&G - Distribution	No	NCL														
SCE&G - Transmission	No	UAF							150,000		150,000					-150,00
SCE&G Gas	No	NCL							3.2,230		12,220					
TWC/Spectrum (Now Charter)	No	NCL														

			For	m/Letter St		Relocat	ion Status		Baseline Co	st Estimat	e		Forecast/	Actual Cost		
Name	Prior Rights	*Form Type	To Utility	Final Form Utility	Form to County	Start	Complete	DOT	County	Utility	Total	DOT	County	Utility	Total	Variance
					_				495,000		495,000					-495,000
													'			
326 - Decker Blvd/Woodfield Par	rk Neighborho	od Improvem	ents													
% CE Place Holder									1,105,061		1,105,061					-1,105,06
AT&T-D																
Charter/ TWC/ Spectrum																
City of Columbia - Sewer																
City of Columbia - Water																
East Richland County Public Servce District (ERCPSD)																
Richland School District Two																
SCDOT - Traffic Signal																
SCE&G - Distribution																
SCE&G Gas																
									1,105,061		1,105,061					-1,105,061
747 - Dirt Road Paving Package "	1"															
% CE Place Holder																
AT&T-D																
Charter/ TWC/ Spectrum																
East Richland County Public Servce District (ERCPSD)																
Level 3/ CenturyLink																
MCI																
Mid-Carolina Electric Cooperative																
Richland County Utilities - Sewer																
SCE&G - Distribution																
SCE&G Gas																
297 - Garners Ferry Rd. and Harn	non Pd Intore	ection														
% CE Place Holder	ilon ita. miters	Cetion														
% CE Place Holder									42,950		42,950					-42,950
AT&T-D									42,330		42,330					-42,330
CenturyLink																
Charter/ TWC/ Spectrum																
City of Columbia - Sewer																
City of Columbia - Sewer																
Level 3/ CenturyLink		NCF														
SCE&G - Distribution		UAF											11,629		11,629	11,629
SCE&G - Distribution SCE&G Gas		UAF											11,029		11,029	11,625
Spirit Communications																
Spirit Communications									42,950		42,950		11,629		11,629	-31,321
									42,950		42,950		11,629		11,629	-31,321

ıvame	Prior Rights	*Form Type	P T_	Form/Letter S Final Form	Status Form το County		on Status Complete	DOT	Baseline Co County	st Estimate Utility	Total	Forecast/ DOT	Actual Cost County	Utility	Total	variance
164 - Harrison Road Sidewalk (Tura Natah Da	to Forest F	١١													
% CE Place Holder	I WO NOTCH KO	. to Forest L	л.)						107,935		107,935					-107,93
		NCL							107,935		107,935)				-107,93
AT&T-D	NI	UAF														
AT&T-D Charter/ TWC/ Spectrum	No No	NCL		02/14/18												
City of Columbia - Sewer	No	NCL		02/14/16												
City of Columbia - Sewer	No	NCL														
SCE&G - Distribution	Yes	UAF											155,210		155,210	155,21
SCE&G - Distribution	No	NCL											155,210		155,210	155,21
SCE&G Gas	INO	NCL							107,935		107,935	5	155,210		155,210	47,27
												1				,
321 - Innovista Transportation			ne Street	Phase 2												
AT&T-D	No	UAF							40,000		40,000					-40,00
Charter/ TWC/ Spectrum	No	NCL							40,000		40,000					-40,00
City of Columbia - Traffic Signal		UAF							350,000		350,000					-350,00
City of Columbia - Water	No	UAF							150,000		150,000					-150,00
Level 3/ CenturyLink	No	NCL							40,000		40,000)				-40,00
MCI	Yes	NCF														
SCE&G - Distribution	No	UAF							700,000		700,000)	811,327		811,327	111,32
SCE&G Gas	No	NCL														
Spirit Communications	No	NCL							40,000		40,000					-40,00
Street Lighting	Yes	UAF							150,000		150,000)				-150,00
University of South Carolina	No	UAF							60,000		60,000)				-60,00
									1,570,000		1,570,000)	811,327		811,327	-758,67
279 - Lower Richland Blvd Wide	ening															
% CE Place Holder	- U								300,000		300,000)				-300,00
City of Columbia - Water	No	NCL							,							,
SCE&G - Distribution	No	NCL														
									300,000		300,000)				-300,00
280 - North Main Street Widen AT&T-D	ing No	NCL		01/25/16		02/20/17	08/15/17									
City of Columbia - Traffic Signal	-	NCL		01/25/10					2.454.064		2 151 061					2 151 00
	No No	NCL					11/30/18		3,151,061	F 704 70C	3,151,061					-3,151,06
City of Columbia - Water							04/25/19			5,784,706	5,784,706	0				-5,784,70
DukeNet (Time Warner Cable)	No	NCL					06/01/17		4.050.354		4.050.354					4.050.35
Level 3/ CenturyLink	No	NCL					11/30/18		1,050,354		1,050,354					-1,050,35
SCE&G - Distribution	No	NCL				07/01/16	08/15/17		8,268,929		8,268,929	,				-8,268,92
SCE&G - Transmission	Yes	NCF		02/44/45		05/45/47	00/45/47									
SCE&G Gas	No	NCL		02/11/16			08/15/17		2.427.000		2.427.555					2 427 22
Street Lighting	No	UAF					09/18/19		3,137,003		3,137,003					-3,137,00
TWC/Spectrum (Now Charter)	No	NCL				06/15/17	11/30/18		1,050,354		1,050,354					-1,050,35
									16,657,701	5,784,70622,4	42,407				- 22,442,407	

			For	m/Letter Sta		Relocat	ion Status		Baseline Co	st Estimate			Forecast/	Actual Cost		
Name	Prior Rights	*Form Type	To Utility	Final Form Utility	Form to County	Start	Complete	DOT	County	Utility	Total	DOT	County	Utility	Total	Variance
301 - North Springs Rd. and Harri	ngton Rd. Into	ersection														
% CE Place Holder	Ington ital inte								48,920		48,920					-48,92
AT&T-D									10,320		10,320					10,32
Charter/ TWC/ Spectrum																
City of Columbia - Water																
NI America (Palmetto Utilities)																
Richland School District Two		NCF														
SCE&G - Distribution		1401														
SCE&G Gas																
30200 003									48,920		48,920					-48,92
178 - Percival Road Sidewalk (For	est Dr to Nor	tnsnore Rd, pi	eviously De	ecker Blvd)					220 600		220 000					220.60
% CE Place Holder									220,680		220,680					-220,68
AT&T-D	No	UAF														
City of Columbia - Sewer	No	UAF														
City of Columbia - Water	No	UAF														
Richland County Utilities - Sewer	No	NCL														
SCE&G - Distribution	No	UAF														
SCE&G Gas	No	UAF														
Spirit Communications	No	NCL														
TWC/Spectrum (Now Charter)	No	NCL														
									220,680		220,680					-220,680
281 - Pineview Rd Improvements		1101														
AT&T-D	No	NCL														
AT&T-T	No	NCL														
CenturyLink	No	NCF														
Charter/ TWC/ Spectrum	No	NCL														
City of Columbia - Sewer									114,669							-229,338
City of Columbia - Water	Yes	UAF							1,780,447	1,780,447	3,560,895					-3,560,895
Level 3/ CenturyLink	No	NCL														
MCI	No	NCL														
SCE&G - Distribution	Yes	UAF							2,550,000		2,550,000					-2,550,000
SCE&G - Transmission	Yes	UAF														
SCE&G Gas	No	NCL														
Spirit Communications	No	NCL														
									4,445,116	1,895,116	6,340,233					-6,340,233
180 - Polo Rd Sidewalk (Mallet Hi	ill Rd to Alnin	e Rd)														
% CE Place Holder	Nu to Aipilli	- nuj							131,418		131,418					-131,418
AT&T-D	Voc	NCI							131,418		151,418					-131,41
	Yes	NCL														
City of Columbia - Water	Yes	UAF														
East Richland County Public Servce District (ERCPSD)		NCF														

				m/Letter Sta	atus	Relocat	ion Status	Baseline Cost Estimate				Forecast/Actual Cost				
Name	Prior Rights	*Form Type	To Utility	Final Form Utility	Form to County	Start	Complete	DOT	County	Utility	Total	DOT	County	Utility	Total	Variance
Level 3/ CenturyLink	No	NCF														
Richland School District Two	No	UAF														
SCE&G - Distribution	Yes	UAF												8,556	8,556	8,55
SCE&G Gas	No	NCL														
Spirit Communications																
TWC/Spectrum (Now Charter)	No	NCL														
									131,418		131,418			8,556	8,556	-122,86
282 - Polo Rd Widening																
% CE Place Holder									800,000		800,000					-800,000
AT&T-D	Yes	UAF									,					,
Charter/ TWC/ Spectrum		0														
City of Columbia - Water	Yes	UAF														
SCE&G - Distribution	Yes	UAF														
									800,000		800,000					-800,000
303 - Screaming Eagle Rd. and P	ercival Rd. Inte	ersection														
% CE Place Holder									115,903		115,903					-115,90
AT&T-D	No	NCL														
SCE&G - Distribution																
									115,903		115,903					-115,90
202 Chan Bd Widoning																
283 - Shop Rd Widening % CE Place Holder																
AT&T-D	No	NCL							405.000		405.000					-495,000
	No								495,000		495,000					-495,000
AT&T-T	No	NCL														
CenturyLink	No	NCL														
Charter/ TWC/ Spectrum									4.045.000	4 0 4 5 0 0 0	2 000 000					2 000 00
City of Columbia - Sewer	V	1105								1,045,000						-2,090,000
City of Columbia - Water	Yes	UAF							4,427,500	3,932,500	8,360,000					-8,360,00
East Richland County Public Service District (ERCPSD)	No	UAF														
Level 3/ CenturyLink	No	NCL														
SC State Government	No	NCL														
SCDOT - Fiber	Yes	UAF														
SCE&G - Distribution	Yes	UAF	08/09/17						1,350,250	1,350,250	2,700,500					-2,700,500
SCE&G - Transmission											. , -					. ,
SCE&G Gas	No	NCL							515,650	1,749,000	2,264,650					-2,264,650
SCE&G Gas High Pressure	No	NCL							.,	,	, , ,					, , , , , , , , , , , , , , , , , , , ,
Spirit Communications	No	NCL														
University of South Carolina	No	NCL														
,		-							7,833,400	8,076,750	15,910,150					-15,910,15
290 - Shop Road Extension Phas		NC		07/24/45		02/04/45	02/04/46									
AT&T-D	No	NCL		07/24/15		02/01/16	03/01/16									

			Form/Letter Status		Relocation	on Status		Baseline Cost Estimate				Forecast/Actual Cost				
Name	Prior Rights	*Form Type	To Utility	Final Form Utility	Form to County	Start	Complete	DOT	County	Utility	Total	DOT	County	Utility	Total	Variance
AT&T-D	No	NCL		08/27/15	08/27/15	12/28/16	02/15/17									
City of Columbia - Water	Yes	UAF					05/31/17		212,654	281,890	494,544					-494,54
Level 3/ CenturyLink	No	NCL					02/15/17									
SCE&G - Distribution	Yes	UAF	08/14/15				01/25/17		142,094	17,476	159,570					-159,57
SCE&G - Transmission	Yes	UAF		08/13/15					3,400		3,400					-3,40
SCE&G Gas	No	NCF							·		·					
									358,148	299,366	657,514					-657,51
324 - Shop Road Extension Phase	2															
AT&T-D																
CenturyLink																
Charter/ TWC/ Spectrum																
City of Columbia - Sewer																
City of Columbia - Water																
CSX Traffic Fiber																
Dominion Carolina Gas Transmission																
Level 3/ CenturyLink																
MCI																
Richland County Utilities - Sewer																
SCE&G - Distribution																
SCE&G Gas																
SCE&G Gas High Pressure																
Spirit Communications																
589 - Sidewalk Package "S6"																
SCE&G - Distribution	Yes	UAF							6,015		6,015					-6,01
									6,015		6,015					-6,01
318 - Southeast Richland Neighb	orhood Impro	vements														
AT&T-D	No	UAF														
CenturyLink	No	NCL														
Charter/ TWC/ Spectrum	No	NCL			02/07/18				86,900		86,900			86,900	86,900	
City of Columbia - Sewer		UAF							59,200	35,200	94,400			.,	-,,-	-94,40
City of Columbia - Sewer		NCL							11,200	22,230	2 1, 130					2 ., .0
City of Columbia - Water	No	UAF							1,650	1,650	3,300					-3,30
Level 3/ CenturyLink	No	UAF							2,000	2,000	5,000					5,50
Palmetto Net - Spirit	No	UAF														
SCE&G - Distribution	Yes	UAF	06/23/17						144,480	48,160	192,640					-192,64
SCE&G - Transmission	No	UAF	22, 20, 27						, .50	. 3,200	,0.0					
SCE&G Gas	No	UAF														
Spirit Communications	.,,	5711														
									292,230		377,240			86,900	86,900	-290,34

Name			Form/Letter Status		Relocat	ion Status	Baseline Cost Estimate				Forecast/Actual Cost					
	Prior Rights	*Form Type		Final Form Utility		Start	Complete	DOT	County	Utility	Total	DOT	County	Utility	Total	Variance
284 - Spears Creek Church Rd W	idening															
% CE Place Holder									2,400,000		2,400,000		3,225,000		3,225,000	825,00
AT&T-D		UAF											150,000		150,000	
AT&T-D																,
Charter/ TWC/ Spectrum																
City of Columbia - Traffic Signal																
City of Columbia - Water																
Fairfield/Truvista																
Communications																
MCI																
NI America (Palmetto Utilities)																
Richland School District Two																
SCE&G - Distribution																
SCE&G Gas																
SCE&G Gas High Pressure																
o a a construight of the construint of the const									2,400,000		2,400,000		3,375,000		3,375,000	975,00
						1			, , , , , , , ,		,,		-//		-//	,
187 - Sunset Sidewalk (Elmhurst	Road to River	Drive)														
% CE Place Holder									114,965		114,965					-114,96
AT&T-D	No	NCL							,	1,000	-					-1,00
City of Columbia - Sewer	No	NCL														
City of Columbia - Water	No	NCL								85,000	85,000					-85,00
SCE&G - Distribution	No	NCL								15,000						-15,00
SCE&G Gas	No	NCL								25,000						-25,00
Spirit Communications	No	NCL														
TWC/Spectrum (Now Charter)	No	NCL														
,,,,,,,,,,,,,,,,,,,,,,,,,,,,,,,,,,,,,,,									114,965	126,000	240,965					-240,96
									,	-,	.,					-,
144 - Three Rivers Greenway Ext	tension Ph. 1															
% CE Place Holder									5,000		5,000					-5,00
City of Columbia - Sewer	Yes	NCF							, ,							,
City of Columbia - Water	Yes	NCF														
Level 3/ CenturyLink	Yes	NCF														
Santee Cooper - Transmission	Yes	UAF														
SCE&G - Distribution																
SCE&G - Transmission	Yes	NCF														
77777	103	1101							5,000		5,000					-5,00
									3,000		3,000					3,00

CONSTRUCTION PROCUREMENT SUMMARY

Project Name	Project Type	Procurement Advertisement Date	Contractor	Contract Amount / Estimate	Notice-to- Proceed Date	Construction Status
¹ 2014 Dirt Road Paving Package "A"	Dirt Road	13-Mar-2014	-	-	-	No Award
¹ 2014 Dirt Road Paving Package "B"	Dirt Road	31-Mar-2014	Lane Construction	1,066,720.61	10-Jun-2014	Complete
¹ 2014 Dirt Road Paving Package "C"	Dirt Road	1-May-2014	Eagle Construction	1,079,265.46	27-Jun-2014	Complete
¹ 2014 Dirt Road Paving Package "D"	Dirt Road	19-Jun-2014	Lane Construction	760,547.74	13-Aug-2014	Complete
2014 Dirt Road Paving Package "E"	Dirt Road	2-Oct-2014	C.R. Jackson, Inc.	494,521.47	22-Jan-2015	Complete
2014 Resurfacing Package "A"	Resurfacing	23-Oct-2014	Sloan Construction Company	966,171.65	23-Feb-2015	Complete
2014 Resurfacing Package "B"	Resurfacing	23-Oct-2014	Sloan Construction Company	1,204,393.90	12-Mar-2015	Complete
2014 Resurfacing Package "C"	Resurfacing	18-Dec-2014	Carolina Bridge Company, Inc.	1,182,876.63	1-Jun-2015	Complete
Innovista - Greene Street Ph 1	Special	18-Dec-2014	LAD Corp.	13,014,182.98	11-May-2015	Complete
Broad River Rd. and Rushmore Rd. Intersection	Intersection	8-May-2015	C.R. Jackson, Inc.	879,200.00	28-Sep-2015	Complete
Clemson Rd. and Rhame Rd./North Springs Rd.	Intersection	8-May-2015	C.R. Jackson, Inc.	2,660,860.00	28-Sep-2015	Complete
Farrow Rd. and Pisgah Church Rd. Intersection	Intersection	8-May-2015	C.R. Jackson, Inc.	1,469,740.00	28-Sep-2015	Complete
Kennerly Rd. and Coogler Rd./Steeple Ridge Rd.	Intersection	8-May-2015	C.R. Jackson, Inc.	1,971,536.50	28-Sep-2015	Complete
North Springs Rd. and Risdon Way Intersection	Intersection	8-May-2015	C.R. Jackson, Inc.	1,370,700.00	28-Sep-2015	Complete
Summit Pkwy and Summit Ridge Dr Intersection	Intersection	8-May-2015	C.R. Jackson, Inc.	1,049,104.94	28-Sep-2015	Complete
Lincoln Tunnel Greenway	Greenway	31-Jul-2015	AOS Specialty Contractors, Inc.	1,177,129.96	23-Nov-2015	Complete
2015 Dirt Road Paving Package "F" (Jouster St.)	Dirt Road	21-Oct-2015	Armstrong Contractors, LLC	127,504.15	21-Mar-2016	Complete
2015 Sidewalk Package "S1"	Sidewalk	23-Oct-2015	Armstrong Contractors, LLC	98,548.72	29-Feb-2016	Complete
2015 Sidewalk Package "S2"	Sidewalk	18-Nov-2015	CBD Inc.	148,257.31	28-Apr-2016	Complete
2016 Resurfacing Package "D"	Resurfacing	18-Nov-2015	-	-	-	No Award
2015 Sidewalk Package "S4"	Sidewalk	15-Dec-2015	Orion Construction Co.	69,797.69	2-May-2016	Complete
2016 Resurfacing Package "E"	Resurfacing	22-Jan-2016	-	-	-	No Award
2016 Resurfacing Package "F"	Resurfacing	22-Jan-2016	-	-	-	No Award
2016 Resurfacing Package "G"	Resurfacing	1-Mar-2016	-	-	-	No Award
2016 Resurfacing Package "H"	Resurfacing	1-Mar-2016	Lane Construction	\$5,730,297.39	13-Oct-2016	Complete
² Riverbanks Zoo Transportation-Related Projects 1	Special	-	Rodgers Builders, Inc.	2,976,495.00	-	Complete
³ Hardscrabble Road Widening	Widening	-	Palmetto Corp. of Conway, Inc.	29,860,800.00	-	Underway
North Main Street Widening	Widening	3-Jun-2016	-	-	-	No Award
Sidewalk Package "S5"	Sidewalk	19-Jul-2016	Armstrong Contractors, LLC	104,789.76	16-Jan-2017	Complete
Shop Road Extension Phase 1	Special	20-Jul-2016	McClam and Associates	25,963,674.40	12-Feb-2017	
Bluff Road Widening Phase 1	Widening	8-Aug-2016	Cherokee, Inc.	5,594,406.93	5-Dec-2016	Complete
Sidewalk Package "S3"	Sidewalk	15-Aug-2016	Orion Construction Co.	252,931.80	30-Jan-2017	Complete

January 2021

North Main Street Widening (re-advertise)	Widening	26-Sep-2016	L-J Incorporated	36,772,698.57	9-Feb-2017	Underway
Three Rivers Greenway	Greenway	13-Jan-2017	AOS Specialty Contractors, Inc.	\$6,208,832.86	24-Jul-2017	Underway

		-	_		_	-
Project Name	Project Type	Procurement Advertisement	Contractor	Contract Amount / Estimate	Notice-to- Proceed Date	Construction Status
Resurfacing Package "I"	Resurfacing	8-Feb-2017	LCI-Lineberger Construction,	855,329.74	31-Jul-2017	Complete
Resurfacing Package "J"	Resurfacing	8-Feb-2017	LCI-Lineberger Construction,	452,081.83	31-Jul-2017	Complete
Resurfacing Package "K"	Resurfacing	8-Feb-2017	LCI-Lineberger Construction,	460,472.72	31-Jul-2017	Complete
Resurfacing Package "L"	Resurfacing	8-Feb-2017	-	<u>-</u>	-	No Award
Resurfacing Package "M"	Resurfacing	15-Feb-2017	C.R. Jackson, Inc.	2,758,180.42	24-Jul-2017	Complete
Transportation Improvement Contract 1	Multi	5-May-2017	Palmetto Corp. of Conway, Inc.	5,762,753.75	28-Aug-2017	Complete
Sidewalk Package "S7"	Sidewalk	13-Oct-2017	AOS Specialty Contractors, Inc.	179,688.91	15-Jun-2018	Complete
Resurfacing Package "N"	Resurfacing	14-Nov-2017	-	-	-	No Award
Candlewood Neighborhood Improvements Ph. 2	Neighborhood	15-Dec-2017	AOS Specialty Contractors, Inc.	403,880.48	15-Jun-2018	Complete
Pedestrian Intersection Improvements Projects	Ped Improvement	11-Apr-2018	-	-	-	No Award
Sidewalk Package "S6"	Sidewalk	11-Apr-2018	Armstrong Contractors, LLC	605,926.70	1-Oct-2018	Underway
Dirt Road Package "H"	Dirt Road	18-Apr-2018	McClam and Associates	897,491.25	1-Oct-2018	Underway
Dirt Road Package "G"	Dirt Road	19-Apr-2018	McClam and Associates	723,696.15	1-Oct-2018	Underway
Sidewalk Package "S8"	Sidewalk	9-May-2018	Corley Construction	102,040.62	1-Oct-2018	Complete
Resurfacing Package "O"	Resurfacing	11-May-2018	C.R. Jackson, Inc.	1,161,605.36	5-Sep-2018	Complete
Resurfacing Package "P"	Resurfacing	4-Jun-2018	Palmetto Corp. of Conway, Inc.	3,477,238.39	19-Nov-2018	Complete
Sidewalk Package "S9"	Sidewalk	1-Aug-2018	Orion Construction Co.	201,405.00	18-Mar-2019	Complete
Pedestrian Intersection Improvements (re-advertise)	Ped Improvement	29-Aug-2018	AOS Specialty Contractors, Inc.	697,886.48	15-Feb-2019	Complete
Candlewood Neighborhood Improvements Ph. 3	Neighborhood	17-Oct-2018	Corley Construction	\$719,845.00	18-Mar-2019	Underway
Clemson Road Widening	Widening	5-Nov-2018	C.R. Jackson, Inc.	\$10,265,200.30	28-Jan-2019	Underway
Broad River Neighborhood Improvements	Neighborhood	12-Dec-2018	Cherokee, Inc.	858,063.50	6-May-2019	Underway
Dirt Road Package "I"	Dirt Road	19-Dec-2018	R&T Grading, Inc.	952,811.84	1-May-2019	Complete
Southeast Richland Neighborhood Improvements	Neighborhood	18-Jan-2019	McClam and Associates	3,660,326.82	6-May-2019	Underway
Dirt Road Package "J"	Dirt Road	5-Mar-2019	Cherokee, Inc.	829,941.57	12-Aug-2019	Complete
Sidewalk Package "S11" (Harrison Rd and Polo Rd)	Sidewalk	16-Apr-2019	-	-	-	No Award
Resurfacing Package "Q"	Resurfacing	24-May-2019	Palmetto Corp. of Conway, Inc.	4,294,813.87	pending	Complete
North Springs Rd and Harrington Rd Intersection	Intersection	12-Jun-2019	Palmetto Corp. of Conway, Inc.	960,931.00	pending	Complete
Greene Street Phase II	Special	7-Aug-2019	Crowder Construction Company	16,046,190.35	pending	Underway
Polo Rd Sidewalk (Mallet Hill Rd to Alpine Rd)	Sidewalk	tentative	pending	3,000,000.00	pending	Underway

⁴ Harrison Road Sidewalk (Two Notch to Forest Dr.)	Sidewalk	tentative	pending	2,000,000.00	pending	Underway
⁴ Garners Ferry Rd. and Harmon Rd. Intersection	Intersection	tentative	pending	700,000.00	pending	pending
⁴ Screaming Eagle Rd. and Percival Rd. Intersection	Intersection	tentative	pending	2,000,000.00	pending	pending
Project Name	Project Type	Procurement Advertisement	Contractor	Contract Amount / Estimate	Notice-to- Proceed Date	Construction Status
⁴ Clemson Rd Sidewalk (Longtown Rd to Two Notch)	Sidewalk	tentative	pending	250,000.00	pending	pending
⁴ Atlas Rd Widening	Widening	tentative	pending	25,000,000.00	pending	pending
⁴ Blythewood Rd Widening (Syrup Mill Road to I-77)	Widening	tentative	pending	8,000,000.00	pending	pending
^{4,5} Dirt Road Paving Package "K" (4 roads)	Dirt Road	tentative	pending	2,000,000.00	pending	pending
^{4,5} Resurfacing Package "R" (45 roads)	Resurfacing	tentative	pending	5,100,000.00	pending	pending
⁴ Decker/Woodfield Neighborhood - Faraway	Neighborhood	tentative	pending	400,000.00	pending	pending
Total Contract To-Date				250,033,788.4	7	

¹ Project procured by Richland County.

² Project procured and managed by Riverbanks Zoo. Value in Contract Amount column is Richland Penny funding commitment to-date.

³ Project procured and managed by South Carolina Department of Transportation (SCDOT). Value in Contract Amount column is Richland Penny funding commitment to-date.

⁴ Projects prepared for advertisement prior to November 2019 have been included and shown as tentative awaiting County staff and/or County Council decision to advertise.

⁵ The number of roads in this Package are tentative. Estimated cost pending final package determination.