

TABLE OF CONTENTS

PRC	OGRAM OVERVIEW	4
PRC	OGRAM MANAGEMENT SUMMARY	4
PRC	OGRAM FINANCIAL SUMMARY	6
WIE	DENINGS	7
	ATLAS ROAD WIDENING	8
	272 BLUFF ROAD PHASE 2 IMPROVEMENT	9
	BLYTHEWOOD ROAD WIDENING (SYRUP MILL ROAD TO I-77)	10
	BLYTHEWOOD ROAD AREA IMPROVEMENTS	11
	BROAD RIVER ROAD WIDENING	12
	CLEMSON ROAD WIDENING	13
	HARDSCRABBLE ROAD WIDENING	14
	LEESBURG ROAD WIDENING	15
	LOWER RICHLAND BLVD. WIDENING	16
	N. MAIN ST. WIDENING	17
	PINEVIEW ROAD WIDENING	18
	POLO ROAD WIDENING	19
	SHOP ROAD WIDENING	20
	SPEARS CREEK CHURCH ROAD WIDENING	21
INT	ERSECTIONS	22
	BULL ST. AND ELMWOOD AVE. INTERSECTION	23
	CLEMSON ROAD AND SPARKLEBERRY LANE INTERSECTION	24
	GARNERS FERRY ROAD. AND HARMON ROAD INTERSECTION	25
	NORTH SPRINGS ROAD AND HARRINGTON ROAD INTERSECTION	26
	SCREAMING EAGLE ROAD AND PERCIVAL ROAD INTERSECTION	27
SPE	CIAL	28
	SHOP ROAD EXTENSION PHASE 2	29
	INNOVISTA – GREENE ST. PHASE 2	30
	BROAD RIVER CORRIDOR NIP	31
	CRANE CREEK NIP	32
	DECKER\WOODFIELD NIP	33
	SERN NIP	34
	TRENHOLM ACRES\NEWCASTLE NIP	35
GRE	EENWAYS	36
	COLUMBIA MALL GREENWAY	37
	CRANE CREEK GREENWAY	38
	GILLS CREEK GREENWAY	39
	POLO ROAD \WINDSOR LAKE GREENWAY	40

MONTHLY PROGRESS REPORT	
SMITH\ROCKY BRANCH GREENWAY	41
THREE RIVERS GREENWAY	42
SIDEWALKS	43
ALPINE ROAD SIDEWALK (TWO NOTCH ROAD TO PERCIVAL ROAD	44
HARRISON ROAD SIDEWALK PACKAGE S12(TWO NOTCH ROAD TO FOREST DRIVE)	45
PERCIVAL ROAD SIDEWALK (FOREST DRIVE TO DECKER BLVD)	46
POLO ROAD SIDEWALK PACKAGE S13 (MALLET HILL ROAD TO ALPINE ROAD)	47
SIDEWALK PACKAGE S-10 CLEMSON ROAD PH. 1 SIDEWALK	48
SIDEWALK PROGRAM	49
SUNSET DRIVE SIDEWALK (ELMHURST ROAD TO RIVER DRIVE)	51
BIKEWAYS	52
BIKEWAY PROGRAM – ROAD DIETS	53
BIKEWAY PROGRAM – RESTRIPING	54
BIKEWAY PROGRAM – SHARED USE PATHS	56
PEDESTRIAN IMPROVEMENT PROJECTS	57
DIRT ROADS	59
DIRT ROAD PAVING PACKAGE "K"	60
DIRT ROAD PAVING PROJECTS YEARS 1 & 2	61
DIRT ROAD PAVING PROJECTS YEARS 3 & 4	62
RESURFACING	63
RESURFACING PACKAGE "P"	64
RESURFACING PACKAGE "Q"	66
TRANSPORTATION IMPROVEMENT CONTRACT 1	68
RESURFACING PACKAGE "R"	70
TRANSPORTATION IMPROVEMENT CONTRACT 2	72
COMPLETED PROJECTS	73
RIGHT-OF-WAY ACQUISITION SUMMARY	89
UTILITY SUMMARY (active projects)	91
CONSTRUCTION PROCUREMENT SUMMARY	101

DATE

PROGRAM OVERVIEW

WILES TONES	DATE
Referendum approving sales tax approved by voters	6-Nov-12
Transportation Penny Advisory Committee (TPAC) appointed by Council	9-Apr-13
Sales tax collections begin	1-May-13
Cooperative Intergovernmental Agreement (IGA) between County and SCDOT approved	7-Feb-14
Program Development Team Notice of Intent to Award issued	2-Jul-14
Richland Penny Office established	11-Aug-14
Project rankings approved by Council	7-Oct-14
Program Development Team full contract approved	3-Nov-14
2015 CTIP approved by County Council	9-Dec-14
Dirt road paving LNTP	23-Dec-14
"State of the Penny" for CY 2014 address by TPAC presented to public	26-Jan-15
Five On-Call Engineering Teams (OETs) under contract	2-Mar-15
Contract and service agreement process and procedure for OETs approved by Council	21-Apr-15
Richland Penny Program releases 2015 Annual Report	27-Jan-16
2016 CTIP approved by County Council	15-Mar-16
Richland County Council votes to transition program in-house	5-Mar-19
Program Development Team's joint venture contract ends	3-Nov-19
Greenway Re-alignment Ordinance Passed by Council, 056-19HR	7-Jan-20
Penny Project De-scope Plan Approved by Council	5-May-2020

PROGRAM MANAGEMENT SUMMARY

Program Planning and Project Development:

On March 5, 2019, Richland County Council voted to permit staff to begin the implementation of its transition of the Penny Program in-house. The Program Development Team's Joint Venture contract ended Nov. 3, 2019. Effective Nov. 4, 2019, Richland County Transportation staff has assumed full management of the program. This includes individual project management, Right-Of-Way (ROW), Utility Coordination and coordinating with stakeholders to ensure an inclusive approach to the planning and development of Richland Penny projects. These stakeholders include community leaders, other government entities, and special-interest groups and organizations. The team is currently coordinating on active projects with the following: Central Midlands Transit (COMET), the River Alliance, the University of South Carolina, the Gills Creek Watershed Association, the City of Columbia, Sustainable Midland, Town of Blythewood, and the South Carolina Department of Transportation (SCDOT).

Pre-Construction:

On May 5th Council approved to move forward with staff-recommended descopes to bring the program back within its referendum amounts. Design continues on the following projects:

- Widenings: Blythewood Area Improvements, Atlas Road, Polo Road, Spears Creek Church Road
- Intersections: Bull\Elmwood
- Neighborhood Improvements: Crane Creek and Decker Boulevard/Woodfield Park
- Special: None
- Greenways: Gills Creek, Crane Creek, Rocky Branch
- Sidewalks: Alpine Road, Sunset Drive, Percival Road, Sunset, Clemson
- Dirt Roads: Year 1-2 roads and Year 3-4 roads are evaluated and moving into design

Right-of-Way:

The Department now has a ROW Manager lined up to assist with our projects through the staff augmentation contract.

The Bull\Elmwood Intersection project requires one final ROW to be obtained before the project can begin.

Blythewood Road Widening project requires four ROWs to be obtained.

Review of Right of Way obtained for the Atlas Road Widening is underway to confirm remaining requirements. Review and acquisition of Year 1-2 and Year 3-4 roads.

Procurement:

Dirt Road Package K advertised. Bids close November 16. Faraway Sidewalk Advertised. Bids close November 2. Resurfacing Package R to be advertised, the bid opening will be held on Nov. 2, 2020. Bid Package is being finalized for Clemson Road Ph. 1 Sidewalk.

Construction:

Construction continues on the following projects:

- 1. Clemson Road Widening
- 2. Southeast Richland Neighborhood Improvements (SERN)
- 3. Dirt Road Package "J" (6 roads)
- 4. Three Rivers Greenway
- 5. North Main Street Widening
- 6. Hardscrabble Road Widening
- 7. Sidewalk Package "S6" (Magnolia Street and School House Road)
- 8. Polo Road SUP
- 9. Harrison Road Sidewalk Project
- 10. Innovista Greene St. Ph. II
- 11. North Springs/Harrington Intersection

Financial Management:

A bonding model was received from the County financial advisors in July 2019. Based on the data provided, the PDT finalized the draft 2019 CTIP and quarterly financial cost estimates, cash flow plans and expenditure summaries and submitted to the County in August 2019.


A partial payback bonding model was developed between County Staff and the County financial advisors in the Fall of 2019. The partial payback option was approved by County Council and a Bond Anticipation Note (BAN) was sold by the County in the amount of \$125,000,000 in February 2020. \$55,250,000 of the BAN was used to pay back the previous BAN and interest. The remaining money is available for program costs.

Fiscal Year 21 budget approved for \$66,811,475.01.

PROGRAM FINANCIAL SUMMARY

REVENUES	PREVIOUS PERIOD	CURRENT PERIOD	TO DATE
Federal Funds	\$13,162,981.96	\$0.00	\$13,162,981.96
State Funds	\$98,850.00	\$0.00	\$98,850.00
Sales Tax Collections	\$501,075,656.02	\$0.00	\$501,075,656.02
Other Sources	\$6,034.768.32	\$24,032.22	\$6,058,800.54
Interest earned	\$4,018,279.05	\$11,517.23	\$4,029,796.28
Total Revenue	\$524,390,535.35	\$35,549.45	\$524,426,084.80

EXPENSES	PREVIOUS PERIOD	CURRENT PERIOD	TO DATE
CMRTA (COMET)	\$134,858,468.57	\$5,582,888.71	\$140,441,357.28
Mitigation Bank	\$16,254,346.42	\$0.00	\$16,254,346.42
Bond Debt Service	\$3,363,042.05	\$0.00	\$3,363,042.05
County Transportation	\$5,081,602.64	\$76,906.69	\$5,158,509.33
County OSBO/SLBE	\$990,992.97	\$0.00	\$990,992.97
PDT LNTP	\$2,168,175.75	\$0.00	\$2,168,175.75
PDT Operations	\$5,498,473.47	\$0.00	\$5,498,473.47
Dirt Road Paving Management	\$3,784,959.96	\$0.00	\$3,784,959.96
Planning and Delivery	\$24,246,625.07	\$39,973.09	\$24,286,598.16
Design	\$52,438,490.94	\$120,119.90	\$52,558,610.84
Right-Of-Way	\$10,216,152.02	\$0.00	\$10,216,152.02
Utilities	\$22,219,554.85	\$0.00	\$22,219,554.85
Construction	\$181,667,409.57	\$1,287,772.56	\$182,955,182.13
Total Expenses	\$462,788,294.28	\$7,107,660.95	\$469,895,955.23



ATLAS ROAD WIDENING

Project 271 | Districts 10, 11

SCOPE

The revised descope recommends a widening Atlas Road from 2 lanes to 5 lanes between Shop Road and Garners Ferry Road and to include pedestrian improvements only between Bluff Road and Shop Road.



SCDOT PIN: P029310 Project Length: 2.80 mi District: 10,11 PM: Jeff McNesby Design: Cox & Dinkins, Inc.

SCHEDULE

ACTIVITY NAME	BASELINE START	FORECAST/ ACTUAL START	BASELINE FINISH	FORECAST/ ACTUAL FINISH
Design	12-Jan-2015	12-Jan-2015	27Apr-2017	10-May-2019
Right of Way	01-Aug-2016	09-Sept-2016	28-Apr-2017	07-May-2019
Utilities	01-Aug-2016	09-Sept-2016	09-Sept-2018	30-Oct-2020
Construction	03-Oct-2017	01-Sept-2021	30-Mar-2020	01-June-2023

COST STATUS

PHASE	*2021 Q2 ESTIMATE	EXPENDED TO DATE
Personnel	\$1,100,000.00	\$1,000,102.22
Professional Srvs	\$2,301,635.53	\$1,964,061.15
Right of Way	\$3,500,000.00	\$3,221,834.95
Construction	\$29,398,364.47	\$1,551,138.36

PUBLIC STATUS – Design is 99% complete. This project will be broken into two phases: phase 1 will be the widening from Shop to Garners Ferry and phase 2 will be the pedestrian improvements between Bluff and Shop. The Norfolk Southern and CSX Transportation railroad agreements have been fully executed. Updated Phast 1 construction plans have been submitted to SCDOT.

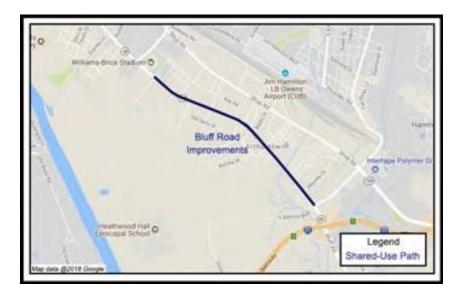
Activities since last period: CSX railroad permit applications under review by City of Columbia legal dept. Norfolk Southern railroad permit application under review by railroad. OET finalized construction plans ans submitted to SCDOT. Consultants working on water supply/wastewater plans. ROW negotiations underway by attorneys. Activities for next period: SCDOT expected to issue permit to construct. Project Manager will meet with county attorneys to prepare for upcoming legal matters concerning ROW acquisition. Issues and resolutions:

272 BLUFF ROAD PHASE 2 IMPROVEMENT

Project 272 | Districts 10

SCOPE

The proposed descope for this project includes installing a traffic signal at Bluff\Bluff Industrial, perform intersection improvements as needed, and then resurface the road.



SCDOT PIN: P028861 Project Length: 2.00 mi District: 10,11 PM: Kim Toney Design: Parrish & Partners, LLC

SCHEDULE

ACTIVITY NAME	BASELINE START	FORECAST/ ACTUAL START	BASELINE FINISH	FORECAST/ ACTUAL FINISH
Design				
Right of Way				
Utilities				
Construction				

COST STATUS

PHASE	*2021 Q2 ESTIMATE	EXPENDED TO DATE
Personnel	\$250,000.00	\$182,039.27
Professional Srvs	\$2,098,652.45	\$1,426,194.71
Right of Way	\$150,175.77	\$4,500.00
Construction	\$1,001,171.78	\$0

PUBLIC STATUS -

Activities since last period:

Activities for next period: Project design plans to begin based on revision to design scope. Issues and resolutions: Service Order Modification #07 project scope of work change.

MAY 2021

BLYTHEWOOD ROAD WIDENING (SYRUP MILL ROAD TO I-77)

Project 273 | Districts 2

SCOPE

The proposed scope recommends a 5-lane (4 travel lanes with a center turn lane) improvement from I-77 west to Syrup Mill Road. Provisions for bicycle and pedestrian accommodation are proposed through construction of offset, shared-use paths. This project also includes a double-lane roundabout at the intersection of Community Road and Cobblestone. Leftover funds from Blythewood Area Improvements will be moved over to cover the shortage on this project once approved by County Council.



SCDOT PIN: P030152 Project Length: 0.80 mi District: 2 PM: Mohammed Al-Tofan Design: Parrish & Partners, LLC

SCHEDULE

ACTIVITY NAME	BASELINE START	FORECAST/ ACTUAL START	BASELINE FINISH	FORECAST/ ACTUAL FINISH
Design	05-Jul-2016	05-Jul-2016	18-Mar-2019	07-Aug-2019
Right of Way	03-Aug-2018	22-Oct-2018	28-May-2019	29-Oct-2019
Utilities	03-Aug-2018	22-Oct-2018	10-Mar-2020	21-Jul-2020
Construction	10-Sep-2019	21-Jan-2020	13-Mar-2021	24-Jul-2021

COST STATUS

PHASE	*2021 Q2 ESTIMATE	EXPENDED TO DATE
Personnel	\$316,630.32	\$236,559.75
Professional Srvs	\$969,419.36	\$817,804.43
Right of Way	\$1,128,490.39	\$491,038.11
Construction	\$13,208,127.44	\$643,516.14

PUBLIC STATUS – Design is 98% complete and ROW Acquisition is 70% complete. Right of way negotiations are ongoing for the remaining properties. A service order modification for bidding and construction phase services is on-hold awaiting ROW resolutions.

Activities since last period: Right of way negotiations for the remaining properties. Reach out to the Town of Winnsboro engineer regarding their waterline conflict. There was no response to the utility coordinator emails.

Activities for next period: Continue negotiations on the ROW for remaining properties. Discuss fund transfer from Blythewood Area Improvement to this project. Prepare a project manual and a utility report through a SOM. Follow up on the waterline conflict with the Town of Winnsboro engineer. Find other contact points.

Issues and resolutions: All acquisitions have been completed, pending four (4) parcels that are under negotiation. Town of Blythewood Council approved a resolution to give the County flexibility to transfer fund from other Blythewood projects to this one. Waterline conflict with the Town of Winssboro.

BLYTHEWOOD ROAD AREA IMPROVEMENTS

Project 274 | Districts 2

SCOPE

The proposed scope recommends roadway improvements in the Blythewood Road area specific to a prioritized listing as provided by the Town of Blythewood.

- Priority #1- Widen and improve McNulty Street from Main Street to Blythewood Road;
- Priority #2- Widen, extend and improve Creech Road from Blythewood Road to Main Street;
- Priority #3- Widen and improve Blythewood Road from I-77 to Main Street;
- Priority #4- Widen and improve Blythewood Road from Syrup Mill to Fulmer Road.



SCDOT PIN: P038205 Project Length: 2.00 mi District: 2 PM: Mohammed Al-Tofan Design: Parrish & Partners, LLC

SCHEDULE

ACTIVITY NAME	BASELINE START	FORECAST/ ACTUAL START	BASELINE FINISH	FORECAST/ ACTUAL FINISH
Design	21-Aug-2018	21-Aug-2018	27-Jun-2019	14-Jun-2019
Right of Way				
Utilities				

Construction

COST STATUS

PHASE	*2020 Q4 ESTIMATE	EXPENDED TO DATE
Personnel	\$44,263.59	\$594.32
Professional Srvs	\$1,164,763.77	\$497,844.32
Right of Way	\$1,258,842.14	\$0
Construction	\$8,630,312.11	\$0

PUBLIC STATUS – Creech Rd: Preliminary plans 95%, ROW plans 85%, construction plans 5%. McNulty St: Preliminary plans 100%, ROW plans 60%, construction plans 40%

Activities since last period: The Public Information meeting for the Creech Road Extension was conducted at Doko Manor on May 26. We are currently reviewing public comments concerning the design and location fo the desired 10' multi-use path. Soil borings were collected the week of May 24 and work has begun on the geotechnical report for this project. The projected delivery of the report is the week of June 14.

Activities for next period: Receipt and review of the geotechnical report and pavement design recommendations. Also, we will be compiling the comments due by June 10 for analysis and further action.

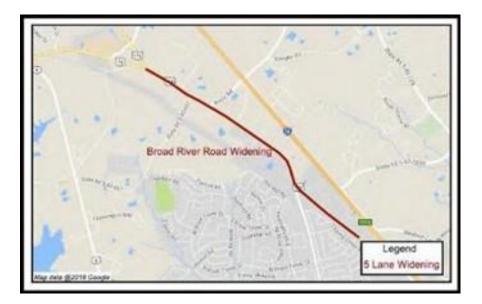
Issues and resolutions:

BROAD RIVER ROAD WIDENING

Project 275 | Districts 1

SCOPE

The proposed scope recommends a 5-lane section (4 travel lanes and a center turn lane) between Royal Tower Drive and Dutch Fork Road. Bicycle and pedestrian accommodations shall include on-street bike lanes and sidewalks.



SCDOT PIN: P029344 Project Length: 2.50 mi District: 1 PM: Jeff McNesby Design: CECS, Inc.

SCHEDULE

ACTIVITY NAME	BASELINE START	FORECAST/ ACTUAL START	BASELINE FINISH	FORECAST/ ACTUAL FINISH
Design	05-Jul-2016	05-Jul-2016	28-Jun-2021	28-Jun-2021
Right of Way	10-Jul-2020	10-Jul-2020	08-Jul-2022	08-Jul-2022
Utilities	10-Jul-2020	10-Jul-2020	15-Oct-2023	15-Oct-2023
Construction	16-Oct-2022	16-Oct-2022	15-Oct-2025	15-Oct-2025

COST STATUS

PHASE	*2021 Q2 ESTIMATE	EXPENDED TO DATE
Personnel	\$350,000.00	\$210,896.37
Professional Srvs	\$2,944,071.99	\$1393,567.57
Right of Way	\$5,220,601.75	\$0
Construction	\$21,579,771.33	\$0

PUBLIC STATUS – Based on Council's approval, this project will be descoped to widen the road to 3 lanes (2 driving lanes and a median) and also provide turning lanes at the intersections that are missing them at this time.

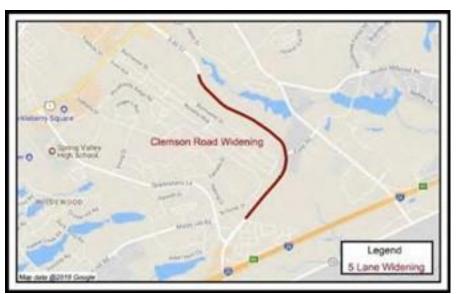
Activities since last period: Council approved descopes. Activities for next period: Reach out to OET to finalize design Issues and resolutions:

CLEMSON ROAD WIDENING

Project 276 | Districts 9, 10

SCOPE

The proposed scope recommends a 5-lane section (4 travel lanes and a center turn lane) from Old Clemson Road to Sparkleberry Crossing with shared-use paths for bicyclists and pedestrians between Old Clemson Road and Chimneyridge Drive.



SCDOT PIN: P08858 Project Length: 1.96 mi **District:** 9, 10 PM: Kim Toney Design: Holt Consulting Co., LLC Design: CR Jackson

SCHEDULE

ACTIVITY NAME	BASELINE START	FORECAST/ ACTUAL START	BASELINE FINISH	FORECAST/ ACTUAL FINISH
Design	12-Jan-2015	12-Jan-2015	15-Mar-2017	24-Aug-2018
Right of Way	16-Aug-2016	16-Aug-2016	12-May-2017	29-Sep-2017
Utilities	16-Aug-2016	16-Aug-2016	20-Oct-2018	16-Mar-2020
Construction	02-Sept-2017	28-Jan-2019	22-Aug-2020	01-Jun-2021

COST STATUS

PHASE	*2021 Q2 ESTIMATE	EXPENDED TO DATE
Personnel	\$587,138.26	\$507,260.26
Professional Srvs	\$1,724,928.86	\$1,705,661.46
Right of Way	\$598,055.00	\$584,433.51
Construction	\$13,008,324.43	\$11,116,686.34

PUBLIC STATUS – Construction is complete.

Activities since last period: Activities for next period: Final inspection and project closeout.

HARDSCRABBLE ROAD WIDENING

Project 277 | Districts 2, 7, 8, 9

SCOPE

The proposed scope includes widening Hard Scrabble Road to four travel lanes and adding a center merge/turn lane. The project will extend from Farrow Road to Kelly Mill Road. Sidewalks, bicycle lanes, and intersection improvements are included. The Richland Penny Program is funding \$29.86 million towards this \$90 million construction contract. SCDOT/ COATS is funding the remaining costs. This project is being managed by the South Carolina Department of Transportation (SCDOT) and the Richland Penny Program is providing limited CEI services.



Project Length: 7.20 mi District: 2, 7, 8, 9 PM: SCDOT Design: Palmetto Corp.

SCHEDULE

ACTIVITY NAME	BASELINE START	FORECAST/ ACTUAL START	BASELINE FINISH	FORECAST/ ACTUAL FINISH
Design				
Right of Way				
Utilities				
Construction				

COST STATUS

PHASE	*2020 Q4 ESTIMATE	EXPENDED TO DATE
Personnel	\$29,860,000.00	\$28,240,529.00
Professional Srvs		
Right of Way		
Construction		

PUBLIC STATUS – The South Carolina Department of Transportation (SCDOT) is managing this project and it is currently 50% complete. This project is scheduled for completion in Summer\Fall 2021.

Activities since last period: Activities for next period: Issues and resolutions:

LEESBURG ROAD WIDENING

Project 278 | Districts 10, 11

SCOPE

This project is being managed by the South Carolina Department of Transportation (SCDOT). The proposed improvements consist of widening Leesburg Road from a two-lane section to a five- lane section from Fairmont Road to Lower Richland Boulevard and to include sidewalks along a portion of the project. The proposed project includes two travel lanes in each direction, a two-way left turn lane, a bridge replacement over Mill Creek, intersection realignments, sidewalks, widened outside lanes, and curb and gutters. The Richland Transportation Program is funding \$4 million towards this estimated \$49 million construction contract (per the current SCDOT STIP). SCDOT/COATS will fund all remaining costs.



Project Length: 3.70 mi District: 10, 11 PM: SCDOT

SCHEDULE

ACTIVITY NAME	BASELINE START	FORECAST/ ACTUAL START	BASELINE FINISH	FORECAST/ ACTUAL FINISH
Design				
Right of Way				
Utilities				
Construction				

COST STATUS

PHASE	*2020 Q4 ESTIMATE	EXPENDED TO DATE
Personnel	\$4,000,000.00	\$0
Professional Srvs		
Right of Way		
Construction		

PUBLIC STATUS – SCDOT anticipates letting the project in Q1 of 2021. (January to March 2021)

Activities since last period: Activities for next period: Issues and resolutions: None

LOWER RICHLAND BLVD. WIDENING

Project 279 | Districts 11

SCOPE

The proposed scope recommends a 5-lane section (4 travel lanes and a center turn lane) between Rabbit Run and Garners Ferry Road and will include bicycle and pedestrian accommodations.



SCDOT PIN: P038202 Project Length: 0.60 mi District: 11 PM: Ali Eliadorani Design: Mead & Hunt

SCHEDULE

ACTIVITY NAME	BASELINE START	FORECAST/ ACTUAL START	BASELINE FINISH	FORECAST/ ACTUAL FINISH
Design	17-Sept-2018	17-Sept-2018	23-Jul-2019	
Right of Way				
Utilities				
Construction				

COST STATUS

PHASE	*2020 Q4 ESTIMATE	EXPENDED TO DATE
Personnel	\$47,713.61	\$14,260.97
Professional Srvs	\$1,122,239.83	\$329,109.30
Right of Way	\$291,860.00	\$0
Construction	\$3,538,186.56	\$0

PUBLIC STATUS – Based on Council's approval, this project will be descoped to perform intersection improvements by installing dedicated left-turn lanes at Garners Ferry and to install 5' sidewalks on both sides of the road from Rabbit Run to Garners Ferry.

Activities since last period: Council approved descopes Activities for next period: Reach out to OET to finalize design Issues and resolutions:

N. MAIN ST. WIDENING

Project 280 | Districts 4

SCOPE

The proposed scope recommends improving the existing deteriorating roadway surface by repaving, improving roadway aesthetics by using imprinted and textured pavement stamping for designated crosswalks and landscape improvements where appropriate, improving night safety with street lighting, and improving pedestrian routes and crosswalks. Other proposed improvements include relocating overhead utilities to underground. In addition to \$35.4M in funding from the Richland Transportation Penny program (\$5.4M from Intersections), this project is also being funded with a \$16.7M Tiger Grant, a \$1.3M Federal Earmark and \$5.8M from the City of Columbia for water and sewer work.



Project Length: 1.70 mi District: 4 PM: Kim Toney Design: City of Columbia Construction: L-J Construction, Inc.

SCHEDULE

ACTIVITY NAME	BASELINE START	FORECAST/ ACTUAL	BASELINE FINISH	FORECAST/ ACTUAL
		START		FINISH

Construction

COST STATUS

PHASE	*2021 Q2 ESTIMATE	EXPENDED TO DATE
Personnel Protessional Srvs	\$85,000.00 \$6,110,736.96	. \$74,471.82 \$4,555,661.41
Right of Way	\$2,120,914.09	\$1,854,704.14
Construction	\$53,686,257.62	\$46,252,739.61

* Note: Additional funding for this

project includes a \$16.7M Tiger Grant, a \$1.3M Earmark, \$5.8M from City of Columbia for water and sewer work, and \$5.4M from Richland Penny Intersections.

PUBLIC STATUS – Overall the project is 95% complete.

Activities since last period: Street lighting nearing completion in Phases IV. Landscaping in Phase IV. Traffiic Signal Installation.

Activities for next period: Roadway improvements with removal of existing concrete pavement, milling of existing asphalt pavement and asphalt placement along North Main in Phases II between Monticello Road and Hyatt Avenue. Final inspection of North Main Street Phase 3 from Parkside Drive to Kortright Street. Completion of Phase IV. Thermoplastic pavement markings in Phase 1A2 began. Asphalt pavement texturing, landscaping, and traffic signal installation. Pavement markings and signage installation. Fine grading and cleanup.

Issues and resolutions: Change Order #6 approcal and generate Change Order #7 to include North Main Street @ Monticello Rd pavement repair and replace and time extension. RFIs resolution needed. Phase 1A2 Tract #53 drainage issue at the Trestle Building. Asphalt and Concrete base pavement work from Monticello Avenue to Jackson and Fuller Avenues.

PINEVIEW ROAD WIDENING

Project 281 | Districts 10, 11

SCOPE

The proposed scope recommends a 3-lane (2 travel lanes with center turn lane) widened roadway from Bluff Road to Shop Road and a 5-lane (4 travel lanes with a center turn lane) roadway from Shop Road to Garners Ferry Road. These improvements will accommodate bicyclists through the use of 4 foot on-street bike lanes and provide for pedestrians through the use of 5 foot sidewalks constructed behind the curb.



SCDOT PIN: P029306 Project Length: 2.90 mi District: 10, 11 PM: Rasheed Muwwakkil Design: TBD

SCHEDULE

ACTIVITY NAME	BASELINE START	FORECAST/ ACTUAL START	BASELINE FINISH	FORECAST/ ACTUAL FINISH
Design				

COST STATUS

PHASE	*2020 Q4 ESTIMATE	EXPENDED TO DATE
Personnel	\$221,741.76	\$311,690.90
Professional Srvs	\$2,187,333.23	\$1,596,932.65
Right of Way	\$954,220.50	\$0
Construction	\$4,636,704.51	\$2,990.33

PUBLIC STATUS – Council approved the de-scope of the project to widen the portion of the Pineview between Shop Rd and Garners Ferry Rd to 3 lanes.

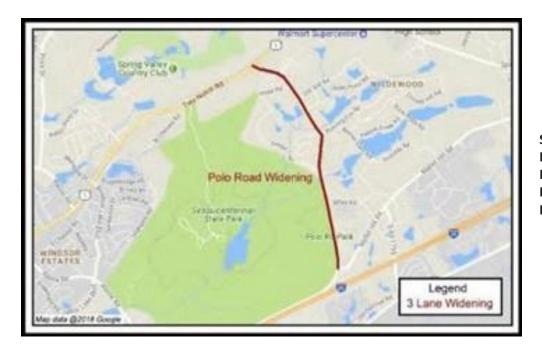
Activities since last period: The OET is adjusting the scope of the project based on comments received the County and putting together the fee estimate for the scope of services. Activities for next period: The OET will submit the scope for review. Issues and resolutions:

POLO ROAD WIDENING

Project 282 | Districts 8, 9, 10

SCOPE

The proposed scope recommends a three-lane (two lanes with center turn lane) widened roadway from Two Notch Road to Mallet Hill Road with bicycle and pedestrian accommodations. Based on Council's approval, the scope will be revised to only provide intersection improvements (turning lanes) at the locations of the four intersections (Polo Road with Two Notch Road, Running Fox Road, Miles Road, and Mallet Hill Road), and then include bikeways and 5' sidewalks.



SCDOT PIN: P038201 Project Length: 1.90 mi District: 8, 9, 10 PM: Allison Steele Design: Cox & Dinkins, Inc.

SCHEDULE

ACTIVITY NAME	BASELINE START	FORECAST/ ACTUAL START	BASELINE FINISH	FORECAST/ ACTUAL FINISH
Design		December 2020		June 2022

COST STATUS

PHASE	*2020 Q4 ESTIMATE	EXPENDED TO DATE
Personnel	\$29,030.59	\$23,124.48
Professional Srvs	\$1,511,881.02	\$421,342.37
Right of Way	\$1,740,987.06	\$0
Construction	\$7,666,759.02	\$0

PUBLIC STATUS - Design is approximately 25% complete.

Activities since last period: Survey work has been completed.

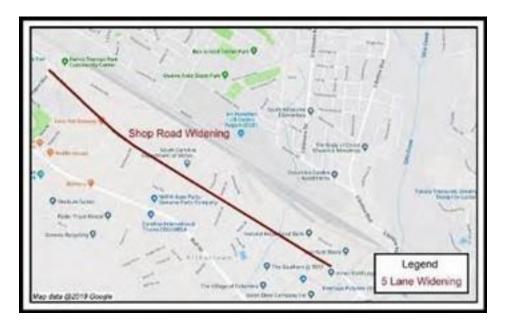
Activities for next period: OET to analyze crash and traffic date to determine what work shall be done for intersection improvements. Issues and resolutions:

SHOP ROAD WIDENING

Project 283 | Districts 10

SCOPE

The proposed scope recommends a 5-lane (4 travel lanes with a center turn lane) widened roadway with offset, shared use paths along both sides of the road (for bicycle and pedestrian accommodations) on Shop Road from George Rogers Boulevard to Mauney Drive. Based on Council's approval, the scope will be revised to widen the road to a 3-lane (2 travel lanes and one median) and include the bike lanes and sidewalks.



SCDOT PIN: P028862 Project Length: 2.50 mi District: 2 PM: Ali Eliadorani Design: Mead & Hunt

SCHEDULE

ACTIVITY NAME	BASELINE START	FORECAST/ ACTUAL START	BASELINE FINISH	FORECAST/ ACTUAL FINISH
Design	12-Jan-2015	12-Jan-2015	20-May-2020	07-Aug-2020
Right of Way	09-Jan-2019	11-Jan-2019	09-Apr-2021	08-Jun-2021
Utilities	09-Jan-2019	11-Jan-2019	28-Jun-2022	27-Aug-2022
Construction	02-Jul-2021	31-Aug-2021	03-Jul-2024	01-Sep-2024

COST STATUS

PHASE	*2020 Q4 ESTIMATE	EXPENDED TO DATE
Personnel	\$336,048.45	\$590,164.37
Professional Srvs	\$2,670,089.57	\$1,950,085.34
Right of Way	\$6,689,668.88	\$128,665.00
Construction	\$22,050,941.35	\$6,864.15

PUBLIC STATUS -

Activities since last period: Met with OET on 2/22/2021 and discussed descoping. Activities for next period: OET to provide scope. Issues and resolutions:

SPEARS CREEK CHURCH ROAD WIDENING

Project 284 | Districts 9, 10

SCOPE

The proposed descope is to widen the road to a 3-lane in order to provide a median from Two Notch Road to Jacobs Mill Pond Road.



SCDOT PIN: P038203 Project Length: 2.20 mi District: 9, 10 PM: Allison Steele Design: Holt Consulting, Inc.

SCHEDULE

ACTIVITY NAME	BASELINE START	FORECAST/ ACTUAL START	BASELINE FINISH	FORECAST/ ACTUAL FINISH
Design		January 2021		December 2023
Right of Way				
Utilities				
Construction				

COST STATUS

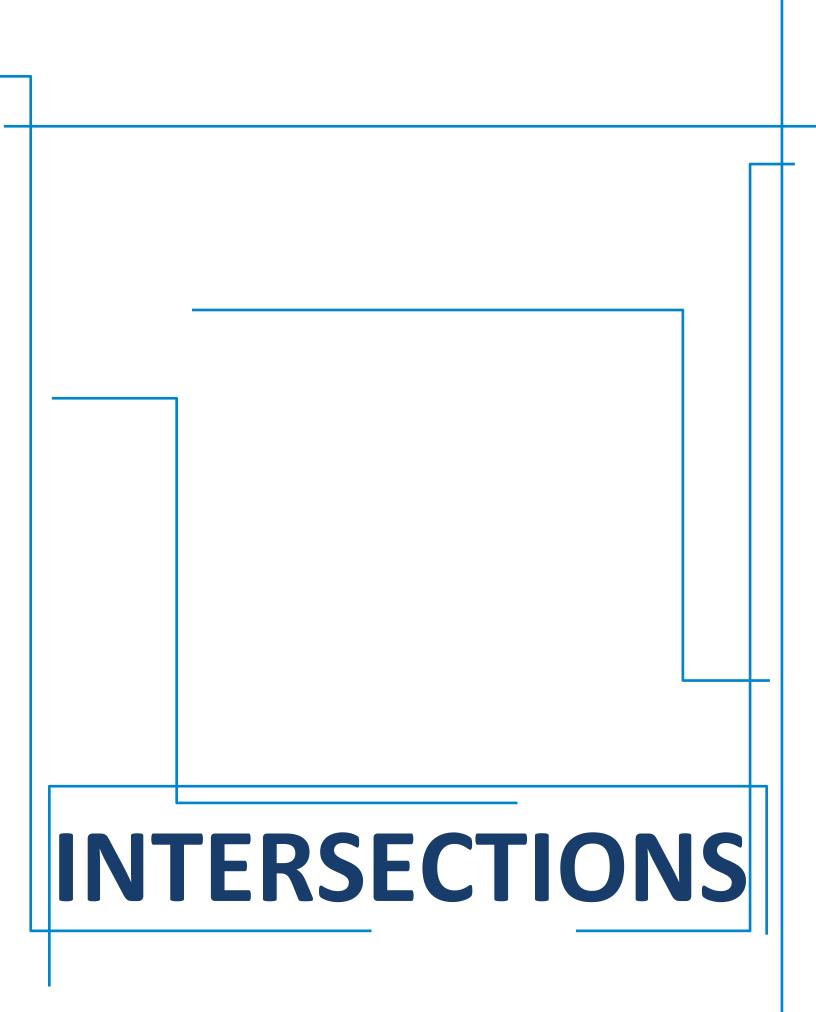
PHASE	*2021 Q2 ESTIMATE	EXPENDED TO DATE
Personnel	\$300,000.00	\$71,951.93
Professional Srvs	\$2,666,735.32	\$235,860.13
Right of Way	\$2,481,518	\$0
Construction	\$20,844,748 .00	\$0

PUBLIC STATUS – Traffic study is complete. The proposed 3 lanes between Two Notch Rd. and Earth Rd. will be adequate to handle traffic for the design year 2047. The 3 lanes will not be sufficient between Earth Rd. and I-20. Design is 20% complete.

Activities since last period: OET has submitted preliminary information to SCDOT to request a design exception. SCDOT is reviewing. Preliminary feedbacl from SCDOT has been supportive of the design exception.

Activities for next period: OET to continue with preliminary design. Staff will present to Committee on June 22 requesting additional funds to perform the 5-lane widening between Earth Rd. and I-20.

Issues and resolutions: The road over Spears Creek does not meet current SCDOT standards and would require the road to be raised approx 14" in that area. The OET has reached out to SCDOT to see if a design exception can be obtained.



BULL ST. AND ELMWOOD AVE. INTERSECTION

Project 293 | Districts 4

SCOPE

The proposed scope recommends that Elmwood Avenue have an additional lane constructed on the south side of Elmwood Avenue beginning at Marion Street and ending at the Bull Street intersection to provide eight lanes and a raised concrete median. The existing southbound right- turn lane from Bull Street to Elmwood Avenue is proposed to be converted to a channelized free flow movement. Bull Street is proposed to be restriped to add an additional northbound through lane and remove the southbound dedicated right turn onto Calhoun Street. The leg of Elmwood Avenue that is used as the entrance to the old Department of Mental Health Facility will retain the existing lane configurations.



SCDOT PIN: P032047 District: 4 PM: Rasheed Muwwakkil, Sr. Design: CECS, Inc.

SCHEDULE

ACTIVITY NAME	BASELINE START	FORECAST/ ACTUAL START	BASELINE FINISH	FORECAST/ ACTUAL FINISH
Design	18-Dec-2017	18-Dec-2017	15-Feb-2019	17-Oct-2019
Right of Way	19-Jul-2018	30-Aug-2018	15-Feb-2019	13-Dec-2019
Utilities	19-Jul-2018	30-Aug-2018	11-Oct-2019	30-May-2020
Construction	12-Aug-2019	31-Mar-2020	12-May-2020	30-Dec-2020

COST STATUS

PHASE	*2021 Q2 ESTIMATE	EXPENDED TO DATE
Personnel	\$76,060.75	\$43,849.23
Professional Srvs	\$703,814.37	\$416,725.35
Right of Way	\$185,885.00	\$44,602.97
Construction	\$3,141,378.46	\$1,913.47

PUBLIC STATUS - The County is preparing the project for advertisement. The County is also in the final process of resolving the Right of Way issues and obtaining the parcel. The county is still working through the utility issues.

Activities since last period: The County finalized the agreement for the last parcel to complete the Right of Way, but continues to finalize the utility plans and preparing the bid documents to advertise the project. The OET submitted the Bid Documents to the County for review and continues to coordinate with the City of Columbia regarding the special provision to relocate the historic iron fencing and columns. The OET also revised the final plans and submitted the plans to the City of Columbia for final approval.

Activities for next period: Advertise the project for construction. Issues and resolutions:

CLEMSON ROAD AND SPARKLEBERRY LN. INTERSECTION

Project 295 | Districts 9, 10

SCOPE

The proposed scope recommends improvements to the Clemson Road and Sparkleberry Lane intersection to increase intersection capacity. The project limits along Clemson Road begin at the Corporate Park Drive/Frontage Road Intersection and end at Sparkleberry Crossing Road intersection and the limits along Sparkleberry Lane begin at Clemson Road and end at Mallet Hill Drive.



SCDOT PIN: P029311 District: 9, 10 PM: Allison Steele Design: Cox & Dinkins, Inc.

SCHEDULE

ACTIVITY NAME	BASELINE START	FORECAST/ ACTUAL START	BASELINE FINISH	FORECAST/ ACTUAL FINISH
Design	12-Jan-2015	12-Jan-2015	20-Nov-2018	14-Jul-2020
Right of Way	28-Jul-2016	01-Oct-2019	24-Feb-2019	30-Sept-2020
Utilities	24-Apr-2018	17-Sept-2018	08-Nov-2019	12-May-2021
Construction	10-Jul-2019	11-Jan-2021	09-Jul-2020	16-Jul-2022

COST STATUS

PHASE	*2020 Q4 ESTIMATE	EXPENDED TO DATE
Personnel	\$497,493.97	\$544,653.84
Professional Srvs	\$1,414,864.15	\$627,631.84
Right of Way	\$3,917,888.00	\$3,229,910.40
Construction	\$6,669,753.88	\$0

PUBLIC STATUS – This project was placed on hold while staff was going through the descoping process in 2020. The descoping plan was approved by Council in May 2020 so the design will be picked back up in the new fiscal year.

Activities since last period:

Activities for next period: This project will start again in the new fiscal year. Issues and resolutions:

GARNERS FERRY ROAD AND HARMON ROAD INTERSECTION

Project 297 | Districts 11

SCOPE

The proposed scope recommends that Garners Ferry Road be widened to provide a dedicated right turn lane onto Harmon Road. It is also proposed to provide widening along Harmon Road to provide turn lanes. No modifications to Horrell Hill Road are proposed with this project. A new traffic signal is to be installed with the proposed project.



SCDOT PIN: P030839 District: 11 PM: Mohammed Al-Tofan Design: Cox & Dinkins, Inc.

SCHEDULE

ACTIVITY NAME	BASELINE START	FORECAST/ ACTUAL START	BASELINE FINISH	FORECAST/ ACTUAL FINISH
Decign				

Design

COST STATUS

PHASE	*2021 Q2 ESTIMATE	EXPENDED TO DATE
Personnel	\$50,000.00	\$34,298.47
Professional Srvs	\$450,000.00	\$201,532.70
Right of Way	\$69,663.00	\$69,663.00
Construction	\$1,287,033.98	\$64,695.22

PUBLIC STATUS – A service order modification was approved for the OET to prepare the advertisement package. Utility coordination is ongoing to include utilities information in the utility report.

Activities since last period: Utility coordination is ongoing to include utilities information in the utility report. Activities for next period: Continue utility coordination. Prepare a project manual and a utility report. Prepare construction cost/time estimate. Develop the PS&E checklist.

Issues and resolutions: A service order modification was approved for the OET to prepare the advertisement package.

NORTH SPRINGS ROAD AND HARRINGTON ROAD INTERSECTION

Project 301 | Districts 8, 9

SCOPE

The proposed scope recommends that North Springs Road be widened to provide a left turn lane for both the northbound and southbound directions while providing additional widening along Harrington Road to increase turning storage.



SCDOT PIN: P030841 District: 8, 9 PM: Jeff McNesby Design: Cox & Dinkins, Inc. Construction: Palmetto Corp. of Conway

SCHEDULE

ACTIVITY NAME	BASELINE START	FORECAST/ ACTUAL START	BASELINE FINISH	FORECAST/ ACTUAL FINISH
Design	12-Jan-2017	12-Jan-2017	22-Jun-2018	11-Jan-2019
Right of Way	08-Dec-2017	09-Jul-2018	03-Aug-2018	15-Jan-2019
Utilities	06-Dec-2017	09-Jul-2018	08-Mar-2019	29-Jan-2020
Construction	07-Nov-2018	14-Oct-2019	07-Nov-2019	19-Jun-2020

COST STATUS

PHASE	*2020 Q4 ESTIMATE	EXPENDED TO DATE
Personnel	\$120,000.00	\$100,785.73
Professional Srvs	\$225,750.17	\$225,750.17
Right of Way	\$48,348.00	\$48,348.00
Construction	\$939,038.00	\$852,627.36

PUBLIC STATUS – Construction is now 100% complete.

Activities since last period: Punchlist items completed. Close-Out documents under development. As-Built under development.

Activities for next period: Approve Close-Out documents. Approve As-Built plans. Approve final pay app. Issues and resolutions:

SCREAMING EAGLE ROAD AND PERCIVAL ROAD INTERSECTION

Project 303 | Districts 9, 10

SCOPE

The proposed scope recommends realigning Screaming Eagle Road to bring the angle of the intersection closer to 90 degrees which will improve safety as well as widening Screaming Eagle Road to provide left and right turn lanes to improve capacity. Percival Road will also be widened to provide a left turn lane onto Screaming Eagle Road.



SCDOT PIN: P030840 District: 9, 10 PM: Mohammed Al-Tofan Design: Cox & Dinkins, Inc

SCHEDULE

ACTIVITY NAME	BASELINE START	FORECAST/ ACTUAL START	BASELINE FINISH	FORECAST/ ACTUAL FINISH
Design	12-Jan-2017	12-Jan-2017	22-Jun-2018	08-Mar-2019
Right of Way	08-Dec-2017	18-Apr-2018	03-Aug-2018	06-Feb-2019
Utilities	06-Dec-2017	18-Apr-2018	08-Mar-2019	11-May-2020
Construction	07-Nov-2018	11-Jan-2020	07-Nov-2019	10-Jan-2021

COST STATUS

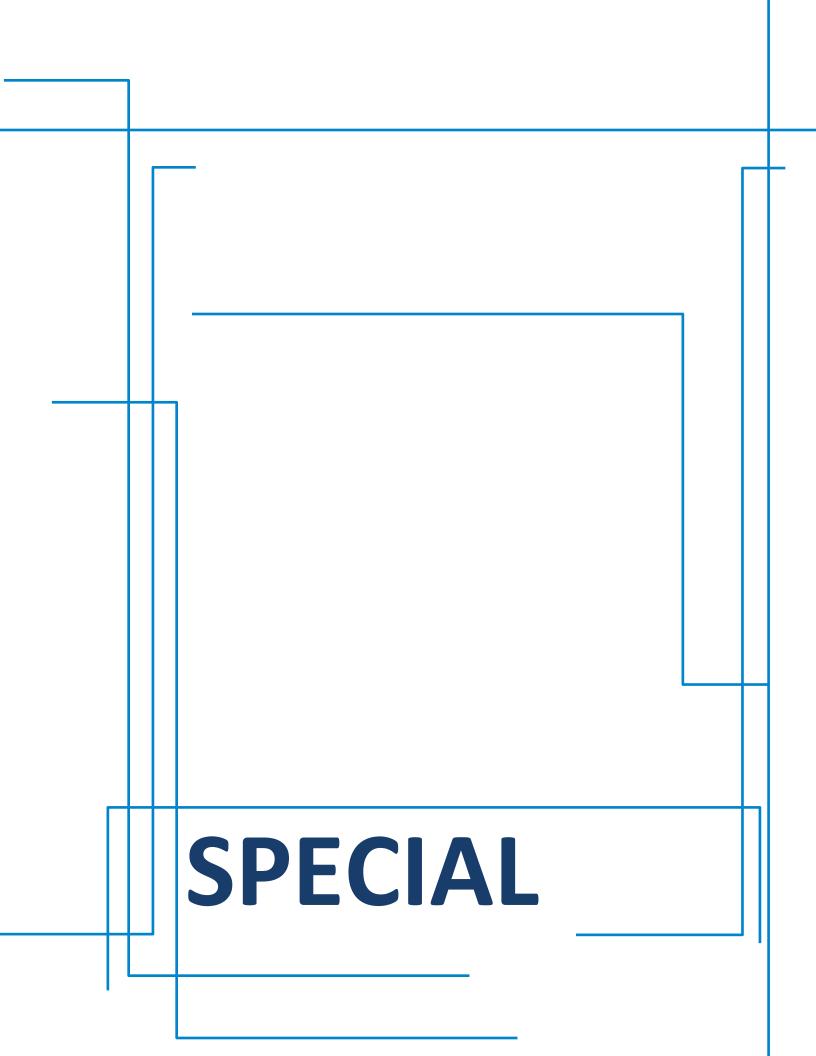
PHASE	*2020 Q4 ESTIMATE	EXPENDED TO DATE
Personnel	\$64,284.54	\$58,383.94
Professional Srvs	\$307,217.50	\$225,881.71
Right of Way	\$22,525.00	\$22,525.00
Construction	\$1,205,972.96	\$0

PUBLIC STATUS – This project is on hold.

Activities since last period:

Activities for next period: Ask the County Council to drop this project.

Issues and resolutions: The construction estimate for this project is over referendum amount.

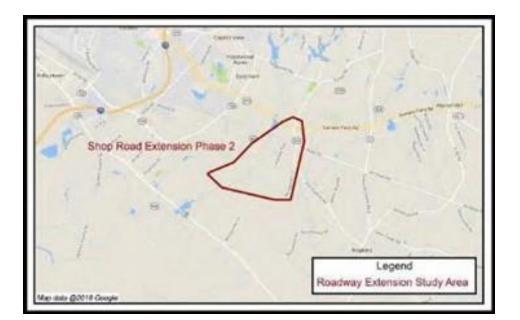


SHOP ROAD EXTENSION PHASE 2

Project 324 | Districts 10, 11

SCOPE

The proposed descope includes proceeding with Alternate 4 from Shop Road Ext. Ph. 1 to Montgomery Ln. and then allow traffic to continue on Montgomery. Also, perform any needed intersection improvements along Montgomery\Old Hopkins, and add improve safety at existing railroad crossing.



SCDOT PIN: P038204 District: 10, 11 PM: Kim Toney Design: TBA

SCHEDULE

ACTIVITY NAME	BASELINE START	FORECAST/ ACTUAL START	BASELINE FINISH	FORECAST/ ACTUAL FINISH
Design				
Right of Way				
Utilities				
Construction				

COST STATUS

PHASE	*2021 Q2 ESTIMATE	EXPENDED TO DATE
Personnel	\$100,000.00	\$70,578.22
Professional Srvs	\$2,916,524.00	\$865,783.65
Right of Way	\$4,155,000.00	\$0
Construction	\$19,841,281.90	\$0

PUBLIC STATUS -

Activities since last period: Activities for next period: Project design plans to begin. Issues and resolutions:

INNOVISTA – GREENE ST. PHASE 2

Project 321 | Districts 5

SCOPE

This project consists of converting Greene Street from a 4-lane and 2-lane roadway to a 3-lane curb and gutter roadway with sidewalks and dedicated bike lanes from Huger Street to Gadsden Street. Additionally, this project includes a new bridge over the Norfolk Southern and CSX railroads to reconnect Greene Street. The project also includes permanently closing Devine Street between Pulaski Street and Gadsden Street and Gadsden Street behind the USC Greek Village at the Norfolk Southern crossings once the Greene Street roadway and bridge are open to traffic.



SCDOT PIN: P038231 District: 5 PM: Ali Eliadorani Design: HDR Construction: Crowder

SCHEDULE

ACTIVITY NAME	BASELINE START	FORECAST/ ACTUAL START	BASELINE FINISH	FORECAST/ ACTUAL FINISH
Design	16-Feb-2015	16-Feb-2015	18-Nov-2016	15-May-2019
Right of Way	21-Apr-2016	14-Apr-2016	26-Oct-2016	23-Jul-2019
Utilities	21-Apr-2016	14-Apr-2017	16-Nov-2017	09-Jul-2020
Construction	22-Mar-2017	18-Nov-2019	11-Mar-2019	09-Mar-2022

COST STATUS

PHASE	*2021 Q2 ESTIMATE	EXPENDED TO DATE
Personnel	\$800,000.00	\$758,425.93
Professional Srvs	\$1,700,000.00	\$1,687,157.64
Right of Way	\$2,098,821.00	\$1,847,032.59
Construction	\$20,238,521.91	\$11,526,937.28

PUBLIC STATUS – Construction is approximately 38% complete. Utilities continue relocating. Storm drainage installation is in progress. There are eleven change orders so far that makes the original contract amount of \$16,060,530.35 to a total contract amount of \$16,325,496.46

Activities since last period: Perfromed stripping formwork from End Diaphrams for End Bents 1 & 4. Installed conduit below bridge deck. Removed, stripped down, and hauled off the deck screed from the bridge deck. Rough graded Greene St to match proposed leveling pads. Installed temporary handrail at the beginning and end of the bridge deck. installed formwork and concrete for anchorage and clsure diaphragms at Interior Bents 2 & 3. Installed formwork and concrete for backwalls and cheek walls. Continued directional borings and installing communication conduits, fiber interconnect, and pull boxes. Performed grading, hauling off, and compating the material (including asphalt pavement) at Huger Street.

Activities for next period: Work on Bridge Deck, MSE Walls 1 thru 7 (continue setting panels & straps and backfill with screenings, storm drainage), electrical/signal sub - Gadsden St, Flatwork - Greene St/Huger St.

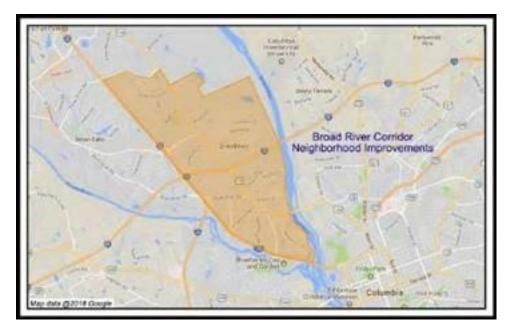
Issues and resolutions: Actual delay as of March 29 - CSX railroad flagger will no longer allow the Contractor to work more than 8 hours a day. Currently discussing impacts to project and flagging days and delays with Richland County.

BROAD RIVER CORRIDOR NIP

Project 330 | Districts 2, 4, 5

SCOPE

The scope of the proposed neighborhood improvement project(s) will be determined in Phase 1 (concept phase) of this project. Project(s) and scope options will be selected directly from the approved Richland County Neighborhood Master Plan and refined based upon public and stakeholder input and available funding.



District: 2, 4, 5 **PM:** Allison Steele **Design:** Parrish & Partners, LLC

SCHEDULE

ACTIVITY NAME	BASELINE START	FORECAST/ ACTUAL START	BASELINE FINISH	FORECAST/ ACTUAL FINISH
Design		July 2021		December 2021
Right of Way				
Utilities				

Construction

COST STATUS

PHASE	*2020 Q4 ESTIMATE	EXPENDED TO DATE
Personnel	\$17,659.29	\$1,170.89
Professional Srvs	\$2,000,000.00	\$99,204.58
Right of Way	\$5,600,000.00	\$0
Construction	\$14,200,397.71	\$0

PUBLIC STATUS – The Concept Report was completed on April 8, 2019 and approved by County Council on May 7, 2019. The plan proposes intersection improvements at Bush River Rd., St. Andrews Rd., and Greystone Blvd. SCDOT also currently has a proposed safety improvement project along this corridor, with improvements broken up into short, mid and long-term solutions. The County will add some of their solutions to our project since they do not currently have enough funding to complete all of them.

Activities since last period: The County provided overhead roadway signs for several intersections in this corridor to SCDOT, who will have their contractor install them.

Activities for next period: Meet with the OET to discuss the remainder of the project after the start of the new FY. Issues and resolutions:

CRANE CREEK NIP

Project 328 | Districts 4, 7

SCOPE

The scope of this project was determined in Phase 1 (concept phase) and was selected directly from the approved Richland County Neighborhood Master Plan and refined based public and stakeholder input and available funding. The project will be further broken down into two phases. Phase 2 will include (1) new sidewalk and streetscape improvements along Blue Ridge Terrace, Heyward Brockington Road, and Crane Church Road; and (2) streetscape improvements along Monticello Road. Phase 3 will include new sidewalks along Dakota Drive, Seagull Lane, Roberson Street, and Lincolnshire North Drive.



Project Length: 11.14 mi District: 4, 7 PM: Rasheed Muwwakkil, Sr. Design: Cox & Dinkins, Inc.

SCHEDULE

ACTIVITY NAME	BASELINE START	FORECAST/ ACTUAL START	BASELINE FINISH	FORECAST/ ACTUAL FINISH
Design	02-Jan-2018	22-Oct-2018	01-Jun-2018	06-Mar-2020
Right of Way	30-Oct-2019	01-Oct-2019	30-Jun-2020	20-Jul-2020
Utilities	30-Oct-2019	01-Oct-2019	11-Feb-2021	08-Mar-2021
Construction	13-Oct-2020	07-Nov-2020	13-Oct-2021	07-Nov-2021

Cost Status

PHASE	*2020 Q4 ESTIMATE	EXPENDED TO DATE
Personnel	\$84,886.07	\$41,319.99
Professional Srvs	\$1,645,297.88	\$942,208.54
Right of Way	\$71,500.00	\$0
Construction	\$4,735,315.94	\$0

PUBLIC STATUS – The OET will provide comments and comparison for the 30% design for phase 2 SCDOT comments to the County for review. The comments are in response to the SCDOT last comments. Phase 2 design includes new sidewalks for along Blue Ridge Terrace, Heyward Brockington Road, and Crane Church Road. The contractor continues to work on the design for phase 3. Phase 3 design includes Dakota Drive, Seagull Lane, Roberson Street and Lincolnshire North Drive.

Activities since last period: For Dakota Drive, the survey is completed and the OET is continuing to work on plans. The preliminary plan set is waiting on phase II matrix comment review prior to submittal. Secondly, for Seagull Lane, the survey control set and the research is complete on the individual tracts. The right-of-way data is completed. Thirdly, for Roberson Street, the survey control set, and research are complete on the individual tracts. The right-of-way data is completed. Lastly, for Lincolnshire North Drive, the survey is completed. The preliminary plans are waiting on phase II matrix comment review prior to submittal.

Activities for next period: For Phase 2, the OET will the response to SCDOT last design comments and submit them to the County for review. The contractor will continue with the design for phase 3. The OET will submit the preliminary plan set for Dakota Drive, Lincolnshire North Drive. They will begin the preliminary set for Roberson Street and Seagull Lane.

Issues and resolutions:

DECKER\WOODFIELD NIP

Project 326 | Districts 3, 8, 10

SCOPE

The scope of the proposed neighborhood improvement project was determined in Phase 1 (concept phase) of this project. The project scope was selected directly from the approved Richland County Neighborhood Master Plan and refined based on public and stakeholder input and available funding. The project will be further broken down into two phases. Phase 2 will include design and plan development for Brookfield Sidewalk, Faraway Sidewalk and the Chatsworth Pedestrian Connector. Phase 3 will include Decker Blvd Streetscape improvements including intersection improvements along Decker Blvd.



Project Length: 4.00 mi District: 3, 8, 10 PM: Mohammed Al-Tofan Design: Holt Consulting, Inc.

SCHEDULE

ACTIVITY NAME	BASELINE START	FORECAST/ ACTUAL START	BASELINE FINISH	FORECAST/ ACTUAL FINISH
Design	21-Mar-2018	21-Mar-2018	26-Sept-2019	18-Apr-2020
Right of Way	09-Jul-2018	02-Apr-2019	10-Sept-2019	13-Aug-2020
Utilities	09-Jul-2018	02-Apr-2019	07-May-2020	08-Mar-2021
Construction	18-Jun-2019	24-Mar-2020	07-Jan-2021	01-Apr-2021

COST STATUS

PHASE	*2021 Q2 ESTIMATE	EXPENDED TO DATE
Personnel	\$178,103.35	\$98,113.73
Professional Srvs	\$1,028,296.80	\$733,575.92
Right of Way	\$970,020.00	\$8,520.00
Construction	\$5,824,007.25	\$237,602.89

PUBLIC STATUS – Faraway Dr Sidewalk is almost completed. Utility coordination and maintenance discussions are ongoing among County, SCDOT, and OET for Brookfield Sidewalk, and maintenance discussion is ongoing with Richland County Recreation Commission for Chatsworth Connector. A scope for Hunt Club sidewalk is under County review and discussion.

Activities since last period: Construction of Faraway Dr Sidewalk is ongoing. Awaiting SCDOT encroachment permit for Brookfield Sidewalk.

Activities for next period: Continue construction of Faraway Drive Sidewalk. Follow up with the SCDOT regarding encroachment permits for Brookfield Sidewalk. Follow up with RC School District 2 on the responsibility of Chatsworth Connector. Discuss options for Phase 3 of this project.

Issues and resolutions: Phase 3 including Decker Blvd Streetscape and Decker Blvd Intersection Improvements. County Council directed that no landscaped medians be constructed. This will affect the sub-project selection within this project. Maintenence responsibility of Chadsworth Connector. Encroachment permit needed from the SCDOT.

SERN NIP

Project 318 | Districts 11

SCOPE

The Southeast Richland Neighborhood Master Plan includes three projects that are included in the Transportation Penny Program. The three projects are: (1) Multi-use path on Rabbit Run from Garners Park Road to Lower Richland Blvd; (2) Multi-use path on Lower Richland Blvd from Rabbit Run to the High School; (3) Garners Park Road: 2-lane road on new location from US 76/378 (Garners Ferry Road)/Garners Ferry Sports Complex to S-2089 (Rabbit Run), approximately 0.5 miles. A fourth project was included to correct an existing drainage problem with Rabbit Run.



SCDOT PIN: P029379 District: 11 PM: Kim Toney Design: PDT Construction: McClam and Associates

SCHEDULE

ACTIVITY NAME	BASELINE START	FORECAST/ ACTUAL START	BASELINE FINISH	FORECAST/ ACTUAL FINISH
Design	12-Jan-2015	12-Jan-2015	16-Nov-2016	17-Oct-2018
Right of Way	27-Apr-2016	06-Sept-2016	04-Nov-2016	03-Apr-2018
Utilities	17-Nov-2016	06-Sept-2016	08-Jul-2017	27-Oct-2019
Construction	08-Mar-2017	06-May-2019	07-Mar-2018	

COST STATUS

PHASE	*2020 Q4 ESTIMATE	EXPENDED TO DATE
Personnel	\$227,089.54	\$273,951.34
Professional Srvs	\$591,370.04	\$534,996.22
Right of Way	\$263,856.43	\$263,856.43
Construction	\$ 5,613,684.00	\$4,041,979.28

PUBLIC STATUS – Rabbit Run Connector Road Shared Use Path construction nearly complete. Lower Richland Blvd Shared Use Path construction is complete.

Activities since last period: Permanent signage installed and grassing placed.

Activities for next period: Final inspection.

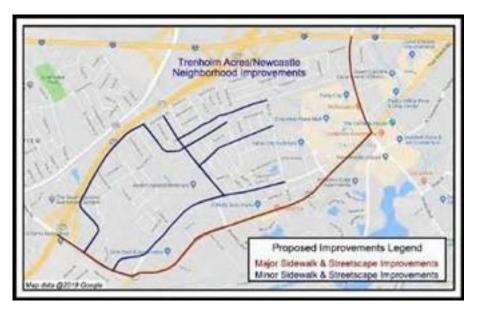
Issues and resolutions:

TRENHOLM ACRES\NEWCASTLE NIP

Project 329 | Districts 3

SCOPE

The scope of the proposed neighborhood improvement project(s) will be determined in Phase 1 (concept phase) of this project. Project(s) and scope options will be selected directly from the approved Richland County Neighborhood Master Plan and refined based upon public and stakeholder input and available funding.





NAME	DISTRICT(S)	STATUS
Claudia Drive Sidewalk (Humphrey Dr to Roof St)	3	Design
Humphrey Drive Sidewalk (Shakespeare Road to Parkingson Dr)	3	Design
Nancy Avenue Sidewalk (Humphrey Dr to Roof St)	3	Design
Shakespeare Road Sidewalk (Fontaine Road to Roof St)	3	Design
Sprott Street Sidewalk (Humphrey Dr to Hearn Dr)	3	Design
Warner Drive Sidewalk (Fontaine Road to Westmore Dr)	3	Design
Westmore Drive Sidewalk (Frontage Rd to Humphrey Dr)	3	Design

SCHEDULE

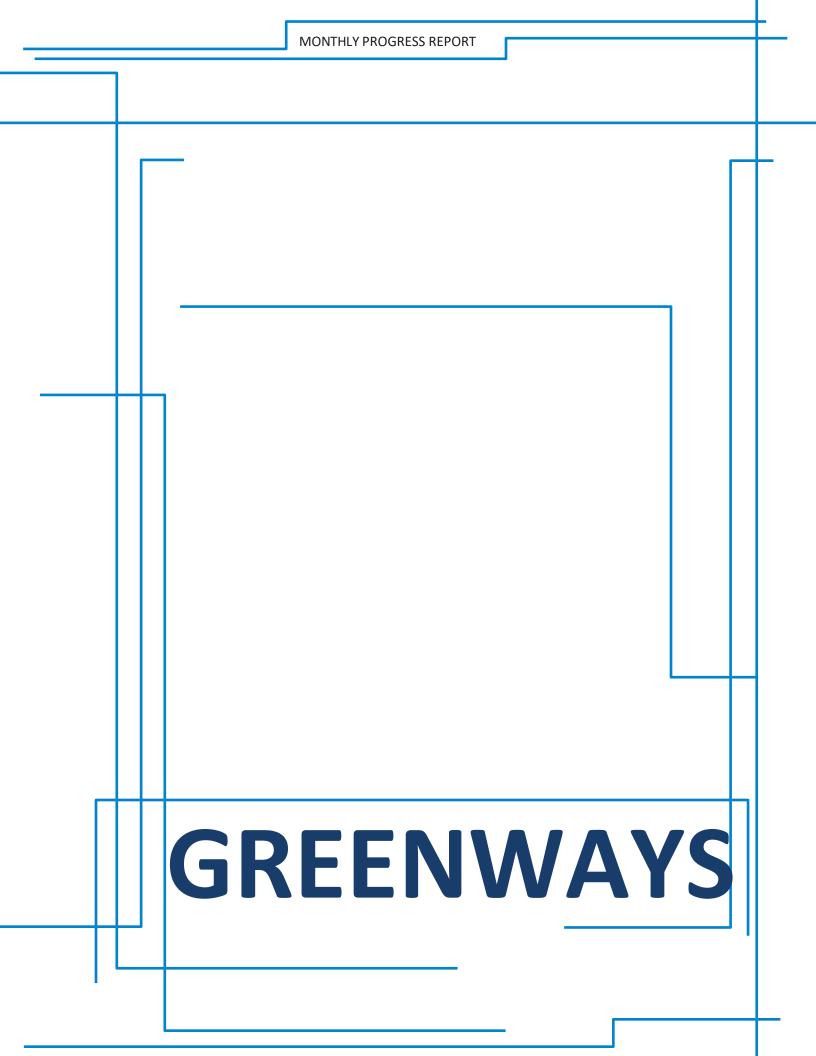
ACTIVITY NAME	BASELINE START	FORECAST/ ACTUAL START	BASELINE FINISH	FORECAST/ ACTUAL FINISH
Design	21-Aug-2018	21-Aug-2018	12-Jan-2019	

COST STATUS

PHASE	*2020 Q4 ESTIMATE	EXPENDED TO DATE
Personnel	\$71,541.37	\$2,028.77
Professional Srvs	\$2,424,509.39	\$119,062.35
Right of Way	\$3,375,000	\$0
Construction	\$19,555,500.00	\$0

PUBLIC STATUS – Design is 14% completed. Design is ongoing for the final phase of this project.

Activities since last period: Discussion on the determination of sidewalk routes. Activities for next period: Continue design on all tasks in the executed service order.

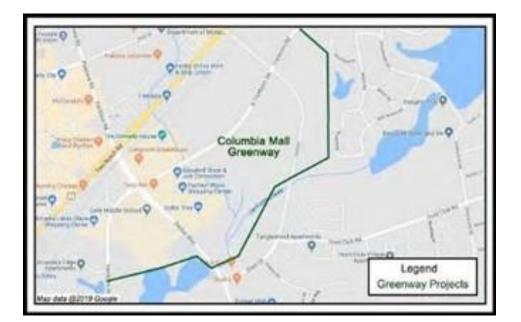


COLUMBIA MALL GREENWAY

Project 131 | Districts 3, 4

SCOPE

The proposed project is a greenway which bypasses the congested areas around Columbia Mall, beginning at Trenholm Road North of O'Neil Ct. to Trenholm Road South of Dent Middle School.



Project Length: 1.2 mi District: 3, 4 PM: Allison Steele Design: TBD

SCHEDULE

JCHEDOLL				
ACTIVITY NAME	BASELINE START	FORECAST/ ACTUAL START	BASELINE FINISH	FORECAST/ ACTUAL FINISH
Design				
Right of Way				
Utilities				
Construction				

COST STATUS

PHASE	*2020 Q4 ESTIMATE	EXPENDED TO DATE
Personnel	\$50,000.00	\$2,021.15
Professional Srvs	\$100,000.00	\$0
Right of Way	\$25,000.00	\$0
Construction	\$520,591.76	\$0

PUBLIC STATUS – Staff has reached out to property owner (Kahn) upstream of the old Zorba's property to see if he will allow the greenway to be built on his property. He is considering granting a conservation easement to the County for this. The Planning Dept. is going to install a natural area on the old Zorba's which will tie nicely into this greenway.

Activities since last period: : Staff reached out again to Kahn regarding a conservation easement and are awaiting a response.

Activities for next period: Follow up with Kahn. Issues and resolutions:

CRANE CREEK GREENWAY

Project 133 | Districts 4

SCOPE

The scope of the proposed Greenway(s) will be determined in Phase 1 (concept phase) of this project and refined based on public and stakeholder input and available funding. Proposed project sections include: 1) Section A: Canal Riverwalk to Monticello Road; 2) Section B: Canal Riverwalk to Mountain Drive; 3) Section C: Canal Riverwalk to CIU campus. Council has approved changes to this greenway. Only Section B will be constructed and funding from Sections A and C will be transferred to this phase.



Project Length: 0.76 mi District: 4 PM: Mohammed Al-Tofan Design: Cox & Dinkins, Inc.

SCHEDULE

ACTIVITY NAME	BASELINE START	FORECAST/ ACTUAL START	BASELINE FINISH	FORECAST/ ACTUAL FINISH
Design	30-Aug-2018	30-Aug-2018	31-Jan-2019	
Right of Way				
Utilities				

Construction

COST STATUS

PHASE	*2021 Q2 ESTIMATE	EXPENDED TO DATE
Personnel	\$50,000.00	\$7,120.86
Professional Srvs	\$313,820.51	\$124,774.74
Right of Way	\$176,000.00	\$0
Construction	\$1,760,997.02	\$0

PUBLIC STATUS – The OET provided their design fees for the last phase of design (100% design). Fees negotiation with the OET was completed. Administrative design exceptions from City of Columbia are needed based on the City greenways standards. A service order draft is under development.

Activities since last period: Design fees negotiation.

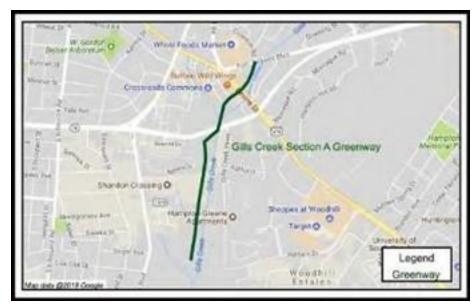
Activities for next period: Prepare a service order draft for the on call engineering team and the County signatures. Issues and resolutions: County approved the Greenway recommendations regarding reallocation of funds within the greenway program. Administrative design exceptions will be required from the City of Columbia based on the City greenways standards.

GILLS CREEK GREENWAY

Project 136 | Districts 6

SCOPE

The scope of this project was identified in Phase 1 (concept phase) of this project, and was based on public and stakeholder input, impact studies, and costs. Phase 2 scope includes approximately two thousand five hundred (2,500) linear feet of a greenway and trail with boardwalks and supporting facilities that extend along Gills Creek from S-2205 (Beecliff Drive) to S-407 (Mikell Lane). Phase 3 scope includes approximately two thousand four hundred fifty (2,450) linear feet of a greenway and trail with boardwalks and supporting facilities that extend along Gills Creek from SC 760 (Fort Jackson Boulevard) to S-2205 (Beecliff Drive). Phase 4 includes approximately 2,600' of greenway and boardwalks from S-2205 (Beecliff Drive) down to Timberlane Drive.



Project Length: 1.0 mi District: 6 PM: Jeff McNesby Design: Holt Consulting Company, LLC

SCHEDULE

ACTIVITY NAME	BASELINE START	FORECAST/ ACTUAL START	BASELINE FINISH	FORECAST/ ACTUAL FINISH
Design	14-June-2018	14-June-2018	1-September-2021	1-September-2021
Right of Way	1-February-2021	1-February-2021	1-February-2022	1-August-2022
Utilities	1-February-2021	1-February-2021	1-January-2022	1-August-2022
Construction	1-September-2022	1-September-2022	1-August-2023	1-August-2023

COST STATUS

PHASE	*2020 Q4 ESTIMATE	EXPENDED TO DATE
Personnel	\$77,373.51	\$38,765.64
Professional Srvs	\$1,546,136.98	\$590,686.31
Right of Way	\$0	\$0
Construction	\$4,392,688.96	\$0

PUBLIC STATUS – Phase 2 design is 70% complete, and Phase 3 design is 70%.

Activities since last period: Design is on hold. Activities for next period: Design is on hold. Issues and resolutions: ROW preparations underway.

POLO ROAD\WINDSOR LAKE GREENWAY

Project 140 | Districts 8

SCOPE

The scope of the proposed Greenway(s) will be a new 4,000 LF greenway from Windsor Lake Boulevard to the intersection of Alpine Road and Polo Road.



Project Length: 0.76 mi District: 8 PM: Ali Eliadorani Design: TBD

SCHEDULE

ACTIVITY NAME	BASELINE START	FORECAST/ ACTUAL START	BASELINE FINISH	FORECAST/ ACTUAL FINISH
Design				
Right of Way				
Utilities				
Construction				

COST STATUS

PHASE	*2020 Q4 ESTIMATE	EXPENDED TO DATE
Personnel	\$4,596.64	\$0
Design	\$196,308.96	\$0
Right of Way	\$35,000.00	\$0
Construction	\$371,052.40	\$0

PUBLIC STATUS – Council held a Greenway Work Session on July 23, 2019 regarding reallocation of funds within the Greenway Program. Council has approved changes at all three readings. This project did not have changes to the scope; however, Council did approve to not proceed with the Dutchman Blvd. and the Old Leesburg Greenways so their funding will be added to this project.

Activities since last period: Greenway Information Meeting was held on March 11, 2020 Activities for next period: Assign the project to an OET Issues and resolutions:

SMITH\ROCKY BRANCH GREENWAY

Project 143 | Districts 4

SCOPE

The scope of the proposed Greenway(s) will be determined in Phase 1 (concept phase) of this project and refined based on public and stakeholder input and available funding. Proposed project sections include: 1) Section A: Northern Three Rivers to Clement Road; 2) Section B: Clement Road to Colonial Drive; 3) Section C: Granby Park to Gervais Street. Council held a Greenway Work Session on July 23, 2019 regarding reallocation of funds within the Greenway Program. Council has approved changes at all three readings. Only Section C will be constructed and funding from Sections A and B will be transferred to this phase.



Project Length: 1.7 mi District: 4 PM: Rasheed Muwwakkil, Sr. Design: Holt Consulting, Inc.

SCHEDULE

ACTIVITY NAME	BASELINE START	FORECAST/ ACTUAL START	BASELINE FINISH	FORECAST/ ACTUAL FINISH
Design	05-Sept-2018	05-Sept-2018	14-Mar-2019	14-Mar-2019
Right of Way				

Utilities

Construction

COST STATUS

PHASE	*2020 Q4 ESTIMATE	EXPENDED TO DATE
Personnel	\$33,031.85	\$6,983.31
Professional Srvs	\$630,844.57	\$196,226.81
Right of Way	\$320,000.00	\$0
Construction	\$1,815,997.15	\$0

PUBLIC STATUS – The contractor begin the design process for Section C.

Activities since last period: The alignment of the Greenway changed due to conflicts with the Greenway within the City's Sewer Easement. The City of Columbia approved the latest changes due to the conflucts with their sewer easement for the new Greenway alignment. The hydraulic study started with the approved alignment and now have preliminary boardwalk profile. The goal in the hydro design and study is to have a no rise condition.

Activities for next period: The 30% Boardwalk plans will be dependent on the hydro study and confirmation of no rise. Once the OET's hydraulic team feels comfortable with their findings, the Structural team will move the boardwalk plans to 30% plan submittal. Theh 70% ROW plans will be complete on or about 07/02/2021, the Boring Field work will be complete on 06/30/2021, and the Boring Report will be complete on 07/16/2021.

Issues and resolutions:

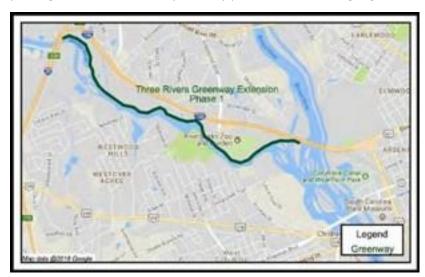
MAY 2021

THREE RIVERS GREENWAY

Project 144 | Districts 5

SCOPE

The proposed Three Rivers Greenway Extension Ph. 1 project incorporates an 8-foot-wide concrete trail that undulates from I-26 along the Saluda River, and continues past Riverbanks Zoo to the confluence of the Saluda and Broad Rivers. Features of the greenway will include boardwalks, a maintenance building, security lighting, renovated boat ramp, parking lot, environmentally friendly public restrooms, signage and information kiosks.



Project Length: 3.20 mi District: 5 PM: Kim Toney Design: Ken Simmons Construction: AOS Specialty

SCHEDULE

ACTIVITY NAME	BASELINE START	FORECAST/ ACTUAL START	BASELINE FINISH	FORECAST/ ACTUAL FINISH
Design	12-Jan-2015	12-Jan-2015	05-Jan-2016	06-May-201
Right of Way	12-Jul-2015	22-Apr-2016	07-Apr-2016	18-Oct-2016
Utilities	12-Jul-2015	06-May-2016	07-Aug-2016	22-Oct-2017
Construction	08-Apr-2016	24-Jul-2017	10-Apr-2019	30-Sept-2021

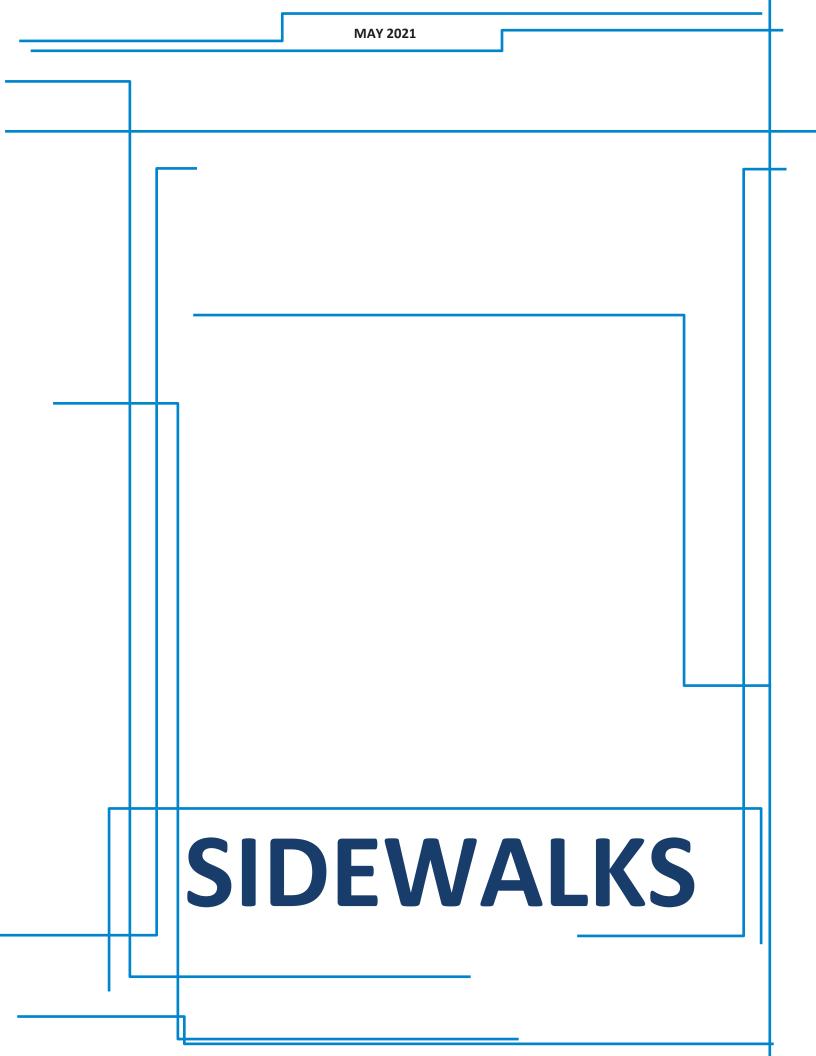
COST STATUS

PHASE	*2020 Q4 ESTIMATE	EXPENDED TO DATE
Personnel	\$746,120.11	\$581,692.70
Professional Srvs	\$120,000.00	\$108,854.70
Right of Way	\$192,040.00	\$50,340.00
Construction	\$6,864,887.89	\$6,468,296.27

PUBLIC STATUS – Final acceptance and approval of as-built survey and drawings.

Activities since last period: Completion of Three Rivers Greenway Phase 1 As-Built surveys and drawings Activities for next period: Property transfer to City of Columbia. Property transfer of Candi Lane property to the City of Columbia. Property transfer of Boozer property. Payment of David Jordan property. Resuming of Boyd Island Connection construction work.

Issues and resolutions: CSX plan revision request of the covered pedestrian bridge connection to Boyd Island that has not been approved by Richland County. As-built plans and revisions, property survey for Richland County approval. Project turnover and acceptance process. Property agreements, right-of-way conveyance. Three Rivers Greenway Phase 1B Boyd Island Connection has encountered a delay due to the high water levels of the Saluda River and cannot install the cofferdam. It is estimated that this work will begin when the river water levels recede in late Spring and early Summer. The estimated completion date is September 30, 2021.



ALPINE ROAD SIDEWALK (TWO NOTCH ROAD TO PERCIVAL ROAD)

Project 146 | Districts 3, 8, 10

SCOPE

Scope includes resurfacing of Alpine Road from Two Notch Road to Percival Road and a sidewalk will be constructed on one side. Project includes SCDOT resurfacing funds.



Project Length: 2.4 mi District: 3, 8, 10 PM: Ali Eliadorani Design: Mead & Hunt

SCHEDULE

ACTIVITY NAME	BASELINE START	FORECAST/ ACTUAL START	BASELINE FINISH	FORECAST/ ACTUAL FINISH
Design	28-Jul-2015	28-Jul-2015	13-Feb-2019	17-May-2019
Right of Way	26-Jul-2018	30-Oct-2018	24-Jan-2019	10-Sept-2019
Utilities	26-Jul-2018	30-Oct-2018	11-Sept-2019	15-Jun-2020
Construction	11-Jul-2019	18-Mar-2020	11-Jan-2021	18-Sept-2021

COST STATUS

PHASE	*2020 Q4 ESTIMATE	EXPENDED TO DATE
Personnel	\$100,000.00	\$52 <i>,</i> 669.96
Professional Srvs	\$620,000.00	\$337,913.80
Right of Way	\$29,176.80	\$20,730.00
Construction	\$4,604,864.33	\$178,326.86

* Note: Funding includes \$803K in Federal Resurfacing funds and a \$180K Federal TAP Grant. Note: Referendum amount includes Sidewalk and Bikeway project funds.

PUBLIC STATUS – The County is in the process of putting the necessary documents together to prepare the project for advertisement. The final design has been approved, and signed\sealed plans have been received by the County.

Activities since last period: Finalize project for advertisement.

Activities for next period: Advertise project.

Issues and resolutions:

HARRISON ROAD SIDEWALK PACKAGE S12 (TWO NOTCH RD TO FOREST DR)

Project 164 | Districts 3

SCOPE

Project consists of a 5 ft. wide sidewalk on one side of Harrison Road from Two Notch Road to Forest Drive.



Project Length: 1.2 mi District: 3 PM: Rasheed Muwwakkil, Sr. Design: Mead & Hunt Construction: AOS Specialty

SCHEDULE

ACTIVITY NAME	BASELINE START	FORECAST/ ACTUAL START	BASELINE FINISH	FORECAST/ ACTUAL FINISH
Design	28-Jul-2015	28-Jul-2015	27-Apr-2017	15-Dec-2018
Right of Way	10-Feb-2017	19-Jun-2017	22-Oct-2017	13-Jun-2018
Utilities	10-Feb-2017	19-Jun-2017	23-Mar-2018	30-May-2020
Construction	12-Jan-2018	30-Jan-2020	12-Jan-2019	29-Jan-2021

COST STATUS

PHASE	*2021 Q2 ESTIMATE	EXPENDED TO DATE
Personnel	\$150,000.00	\$142,105.61
Professional Srvs	\$270,000.00	\$248,746.25
Right of Way	\$96 <i>,</i> 240.00	\$92,165.00
Construction	\$1,725,897.69	\$1,725,897.69

PUBLIC STATUS – The construction is approximately 99% complete.

Activities since last period: The Contractor has completed the construction of the Concrete Sidewalk, Concrete Curb & Gutter and Concrete Driveway.

Activities for next period: The County is in the process of closing out the project.

Issues and resolutions: Richland County is waiting on the contractor to submit the as-built drawings, the project can be closed out once they are received.

PERCIVAL ROAD SIDEWALK (FOREST DR TO DECKER BLVD)

Project 178 | Districts 6, 8, 10

SCOPE

Project consists of a 5 ft. wide concrete sidewalk on one side along Percival Road from Forest Drive to Decker Boulevard.



Project Length: 1.5 mi District: 6, 8, 10 PM: Mohammed Al-Tofan Design: Holt Consulting

SCHEDULE

ACTIVITY NAME	BASELINE START	FORECAST/ ACTUAL START	BASELINE FINISH	FORECAST/ ACTUAL FINISH
Design	20-Oct-2016	20-Oct-2016	04-Jan-2018	27-Mar-2020
Right of Way	07-Jun-2017	24-Oct-2019	22-Feb-2018	03-Dec-2019
Utilities	07-Jun-2017	24-Oct-2019	22-Aug-2018	16-Oct-2020
Construction	22-Jun-2018	14-Aug-2020	18-Dec-2018	02-Mar-2021

COST STATUS

PHASE	*2020 Q4 ESTIMATE	EXPENDED TO DATE
Personnel	\$40,960.87	\$154,216.62
Professional Srvs	\$500,000.00	\$455,763.42
Right of Way	\$7,140.00	\$1,350.00
Construction	\$2,076,995.18	\$0

Note: Funding for this project includes \$2.5M in CTC funds.

PUBLIC STATUS – A service order modification was issued to the OET to incorporate the drainage alternatives to avoid a major waterline conflict. The OET resumed design based on the service order modification.

Activities since last period: A new alternative to address drainage was suggested by the OET to use underneath drainage flume. This alternative is accepted by SCDOT but they provided some comments that need to be addressed. The OET are working on the SCDOT comments and the project design.

Activities for next period: Work on addressing the SCDOT comments regarding the drainage alternatives.

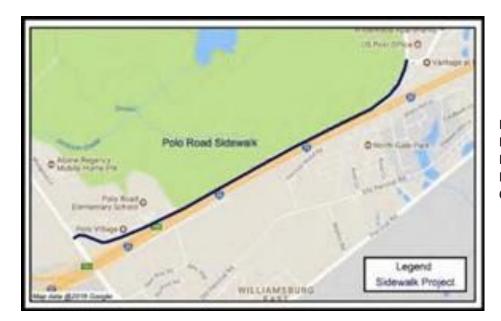
Issues and resolutions: Major waterline conflict was determined that required to make some design changes.

POLO ROAD SIDEWALK PACKAGE S13 (MALLET HILL ROAD TO ALPINE ROAD)

Project 180 | Districts 8, 9, 10

SCOPE

Project consists of a shared-use path along the north side of Polo Road from Alpine Road to Mallet Hill Road.



Project Length: 1.7 mi
District: 8, 9, 10
PM: Mohammed Al-Tofan
Design: Mead & Hunt
Construction: Palmetto Sitework

SCHEDULE

ACTIVITY NAME	BASELINE START	FORECAST/ ACTUAL START	BASELINE FINISH	FORECAST/ ACTUAL FINISH
Design	28-Jul-2015	28-Jul-2015	27-Jan-2017	28-Dec-2018
Right of Way	26-Nov-2016	12-Apr-2017	26-May-2017	12-Feb-2019
Utilities	26-Nov-2016	13-Apr-2017	09-Aug-2017	29-May-2020
Construction	29-May-2017	14-Jan-2020	29-May-2018	13-Jan-2021

COST STATUS

PHASE	*2020 Q4 ESTIMATE	EXPENDED TO DATE
Personnel	\$64,821.09	\$151,194.15
Professional Srvs	\$245,126.72	\$245,126.72
Right of Way	\$251,690.00	\$250,815.00
Construction	\$1,919,781.50	\$1,592,519.02

PUBLIC STATUS – The project was substantially completed on March 31, 2021. Contractor is working on the repairs and punch list items.

Activities since last period: Final walk through. Development of a punch list for final completion.

Activities for next period: Repair City of Columbia water appurtenances. Address the issues developed from the punch list in the final walk through.

Issues and resolutions: Many utility conflicts are noticed on this project (fire hydrants, ventilation shafts, traffic signal loops, etc...) which required continuous coordination with all utilities including City of Columbia and SCDOT. Some City of Columbia water appurtenances was found damaged due to construction and need to be repaired.

SIDEWALK PACKAGE S-10 CLEMSON ROAD PH. 1 SIDEWALK

Project 769 | Districts 9, 10

SCOPE

Project scope includes the design and construction of 5-foot concrete sidewalks along the following road: Clemson Road Phase 1 (Frontage Road to Percival).



Project Length: 0.41 mi District: 9, 10 PM: Rasheed Muwwakkil, Sr. Design: PDT

SCHEDULE

ACTIVITY NAME	BASELINE START	FORECAST/ ACTUAL START	BASELINE FINISH	FORECAST/ ACTUAL FINISH
Design	14-Mar-2019	04-Jan-2020	17-Jul-2019	08-May-2020
Right of Way				
Utilities				
Construction				

COST STATUS

PHASE	*2020 Q4 ESTIMATE	EXPENDED TO DATE
Personnel	\$50,000.00	\$6,672.59
Professional Srvs	\$36,593.20	\$0
Right of Way	\$2,859.18	\$0
Construction	\$396,234.31	\$18,310.37

PUBLIC STATUS – The pre-construction meeting was held on Monday, May 10, 2021. The contractor is in the process of submitting the required submittals for review and approval.

Activities since last period: The construction signed the Notice to Proceed and is in the process of submitting all required submittals to the County for review and approval.

Activities for next period: The project will officially start on or about Tuesday, June, 15, 2021 after all of the required submittals are approved.

Issues and resolutions:

SIDEWALK PROGRAM

Project 41

SCOPE

Scope includes the planning, design and construction of sidewalks in Richland County as identified in the 2012 Transportation Sales Tax Referendum.

#	PROJECT	DISTRICT	STATUS
1	Alpine Road Sidewalk (Two Notch Road to Percival Road)	3, 8, 10	2021 Construction
2	Leesburg Road Sidewalk (Garners Ferry Road to Semmes Road)	11	2021 Construction
3	Percival Road Sidewalk (Forest Dr to Decker Blvd)	6	2021 Construction
4	Polo Road Sidewalk (Mallet Hill Road to Alpine Road)	8, 9, 10	Under Construction
5	Clemson Road Sidewalk (Two Notch Road to Percival Road)	9, 10	Under Construction
6	Harrison Road Sidewalk (Two Notch Road to Forest Dr)	3	Project Complete
7	Clemson Road Sidewalk (Longtown Road to Two Notch Road)	7, 8, 9	Project Complete
8	Atlas Road Sidewalk (Fountain Lake Way to Garners Ferry Road)	11	Construct with Widening
9	Prospect Road Sidewalk (Wilmot Ave to Yale St)	5	Council deferred based on public input
10	Shandon St Sidewalk (Rosewood Dr to Heyward St)	5	Council deferred based on public input
11	Shandon St Sidewalk (Wilmot Ave to Wheat St)	5	Council deferred based on public input
12	Bluff Road Sidewalk (Rosewood Dr to Beltline Blvd)	10	In Design. Construct with Widening.
13	Broad River Road Sidewalk (Royal Tower Road to Woodrow St)	1	In Design. Construct with Widening.
14	Lower Richland Sidewalk (Rabbit Run Road to Garners Ferry Road)	11	In Design. Construct with Widening.
15	Polo Road Sidewalk (Two Notch Road to Mallet Hill Road)	8, 9, 10	In Design. Construct with Widening.
16	Sunset Dr Sidewalk (Elmhurst Road to River Dr)	4	2021 Construction
17	Magnolia St Sidewalk (Two Notch Road to Pinehurst Road)	3	Project Complete
18	School House Road Sidewalk (Two Notch Road to Ervin St)	3	Project Complete
19	Koon Road Sidewalk (Malinda Road to Farmview St)	3	Project Complete
20	Assembly St Sidewalk (Whaley St to Beltline Blvd)	5, 10	Dropped By Council
21	Broad River Road Sidewalk (Harbison Blvd to Bush River Road)	2, 4, 5	Dropped By Council
22	Broad River/LMB Sidewalk (I-26 to Harbison Blvd)	2	Dropped By Council
23	Fort Jackson Blvd Sidewalk (Wildcat Road to I-77)	6	Dropped By Council
24	Huger St Sidewalk (Blossom St to Gervais St)	5	Dropped By Council
25	Two Notch Road Sidewalk (Alpine Road to Spears Creek Church)	3, 7, 8, 9	Dropped By Council
26	Blossom St. Sidewalk (Williams St to Huger St)	5	Project Complete
27	Blythewood Road Sidewalk (I-77 to Main St)	2	Project Complete
28	Bratton St Sidewalk (King St to Maple St)	5	Project Complete

#	PROJECT	DISTRICT	STATUS
29	Broad River Road Sidewalk (Greystone Blvd to Broad River	4, 5	Project Complete
30	Calhoun St Sidewalk (Gadsden St to Wayne St)	4	Project Complete
31	Colonial Dr Sidewalk (Harden St to Academy St)	4	Project Complete
32	Columbiana Dr Sidewalk (Lex. Co. Line to Lake Murray Blvd)	2	Project Complete
33	Franklin St Sidewalk (Sumter St. to Bull St)	4	Project Complete
34	Gervais St. Sidewalk (Gist St. to 450' w Gist)	5	Project Complete
35	Gervais St. Sidewalk (Gist St. to Huger St.)	5	Project Complete
36	Grand St Sidewalk (Shealy St to Hydrick St)	4	Project Complete
37	Jefferson St Sidewalk (Sumter St. to Bull St)	4	Project Complete
38	Laurel St Sidewalk (Gadsden St to Pulaski St)	4, 5	Project Complete
39	Lincoln St Sidewalk (Heyward St to Whaley St)	5	Project Complete
40	Lyon St Sidewalk (Gervais St. to Washington St)	5	Project Complete
41	Maple St Sidewalk (Kirby St to Gervais St)	6	Project Complete
42	Mildred Ave Sidewalk (Westwood Ave to Duke Ave)	4	Project Complete
43	Pelham Dr Sidewalk (Gills Creek Pkwy to Garners Ferry Road)	6	Project Complete
44	Pinehurst Road Sidewalk (Harrison Road to Forest Dr)	3	Project Complete
45	Royster St Sidewalk (Capers Avenue))	10	Project Complete
46	Senate St Sidewalk (Gladden St to King St)	5,6	Project Complete
47	Superior St Sidewalk (Marion Street)	5,10	Project Complete
48	Tryon St Sidewalk (Catawba Ave to Heyward St)	5	Project Complete
49	Veterans Road Sidewalk (Garners Ferry Road to Wormwood Dr)	11	Project Complete
50	Veterans Road Sidewalk (Coachmaker Road to Coatsdale Road)	6, 11	Project Complete
51	Wayne St Sidewalk (Calhoun St to Laurel St)	4, 5	Project Complete
52	Wildwood Ave Sidewalk (Monticello Road to Ridgewood Ave)	4	Project Complete
53	Wiley St Sidewalk (Superior St to Edisto Ave)	10	Project Complete
54	Windover St Sidewalk (Two Notch Rd to Belvedere Dr)	3	Project Complete
55	Broad River Road Sidewalk (Lake Murray Blvd to Western Ln)	1	Unfunded in Referendum
56	Park St Sidewalk (Gervais St to Senate St)	5	Assigned to City

Issues and resolutions:

On August 1, 2019, County Council approved continuing project development, including construction, of all except for six sidewalks (currently with status of "Planning") within the Sidewalk Category. After construction begins on all other sidewalks, County will need to determine remaining available funding within the Sidewalk Category and make decisions regarding the remaining six.

SUNSET DRIVE SIDEWALK (ELMHURST ROAD TO RIVER DR)

Project 187 | Districts 4

SCOPE

Project consists of a 5 ft. wide sidewalk along the north side of Sunset Drive from River Drive to Elmhurst Road.



SCDOT: P029406 Project Length: 0.75 mi District: 4 PM: Jeff McNesby Design: Mead & Hunt

SCHEDULE

ACTIVITY NAME	BASELINE START	FORECAST/ ACTUAL START	BASELINE FINISH	FORECAST/ ACTUAL FINISH
Design	28-Jul-2015	28-Jul-2015	02-Apr-2018	27-Feb-2020
Right of Way	09-Oct-2017	02-May-2019	09-Apr-2018	27-Dec-2019
Utilities	09-Oct-2017	02-May-2019	04-Oct-2018	10-Feb-2021
Construction	04-Aug-2018	12-Aug-2020	04-Feb-2020	12-Feb-2022

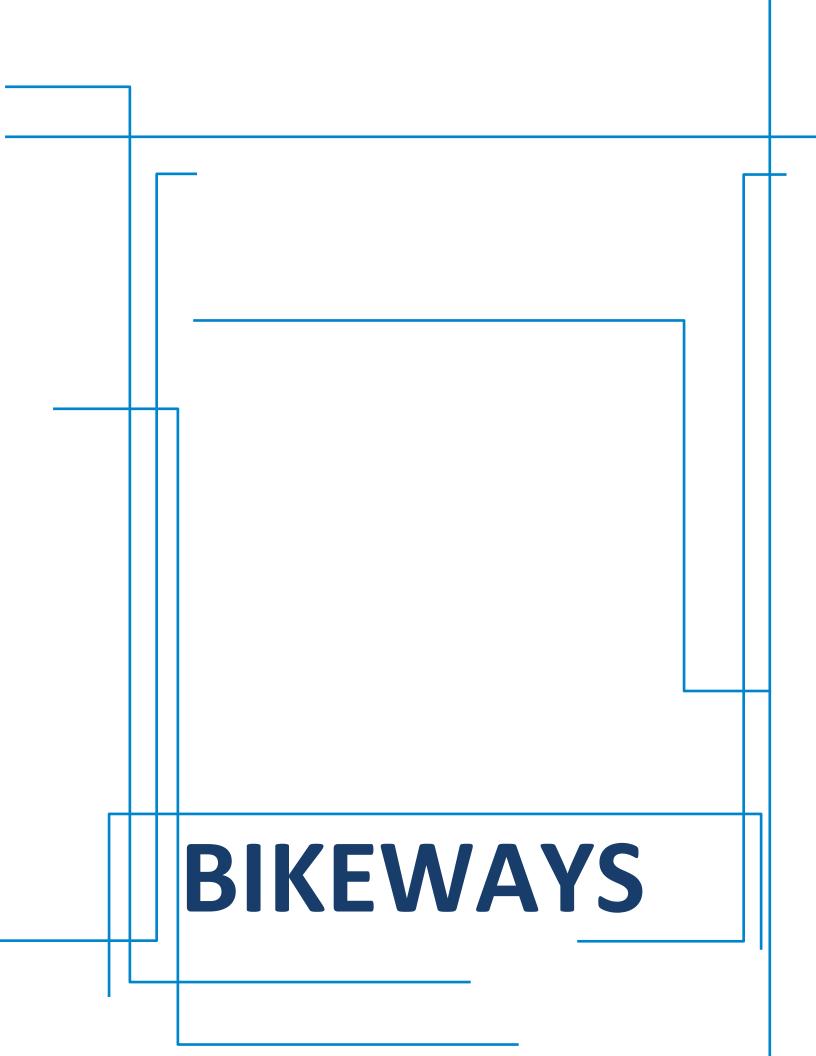
COST STATUS

PHASE	*2020 Q4 ESTIMATE	EXPENDED TO DATE
Personnel	\$75,000.00	\$42,880.74
Professional Srvs	\$346,155.83	\$471,394.91
Right of Way	\$82,613.00	\$55,218.84
Construction	\$1,965,510.35	\$107,191.09

PUBLIC STATUS – Right-of-Way acquisition services are nearly complete. 95% Construction Plans were submitted to SCDOT on May 24, 2019. Awaiting SCDOT District Maintenance response regarding sanitary sewer outfall relocation.

Activities since last period:

Activities for next period: Get with OET to address remaining issues with sewer and drainage Issues and resolutions: Catch basin cover SCDOT approval, sewer outfall, ROW finalizations



BIKEWAY PROGRAM – ROAD DIETS

Project 785 | Districts 2, 4, 5

SCOPE

Road Diets are projects where a four-lane road is restriped to create a two-lane road with a center turn lane; and sharrows, where vehicle and bike traffic share the road when there is not enough room for a bike lane. Originally, this project had six identified roads, but two were removed due to safety concerns and coordination with USC's bikeway planning program.

#	PROJECT	DISTRICT	STATUS
1	Calhoun St Bikeways (Wayne St to Harden St)	4	Included in the City of Columbia Bikeway IGA
2	Columbiana Dr Bikeways (Lake Murray Blvd to Lexington County Line)	2	Removed from Program due to SCDOT design restrictions
3	Hampton St Bikeways (Pickens St to Harden St)	4	Deferred at 3/19/2019 Council Meeting
4	Pendleton St Bikeways (Lincoln St to Marion St)	4, 5	Funding provided to USC
5	Pickens St Bikeways (Washington St to Rosewood Dr)	4, 5	
6	Pickens St/Washington St/Wayne St Bikeways (Hampton St (west) to Hampton St (east))	4, 5	Included in the City of Columbia Bikeway IGA

BIKEWAY PROGRAM - RESTRIPING

Project 787 | Districts 2, 3, 4, 5, 6, 7, 8, 10, 11

Included in project 146- Alpine Road Sidewalk. Removed from program by SCDOT due to design restrictions. Combine with future SCDOT Resurfacing Project. SCDOT to construct. Removed from program by SCDOT due to design
restrictions. Combine with future SCDOT Resurfacing Project. SCDOT to construct. Removed from program by SCDOT due to design
construct. Removed from program by SCDOT due to design
restrictions.
Combine with future SCDOT Resurfacing Project. SCDOT to construct.
Removed from program by SCDOT due to design restrictions.
SCDOT to replace Blossom St. bridge over RR. SCDOT to construct.
A segment is included as a part of project 273- Blythewood Road Widening.
Removed from program by SCDOT due to design restrictions.
Removed from program by SCDOT due to design restrictions.
Removed from program by SCDOT due to design restrictions.
Combine with future SCDOT Resurfacing Project. SCDOT to construct.
Combine with future SCDOT Resurfacing Project. SCDOT to construct.
Funding provided to USC
Removed from program by SCDOT due to design restrictions
Removed from program by SCDOT due to design restrictions.
Removed from program by SCDOT due to design restrictions.
SCDOT widening with bike lanes from Fairmont to Semmes.
Removed from program by SCDOT due to design restrictions.
Funding provided to USC
Completed by SCDOT
Removed from program by SCDOT due to design restrictions.

PROJECT	STATUS
Shop Road Bikeways (Beltline Blvd to Pineview Dr)	Removed from program by SCDOT due to design restrictions.
Sumter St Bikeways (Washington St to Senate St)	Removed from program by SCDOT due to design restrictions.
Whaley St Bike Lanes (Lincoln St to Pickens St)	Restripe from Main to Pickens.
Wheat St Bikeways (Harden St to King St)	Removed from program by SCDOT due to design restrictions.

BIKEWAY PROGRAM – SHARED USE PATHS

Project 786 | Districts 2, 3, 4, 5, 7, 8, 9, 10

SCOPE

Shared Use Paths are paths over 5 feet wide used for bicyclists and pedestrians. Eight projects were identified in the 2012 Referendum. In 2019, Council voted to remove SUPs from future projects, so these projects listed below will focus on bikeway installation.

PROJECT	DISTRICT	STATUS
Assembly St Bikeways (Blossom to Rosewood)	10	Concept Report Prepared
Assembly St Bikeways (Blossom to Rosewood)	5, 10	Concept Report Prepared
Broad River Road Bikeways (Harbison to Bush River)	2, 4, 5	Planning Phase
Broad River\Lake Murray Blvd (I-26 to Harbison)	2	Planning Phase
Clemson Road Bikeways (Summit Pkwy to Percival)	8, 9, 10	Portion incl. in Clemson Widening
Colonial Drive Bikeways (Bull to Slighs)	4	Planning Phase
Dutchman Blvd Bikeways (Broad River to Lake Murray)	2	Rem. Due to Development
Polo Road Bikeways (Two Notch to 640' S. of Mallet Hill)	8, 9, 10	Incl. in Polo Road Widening
Two Notch Road Bikeways (Alpine to Spears Creek Church)	3, 7, 8, 9	Planning Phase

PEDESTRIAN IMPROVEMENT PROJECTS

Project 767 | District 3, 4, 5, 6, 8, 9, 10

SCOPE

The following improvements are proposed to be made to these intersections: (1) Installation of ADA compliant handicap ramps where none currently exist and replacement of existing handicap ramps which are in a state of disrepair and/or do not meet standards; (2) Installation of pedestrian signal appurtenances with push buttons; (3) Installation or replacement of detectable warning surfaces; and (4) Installation or replacement of crosswalks.



PM: Kim Toney Design: Mead & Hunt Construction: AOS Specialty

PROJECT	DISTRICT	STATUS
Assembly St and Calhoun St Pedestrian Improvements	4	Construction Complete
Assembly St and Gervais St Pedestrian Improvements	4, 5	Construction Complete
Assembly St and Laurel St Pedestrian Improvements	4	Construction Complete
Assembly St and Washington St Pedestrian Improvements	4, 5	Construction Complete
Blossom St and Saluda Ave Pedestrian Improvements	5	Construction Complete
Elmwood Ave and Park St Pedestrian Improvements	4	Construction Complete
Main St and Calhoun St Pedestrian Improvements	4	Construction Complete
Rosewood Dr and Beltline Blvd Pedestrian Improvements	5,6	Construction Complete
Rosewood Dr and Harden St Pedestrian Improvements	5	Construction Complete
Rosewood Dr and Holly St Pedestrian Improvements	5	Construction Complete
Rosewood Dr and Marion St Pedestrian Improvements	5, 10	Construction Complete
Rosewood Dr and Ott Road Pedestrian Improvements	5	Construction Complete
Rosewood Dr and Pickens St Pedestrian Improvements	5, 10	Construction Complete
Two Notch Road and Brickyard Road Pedestrian Improvements	8, 9	Construction Complete
Two Notch Road and Maingate Dr/Windsor Lake Blvd Pedestrian Improvements	3	Construction Complete
Two Notch Road and Sparkleberry Ln Pedestrian Improvements	9	Construction Complete

PEDESTRIAN IMPROVEMENT PROJECTS

Project 767 | District 3, 4, 5, 6, 8, 9, 10

SCOPE

The following improvements are proposed to be made to these intersections: (1) Installation of ADA compliant handicap ramps where none currently exist and replacement of existing handicap ramps which are in a state of disrepair and/or do not meet standards; (2) Installation of pedestrian signal appurtenances with push buttons; (3) Installation or replacement of detectable warning surfaces; and (4) Installation or replacement of crosswalks.

COST STATUS

PHASE	*2020 Q4 ESTIMATE	EXPENDED TO DATE
Personnel	\$57,655.76	\$30,860.24
Design	\$38,282.87	\$28,282.87
Construction	\$1,040,141.43	\$711,015.25

PUBLIC STATUS – Final inspection complete.



DIRT ROAD PAVING PACKAGE "K"

Project 788 | Districts 10, 11

SCOPE

The work consists of complete sitework and traffic control including, but not limited to: clearing and grubbing, demolition, unclassified excavation, borrow excavation, sub-base, earth base and aggregate base courses, hot mix asphalt, pavement markings, signage, storm drainage piping and structures, grassing and erosion control measures located within Richland County.



Project Length: 0.952 mi District: 10, 11 PM: Jeff McNesby

PROJECT	DISTRICT	STATUS
Robert James Road	10	Construction
Rocky Road	11	Construction
Barkley Road	11	Construction
South Dr	10	Construction

PUBLIC STATUS – Design is 100% complete, Construction is 15% completed.

Activities since last period: Construction underway on Robert James Rd. Mobilization on Rocky Road. Activities for next period: Continue construction on Robert James Rd. Start construction on Rocky Road. Issues and resolutions:

DIRT ROAD PAVING PROJECTS YEARS 1 & 2

Project 331 | Districts 1, 2, 7, 8, 9, 10, 11

SCOPE

The work consists of complete sitework and traffic control including, but not limited to: clearing and grubbing, demolition, unclassified excavation, borrow excavation, sub-base, earth base and aggregate base courses, hot mix asphalt, pavement markings, signage, storm drainage piping and structures, grassing and erosion control measures located within Richland County.

Project Length: 8.47 mi **District:** 1, 2, 7, 8, 9, 10, 11 **PM:** Jeff McNesby **Design:** TBD

PROJECT	DISTRICT
Ashbury St	7
Country Place Ln	10
Dry Branch Way	10
Entzminger Road	2
Goodwin Way	10
Grant Road	11
Jackson Road	10
Ken Webber Road	1
Lacaya Road	2
Larger St	7
Nathan Ridge Ln	10
Old Palmetto Cir	10
Ollie Daily Road	7

PROJECT	DISTRICT
Ravenbrook Road	1
Robert McKenzie Road	10
Rockerfella Ln	10
Sandhill Estates Road	7
Sassafras Road	10
Smith Myers Road	7
Smithcreek Road	10
South Scott Road	10
Spring Creek Road	10
Taylor Arch Road	10
Twin Ponds Road	2
Sara Matthews Road	7

PUBLIC STATUS – Bid package under development.

Activities since last period: Coordinating with Public Works to confirm previously completed survey design for Larger Street and Nathan Ridge Lane.

Activities for next period: Finalize bid package. Confirm survey. Issues and resolutions:

DIRT ROAD PAVING PROJECTS YEARS 3 & 4

Project 417 | Districts 1, 2, 7, 8, 9, 10, 11

SCOPE

The work consists of complete sitework and traffic control including, but not limited to: clearing and grubbing, demolition, unclassified excavation, borrow excavation, sub-base, earth base and aggregate base courses, hot mix asphalt, pavement markings, signage, storm drainage piping and structures, grassing and erosion control measures located within Richland County.

Project Length: 10.72 mi **District:** 1, 2, 7, 8, 9, 10, 11 **PM:** Jeff McNesby **Design:** TBD

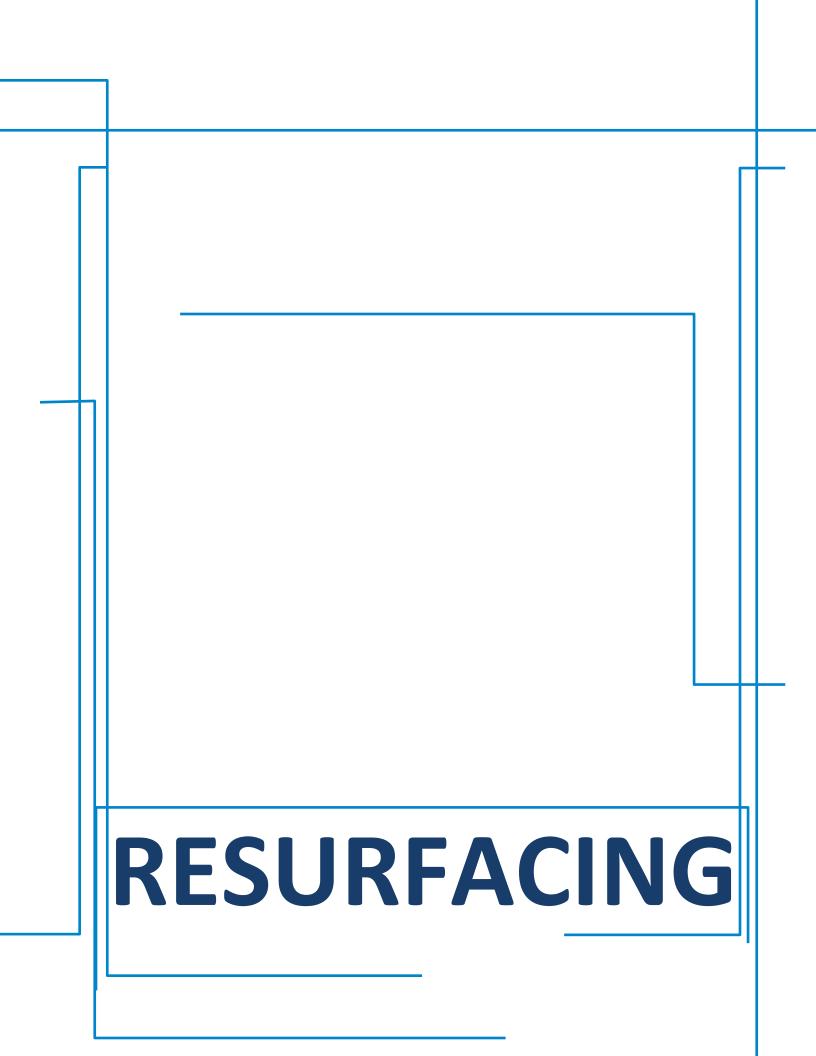
PROJECT	DISTRICT
Bow String Road	9
Cornell Adams Run	11
Davis Smith Road	7
Dogwood Shores Ln	11
Faust St	3
Governor Pond Road	7
H L Clarkson Road	10
High Valley Trl	7
Lake Dogwood Cir S	11
Maggie Hipp Road	2
Melton Road	9
Pilgrim Church Road	7
Rosa Dowdy Ln	10

PROJECT	DISTRICT
Sam Dubard Road	7
Sandy St	9
Snow Road	7
Stone House Road	1
Tall Oaks Dr	1
Vallenga Road	9
Wessinger Ln	7
Wider Road	11
Wilson McCoy Road	10

PUBLIC STATUS – Council directed staff to relaunch projects.

Activities since last period: Developing bid packages for Tall Oaks Dr, Maggie Hipp Rd, Rosa Dowdy Ln, Bow String Rd, and Vallenga Rd. Completed designs for Lake Dogwood Circle, Dogwood Shores Lane, and Wider Rd.

Activities for next period: Expect to have remaining bid packages completed in June. Issues and resolutions:

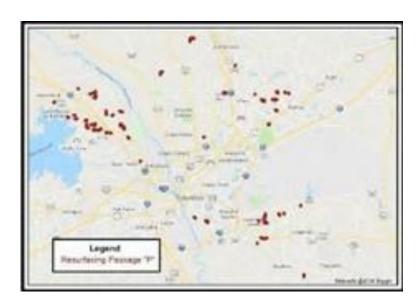


RESURFACING PACKAGE "P"

Project 765 | Districts 1, 2, 7, 8, 9, 10, 11

SCOPE

Scope includes concrete pavement patching, cleaning and resealing of joints, and routing, cleaning and sealing of random cracks in pavements of approximately 3.05 miles of roadway (24 roads) and the milling, full depth patching, and/ or resurfacing of approximately 9.42 miles of asphalt roadway (57 roads).



Project Length: 12.47 mi District: 1, 2, 7, 8, 9, 10 PM: Rasheed Muwwakkil, Sr. Design: Palmetto Corp. of Conway

PROJECT	DISTRICT
W Ashford Court	1
Billsdale Court	1
Billsdale Road	1
Bradford Lane	9
Chadford Road	1
Crossthron Road	1
Dowgate Hill Court	8
Falmouth Rise Road	8
Hampstead Court	8
Ixworth Green	8
Lambeth Walk	8
Lyne Cove Court	1
Newgate End	8
Oak Hampton Road	1
Polo Ridge Circle	8, 9
Rainsborough Way	8
Ramsbury Court	1
South Brick Road	8

PROJECT	DISTRICT
Trinity Three Circle	1
Trinity Three Court	1
Trinity Three Road	1
Upton Grey Court	1
Upton Grey Road	1
Wells Garden Court	1
Arborland Court	2
Ashleys Place	11
Azalea Circle	2
Ballentine Point	1
Road	
Battery Road	1
Bedford Way	11
Bent Oak Court	7
Berkeley Forest Ct	11
Birchbark Court	8
Blackburn Road	1
Blue Bird Trail	1
Bonbon Lane	7

PROJECT	DISTRICT
Boulters Lock Road	1
Bronlow Drive	1
Brook Hollow Drive	8
Carolee Court	1
Cavendish Court	1
Clouser Drive	1
Craven Arms Court	1
Evelyn Court	2
Exton Shore Drive	11
Falbrook Court	10
Fincastle Avenue	10
Garland Street	10
Gidding Court	1
Gowham Court	1
Grantham Circle	7
Grayside Road	1
Grey Oak Lane	2
Greys Court	11

PROJECT	DISTRICT
Hawks Ridge Lane	1
Jadetree Court	11
Key Road	10
Kristyben Court	1
Lely Court	1
Maid Lynn Court	1
North Palace Court	2
Oak Knoll Drive	2
Oakleaf Circle	2
Old Garners Ferry	11
Old Tree Court	2
Padgett Woods Blvd	11
Penningail Court	1
Raintree Drive	1
Ramblewood Drive	11
Regents Court	11
Ridgetop Court	9
Riverwalk Court	2

PROJECT	DISTRICT
Southhampton Dr	1
Spring Hope Road	10
Sugar Pine Court	9
Sutton Way	1
Warly Court	7
Wheatstone	8

COST STATUS

PHASE	*2020 Q4 ESTIMATE	EXPENDED TO DATE
Personnel	\$380,000.00	\$73,284.88
Util\Const.	\$3,477,238.39	\$3,048,300.54

PUBLIC STATUS – The project is substantially completed. The project is in the process of being completely closed out.

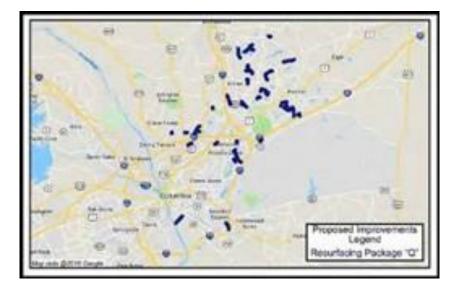
Activities since last period: –The final pay application was submitted, processed and paid out to the Contractor. Activities for next period: The County has officially closed out the project. Issues and resolutions:

RESURFACING PACKAGE "Q"

Project 770 | Districts 2, 3, 7, 8, 9, 10, 11

SCOPE

Milling, full depth patching, and/or resurfacing of approximately 16.74 miles of roadway located within Richland County.



Project Length: 0.81 mi District: 1, 3, 5, 10 PM: Rasheed Muwwakkil, Sr. Design: Cherokee, Inc.

PROJECT	DISTRICT
Almeda Dr	8
Ashley Brook Court	8
Ashley Crest Dr	7
Athena Dr	8
Bombing Range Road	9
Bradbury Dr	7
Brickingham Way	8
Briercliff Dr	7
Carriage House Road	8
Centeridge Dr	10
Clover Bay Dr	7
Cokesbury Dr	3
Columbia Club Drive E	9
Decker Blvd	8
Decker Park Road	8
Foxfield Lane	9
Glen Green Dr	7
Glenshire Dr	7

PROJECT	DISTRICT
Hillvale Court	7
Hillvale Drive	7
Holly Ridge Court	7
Holly Ridge Lane	7
Humble Drive	8
Huntcliff Court	9
Longtown Road W	7,9
Lost Tree Drive	8
Meadowlake Court	7
N Chateau Drive	8
Norse Way	9
Oakmist Way	2
Old Iron Road	10
Olde Springs Road	7
Petworth Court	7
Petworth Drive	7
Rockwood Road	11
Rosewood Drive	10

PROJECT	DISTRICT
S Brighton Road	10
Savannah Drive	7
Shallow Brook Drive	9
Shallow Pond Road	8
Siegfried Lane	9
Sommerset Drive	8
Springsdan Lane	9
Sprott Street	3
Stafford Road	10
Summer Vale Court	7
Tea Olive Road	9
Viking Drive	9
Wales Road	3
Watson Way	9
Whitehurst Way	7
Woodslands Village	9

COST STATUS

PHASE	*2020 Q4 ESTIMATE	EXPENDED TO DATE
Personnel	\$322,387.45	\$15,098.75
Design	\$375,000.00	\$375,000.00
Util\Const.	\$4,341,103.87	\$4,103,737.72

PUBLIC STATUS – The project has been substantially completed. The contractor is working on completing the punch list items.

Activities since last period: The contractor is still working on completing the punch list items.

Activities for next period: The Contractor will complete all of the punchlist items. After this is completed, the County will close the project out.

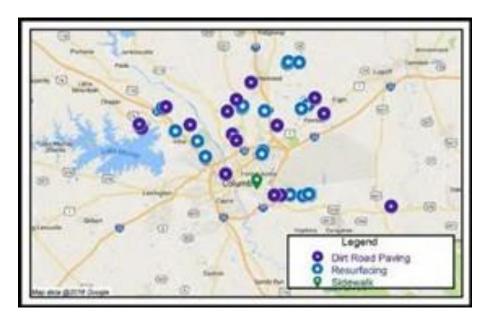
Issues and resolutions:

TRANSPORTATION IMPROVEMENT CONTRACT 1

Project 658 | Districts 1, 2, 3, 5, 6, 7, 9, 10, 11

SCOPE

The Transportation Improvement Contract 1 includes Resurfacing, Dirt Road Paving and Sidewalk projects. Resurfacing scope: milling, full depth cement stabilization, and/or resurfacing of 21 roads. Sidewalk scope: installation of a 5-footwide concrete sidewalk along Capers Avenue. Dirt Roads scope: asphalt paving of 16 dirt roads.



Project Length: 8.50 mi **District:** 1, 2, 3, 5, 6, 7, 9, 10, 11 **PM:** Kim Toney **Design:** Palmetto Corp. of Conway

PROJECT	DISTRICT	
Capers Ave Sidewalk	5	A
Cedar Lake Road Resurfacing	7	Be
Montreat Court Resurfacing	11	Be
Amenity Ct Dirt Road Paving	1	Ca
Archer Ave Dirt Road Paving	9	Ca
Cabin Cove Road Dirt Road Paving	1	Fr
Deloach Drive Dirt Road Paving	11	G
Hattie Road Dirt Road Paving	7	G
Jeter St Dirt Road Paving	7	Н
Miller Road Dirt Road Paving	1	Н
Nassau Drive Dirt Road Paving	9	Ir
Normandy Road Dirt Road Paving	5	0
Paul Road Dirt Road Paving	2	Pa
Pringle Road Dirt Road Paving	11	Pa
Robert James Road Dirt Road Paving	10	Po
Shady Grove Church Road Dirt Road Paving	1	Sł
Tuck Court Dirt Road Paving	9	St
Tucker Town Court Dirt Road Paving	10	Su
Westchester Ave Dirt Road Paving	9	W

PROJECT	DISTRICT
Arborgate Circle Resurfacing	2
Beatty Downs Road Resurfacing	2
Bentwood Court Resurfacing	9
Calico Circle Resurfacing	2
Calico Lane Resurfacing	2
Frontier Road Resurfacing	2
Gatlin Court Resurfacing	11
Gatlin Drive Resurfacing	11
Harwood Drive Resurfacing	11
Hickory Ridge Drive Resurfacing	10
Irish Court Resurfacing	7
Old Well Road Resurfacing	1
Padget Road Resurfacing	11
Parkingson Drive Resurfacing	3
Powers Court Resurfacing	11
Sherry Court Resurfacing	3
Stoopwood Court Resurfacing	2
Summit Parkway Resurfacing	8
W Ashford Way Resurfacing	1

COST STATUS

PHASE	*2020 Q4 ESTIMATE	EXPENDED TO DATE
Personnel	\$440,000.00	\$406,020.00
Util\Const.	\$6,809,245.33	\$5,048,296.36

PUBLIC STATUS – The project has been substantially completed.
Activities since last period: Final inspection complete.
Activities for next period: Project closeout
Issues and resolutions:

RESURFACING PACKAGE "R"

Project 783 | Districts 1, 2, 7, 8, 9, 10, 11

SCOPE

Milling, full depth patching, and/or resurfacing of approximately 18.22 miles of roadway located within Richland County.



Project Length: 18.22 mi **District:** 1, 2, 7, 8, 9, 10, 11 **PM:** Ali Eliadorani

PROJECT	DISTRICT
Ashley Place	11
Averill Lane	1
Bedford Way	11
Belk Court	2
Bent Oak Court	7
Berkeley Forest Court	11
Berkeley Forest Drive	11
Bombing Range Road	9
Briercliff Drive	7
Bucktail Way	1
Candlewood Drive	11
Cardington Drive	11
Carolina Pines Drive	2
Columbia Club Drive E	9
Exton Shore Drive	11
Flowerwood Drive	11
Garner Lane	4
Greys Court	11
Harper Park Road	2

PROJECT	DISTRICT
Jadetree Court	11
Jadetree Drive	11
Kildare Drive	11
Kip Court	1
Little Hamilton Road	1
Longtown Road W	7, 9
Mountainbrook Drive	11
Muirfield Court W	9
Northpoint Blvd	2
Oak Knoll Drive	2
Olde Springs Road	3
Osbourne Lane	1
Padgett Woods Blvd	11
Pear Tree Circle	11
Prince Charles Lane	11
Radcot Court	8
Ragsdale Court	11
Raintree Lane	11
Ramblewood Drive	11

PROJECT	DISTRICT
Redington Way	1
Regents Court	<u>11</u>
Rosewood Drive	8
Salusbury Lane	8
Staffwood Court	1
Staffwood Drive	1
S. Royal Tower Drive	1
Stonemeade Drive	1
Ventura Court	8
W. Royal Tower Drive	1
Winding Creek Lane	8
Woodlands West	9
Wycliff Court	1

COST STATUS

PHASE	*2020 Q4 ESTIMATE	EXPENDED TO DATE
Personnel	\$10,000.00	
Util\Const.	\$5,493,804.00	\$0.00

PUBLIC STATUS – The Resurfacing Package R Project (RC-389-IFB-2021) bid opening was on December 16, 2020@ 3:00 PM. The Richland County Procurement and Contracting Office has reviewed four (4) submitted bids for Resurfacing Package R, submitted via Bonfire and found no discrepancies.

Activities since last period: Council approved the award of the Resurfacing Package R Project to Palmetto Corp. of Conway. Pre-Construction meeting took place via Zoom on April 1, 2021.

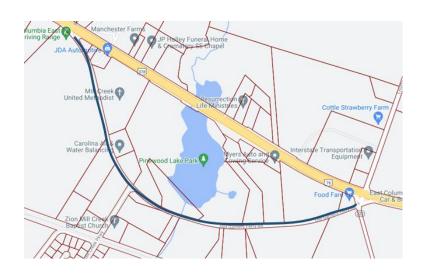
Activities for next period: Contractor to begin work. Due to three (3) SCDOT projects, the contractor will begin work early June 2021. Regardless of when to start, the contractor has to complete the work by December 30, 2021. Issues and resolutions:

TRANSPORTATION IMPROVEMENT CONTRACT 2 : OLD GARNER'S FERRY

Project | District

SCOPE

Milling, full depth patching, geogrid reinforcement (Biaxial), and/or resurfacing of Old Garner's Ferry located in Richland County.



Project Length: 1.1 mi District: 11 PM: Rasheed Muwwakkil, Sr. Design: NA

SCHEDULE

ACTIVITY NAME	BASELINE START	FORECAST/ ACTUAL START	BASELINE FINISH	FORECAST/ ACTUAL FINISH
Design				
Construction				

COST STATUS

PHASE	*2021 Q2 ESTIMATE	EXPENDED TO DATE
Personnel	\$20,000.00	\$0
Design	\$691,552.39	\$27,392.00
Construction	\$603,782.17	

PUBLIC STATUS – The Pre-Construction meeting was held on June 7, 2021 and the county is waiting on the contractor to sign and return the Notice to Proceed (NTP). After the NTP is signed and all submittals are approved, the construction for the project will begin.

Activities since last period: The project was awarded to Palmetto of Conway.

Activities for next period: The construction of the project will begin after the contractor submits the required submittals for approval.

Issues and resolutions:

COMPLETED PROJECTS

WIDENING	PROJECT COUNT	LENGTH (MILES)	DISTRICT	REFERENDUM	EXPENDED ¹	SUBSTANTIAL COMPLETION ²
425 Bluff Rd Widening Phase 1		0.50	10	\$7,752,371.79	\$9,724,497.79	Aug-2017
Widening Total	1	0.50		\$7,752,371.79	\$9,724,497.79	

	INTERSECTION	PROJECT COUNT	LENGTH (MILES)	DISTRICT	REFERENDUM	EXPENDED ¹	SUBSTANTIAL COMPLETION ²
292	Broad River Road and Rushmore Road Intersection	1		2	\$3,700,000.00	\$1,196,893.20	Jul-2016
294	Clemson Road and Rhame Road/North Springs Road Intersection	1		8, 9	\$3,500,000.00	\$3,852,225.29	Aug-2017
296	Farrow Road and Pisgah Church Road Intersection	1		7	\$3,600,000.00	\$2,068,722.09	Jul-2018
299	Kennerly Road and Coogler Road/Steeple Ridge Road Intersection	1		1	\$1,900,000.00	\$2,598,628.78	Dec-2016
302	North Springs Road and Risdon Way Intersection	1		8, 9	\$1,800,000.00	\$1,883,942.69	Dec-2016
304	Summit Pkwy and Summit Ridge Dr Intersection	1		8, 9	\$500,000.00	\$1,407,818.76	Jul-2016
305	Wilson Blvd. and Killian Road Intersection	1		7	\$2,600,000.00	\$404.80	
306	Wilson Blvd. and Pisgah Church Road Intersection	1		7			
	Intersection Total	8			\$21,200,000.00	\$13,009,040.42	

	SPECIAL	PROJECT COUNT	LENGTH (MILES)	DISTRICT	REFERENDUM	EXPENDED ¹	SUBSTANTIAL COMPLETION ²
289	Riverbanks Zoo Transportation-Related Projects 1	1		5	\$4,000,000.00	\$3,345,525.21	Aug-2016
290	Shop Road Extension Phase 1	1	1.00	10	\$71,800,000.00	\$32,446,865.66	Jul-2019
	Special Total	2	1.00		\$75,800,000.00	\$35,792,390.87	

	INNOVISTA	PROJECT COUNT	LENGTH (MILES)	DISTRICT	REFERENDUM	EXPENDED ¹	SUBSTANTIAL COMPLETION ²
319	Innovista Transportation Related Projects 1 - Greene Street	1	0.70	5	\$18,200,000.00	\$17,897,970.34	Dec-2016
	Innovista Total	1	0.70		\$18,200,000.00	\$17,897,970.34	

GREENWAY	PROJECT COUNT	LENGTH (MILES)	DISTRICT	REFERENDUM	EXPENDED ¹	SUBSTANTIAL COMPLETION ²
139 Lincoln Tunnel Greenway	1	0.60	4, 5	\$892,739.00	\$1,512,060.93	Jul-2016
Lincoln Tunnel Greenway	1	0.60		\$892 <i>,</i> 739.00	\$1,512,060.93	

	SIDEWALK	PROJECT COUNT	LENGTH (MILES)	DISTRICT	REFERENDUM	EXPENDED ¹	SUBSTANTIAL COMPLETION ²
413	2015 Sidewalk Package "S1"	2	0.24		\$452,391.00	\$143,492.06	May-2016
194	Wildwood Ave Sidewalk (Monticello Rd to Ridgewood Ave)		0.14	04			
196	Windover St Sidewalk (Two Notch Rd to Belvedere Dr)		0.10	03			
414	2015 Sidewalk Package "S2"	2	0.14		\$284,038.00	\$194,348.71	Aug-2016
174	Maple St Sidewalk (Kirby St to Gervais St)		0.06	06			
175	Mildred Ave Sidewalk (Westwood Ave to Duke Ave)		0.08	04			
415	2015 Sidewalk Package "S3"	2	0.43		\$1,166,827.00	\$313,136.25	Jul-2017
160	Franklin St Sidewalk (Bull St to N. Main St)		0.30	04			
166	Jefferson St Sidewalk (Bull St to Marion St)		0.13	04			
441	2015 Sidewalk Package "S4"	1	0.16		\$280,896.00	\$97,372.71	Aug-2016
195	Wiley St Sidewalk (Superior St to Edisto Ave)		0.16	10			
420	Previously Completed Sidewalk Projects	15	4.63		\$4,840,750.00		
148	Blossom St Sidewalk (Williams St to Huger St)		0.10	05			
149	Blythewood Rd Sidewalk (I-77 to Main St)		0.54	02			

	SIDEWALK	PROJECT COUNT	LENGTH (MILES)	DISTRICT	REFERENDUM	EXPENDED ¹	SUBSTANTIAL COMPLETION ²
151	Broad River Rd Sidewalk (Greystone Blvd to Broad River Bridge)		0.48	4, 5			
154	Calhoun St Sidewalk (Gadsden St to Wayne St)		0.10	4			
157	Colonial Dr Sidewalk (Harden St to Academy St)		0.37	4			
158	Columbiana Dr Sidewalk (Lex. County Line to Lake Murray Blvd)		0.98	2			
161	Gervais St Sidewalk (450' west of Gist St to Gist St)		0.05	5			
162	Gervais St Sidewalk (Gist St to Huger St)		0.19	5			
168	Laurel St Sidewalk (Gadsden St to Pulaski St)		0.20	4, 5			
170	Lincoln St Sidewalk (Heyward St to Whaley St)		0.11	5			
172	Lyon St Sidewalk (Gervais St to Washington St)		0.21	5			
179	Pinehurst Sidewalk (Harrison Road to Forest Drive)		0.70	3			
191	Veterans Sidewalk (Coachmaker Road to Coatsdale Road)		0.06	6, 11			
192	Veterans Sidewalk (Garners Ferry Rd to Wormwood Dr)		0.34	11			
193	Wayne St Sidewalk (Calhoun St to Laurel St)		0.20	4, 5			
442	Sidewalk Package "S5"	1	0.26		\$476,230.00	\$133,538.98	Mar-2017
184	Senate St Sidewalk (Gladden St to Kings St)		0.26	5, 6			
718	Sidewalk Package "S7"	3	0.75		\$1,880,076.00	\$181,606.42	Nov-2018
150	Bratton St Sidewalk (King St to Fairview (previously to Maple))		0.15	5			
163	Grand St Sidewalk (Shealy St to Hydrick St)		0.46	4			

	SIDEWALK	PROJECT COUNT	LENGTH (MILES)	DISTRICT	REFERENDUM	EXPENDED ¹	SUBSTANTIAL COMPLETION ²
188	Marion St Sidewalk (Dreher to Crestwood - previously Heyward/Marion/Superior/ Holt)		0.14	5, 10			
745	Sidewalk Package "S8"	2	0.16		\$701,220.00	\$113,209.52	Feb-2019
177	Pelham Dr Sidewalk (Gills Creek Parkway to Garners Ferry Rd)		0.09	6			
189	Tryon St Sidewalk (Catawba St to Heyward St)		0.07	5			
766	Sidewalk Package "S9"	1	0.33		\$92,891.00	\$193,406.14	Jul-2019
167	Koon Road Sidewalk (Malinda Road to Farmview Street)		0.33	3			
182	Capers Ave Sidewalk (S. Ravenel to S. Ott)(previously Royster St)	1	0.11	5	\$95,357.00	\$58,038.81	Feb-2019
	Sidewalk Total	30	7.21		\$10,270,676.00	\$1,428,149.60	

	BIKEWAY	PROJECT COUNT	LENGTH (MILES)	DISTRICT	REFERENDUM	EXPENDED ¹	SUBSTANTIAL COMPLETION ²
266	Two Notch Rd Bikeways (Head St to Albritton Rd - previously Beltline to Parklane)	1	3.50	3	\$892,739.00	\$1,512,060.93	Jul-2016
252	O'Neil Court Bikeway	1	1.35	3, 8	\$85,675.00		
421	Previously Completed Bikeway Projects	5	1.93		\$393,706.00		
206	Blossom St Bikeways (Williams St to Huger St		0.10	5			
238	Greene St Bikeways (Assembly St to 350' west of Lincoln St		0.27	5			
250	Main St Bikeways (Elmwood Ave to Sunset Dr)		1.20	4			
270	Wheat St Bikeways (Sumter St to Assembly St)		0.19	5			
	Bikeway Total	7			\$892,739.00	\$1,512,060.93	

	PEDESTRIAN IMPROVEMENT	PROJECT COUNT	LENGTH (MILES)	DISTRICT	REFERENDUM	EXPENDED ¹	SUBSTANTIAL COMPLETION ²
106	Broad River Road and Bush River Road Pedestrian Improvements	1		4, 5	\$94,536.00		
107	Devine St and Harden St/ Santee Ave Pedestrian	1		5	\$94,536.00		
108	Elmwood Ave and Bull St Pedestrian Improvements	1		4	\$94,536.00		
110	Harden St and Gervais St Pedestrian Improvements	1		4, 5	\$94,536.00		
111	Huger St and Blossom St Pedestrian Improvements	1		5	\$94,536.00		
112	Huger St and Gervais St Pedestrian Improvements	1		5	\$94,536.00		
113	Huger St and Greene St Pedestrian Improvements	1		5	\$94,536.00		
114	Huger St and Lady St Pedestrian Improvements	1		5	\$94,536.00		
117	Main St and Elmwood Ave Pedestrian Improvements	1		5	\$94,536.00		
122		1		5, 6	\$94,536.00		
126	Two Notch Road and Alpine Road Pedestrian Improvements	1		3, 7	\$94,536.00		
767	Pedestrian Improvement Projects	16			\$1,512,576.00	\$580,894.52	Aug-2019
101	Assembly St and Calhoun St Pedestrian Improvements	1		4			
102	Assembly St and Gervais St Pedestrian Improvements	1		4, 5			
103	Assembly St and Laurel St Pedestrian Improvements	1		4			
104	Assembly St and Washington St Pedestrian Improvements	1		4, 5			
105	Blossom St and Saluda Ave Pedestrian Improvements	1		5			
109	•	1		4			
116	Main St and Calhoun St Pedestrian Improvements	1		4			

	PEDESTRIAN IMPROVEMENT	PROJECT COUNT	LENGTH (MILES)	DISTRICT	REFERENDUM	EXPENDED ¹	SUBSTANTIAL COMPLETION ²
119	Rosewood Drive and Beltline Blvd Pedestrian Improvements	1		5, 6			
120	Rosewood Drive and Harden St Pedestrian Improvements	1		5			
121	Rosewood Drive and Holly St Pedestrian Improvements	1		5			
123	Rosewood Drive and Marion St Pedestrian Improvements	1		5, 10			
124	Rosewood Dr and Ott Road Pedestrian Improvements	1		5			
125	Rosewood Drive and Pickens St Pedestrian Improvements	1		5, 10			
127	Two Notch Road and Brickyard Road Pedestrian Improvements	1		8, 9			
129	Two Notch Road and Maingate Dr/Windsor Lake Blvd Pedestrian Improvements	1		3			
130	Two Notch Roadd and Sparkleberry Ln Pedestrian Improvements	1		9			
	Pedestrian Improvement Total	28			\$2,647,008.00	\$580,894.52	

	DIRT ROAD	PROJECT COUNT	LENGTH (MILES)	DISTRICT	REFERENDUM	EXPENDED ¹	SUBSTANTIAL COMPLETION ²
	2014 Dirt Road Paving Package "B"	10	2.51			\$1,192,901.01	Jul-2016
333	Ethels Avenue		0.20	7	\$85,675.00		
334	Harold Street		0.26	7	\$393,706.00		
335	India Street		0.25	7			
337	Peafowl Road		0.19	7			
336	Pilgrim Road		0.47	7			
338	Prestley Drive		0.24	7			
339	Tammy Drive		0.09	7	\$892,739.00	\$1,512,060.93	
340	Ted Street		0.17	7			
341	Townsend Street		0.04	7			
342	William Duffie Road		0.60	7			
316	2014 Dirt Road Paving Package "C"	12	1.68			\$1,380,537.72	Jan-2015

	DIRT ROAD	PROJECT COUNT	LENGTH (MILES)	DISTRICT	REFERENDUM	EXPENDED ¹	SUBSTANTIAL COMPLETION ²
348	Annie Entzminger Court		0.13	2			
344	Cedar Grove Lane		0.30	1			
350	Cheek Street		0.07	9			
349	Christy Creek Court		0.15	11			
351	Clayton Street		0.14	9			
345	Cliff Anderson Road		0.05	2			
352	Griggs Street		0.07	9			
353	Polk Street		0.07	9			
354	Sarah Road		0.14	9			
343	Tiger Paw Lane		0.18	1			
347	Winterwood Court		0.25	2			
346	Zachary Lane		0.13	2			
312	2014 Dirt Road Paving Package "D"	3	1.22			\$999,637.05	Jan-2015
360	Boylston Road		0.34	7			
358	Dunes Point		0.08	9			
359	Overlook Drive		0.80	7, 9			
314	2014 Dirt Road Paving Package "E"	5	0.72		\$626,908.98	\$626,908.98	Jul-2015
432	Kirk Road		0.10	10			
361	Pleasant Grove Lane		0.14	10			
362	PR Webber Road		0.22	10			
363	Simon Weston Road		0.13	10			
364	Sumpter Road		0.13	10			
431	2015 Dirt Road Paving Package "F" (Jouster St.)	1	0.12		\$166,004.01	\$166,004.01	Jun-2016
795	Jouster St		0.12	9			
658	Transportation Improvement Contract 1	15	1.66		\$2,398,494.01	\$2,398,494.01	Feb-2019
659	Amenity Ct Dirt Road Paving		0.07	1			
660	Archer Ave Dirt Road Paving		0.38	9			
662	Cabin Cove Rd Dirt Road Paving		0.04	1			
664	Deloach Dr Dirt Road Paving		0.07	11			
665	Hattie Rd Dirt Road Paving		0.08	7			
667	Miller Rd Dirt Road Paving		0.04	1			
669	Nassau Dr Dirt Road Paving		0.13	9			
670	Normandy Rd Dirt Road Paving		0.04	5			
671	Paul Rd Dirt Road Paving		0.1	2			

	DIRT ROAD	PROJECT COUNT	LENGTH (MILES)	DISTRICT	REFERENDUM	EXPENDED ¹	SUBSTANTIAL COMPLETION ²
674	Shady Grove Church Rd Dirt Road Paving		0.08	1			
675	Tuck Ct Dirt Road Paving		0.23	9			
676	Tucker Town Ct Dirt Road Paving		0.06	10			
677	Westchester Ave Dirt Road Paving		0.21	9			
588	Dirt Road Paving Package "G"	2	0.32			\$672,041.00	pending
663	Della Mae Court		0.26	2			
849	La Brew Drive		0.06	2			
719	Dirt Road Paving Package "H"	3	0.47			\$552,757.86	pending
668	Minger Road		0.30	2			
852	W Miriam Avenue		0.02	4			
853	S Hask Jacobs Road		0.15	7			
719	Dirt Road Paving Package "I"	5	0.89			\$382,817.59	pending
699	Amick Dr		0.04	1			
704	Julian Addy Cir		0.10	1			
789	Howard Coogler Rd		0.54	1			
807	Manus Rd		0.08	1			
838	SE Sedgewood Rd		0.13	11			

	RESURFACING	PROJECT COUNT	LENGTH (MILES)	DISTRICT	REFERENDUM	EXPENDED ¹	SUBSTANTIAL COMPLETION ²
313	2014 Resurfacing Package "A"	14	4.83			\$1,379,767.10	Jun-2015
370	Brookview Lane		0.20	1			
377	Chelveston Drive		0.11	2			
368	Cheryse Court		0.16	1			
374	Concord Place Road		0.76	1			
376	Market Hall Court		0.08	1			
369	Murray Point Lane		0.14	1			
366	Muskrat Run		0.52	01			
367	Silver Fox Lane		0.64	01			
365	South Royal Tower Drive		0.27	01			
378	Southern Drive		0.18	10			
371	St. Albans Road		0.60	01			
372	St. Stephens East		0.05	01			
373	St. Stephens West		0.06	01			

	RESURFACING	PROJECT COUNT	LENGTH (MILES)	DISTRICT	REFERENDUM	EXPENDED ¹	SUBSTANTIAL COMPLETION ²
375	Sweet Thorne Road		1.06	01			
315	2014 Resurfacing Package "B"	16	6.10			\$1,677,016.94	Jun-2015
389	American Italian Way		0.85	10			
384	Arcola Drive		0.56	8			
392	Beaver Dam Road		0.73	9			
386	Constable Lane		0.08	8			
382	Harrington Drive		0.44	8			
381	Harvest Hill Avenue		0.07	10			
387	Hibernia Street		0.07	8			
385	Inway Drive		0.43	8			
390	Quaker Road		0.24	10			
437	Roundtree Road		0.40	7			
391	Sagemont Drive		0.46	10			
383	Splendora Drive		0.13	8			
587	Valhalla Court		0.02	9			
379	Windmill Orchard Road		0.19	9			
380	Windridge Road		0.19	9			
388	Wotan Road		1.24	9			
320	2014 Resurfacing Package "C"	15	2.36			\$1,490,665.17	Dec-2015
407	Baker House Court		0.03	7			
401	Baker House Road		0.17	7			
404	Blakesmoor Road		0.17	7			
405	Calley Court		0.03	7			
398	Claey Court		0.02	7			
397	Finn Court		0.04	7			
395	Firebridge Road		0.21	7			
396	Gale River Road		0.14	7			
394	Great North Road		0.71	7			
402	Halton Court		0.11	7			
400	King Maker Court		0.06	7			
403	South Shields Road		0.20	7			
393	Trader Mill Road		0.43	7			
406	Tweed Court		0.02	7			
586	2016 Resurfacing Package "H"	125	23.41		\$6,650,809.28	Nov-2017	
470	Abberton Court		0.04	7			
471	Ashbourne Road		0.17	1			
472	Baldur Court		0.10	9			

	RESURFACING	PROJECT COUNT	LENGTH (MILES)	DISTRICT	REFERENDUM	EXPENDED ¹	SUBSTANTIAL COMPLETION ²
473	Beckton Court		0.07	7			
474	Brookwood Drive		0.40	10			
475	Business Park Boulevard		0.37	7			
476	Camino Court		0.08	10			
477	Cape Lookout Court		0.08	2			
478	Chanwood Court		0.27	11			
479	Chanwood Drive		0.44	11			
480	Charles Towne Court		0.36	11			
481	Chimneyridge Drive		0.17	10			
482	Chukker Hill Court		0.02	9			
483	Cockspur Road		0.22	1			
484	Columbia Ave		0.21	2			
485	Commerce Drive NE		0.24	3			
486	Corby Court		0.03	7			
487	Cowdray Park		0.20	9			
488	Craigwood Drive		0.42	9			
489	Cranley Court		0.02	7			
490	Cranley Road		0.25	7			
491	Creekfield Court		0.06	7			
492	Crown Point Court		0.12	2			
493	Denbeck Road		0.24	1			
494	Doncaster Drive		0.56	1			
495	Durham Creek Court		0.14	7			
496	Esther Circle		0.02	7			
497	Fairfield Park Road		0.09	7			
498	Finley Road		0.21	7			
499	Flagbury Road		0.06	1			
500	Fontaine Center Drive		0.30	3			
501	Foxwood Knl		0.08	9			
502	Freya Court		0.03	9			
503	Green Rose Road		0.12	7			
504	Green Springs Circle		0.04	8			
505	Green Springs Court		0.18	8			
585	Greengate Court		0.02	3			
586	Greengate Drive		0.31	3			
506	Grinders Mill Road		0.25	7			
507	Gristmill Court		0.09	7			
508	Halling Court		0.04	9			
509	Halling Drive		0.34	9			

	RESURFACING	PROJECT COUNT	LENGTH (MILES)	DISTRICT	REFERENDUM	EXPENDED ¹	SUBSTANTIAL COMPLETION ²
510	Hamilton Drive		0.36	7			
511	Hexham Circle		0.17	1			
512	Hurlingham Drive		0.16	9			
513	Kelly Court		0.04	7			
514	Lansing Circle		0.26	7			
515	Lee Hills Drive		0.29	11			
516	Leila Lane		0.11	7			
517	Lindevon Lane		0.07	7			
518	Locklier Road		0.17	7			
590	Loki Court		0.05	9			
519	Lowescroft Circle		0.15	1			
587	Maingate Drive		0.25	3			
520	Midgard Court		0.02	9			
521	Millhouse Circle		0.02	7			
522	Millhouse Court		0.16	7			
523	Millstone Court		0.09	7			
524	Millwood Court		0.08	11			
525	Millwood Drive		0.62	11			
526	Moss Field Court		0.03	7			
527	Moss Field Road		0.23	7			
528	Mountain Laurel Court		0.13	8			
529	Mountain Laurel Lane.		0.16	8			
531	N Donar Court		0.05	9			
532	N Donar Drive		0.96	9			
533	N Highland Forest Drive		0.47	7			
534	Newworth Court		0.08	7			
591	Norse Drive		0.17	9			
535	Northbrown Court		0.03	10			
536	Northbrown Road		0.09	10			
537	Northfield Court		0.07	7			
538	Oak Brook Court		0.04	9			
539	Oak Brook Drive		0.66	9			
540	Oakleaf Road		0.24	8			
541	Odin Court		0.05	9			
542	Ola Street		0.05	7			
543	Ouida Street		0.10	3			
544	Paddock Place		0.03	9			
545	Penelope Lane		0.12	7			
546	Pioneers Point Court		0.09	2			
547	Pond Ridge Road E		0.21	9			

548 Raiph Court 0.07 7 549 Roxann Drive 0.05 3 550 Runneymede Drive 0.07 9 551 Runneymede Drive 0.07 9 552 Saddletrail Road 0.32 7 554 Saint Albans Court 0.07 1 555 Setters Way 0.10 2 555 Sheridan Drive 0.34 8 557 Sheridan Drive 0.34 8 558 Sheridinel Road 0.23 3 559 Split Rock Court 0.08 2 560 Springwoods Lake Drive 0.17 7 561 Storkport Road 0.16 7 578 Shitheld Road 0.16 7 583 Stockport Road 0.16 7 563 Stockport Road 0.16 7 584 Storkport Road 0.16 7 585 Stochurt 0.06 8		RESURFACING	PROJECT COUNT	LENGTH (MILES)	DISTRICT	REFERENDUM	EXPENDED ¹	SUBSTANTIAL COMPLETION ²
550 Runneymede Court 0.03 9 551 Runneymede Drive 0.07 9 552 Saddletrail Road 0.32 7 553 Saddletrail Road 0.07 1 555 Settiar Albans Court 0.07 1 555 Settiar Albans Court 0.07 1 555 Sheridan Drive 0.34 8 557 Shefrof Road 0.25 1 558 Smithfield Road 0.23 3 559 Split Rock Court 0.08 2 560 Springwoods Lake Drive 0.17 7 561 Springwoods Lake Point 0.14 7 562 Stanford Ridge Court 0.07 1 563 Stockport Road 0.16 7 564 Surfwood Drive 0.24 10 565 Sweet Thorne Cicle 0.48 1 566 Sweet Thorne Cicle 0.48 1 567 Tomfield Road <t< td=""><td>548</td><td>Ralph Court</td><td></td><td>0.07</td><td>7</td><td></td><td></td><td></td></t<>	548	Ralph Court		0.07	7			
551 Runneymede Drive 0.07 9 552 Saddleback Ledge Court 0.09 2 553 Saint Albans Court 0.07 1 555 Settlers Way 0.10 2 555 Settlers Way 0.10 2 556 Sheridan Drive 0.34 8 557 Shetford Road 0.23 3 558 Smithfield Road 0.23 3 559 Spilt Rock Court 0.08 2 560 Springwoods Lake Point 0.14 7 561 Springwoods Lake Point 0.16 7 563 Stockport Road 0.24 10 565 Sweet Thorne Circle 0.48 1 566 Sweet Thorne Circle 0.48 1 567 Tea Rose Court 0.06 8 568 Thornfield Road 0.35 7 570 Thornfield Road 0.35 7 571 Take Road 0.06 9 572 Tomafield Court 0.04 7	549	Roxann Drive		0.05	3			
552 Saddleback Ledge Court 0.09 2 553 Saddletrail Road 0.32 7 554 Saint Albans Court 0.07 1 555 Settlers Way 0.10 2 555 Shetford Road 0.25 1 557 Shetford Road 0.23 3 558 Smithfield Road 0.23 3 559 Split Rock Court 0.08 2 560 Springwoods Lake Drive 0.17 7 561 Springwoods Lake Point 0.14 7 562 Stockport Road 0.16 7 563 Stockport Road 0.16 7 564 Surfwood Drive 0.24 10 565 Sweet Thorne Circle 0.48 1 566 Tornfield Road 0.35 7 570 Thornfield Road 0.35 7 571 <timmafield court<="" td=""> 0.04 7 572 Tomafield Court 0.04 7<td>550</td><td>Runneymede Court</td><td></td><td>0.03</td><td>9</td><td></td><td></td><td></td></timmafield>	550	Runneymede Court		0.03	9			
553 Saddletrail Road 0.32 7 554 Saint Albans Court 0.07 1 555 Sheridan Drive 0.34 8 557 Shefrof Road 0.25 1 558 Smithfield Road 0.23 3 559 Split Rock Court 0.08 2 560 Springwoods Lake Drive 0.17 7 561 Springwoods Lake Point 0.14 7 562 Stanford Ridge Court 0.07 1 563 Stockport Road 0.16 7 564 Sanford Ridge Court 0.07 1 563 Stockport Road 0.16 7 564 Surfwood Drive 0.24 10 565 Sweet Thorne Circle 0.48 1 566 Sweet Thorne Circle 0.48 1 566 Sweet Thorne Court 0.09 1 570 Thornfield Road 0.35 7 571 Timber Knoll Drive 0.40 1 572 Tomafield Court 0.04 7	551	Runneymede Drive		0.07	9			
554 Saint Albans Court 0.07 1 555 Settlers Way 0.10 2 556 Sheridan Drive 0.34 8 557 Shefford Road 0.25 1 558 Smithfield Road 0.23 3 557 Split Rock Court 0.08 2 560 Springwoods Lake Drive 0.17 7 561 Springwoods Lake Point 0.14 7 562 Stanford Ridge Court 0.07 1 563 Stockport Road 0.16 7 578 Stonegate Drive 0.36 3 564 Surfwood Drive 0.24 10 565 Sweet Thorne Court 0.09 1 566 Sweet Thorne Court 0.03 7 567 Thornfield Court 0.03 7 568 Thornfield Court 0.04 7 570 Thornridge Road 0.35 7 571 Timber Knoll Drive 0.40	552	Saddleback Ledge Court		0.09	2			
555 Settlers Way 0.10 2 556 Sheridan Drive 0.34 8 557 Shetford Road 0.25 1 558 Smithfield Road 0.23 3 559 Split Rock Court 0.08 2 560 Springwoods Lake Drive 0.17 7 561 Springwoods Lake Point 0.14 7 562 Stanford Ridge Court 0.07 1 563 Stockport Road 0.16 7 584 Sthowood Drive 0.24 10 565 Sweet Thorne Circle 0.48 1 566 Sweet Thorne Court 0.09 1 567 Tea Rose Court 0.06 8 568 Thornfield Court 0.03 7 569 Thornfield Court 0.03 7 570 Thornridge Road 0.06 9 571 Timber Knoll Drive 0.40 1 572 Somfrield Court 0.27 <td>553</td> <td>Saddletrail Road</td> <td></td> <td>0.32</td> <td>7</td> <td></td> <td></td> <td></td>	553	Saddletrail Road		0.32	7			
556 Sheridan Drive 0.34 8 557 Shetford Road 0.25 1 558 Smithfield Road 0.23 3 559 Split Rock Court 0.08 2 560 Springwoods Lake Drive 0.17 7 561 Springwoods Lake Point 0.14 7 562 Stanford Ridge Court 0.07 1 563 Stockport Road 0.16 7 564 Surfwood Drive 0.24 10 565 Sweet Thorne Circle 0.48 1 566 Sweet Thorne Court 0.09 1 566 Sweet Thorne Court 0.09 1 566 Sweet Thorne Court 0.06 8 567 Ta Rose Court 0.06 9 570 Thornfield Road 0.35 7 570 Thornfield Road 0.25 9 593 Valhalla Circle 0.25 9 594 Valhalla Drive 1.66<	554	Saint Albans Court		0.07	1			
557 Shetford Road 0.25 1 558 Smithfield Road 0.23 3 559 Split Rock Court 0.08 2 560 Springwoods Lake Drive 0.17 7 561 Springwoods Lake Point 0.14 7 562 Stanford Ridge Court 0.07 1 563 Stockport Road 0.16 7 588 Stonegate Drive 0.36 3 564 Surfwood Drive 0.24 10 565 Sweet Thorne Circle 0.48 1 566 Sweet Thorne Court 0.09 1 566 Sweet Thorne Court 0.06 8 567 Tea Rose Court 0.06 8 568 Thornfield Road 0.35 7 570 Thornfield Court 0.34 7 593 Valhalla Drive 0.40 1 572 Tomafield Court 0.03 7 594 Vallalal Drive 1.66 </td <td>555</td> <td>Settlers Way</td> <td></td> <td>0.10</td> <td>2</td> <td></td> <td></td> <td></td>	555	Settlers Way		0.10	2			
558 Smithfield Road 0.23 3 559 Split Rock Court 0.08 2 560 Springwoods Lake Drive 0.17 7 561 Springwoods Lake Point 0.14 7 562 Stanford Ridge Court 0.07 1 563 Stockport Road 0.16 7 588 Stonegate Drive 0.36 3 564 Surfwood Drive 0.24 10 565 Sweet Thorne Circle 0.48 1 566 Sweet Thorne Court 0.09 1 567 Tea Rose Court 0.06 8 568 Thornfield Road 0.35 7 570 Thornridge Road 0.06 9 571 Timber Knoll Drive 0.40 1 572 Tomafield Court 0.04 7 593 Valhalla Drive 1.66 9 592 Valkyrie Blvd 0.27 9 573 Valleg End Court 0.06<	556	Sheridan Drive		0.34	8			
559 Split Rock Court 0.08 2 560 Springwoods Lake Drive 0.17 7 561 Springwoods Lake Point 0.14 7 562 Stanford Ridge Court 0.07 1 563 Stockport Road 0.16 7 563 Stockport Road 0.36 3 564 Surfwood Drive 0.24 10 565 Sweet Thorne Circle 0.48 1 566 Sweet Thorne Court 0.09 1 567 Tea Rose Court 0.06 8 568 Thornfield Road 0.35 7 570 Thornfield Road 0.35 7 571 Timber Knoll Drive 0.40 1 572 Tomafield Court 0.04 7 593 Valhalla Circle 0.25 9 574 Vallala Drive 1.66 9 575 Valley End Court 0.03 7 574 Wallbrook Court 0.05<	557	Shetford Road		0.25	1			
560 Springwoods Lake Drive 0.17 7 561 Springwoods Lake Point 0.14 7 562 Stanford Ridge Court 0.07 1 563 Stockport Road 0.16 7 588 Stonegate Drive 0.36 3 564 Surfwood Drive 0.24 10 565 Sweet Thorne Circle 0.48 1 566 Sweet Thorne Court 0.09 1 567 Tea Rose Court 0.06 8 568 Thornfield Road 0.35 7 570 Thornridge Road 0.35 7 571 Timber Knoll Drive 0.40 1 572 Tomafield Court 0.04 7 593 Valhalla Circle 0.25 9 594 Valhalla Drive 1.66 9 592 Valkyrie Blvd 0.27 9 574 Wallbrook Court 0.06 1 575 Wayland Court 0.05	558	Smithfield Road		0.23	3			
Springwoods Lake Point 0.14 7 562 Stanford Ridge Court 0.07 1 563 Stockport Road 0.16 7 588 Stonegate Drive 0.36 3 564 Surfwood Drive 0.24 10 565 Sweet Thorne Circle 0.48 1 566 Sweet Thorne Court 0.09 1 567 Tea Rose Court 0.06 8 568 Thornfield Court 0.03 7 569 Thornfield Road 0.35 7 570 Thornridge Road 0.06 9 571 Timber Knoll Drive 0.40 1 572 Tomafield Court 0.04 7 593 Valhalla Circle 0.25 9 594 Valhalla Drive 1.66 9 592 Valkyrie Blvd 0.27 9 573 Valley End Court 0.06 1 575 Wats Lane 0.23 7	559	Split Rock Court		0.08	2			
562 Stanford Ridge Court 0.07 1 563 Stockport Road 0.16 7 588 Stonegate Drive 0.36 3 564 Surfwood Drive 0.24 10 565 Sweet Thorne Circle 0.48 1 566 Sweet Thorne Court 0.09 1 567 Tea Rose Court 0.06 8 568 Thornfield Court 0.03 7 569 Thornfield Road 0.35 7 570 Thornridge Road 0.06 9 571 Timber Knoll Drive 0.40 1 572 Tomafield Court 0.04 7 593 Valhalla Circle 0.25 9 594 Valhalla Drive 1.66 9 592 Valkyrie Blvd 0.27 9 573 Valley End Court 0.06 1 575 Watts Lane 0.23 7 576 Wayland Court 0.05 9 <td>560</td> <td>Springwoods Lake Drive</td> <td></td> <td>0.17</td> <td>7</td> <td></td> <td></td> <td></td>	560	Springwoods Lake Drive		0.17	7			
563 Stockport Road 0.16 7 588 Stonegate Drive 0.36 3 564 Surfwood Drive 0.24 10 565 Sweet Thorne Circle 0.48 1 566 Sweet Thorne Court 0.09 1 567 Tea Rose Court 0.06 8 568 Thornfield Court 0.03 7 569 Thornfield Road 0.35 7 570 Thornridge Road 0.06 9 571 Timber Knoll Drive 0.40 1 572 Tomafield Court 0.04 7 593 Valhalla Circle 0.25 9 594 Valhalla Drive 1.66 9 592 Valkyrie Blvd 0.27 9 573 Valley End Court 0.06 1 575 Watts Lane 0.23 7 576 Wayland Court 0.05 9 577 Whiteoak Ridge Road 0.17 7 578 Wildewood Club Court 0.11 9	561	Springwoods Lake Point		0.14	7			
588 Stonegate Drive 0.36 3 564 Surfwood Drive 0.24 10 565 Sweet Thorne Circle 0.48 1 566 Sweet Thorne Court 0.09 1 567 Tea Rose Court 0.06 8 568 Thornfield Court 0.03 7 569 Thornfield Road 0.35 7 570 Thornridge Road 0.06 9 571 Timber Knoll Drive 0.40 1 572 Tomafield Court 0.04 7 593 Valhalla Circle 0.25 9 594 Valhalla Drive 1.66 9 592 Valkyrie Blvd 0.27 9 573 Valley End Court 0.06 1 575 Watts Lane 0.23 7 576 Wayland Court 0.05 9 577 Whiteoak Ridge Road 0.17 7 578 Wildewood Club Court 0.11 9 579 Willow Bend Court 0.03 9 <td>562</td> <td>Stanford Ridge Court</td> <td></td> <td>0.07</td> <td>1</td> <td></td> <td></td> <td></td>	562	Stanford Ridge Court		0.07	1			
564 Surfwood Drive 0.24 10 565 Sweet Thorne Circle 0.48 1 566 Sweet Thorne Court 0.09 1 567 Tea Rose Court 0.06 8 568 Thornfield Court 0.03 7 569 Thornfield Road 0.35 7 570 Thornridge Road 0.06 9 571 Timber Knoll Drive 0.40 1 572 Tomafield Court 0.04 7 593 Valhalla Circle 0.25 9 594 Valhalla Drive 1.66 9 592 Valkyrie Blvd 0.27 9 573 Valley End Court 0.06 1 575 Watts Lane 0.23 7 576 Wayland Court 0.05 9 577 Whiteoak Ridge Road 0.17 7 578 Wildewood Club Court 0.11 9 579 Willow Bend Court 0.03 <	563	Stockport Road		0.16	7			
565 Sweet Thorne Circle 0.48 1 566 Sweet Thorne Court 0.09 1 567 Tea Rose Court 0.06 8 568 Thornfield Court 0.03 7 569 Thornfield Road 0.35 7 570 Thornridge Road 0.06 9 571 Timber Knoll Drive 0.40 1 572 Tomafield Court 0.04 7 593 Valhalla Circle 0.25 9 594 Valhalla Drive 1.66 9 592 Valkyrie Blvd 0.27 9 573 Valley End Court 0.06 1 575 Watts Lane 0.23 7 576 Wayland Court 0.05 9 577 Whiteoak Ridge Road 0.17 7 578 Wildewood Club Court 0.11 9 579 Willow Bend Court 0.03 9	588	Stonegate Drive		0.36	3			
566 Sweet Thorne Court 0.09 1 567 Tea Rose Court 0.06 8 568 Thornfield Court 0.03 7 569 Thornfield Road 0.35 7 570 Thornridge Road 0.06 9 571 Timber Knoll Drive 0.40 1 572 Tomafield Court 0.04 7 593 Valhalla Circle 0.25 9 594 Valhalla Drive 1.66 9 592 Valkyrie Blvd 0.27 9 573 Valley End Court 0.06 1 575 Watts Lane 0.23 7 576 Wayland Court 0.05 9 577 Whiteoak Ridge Road 0.17 7 578 Wildewood Club Court 0.11 9 579 Willow Bend Court 0.03 9	564	Surfwood Drive		0.24	10			
567 Tea Rose Court 0.06 8 568 Thornfield Court 0.03 7 569 Thornfield Road 0.35 7 570 Thornfield Road 0.06 9 571 Timber Knoll Drive 0.40 1 572 Tomafield Court 0.04 7 593 Valhalla Circle 0.25 9 594 Valhalla Drive 1.66 9 592 Valkyrie Blvd 0.27 9 573 Valley End Court 0.06 1 575 Watts Lane 0.23 7 576 Wayland Court 0.05 9 577 Whiteoak Ridge Road 0.17 7 578 Wildewood Club Court 0.11 9 579 Willow Bend Court 0.03 9	565	Sweet Thorne Circle		0.48	1			
568 Thornfield Court 0.03 7 569 Thornfield Road 0.35 7 570 Thornridge Road 0.06 9 571 Timber Knoll Drive 0.40 1 572 Tomafield Court 0.04 7 593 Valhalla Circle 0.25 9 594 Valhalla Drive 1.66 9 592 Valkyrie Blvd 0.27 9 573 Valley End Court 0.06 1 574 Wallbrook Court 0.06 1 575 Vats Lane 0.23 7 576 Wayland Court 0.05 9 577 Whiteoak Ridge Road 0.17 7 578 Wildewood Club Court 0.11 9 579 Willow Bend Court 0.03 9	566	Sweet Thorne Court		0.09	1			
569 Thornfield Road 0.35 7 570 Thornridge Road 0.06 9 571 Timber Knoll Drive 0.40 1 572 Tomafield Court 0.04 7 593 Valhalla Circle 0.25 9 594 Valhalla Drive 1.66 9 592 Valkyrie Blvd 0.27 9 573 Valley End Court 0.06 1 574 Wallbrook Court 0.06 1 575 Wats Lane 0.23 7 576 Wayland Court 0.05 9 577 Whiteoak Ridge Road 0.17 7 578 Wildewood Club Court 0.11 9 579 Willow Bend Court 0.03 9	567	Tea Rose Court		0.06	8			
570 Thornridge Road 0.06 9 571 Timber Knoll Drive 0.40 1 572 Tomafield Court 0.04 7 593 Valhalla Circle 0.25 9 594 Valhalla Drive 1.66 9 592 Valkyrie Blvd 0.27 9 573 Valley End Court 0.06 1 574 Wallbrook Court 0.06 1 575 Watts Lane 0.23 7 576 Wayland Court 0.05 9 577 Whiteoak Ridge Road 0.17 7 578 Wildewood Club Court 0.11 9 579 Willow Bend Court 0.03 9	568	Thornfield Court		0.03	7			
571 Timber Knoll Drive 0.40 1 572 Tomafield Court 0.04 7 593 Valhalla Circle 0.25 9 594 Valhalla Drive 1.66 9 592 Valkyrie Blvd 0.27 9 573 Valley End Court 0.03 7 574 Wallbrook Court 0.06 1 575 Watts Lane 0.23 7 576 Wayland Court 0.05 9 577 Whiteoak Ridge Road 0.17 7 578 Wildewood Club Court 0.11 9 579 Willow Bend Court 0.03 9	569	Thornfield Road		0.35	7			
572 Tomafield Court 0.04 7 593 Valhalla Circle 0.25 9 594 Valhalla Drive 1.66 9 592 Valkyrie Blvd 0.27 9 573 Valley End Court 0.06 1 574 Wallbrook Court 0.06 1 575 Watts Lane 0.23 7 576 Wayland Court 0.05 9 577 Whiteoak Ridge Road 0.17 7 578 Wildewood Club Court 0.03 9	570	Thornridge Road		0.06	9			
593 Valhalla Circle 0.25 9 594 Valhalla Drive 1.66 9 592 Valkyrie Blvd 0.27 9 573 Valley End Court 0.03 7 574 Wallbrook Court 0.06 1 575 Watts Lane 0.23 7 576 Wayland Court 0.05 9 577 Whiteoak Ridge Road 0.17 7 578 Wildewood Club Court 0.11 9 579 Willow Bend Court 0.03 9	571	Timber Knoll Drive		0.40	1			
594 Valhalla Drive 1.66 9 592 Valkyrie Blvd 0.27 9 573 Valley End Court 0.03 7 574 Wallbrook Court 0.06 1 575 Watts Lane 0.23 7 576 Wayland Court 0.05 9 577 Whiteoak Ridge Road 0.17 7 578 Wildewood Club Court 0.11 9 579 Willow Bend Court 0.03 9	572	Tomafield Court		0.04	7			
592 Valkyrie Blvd 0.27 9 573 Valley End Court 0.03 7 574 Wallbrook Court 0.06 1 575 Watts Lane 0.23 7 576 Wayland Court 0.05 9 577 Whiteoak Ridge Road 0.17 7 578 Wildewood Club Court 0.11 9 579 Willow Bend Court 0.03 9	593	Valhalla Circle		0.25	9			
573 Valley End Court 0.03 7 574 Wallbrook Court 0.06 1 575 Watts Lane 0.23 7 576 Wayland Court 0.05 9 577 Whiteoak Ridge Road 0.17 7 578 Wildewood Club Court 0.11 9 579 Willow Bend Court 0.03 9	594	Valhalla Drive		1.66	9			
574 Wallbrook Court 0.06 1 575 Watts Lane 0.23 7 576 Wayland Court 0.05 9 577 Whiteoak Ridge Road 0.17 7 578 Wildewood Club Court 0.11 9 579 Willow Bend Court 0.03 9	592	Valkyrie Blvd		0.27	9			
575 Watts Lane 0.23 7 576 Wayland Court 0.05 9 577 Whiteoak Ridge Road 0.17 7 578 Wildewood Club Court 0.11 9 579 Willow Bend Court 0.03 9	573	Valley End Court		0.03	7			
576 Wayland Court 0.05 9 577 Whiteoak Ridge Road 0.17 7 578 Wildewood Club Court 0.11 9 579 Willow Bend Court 0.03 9	574	Wallbrook Court		0.06	1			
577 Whiteoak Ridge Road 0.17 7 578 Wildewood Club Court 0.11 9 579 Willow Bend Court 0.03 9	575	Watts Lane		0.23	7			
578 Wildewood Club Court 0.11 9 579 Willow Bend Court 0.03 9	576	Wayland Court		0.05	9			
579 Willow Bend Court0.039	577	Whiteoak Ridge Road		0.17	7			
	578	Wildewood Club Court		0.11	9			
E90 Window Court 0.16 7	579	Willow Bend Court		0.03	9			
300 Million Conit 0.10 1	580	Winslow Court		0.16	7			
581 Winslow Way 0.79 7	581	Winslow Way		0.79	7			
589 Woodgate Drive0.113	589	Woodgate Drive		0.11	3			
582 Woodshore Circle 0.06 8	582	Woodshore Circle		0.06	8			

	RESURFACING	PROJECT COUNT	LENGTH (MILES)	DISTRICT	REFERENDUM	EXPENDED ¹	SUBSTANTIAL COMPLETION ²
583	Woodshore Court		0.04	8			
584	Woodshore Drive		0.41	8			
408	Pavement Management System	1		ALL		\$473,079.92	Jul-2015
597	Resurfacing Package "I"	9	1.73			\$1,016,782.77	Nov-2017
444	Brickling Road		0.46	1			
446	Cotswold Court		0.04	1			
447	Cove Court		0.07	1			
448	Cove View Drive		0.16	1			
452	Hayburg Drive		0.14	1			
453	Headwater Circle		0.27	1			
465	Shell Cracker Court		0.04	1			
468	Wells Point Drive		0.19	1			
469	Wychwood Road		0.36	1			
443	Avocet Court		0.10	2			
449	Egret Court		0.06	2			
454	Heron Court		0.01	2			
455	Heron Drive		0.62	2			
460	Merganser Court		0.05	2			
463	Peregrine Court		0.06	2			
464	Plover Court		0.07	2			
467	Swallow Court		0.07	2			
599	Resurfacing Package "K"	8	0.98		\$549,839.64		Nov-2017
450	Golden Court		0.02	7			
451	Golden Oak Circle		0.03	7			
456	Leaf Circle		0.04	7			
457	Lincolnshire Boulevard		0.12	7			
458	Lincolnshire Court		0.07	7			
459	Meadowlake Drive		0.65	7			
462	Oak Timber Circle		0.03	7			
466	Silver Oak Circle		0.02	7			
596	Resurfacing Package "M"	57	10.28		\$2,805,724.19		Nov-2018
601	Addy Court		0.05	7			
602	Aiken Hunt Circle		0.98	9			
603	Avenel Court		0.03	9			
604	Balfour Court		0.06	7			
605	Brafield Place		0.21	1, 2			
606	Brookline Court		0.03	9			
607	Bucktail Drive		0.14	1			
608	Chasewood Court		0.07	7			

609 Clay Court 0.03 7 610 Clearidge Court 0.04 7 611 Clearidge Court 0.03 2 613 Den Hague Court 0.06 1 614 Deuce Court 0.06 1 615 Doral Court 0.07 7 616 Elton Court 0.07 7 617 Fawnwood Court 0.07 7 618 Firestone Court 0.03 9 619 Forty Love Point 0.55 1 620 Glen Ridge Court 0.10 1 621 Glenaege Circle (NE 0.63 1 521 Glenaege Circle (NE 0.63 1 622 Glenhawk Loop 0.26 1 623 Green Rose Road 0.81 7 624 Kenmure Court 0.07 7 625 Lanch Court 0.02 1 626 Lionburg Court 0.02 1		RESURFACING	PROJECT COUNT	LENGTH (MILES)	DISTRICT	REFERENDUM	EXPENDED ¹	SUBSTANTIAL COMPLETION ²
611 Clearwell Court 0.03 2 612 Darcy Court 0.03 2 613 Den Hague Court 0.06 1 614 Deuce Court 0.06 1 615 Doral Court 0.03 9 616 Elton Court 0.04 7 617 Farwmood Court 0.07 7 618 Firestone Court 0.03 9 619 Forty Love Point 0.55 1 620 Glen Ridge Court 0.10 1 621 Cleneagele Circle (NE section) 0.63 1 622 Glenhavk Loop 0.26 1 1 623 Green Rose Road 0.81 7 624 Kenmure Court 0.02 7 625 Lancer Court 0.02 1 626 Lonburg Court 0.02 1 627 Marway Court 0.02 1 628 Match Point Drive 0.31 1 629 Meadow Creek Drive 0.17 7	609	Clay Court		0.03	1			
612 Darky Court 0.03 2 613 Den Hague Court 0.05 9 614 Deuce Court 0.06 1 615 Doral Court 0.03 9 616 Elton Court 0.04 7 617 Fawnwood Court 0.07 7 618 Firestone Court 0.03 9 620 Glen Ridge Court 0.10 1 621 Glenakle Court 0.10 1 622 Glenhawk Loop 0.26 1 623 Green Rose Road 0.81 7 624 Kenmure Court 0.02 7 625 Lancer Court 0.07 7 626 Lionburg Court 0.02 1 627 Marway Court 0.02 1 628 Mactor Veice Veitz 0.17 7 630 Nisty Glen Court 0.11 1 631 North Crossing Drive 0.15 9	610	Clearidge Court		0.03	7			
613 Den Hague Court 0.05 9 614 Deuce Court 0.06 1 615 Doral Court 0.04 7 616 Elton Court 0.07 7 617 Fawnwood Court 0.03 9 618 Firestone Court 0.03 9 619 Forty Love Point 0.55 1 620 Glen Ridge Court 0.10 1 621 Gleneagle Circle (NE 0.63 1 section)	611	Clearwell Court		0.04	7			
614 Deuce Court 0.06 1 615 Doral Court 0.03 9 616 Elton Court 0.04 7 617 Farwwood Court 0.07 7 618 Firestone Court 0.03 9 619 Forty Love Point 0.55 1 620 Glen Ridge Court 0.10 1 621 Gleneagle Circle (NE 0.63 1 section)	612	Darcy Court		0.03	2			
615 Doral Court 0.03 9 616 Elton Court 0.04 7 617 Fawnwood Court 0.07 7 618 Firestone Court 0.03 9 619 Forty Love Point 0.55 1 620 Glen Ridge Court 0.10 1 621 Gleneagle Circle (NE 0.63 1 section) 0.26 1 1 622 Glenhawk Loop 0.26 1 623 Green Rose Road 0.81 7 624 Kenmure Court 0.03 9 625 Lancer Court 0.02 7 626 Lonoburg Court 0.02 7 627 Marway Court 0.11 1 628 Match Point Drive 0.31 1 629 Match Point Drive 0.31 1 630 Misty Glen Court 0.11 1 631 Necourt Place 0.04 7 632 North Crossing Court 0.15 9 633	613	Den Hague Court		0.05	9			
616 Elton Court 0.04 7 617 Fawnwood Court 0.07 7 618 Firestone Court 0.03 9 619 Forty Love Point 0.55 1 620 Glen Ridge Court 0.10 1 621 Glenagle Circle (NE 0.63 1 section)	614	Deuce Court		0.06	1			
617 Fawnwood Court 0.07 7 618 Firestone Court 0.03 9 619 Forty Love Point 0.55 1 620 Glen Ridge Court 0.10 1 621 Gleneagle Circle (NE section) 0.63 1 622 Gereen Rose Road 0.81 7 623 Green Rose Road 0.81 7 624 kenmure Court 0.03 9 625 Lacer Court 0.07 7 626 Lionburg Court 0.02 7 627 Marway Court 0.02 7 628 Macre Point Drive 0.31 1 629 Meadow Creek Drive 0.17 7 630 Misty Glen Court 0.11 1 631 Newcourt Place 0.04 7 632 North Crossing Court 0.15 9 633 North Crossing Drive 0.15 9 634 Persimmon Wood Court 0.19 1 635 Pincil Lane 0.10 1 <td>615</td> <td>Doral Court</td> <td></td> <td>0.03</td> <td>9</td> <td></td> <td></td> <td></td>	615	Doral Court		0.03	9			
618 Firestone Court 0.03 9 619 Forty Love Point 0.55 1 620 Glen Ridge Court 0.10 1 621 Gleneagle Circle (NE 0.63 1 section)	616	Elton Court		0.04	7			
619 Forty Love Point 0.55 1 620 Glen Ridge Court 0.10 1 621 Gleneagle Circle (NE 0.63 1 section)	617	Fawnwood Court		0.07	7			
620 Glen Ridge Court 0.10 1 621 Gleneagle Circle (NE section) 0.63 1 622 Glenhawk Loop 0.26 1 623 Green Rose Road 0.81 7 624 Kenmure Court 0.03 9 625 Lancer Court 0.07 7 626 Lionburg Court 0.02 1 627 Marway Court 0.02 1 628 Match Point Drive 0.31 1 629 Meadow Creek Drive 0.17 7 630 Misty Glen Court 0.11 1 631 Newcourt Place 0.04 7 632 North Crossing Court 0.15 9 633 North Crossing Drive 0.15 9 634 Persimmon Wood Court 0.19 1 635 Pindal Lane 0.10 1 636 Pond Edge Lane 0.10 1 637 Racker Road 0.29	618	Firestone Court		0.03	9			
621 Gleneagle Circle (NE section) 0.63 1 622 Glenhawk Loop 0.26 1 623 Green Rose Road 0.81 7 624 Kemmure Court 0.03 9 624 Lionburg Court 0.07 7 626 Lionburg Court 0.02 1 627 Marway Court 0.02 1 628 Match Point Drive 0.31 1 629 Meadow Creek Drive 0.17 7 630 Misty Glen Court 0.11 1 631 Newcourt Place 0.04 7 632 North Crossing Court 0.15 9 633 North Crossing Drive 0.15 9 634 Persimmon Wood Court 0.10 1 635 Pintall Lane 0.10 1 636 Pond Edge Lane 0.07 7 637 Racket Road 0.20 7 638 Riverwalk Way 0.26 1, 2 639 Ruthberry Court 0.07 7	619	Forty Love Point		0.55	1			
section) 622 Glenhawk Loop 0.26 1 623 Green Rose Road 0.81 7 624 Kennure Court 0.03 9 625 Lancer Court 0.07 7 626 Lionburg Court 0.02 7 627 Marway Court 0.02 1 628 Match Point Drive 0.31 1 629 Meadow Creek Drive 0.17 7 630 Misty Glen Court 0.11 1 631 Newcourt Place 0.04 7 632 North Crossing Court 0.06 9 633 North Crossing Drive 0.15 9 634 Persimmon Wood Court 0.19 1 635 Pintail Lane 0.10 1 636 Pond Edge Lane 0.10 1 637 Racket Road 0.29 1 638 Riverwalk Way 0.26 1,2 639 Ruthery Court	620	Glen Ridge Court		0.10	1			
623 Green Rose Road 0.81 7 624 Kenmure Court 0.03 9 625 Lancer Court 0.07 7 626 Lionburg Court 0.02 7 627 Marway Court 0.02 1 628 Match Point Drive 0.31 1 629 Meadow Creek Drive 0.17 7 630 Misty Glen Court 0.11 1 631 Newcourt Place 0.04 7 632 North Crossing Court 0.06 9 633 North Crossing Drive 0.15 9 634 Persimmon Wood Court 0.19 1 635 Pintail Lane 0.10 1 636 Pond Edge Lane 0.10 1 637 Racket Road 0.29 1 638 Riverwalk Way 0.26 1, 2 639 Ruthberry Court 0.07 7 640 Sagamare Road 0.20 7 641 Sawgrass Court 0.03 9	621	-		0.63	1			
624 Kenmure Court 0.03 9 625 Lancer Court 0.07 7 626 Lionburg Court 0.02 7 627 Marway Court 0.02 1 628 Match Point Drive 0.31 1 629 Meadow Creek Drive 0.17 7 630 Misty Glen Court 0.11 1 631 Newcourt Place 0.04 7 632 North Crossing Court 0.05 9 633 North Crossing Drive 0.15 9 634 Persimmon Wood Court 0.19 1 635 Pintail Lane 0.10 1 636 Pond Edge Lane 0.10 1 637 Racket Road 0.29 1 638 Riverwalk Way 0.26 1, 2 639 Ruthberry Court 0.07 7 641 Sawgrass Court 0.03 9 642 Set Point Court 0.04 1 643 Spyglass Court 0.08 9 <td< td=""><td>622</td><td>Glenhawk Loop</td><td></td><td>0.26</td><td>1</td><td></td><td></td><td></td></td<>	622	Glenhawk Loop		0.26	1			
625 Lancer Court 0.07 7 626 Lionburg Court 0.02 7 627 Marway Court 0.02 1 628 Match Point Drive 0.31 1 629 Meadow Creek Drive 0.17 7 630 Misty Glen Court 0.11 1 631 Newcourt Place 0.04 7 632 North Crossing Court 0.06 9 633 North Crossing Drive 0.15 9 634 Persimmon Wood Court 0.19 1 635 Pintail Lane 0.10 1 636 Pond Edge Lane 0.10 1 637 Racket Road 0.29 1 638 Riverwalk Way 0.26 1, 2 639 Ruthberry Court 0.07 7 641 Sawgrass Court 0.03 9 642 Set Point Court 0.04 1 643 Spyglass Court 0.08 9 644 Staffwood Drive 0.54 1 <	623	Green Rose Road		0.81	7			
626 Lionburg Court 0.02 7 627 Marway Court 0.02 1 628 Match Point Drive 0.31 1 629 Meadow Creek Drive 0.17 7 630 Misty Glen Court 0.11 1 631 Newcourt Place 0.04 7 632 North Crossing Court 0.06 9 633 North Crossing Drive 0.15 9 634 Persimmon Wood Court 0.19 1 635 Pintail Lane 0.10 1 636 Pond Edge Lane 0.10 1 637 Racket Road 0.29 1 638 Riverwalk Way 0.26 1, 2 639 Ruthberry Court 0.07 7 640 Sagamare Road 0.20 7 641 Sawgrass Court 0.03 9 642 Set Point Court 0.04 1 643 Spyglass Court 0.08 9 644 Staffwood Drive 0.54 1	624	Kenmure Court		0.03	9			
627 Marway Court 0.02 1 628 Match Point Drive 0.31 1 629 Meadow Creek Drive 0.17 7 630 Misty Glen Court 0.11 1 631 Newcourt Place 0.04 7 632 North Crossing Court 0.06 9 633 North Crossing Drive 0.15 9 634 Persimmon Wood Court 0.19 1 635 Pintail Lane 0.11 9 636 Pond Edge Lane 0.10 1 637 Racket Road 0.29 1 638 Riverwalk Way 0.26 1, 2 639 Ruthberry Court 0.07 7 640 Sagamare Road 0.20 7 641 Sawgrass Court 0.03 9 642 Set Point Court 0.04 1 643 Spyglass Court 0.08 9 644 Stamhope Court 0.14 7 645 Stamhope Court 0.14 7	625	Lancer Court		0.07	7			
628 Match Point Drive 0.31 1 629 Meadow Creek Drive 0.17 7 630 Misty Glen Court 0.11 1 631 Newcourt Place 0.04 7 632 North Crossing Court 0.06 9 633 North Crossing Drive 0.15 9 634 Persimmon Wood Court 0.19 1 635 Pintail Lane 0.11 9 636 Pond Edge Lane 0.10 1 637 Racket Road 0.29 1 638 Riverwalk Way 0.26 1, 2 639 Ruthberry Court 0.07 7 640 Sagamare Road 0.20 7 641 Sawgrass Court 0.03 9 642 Set Point Court 0.04 1 643 Spyglass Court 0.08 9 644 Staffwood Drive 0.54 1 645 Stamhope Court 0.14 7 646 Teal Way 0.08 9	626	Lionburg Court		0.02	7			
629 Meadow Creek Drive 0.17 7 630 Misty Glen Court 0.11 1 631 Newcourt Place 0.04 7 632 North Crossing Court 0.06 9 633 North Crossing Drive 0.15 9 634 Persimmon Wood Court 0.19 1 635 Pintail Lane 0.10 1 636 Pond Edge Lane 0.10 1 637 Racket Road 0.29 1 638 Riverwalk Way 0.26 1, 2 639 Ruthberry Court 0.07 7 640 Sagamare Road 0.20 7 641 Sawgrass Court 0.08 9 644 Staffwood Drive 0.54 1 645 Stamhope Court 0.14 7 646 Teal Way 0.08 9	627	Marway Court		0.02	1			
630 Misty Glen Court 0.11 1 631 Newcourt Place 0.04 7 632 North Crossing Court 0.06 9 633 North Crossing Drive 0.15 9 634 Persimmon Wood Court 0.19 1 635 Pintail Lane 0.11 9 636 Pond Edge Lane 0.10 1 637 Racket Road 0.29 1 638 Riverwalk Way 0.26 1, 2 639 Ruthberry Court 0.07 7 640 Sagamare Road 0.20 7 641 Sawgrass Court 0.03 9 642 Set Point Court 0.04 1 643 Spyglass Court 0.08 9 644 Staffwood Drive 0.54 1 645 Stamhope Court 0.14 7 646 Teal Way 0.08 9	628	Match Point Drive		0.31	1			
631 Newcourt Place 0.04 7 632 North Crossing Court 0.06 9 633 North Crossing Drive 0.15 9 634 Persimmon Wood Court 0.19 1 635 Pintail Lane 0.11 9 636 Pond Edge Lane 0.10 1 637 Racket Road 0.29 1 638 Riverwalk Way 0.26 1, 2 639 Ruthberry Court 0.07 7 640 Sagamare Road 0.20 7 641 Sawgrass Court 0.08 9 642 Set Point Court 0.04 1 643 Spyglass Court 0.14 7 644 Staffwood Drive 0.54 1 645 Stamhope Court 0.14 7 646 Teal Way 0.08 9	629	Meadow Creek Drive		0.17	7			
632 North Crossing Court 0.06 9 633 North Crossing Drive 0.15 9 634 Persimmon Wood Court 0.19 1 635 Pintail Lane 0.11 9 636 Pond Edge Lane 0.10 1 637 Racket Road 0.29 1 638 Riverwalk Way 0.26 1, 2 639 Ruthberry Court 0.07 7 640 Sagamare Road 0.20 7 641 Sawgrass Court 0.03 9 642 Set Point Court 0.04 1 643 Spyglass Court 0.08 9 644 Staffwood Drive 0.54 1 645 Stamhope Court 0.14 7 646 Teal Way 0.08 9	630	Misty Glen Court		0.11	1			
633 North Crossing Drive 0.15 9 634 Persimmon Wood Court 0.19 1 635 Pintail Lane 0.11 9 636 Pond Edge Lane 0.10 1 637 Racket Road 0.29 1 638 Riverwalk Way 0.26 1, 2 639 Ruthberry Court 0.07 7 640 Sagamare Road 0.20 7 641 Sawgrass Court 0.03 9 642 Set Point Court 0.04 1 643 Spyglass Court 0.08 9 644 Staffwood Drive 0.54 1 645 Stamhope Court 0.14 7 646 Teal Way 0.08 9	631	Newcourt Place		0.04	7			
634 Persimmon Wood Court 0.19 1 635 Pintail Lane 0.11 9 636 Pond Edge Lane 0.10 1 637 Racket Road 0.29 1 638 Riverwalk Way 0.26 1, 2 639 Ruthberry Court 0.07 7 640 Sagamare Road 0.20 7 641 Sawgrass Court 0.03 9 642 Set Point Court 0.04 1 643 Spyglass Court 0.08 9 644 Staffwood Drive 0.54 1 645 Stamhope Court 0.14 7 646 Teal Way 0.08 9	632	North Crossing Court		0.06	9			
635 Pintail Lane 0.11 9 636 Pond Edge Lane 0.10 1 637 Racket Road 0.29 1 638 Riverwalk Way 0.26 1, 2 639 Ruthberry Court 0.07 7 640 Sagamare Road 0.20 7 641 Sawgrass Court 0.03 9 642 Set Point Court 0.04 1 643 Spyglass Court 0.08 9 644 Staffwood Drive 0.54 1 645 Stamhope Court 0.14 7 646 Teal Way 0.08 9	633	North Crossing Drive		0.15	9			
636 Pond Edge Lane 0.10 1 637 Racket Road 0.29 1 638 Riverwalk Way 0.26 1, 2 639 Ruthberry Court 0.07 7 640 Sagamare Road 0.20 7 641 Sawgrass Court 0.03 9 642 Set Point Court 0.04 1 643 Spyglass Court 0.08 9 644 Staffwood Drive 0.54 1 645 Stamhope Court 0.14 7 646 Teal Way 0.08 9	634	Persimmon Wood Court		0.19	1			
637 Racket Road 0.29 1 638 Riverwalk Way 0.26 1, 2 639 Ruthberry Court 0.07 7 640 Sagamare Road 0.20 7 641 Sawgrass Court 0.03 9 642 Set Point Court 0.04 1 643 Spyglass Court 0.08 9 644 Staffwood Drive 0.54 1 645 Stamhope Court 0.14 7 646 Teal Way 0.08 9	635	Pintail Lane		0.11	9			
638 Riverwalk Way 0.26 1, 2 639 Ruthberry Court 0.07 7 640 Sagamare Road 0.20 7 641 Sawgrass Court 0.03 9 642 Set Point Court 0.04 1 643 Spyglass Court 0.08 9 644 Staffwood Drive 0.54 1 645 Stamhope Court 0.14 7 646 Teal Way 0.08 9	636	Pond Edge Lane		0.10	1			
639 Ruthberry Court 0.07 7 640 Sagamare Road 0.20 7 641 Sawgrass Court 0.03 9 642 Set Point Court 0.04 1 643 Spyglass Court 0.08 9 644 Staffwood Drive 0.54 1 645 Stamhope Court 0.14 7 646 Teal Way 0.08 9	637	Racket Road		0.29	1			
640 Sagamare Road 0.20 7 641 Sawgrass Court 0.03 9 642 Set Point Court 0.04 1 643 Spyglass Court 0.08 9 644 Staffwood Drive 0.54 1 645 Stamhope Court 0.14 7 646 Teal Way 0.08 9	638	Riverwalk Way		0.26	1, 2			
641 Sawgrass Court 0.03 9 642 Set Point Court 0.04 1 643 Spyglass Court 0.08 9 644 Staffwood Drive 0.54 1 645 Stamhope Court 0.14 7 646 Teal Way 0.08 9	639	Ruthberry Court		0.07	7			
642 Set Point Court 0.04 1 643 Spyglass Court 0.08 9 644 Staffwood Drive 0.54 1 645 Stamhope Court 0.14 7 646 Teal Way 0.08 9	640	Sagamare Road		0.20	7			
643 Spyglass Court 0.08 9 644 Staffwood Drive 0.54 1 645 Stamhope Court 0.14 7 646 Teal Way 0.08 9	641	Sawgrass Court		0.03	9			
644 Staffwood Drive 0.54 1 645 Stamhope Court 0.14 7 646 Teal Way 0.08 9	642	Set Point Court		0.04	1			
645 Stamhope Court 0.14 7 646 Teal Way 0.08 9	643	Spyglass Court		0.08	9			
646 Teal Way 0.08 9	644	Staffwood Drive		0.54	1			
	645	Stamhope Court		0.14	7			
647 Tennis Court 0.07 1	646	Teal Way		0.08	9			
	647	Tennis Court		0.07	1			

		COUNT	LENGTH (MILES)	DISTRICT	REFERENDUM	EXPENDED ¹	SUBSTANTIAL COMPLETION ²
648 1	Tillbury Drive		0.10	7			
649 1	Tipton Circle		0.06	1			
650 1	Toms Chase Road		0.12	9			
651 7	Torwood Drive		1.02	7			
652	Touchfield Court		0.08	7			
653 l	Ultra Way		0.11	1			
655 \	Windward Court		0.03	7			
656 \	Woodlands Ridge Road		0.37	9			
657 N	Yorkton Court		0.08	7			
764 F	Resurfacing Package "O"	39	4.57			\$1,264,981.11	Nov-2019
822 E	Baying Hound Way		0.09	9			
823 E	Berry Ridge Court		0.05	8			
839 E	Brook Hollow Drive		0.40	8			
824 (Carty Drive		0.22	7			
825 (Charring Drive		0.06	7			
826 (Coland Court		0.09	7			
827 F	Fair Oaks Drive		0.05	7			
828 F	Fenwick Court		0.06	8			
829 F	Firebrick Lane		0.10	10			
830 F	Fonthill Court		0.06	9			
831 (Gateway Corporate Blvd		0.10	7			
832 (Gyle Court		0.08	7			
833 H	Harwell Drive		0.29	9			
834 J	Joye Circle		0.04	8			
835 l	Larry Court		0.05	7			
836 L	Loblolly Drive		0.05	7			
837 L	Lost Trees Court		0.04	8			
838 N	Maple Ridge Road		0.45	7			
840 N	Muirfield Court West		0.18	9			
841 (Oak Forest Circle		0.08	7			
842 F	Pembury Court		0.03	7			
843 F	Portchester Court		0.03	7			
844 F	Radcot Court		0.06	8			
845 9	Salusbury Lane		0.34	8			
846 9	Sly Fox Run		0.08	9			
847 9	Springtree Road		0.11	7			
848 9	Sprucewood Lane	-	0.03	7			
849 9	Staffort Court		0.03	10			
850 9	Summer Vale Drive		0.24	7			
851 \$	Surrey Lane		0.06	8			

	RESURFACING	PROJECT COUNT	LENGTH (MILES)	DISTRICT	REFERENDUM	EXPENDED ¹	SUBSTANTIAL COMPLETION ²
852	Sutter Mills Court		0.06	10			
853	Twin Eagles Drive		0.32	7			
854	Ventura Court		0.13	8			
855	Ward Court		0.03	3			
856	Wheatridge Court		0.09	8			
857	Whiteoak Ridge Lane		0.04	7			
858	Whitfield Court		0.17	7			
859	Winding Creek Lane		0.11	8			
860	Woodlands Ridge Lane		0.07	9			
658	Transportation Improvement Contract 1	21	6.73			\$2,838,162.46	Feb-2019
678	Arborgate Circle Resurfacing		0.36	2			
679	Beatty Downs Road Resurfacing		0.13	2			
680	Bentwood Court Resurfacing		0.06	9			
681	Calico Circle Resurfacing		0.31	2			
682	Calico Lane Resurfacing		0.74	2			
445	Cedar Lake Road Resurfacing		0.19	7			
684	Frontier Road Resurfacing		0.32	2			
685	Gatlin Court Resurfacing		0.04	11			
686	Gatlin Drive Resurfacing		0.44	11			
687	Harwood Drive Resurfacing		0.20	11			
688	Hickory Ridge Drive Resurfacing		0.59	10			
689	Irish Court Resurfacing		0.04	7			
461	Montreat Court Resurfacing		0.06	11			
690	Old Well Road Resurfacing		0.91	1			
691	Padgett Road Resurfacing		0.23	11			
692	Parkingson Drive Resurfacing		0.18	3			
693	Powers Court Resurfacing		0.06	11			
694	Sherry Court Resurfacing		0.04	3			
695	Stoopwood Court Resurfacing		0.03	2			
696	Summit Parkway Resurfacing		1.24	8			
697	W Ashford Way Resurfacing		0.56	1			
765	Resurfacing Package "P"	1	0.12	1		\$721,482.97	

	RESURFACING	PROJECT COUNT	LENGTH (MILES)	DISTRICT	REFERENDUM	EXPENDED ¹	SUBSTANTIAL COMPLETION ²
698	W Ashford Court				0.12		
	Resurfacing Total	314	62.15		\$21,413,299.94		
	Completed Projects	452	89.51		\$141,527,214.79	\$110,602,020.92	

1"Expended" amounts are expenditures to date and may not indicate final cost at project close-out.

2 The contractor may continue to finalize minor project details beyond the date of substantial completion

RIGHT-OF-WAY ACQUISTATION SUMMARY

	WIDENING	TOTAL TRACTS	OFFERS MADE	TRACTS ACQUIRED	CONDEM- NATIONS	RELOCATIONS	% COMPLETE
271	Atlas Road Widening	147	110	147	30	0	99%
425	Bluff Road Widening Phase 1	12	9	8	4	0	100%
273	Blythewood Road Widening (Syrup Mill Road to I-77)	22	22	15	7	0	95%
276	Clemson Road Widening	27	25	25	2	0	100%
280	North Main Street Widening	97	69	76	20	1	100%

	INTERSECTION	TOTAL TRACTS	OFFERS MADE	TRACTS ACQUIRED	CONDEM- NATIONS	RELOCATIONS	% COMPLETE
293	Bull Street and Elmwood Avenue Intersection	8	3	7	0	0	88%
297	Garners Ferry Road and Harmon Road Intersection	4	4	4	0	0	100%
301	N. Springs Road and Harrington Road Intersection	11	5	11	0	0	100%
303	Screaming Eagle Road and Percival Road Intersection	6	2	6	0	0	100%
295	Clemson Road/Sparkleberry Lane Intersection (early acquisition)	1	1	1	0	0	100%
292	Broad River Road and Rushmore Road Intersection	2	2	2	0	0	100%
296	Farrow Road and Pisgah Church Road Intersection	3	3	2	1	0	100%
299	Kennerly Road and Coogler Road/Steeple Ridge Road Intersection	7	7	4	3	0	100%

	WIDENING	TOTAL TRACTS	OFFERS MADE	TRACTS ACQUIRED	CONDEM- NATIONS	RELOCATIONS	% COMPLETE
283	Shop Road Widening (R/W stopped per County Direction)	39	39	5	0	0	13%

	INTERSECTION	TOTAL TRACTS	OFFERS MADE	TRACTS ACQUIRED	CONDEM- NATIONS	RELOCATIONS	% COMPLETE
302	North Springs Road and Risdon Way Intersection	8					
304	Summit Pkwy and Summit Ridge Dr Intersection						
294	Clemson Road and Rhame Road/North Springs Road Intersection	18				5	100%

	SPECIAL	TOTAL TRACTS	OFFERS MADE	TRACTS ACQUIRED	CONDEM- NATIONS	RELOCATIONS	% COMPLETE
290	Shop Road Extension Phase 1	10	8	9	1	0	100%

	INNOVISTA	TOTAL TRACTS	OFFERS MADE	TRACTS ACQUIRED	CONDEM- NATIONS	RELOCATIONS	% COMPLETE
321	Innovista Transportation Related Projects 2 - Greene Street Phase 2	20	8	20	(0 1	90%

	NEIGHBORHOOD IMPROVEMENT	TOTAL TRACTS	OFFERS MADE	TRACTS ACQUIRED	CONDEM- NATIONS	RELOCATIONS	% COMPLETE
325	Broad River Neighborhood Improvements	1	0	1	0	0	100%
326	Decker Blvd/Woodfield Park Neighborhood Improvements	5	0	5	0	0	100%
318	Southeast Richland Neighborhood Improvements	19	18	19	1	0	100%

GREENWAY	TOTAL TRACTS	OFFERS MADE	TRACTS ACQUIRED	CONDEM- NATIONS	RELOCATIONS	% COMPLETE
144 Three Rivers Greenwa Extension Ph. 1	у 1	1	1	l	0 1	100%

MONTHLY PROGRESS REPORT

	SIDEWAYS	TOTAL	OFFERS	TRACTS	CONDEM-	RELOCATIONS	% COMPLETE
		TRACTS	MADE	ACQUIRED	NATIONS		
178	Percival Road Sidewalk (Forest Drive to Northshore Road)	3	0	0	0	0	0%
164	Harrison Road Sidewalk (Two Notch Road to Forest Drive)	20	14	20	0	0	100%
180	Polo Road Sidewalk (Mallet Hill Road to Alpine Road)	7	7	7	0	0	100%
595	Clemson Road Sidewalk (Frontage Road to Percival Road)	1	0	1	0	0	100%
595	Two Notch Road Sidewalk (Lionsgate to Pine Springs)	5	0	5	0	0	100%
167	Koon Road Sidewalk (Malinda Road to Farmview Street)	2	0	2	0	0	100%
412	Alpine Road Sidewalk (Two Notch Road to Percival Road)	5	4	5	0	0	100%
160	Franklin Street Sidewalk						
187	Sunset Drive Sidewalk (Elmhurst Road to River Drive)	17	3	16	0	0	94%
183	School House Road Sidewalk	1	1	1	0	0	100%
	Total	524	362	426	73	2	

UTILITY SUMMARY (ACTIVE PROJECTS)

NAME	PRIOR	FORM	FORM	и/LETTER ST	ATUS	RELOCAT	TION STATUS		BASELINE C	OST ESTIMATE		FORECASE/ACTUAL COST	VARIANCE
	RIGHT	ТҮРЕ*	TO UTILITY	FINAL FORM UTILITY	FORM TO COUNTY	START	COMPLETE	DOT	COUNTY	UTILITY	TOTAL	DOT COUNTY COUNTY TOTAL	
46 - ALPINE ROAD	SIDEWALK	(тwo Notc	H ROAD TO P	ERCIVAL RO	AD)								
% CE Place Holder									240,929		240,929		-240,929
AT&T-D													
Charter/ TWC/ Spectrum													
City of Columbia · Water													
East Richland County Public Gervce District ERCPSD)	No	NCL											
SCE&G - Distribution													
SCE&G Gas													
Spirit Communications													
									240,929		240,929		-240,929

NAME	PRIOR	FORM	FORM	M/LETTER ST	ATUS	RELOCA	TION STATUS		BASELINE C	OST ESTIMATE			FORECASE/A	CTUAL COST		VARIANCE
	RIGHT	TYPE*	TO UTILITY	FINAL FORM UTILITY	FORM TO COUNTY	START	COMPLETE	DOT	COUNTY	UTILITY	TOTAL	DOT	COUNTY	COUNTY	TOTAL	
271 - ATLAS ROA	AD WIDENII	NG														
AT&T-D	Yes	UAF			10/24/16				100,000		100,000					-100,00
AT&T-D	No	NCL								1,000,000	1,000,000					-1,000,00
AT&T-T	No	NCL														
CenturyLink	No	NCL														
Charter/ TWC/ Spectrum	No	NCL														
City of Columbia - Sewer									172,500	172,500	345,000					-345,00
City of Columbia - Water	Yes	UAF							2,657,938	2,657,938	5,315,876					-5,315,87
Level 3/ CenturyLink																
MCI	No	NCF														
SCDOT - Traffic Signal	No	NCL														
SCE&G - Distribution	Yes	UAF							2,769,293		2,769,293					-2,769,29
SCE&G - Transmission	Yes	NCF														
SCE&G Gas	No	NCL														
Spirit Communications	No	NCL														
TWC/Spectrum (Now Charter)	No	NCL														
									5,699,731	3,830,438	9,530,169					-9,530,16
272 - BLUFF ROAD			NIS													
AT&T-D	No	NCL														
AT&T-D Charter/TWC/ Spectrum	No	UAF														
City of Columbia	No	NCL							382,950	382,950	765,900					-765,90
City of Columbia - Water	Yes	UAF							1,293,146	1,293,146	2,586,293					-2,586,29
East Richland County Public																
Servce District (ERCPSD)	No	UAF														
Level 3/ CenturyLink	No	NCL														
SCDOT - Fiber	Yes	UAF														
SCDOT - Traffic Signal	Yes	UAF														
SCE&G - Distribution	No	UAF							1,200,000	300,000	1,500,000					-1,500,0
SCE&G - Transmission	No	UAF														
SCE&G Gas	No	NCL														
Spirit Communications	No	NCL														
University of South Carolina	No	UAF														
									2,876,096	1,976,096	4,852,193					-4,852,19
325 - BROAD RIVE	R NEIGHBO	RHOOD IMP	PROVEMENTS	s												
% CE Place Holder									5,000		5,000					-5,00
									5,000		3,000					

NAME	PRIOR	FORM	FORM	1/LETTER ST		RELOCA	TION STATUS		BASELINE C	OST ESTIMATE		FORECASE/ACTUAL COST	VARIANCE
	RIGHT	TYPE*	TO UTILITY	FINAL FORM UTILITY	FORM TO COUNTY	START	COMPLETE	DOT	COUNTY	UTILITY	TOTAL	DOT COUNTY COUNTY TOTAL	
Charter/ TWC/ Spectrum				OHENY									
City of Columbia - Sewer													
City of Columbia - Water													
SCE&G - Distribution	No	NCL	07/01/16							5,000	5,000		-5,000
SCE&G Gas	No	UAF (07/01/16										
SCE&G Gas High Pressure									F 000	F 000	10.000		10.000
275 - BROAD RIVE	R ROAD WI	DENING							5,000	5,000	10,000		-10,000
AT&T-D	Yes	UAF											
City of Columbia - Water	Yes	UAF							1,620,300	1,620,300	3,240,600		-3,240,600
Level 3/ CenturyLink	No	NCL											
Mid-Carolina Electric													
Cooperative	Yes	UAF							1,347,500	1,347,500	2,695,000		-2,695,000
PBTTelecom (Comporium)	No	NCL											
Richland County Utilities - Sewer	No	UAF							808,500	808,500	1,617,000		-1,617,000
SCE&G - Distribution	No	NCL											
SCE&G Gas	No	UAF							123,750	1,113,750	1,237,500		-1,237,500
Spirit Communications	No	UAF											
TWC/Spectrum (Now Charter)	No	UAF							577,500		577,500		-577,500
									4,477,550	4,890,050	9,367,600		-9,367,600
293 - BULL ST. AND	ELMWOO	D AVE. INTE	ERSECTION										
AT&T-D													
Charter/ TWC/ Spectrum													
City of Columbia - Sewer													
City of Columbia - Traffic Signal													
City of Columbia · Water													
SC State Government													
CE&G - Distribution									350,000		350,000		-350,000
CE&G Gas													
Spirit Communications	No	NCL											
									350,000		350,000		-350,000
27 - CANDLEWOC	D NEIGHBO	ORHOOD IN	IPROVEMENT	s									
% CE Place Holder									7,630		7,630		-7,630
AT&T-D	No	NCL											
Charter/ TWC/ Spectrum	No	NCL											
City of Columbia	No	NCF											

NormNormNormNormNormNormNormNormNormNormNormNormNormNormNormNormNormNormNormNormNormNormNormNormNormNormNormNormNormNormNormNormNormNormNormNormNormNormNormNormNormNormNormNormNormNormNormNormNormNormNormNormNormNormNormNormNormNormNormNormNormNormNormNormNormNormNormNormNormNormNormNormNormNormNormNormNormNormNormNormNormNormNormNormNormNormNormNormNormNormNormNormNormNormNormNormNormNormNormNormNormNormNormNormNormNormNormNormNormNormNormNormNormNormNormNormNormNormNormNormNormNormNormNormNormNormNormNormNormNormNormNormNormNormNormNormNormNormNormNormNormNormNormNormNormNormNormNormNormNormNormNormNormNormNormNormN	NAME	PRIOR	FORM	FOR	M/LETTER ST	TATUS	RELOCAT	TION STATUS		BASELINE	OST ESTIMAT	=		FORECASE (A	CTUAL COST		VARIANCE
Note: Series with the series of the series	NAME		TYPE*	то	FINAL FORM	FORM TO			DOT				DOT			TOTAL	VARIANCE
Solibilization No. UM 7.820 7.820 7.820 7.820 7.820 7.820 7.820 7.820 7.820 7.820 7.820 7.820 7.820 7.820 7.820 7.820 7.820 7.820 7.820 7.820 7.820 7.820 7.820 7.820 7.820 7.820 7.820 7.820 7.820 7.820 7.820 7.820 7.820 7.820 7.820 7.820 7.820 7.820 7.820 7.820 7.820 7.820 7.820 7.820 7.820 7.820 7.820 7.820 7.820 7.820 7.820 7.820 7.820 7.820 7.820 7.820 7.820 7.820 7.820 7.820 7.820 7.820 7.820 7.820 7.820 7.820 7.820 7.820 7.820 7.820 7.820 7.820 7.820 7.820 7.820 7.820 7.820 7.820 7.820 7.820 7.820 7.820 7.820 7.820 7.820 7.820 7.820 7.820 7.820 7.820 7.820 7.820 7.820					UTILITY												
NameStaticaNaNaNa74074074074074074074074074074074074074074074074074074074074074074074074074074074074074074074074074074074074074074074074074074074074074074074074074074074074074074074074074074074074074074074074074074074074074074074074074074074074074074074074074074074074074074074074074074074074074074074074074074074074074074074074074074074074074074074074074074074074074074074074074074074074074074074074074074074074074074074074074074074074074074074074074074074074074074074074074074074074074074074074074074074	Richland County)	No	UAF														
278-0140604 8006 WIDENING 278-0140644 8006 WIDENING 278-0140644 8006 WIDENING 278-0140644 8006 WIDENING 4001 12027/16 0101/17 0201/16 Chang TWO No 12027/16 0101/17 0201/16 0001/14 Chang TWO No 12027/16 0101/17 0201/16 0001/14 Chang TWO No 12027/16 0101/17 0201/16 0001/14 Chang TWO No 0001/17 1202/17 0201/16 0001/17 01001/16 Vinden State Widening No 0001/17 0001/17 0202/17 0202/17 0001/17 0001/17 0001/17 0001/17 0001/17 0001/17 0001/17 0001/17 0001/17 0001/17 0001/17 0001/17 0001/17 0001/17 0001/17 0001/17 0001/17 0001/17 0001/17 0001/17 0001/17 0001/17 0001/17 0001/17 0001/17 0001/17 0001/17 0001/17 0001/17 0001/17 0001/17 0001/17 0001/17 0001/17 0001/17		No	UAF														
Artho No No <	SCE&G Gas	No	UAF							7,630		7,630					-7,630
ArtonNoNoNoNoNoNoNoNoNoNoNoNoNoNoNoNoNoNoNoNoNoNoNoNoNoNoNoNoNoNoNoNoNoNoNoNoNoNoNoNoNoNoNoNoNoNoNoNoNoNoNoNoNoNoNoNoNoNoNoNoNoNoNoNoNoNoNoNoNoNoNoNoNoNoNoNoNoNoNoNoNoNoNoNoNoNoNoNoNoNoNoNoNoNoNoNoNoNoNoNoNoNoNoNoNoNoNoNoNoNoNoNoNoNoNoNoNoNoNoNoNoNoNoNoNoNoNoNoNoNoNoNoNoNoNoNoNoNoNoNoNoNoNoNoNoNoNoNoNoNoNoNoNoNoNoNoNoNoNoNoNoNoNoNoNoNoNoNoNoNoNoNoNoNoNoNoNoNoNoNoNoNoNoNo	276 - CLEMSON RO		NING											_			-
Operator Mice No NL 1202/5 0/0/13 0 NL 1202/5 0/0/2/3 City of Columba No No No No 1202/5 0/0/2/3 1202/24 1202/24 1202/24 1202/24 0/0/22/3 0/0/22/3 0/0/22/3 0/0/22/3 0/0/22/3 0/0/22/3 0/0/22/3 0/0/22/3 0/0/22/3 0/0/22/3 0/0/22/3 0/0/22/3 0/0/22/3 0/0/22/3 0/0/22/3 0/0/22/3 0/0/22/3 0/0/22/3 0/0/22/3 0/0/22/3 0/0/22/3 0/0/22/3 0/0/22/3 0/0/22/3 0/0/22/3 0/0/22/3 0/0/22/3 0/0/22/3 0/0/22/3 0/0/22/3 0/0/22/3 0/0/22/3 0/0/22/3 0/0/22/3 0/0/22/3 0/0/22/3 0/0/22/3 0/0/22/3 0/0/22/3 0/0/22/3 0/0/22/3 0/0/22/3 0/0/22/3 0/0/22/3 0/0/22/3 0/0/22/3 0/0/22/3 0/0/22/3 0/0/22/3 0/0/22/3 0/0/22/3 0/0/22/3 0/0/22/3 0/0/22/3 0/0/22/3 0/0/22/3 0/0/22/3 0/0/22/3 0/0/22/3 0																	
sectore view of v						- 4 4											
Taritie group with the provinciency of column of the provinciency of column of the provinciency of the provinci provincity of the provinc	Spectrum					12/02/16	03/01/18	04/01/18									
- water igned igned igned 		NO	UAF														
<pre>(related scale of all of</pre>		Yes	UAF				09/02/17	02/28/18		1,393,800		1,393,800					-1,393,800
District W United W United W 11/02/7 0/01/01 238,060 339,060 339,060 328,060 328,060 328,060 328,060 328,060 328,060 328,060 328,060 328,060 328,060 328,060 328,060 328,060 328,060 328,060 328,060 328,060 328,060 328,060 328,060 328,060 328,060 328,060 328,060 328,060 328,060 328,060 328,060 328,060 328,060 328,060 328,060 328,060 328,060 328,060 328,060 328,060 328,060 328,060 328,060 328,060 328,060 328,060 328,060 328,060 328,060 328,060 328,000 328,000 328,000 328,000 328,000 328,000 328,000 328,000 328,000 328,000 328,000 328,000 328,000 328,000 328,000 328,000 328,000 328,000 328,000 328,000 328,000 328,000 328,000 328,000 328,000 328,000			UAF				09/01/17	11/15/17		360,291		360,291					-360,291
Database Na		No	NCL		03/28/17		06/01/17	07/01/17									
Spirit No NCL 02/01/18 00/01/28 1993,157 1.993,157 1.093,157 28- CLEARSON RIOLA UN STARKLEBERRY UN, (TO MALLET HILL ROAD) INTERSECTION 348.1-0 No NCL		Yes	UAF				11/02/17	02/01/18		239,066		239,066					-239,066
Conventionality 1,993,157 1,993,157 1,993,157 1,993,157 1,993,157 1,993,157 1,993,157 1,993,157 1,993,157 1,993,157 1,993,157 1,993,157 1,993,157 1,993,157 1,993,157 1,993,157 1,993,157 1,993,157 1,993,157 1,993,157 1,993,157 1,993,157 1,993,157 1,993,157 1,993,157 1,993,157 1,993,157 1,993,157 1,993,157 1,993,157 1,993,157 1,993,157 1,993,157 1,993,157 1,993,157 1,993,157 1,993,157 1,993,157 1,993,157 1,993,157 1,993,157 1,993,157 1,993,157 1,993,157 1,993,157 1,993,157 1,993,157 1,993,157 1,993,157 1,993,157 1,993,157 1,993,157 1,993,157 1,993,157 1,993,157 1,993,157 1,993,157 1,993,157 1,993,157 1,993,157 1,993,157 1,993,157 1,993,157 1,993,157 1,993,157 1,993,157 1,993,157 1,993,157 1,993,157 1,993,157 1,993,157 1,993,157 1,993,157 1,993,157 1,993,157 1,993,157 1,993,157 1,993,157 1,993,157 1,993,157	SCE&G Gas	No	NCL				05/15/17	06/15/17									
295 - CLEMSON ROAD AND SPARKLEBERRY IN. (TO MALLET HILL ROAD) INTERSECTION % CE Place Holder AT&T-D No NCL 345,000 Variation No NCL 345,000 Variation No Serve District No NO NCL Serve District No NO NCL Serve District No Serve District No NO NCL Serve District No NO NCL Serve District No NO NCL Serve District 150,000 Sected Gas No NO NCL Sected Gas No NCL Intro No		No	NCL				02/01/18	03/01/18									
34.2 PBC Holder 345.000 345.000 345.000 345.000 345.000 345.000 345.000 345.000 345.000 345.000 345.000 345.000 345.000 345.000 345.000 345.000 345.000 345.000 345.000 345.000 345.000 345.000 345.000 345.000 345.000 345.000 345.000 345.000 345.000 345.000 345.000 345.000 345.000 345.000 345.000 345.000 345.000 345.000 345.000 345.000 345.000 345.000 345.000 345.000 345.000 345.000 345.000 345.000 345.000 345.000 345.000 345.000 345.000 345.000 345.000 345.000 345.000 345.000 345.000 345.000 345.000 345.000 345.000 345.000 345.000 345.000 345.000 345.000 345.000 345.000 345.000 345.000 345.000 345.000 345.000 345.000 345.000 345.000 345.000 345.000										1,993,157		1,993,157					-1,993,157
3C PRize Holder AT&TD No NL 345,000 345,000 345,000 345,000 345,000 345,000 345,000 345,000 345,000 345,000 345,000 345,000 345,000 345,000 345,000 345,000 345,000 345,000 345,000 345,000 345,000 345,000 345,000 345,000 345,000 345,000 345,000 345,000 345,000 345,000 345,000 345,000 345,000 345,000 345,000 345,000 345,000 345,000 345,000 345,000 345,000 345,000 345,000 345,000 345,000 345,000 345,000 345,000 345,000 345,000 345,000 345,000 345,000 345,000 345,000 345,000 345,000 345,000 345,000 345,000 345,000 345,000 345,000 345,000 345,000 345,000 345,000 345,000 345,000 345,000 345,000 345,000 345,000 345,000 345,000 345,000 345,000 345,000 345,000 345,000 345,000 345,000 345,000 <td< th=""><th></th><th></th><th></th><th></th><th></th><th></th><th></th><th></th><th></th><th></th><th></th><th></th><th></th><th></th><th></th><th></th><th></th></td<>																	
AT&1-D No NCL City of Columbia No NCL 345,000 345,000 345,000	295 - CLEMSON RO	JAD AND	SPARKLEBE	RRY LN. (TO	MALLET HILL	ROAD) INTER	SECTION										
City of Columbia - Water No NCL 345,000 345,000 345,000 345,000 345,000 345,000 345,000 345,000 345,000 345,000 345,000 345,000 345,000 345,000 345,000 345,000 345,000 345,000 345,000 345,000 345,000 345,000 345,000 345,000 345,000 345,000 345,000 345,000 345,000 345,000 345,000 345,000 345,000 345,000 345,000 345,000 345,000 345,000 345,000 345,000 345,000 345,000 345,000 345,000 345,000 345,000 345,000 345,000 345,000 345,000 345,000 345,000 345,000 345,000 345,000 345,000 345,000 345,000 345,000 345,000 345,000 345,000 345,000 345,000 345,000 345,000 345,000 345,000 345,000 345,000 345,000 345,000 345,000 345,000 345,000 345,000 345,000 345,000 345,000 345,000 345,000 345,000 345,000 345,000 345,00																	
East Richland County Public No NCL Server Diktrikt (RCPSD) No NCL SCD0T-Fiber No NCL SCEG6- Instribution No NL SCEA6- Transmission No NL SCEA6- Transmission No NL SCEA6- Transmission No NL SCEA6- Transmission No NL TWC/Spectrum (Now Charter) No NL TWC/Spectrum (Now Charter) No NL THE- TAREJON NO- Transmission No NL TWC/Spectrum (Now Charter) Ncl 107,935 107,935 TWC/Spectrum (Spectrum) No NL 107,935 TWC/Spectrum (Spectrum) No NL 107,935 Clay Colombia (Spectrum) No NL 107,935 Clay Colombia (Spectrum)	City of Columbia									345,000		345,000					-345,000
Server District (ERCPS) No NCL SCD0T-Fiber No NCL </td <td>East Richland</td> <td></td>	East Richland																
No NL SCE&G- Distribution No NL SCE&G- Transmission No UAF 150,000 150,000 -150,000 SCE&G- Gas No NL 150,000 150,000 -150,000 SCE&G- Gas No NL - - - SCE&G- Gas No NL - - - SCE&G- CREW No NL - - - SCE&G- CREW No NL - - - SCE AGE AGS No NL - - - - SCE AGE AGS No NL - - - - SCE Place Holder - - - - - - SCE Place Holder No NL - - - - SCE Place Holder No No - - - - - SCE AG - Wo No NL - -	Servce District	No	NCL														
SE&G- Distribution No NL 150,000 150,000 150,000 -150,000 SE&G-G-AG No VLF 150,000 150,000 -150,000 -150,000 SE&G-G-GA No NL V V V V V V V V V V V V V V V V V V V V V V V V V V V V V V V V V V V V V V V V V V V V V V V V V V V V V V V V V V V V V V V V V V V V V V V V V V V V V V V V V V V V V V V V V V V V V V <td< td=""><td></td><td>No</td><td>NCL</td><td></td><td></td><td></td><td></td><td></td><td></td><td></td><td></td><td></td><td></td><td></td><td></td><td></td><td></td></td<>		No	NCL														
SE&G- Transmission No UAF 150,000 150,000 -150,000 SE&G Gas No NCL Image: Constraint of the const	SCE&G -																
No NCL INC/Spectrum (Now Charter) INCL	SCE&G -	No	UAF							150,000		150,000					-150,000
(Now Charter) Image: State		No	NCL														
% CE Place Holder 107,935 107,935 -107,935 AT&T-D No UAF - - - - - - - - - - - - - - - - - - - - - - - - - - - - - - - - - - - - - - - - - - - - - - - - - - - - - - - - - - - - - - - - - - - - - - - - - - - - - - - - - - - - - - - - - - - - - - - - - - - - - - - - - - - - <t< td=""><td></td><td>No</td><td>NCL</td><td></td><td></td><td></td><td></td><td></td><td></td><td></td><td></td><td></td><td></td><td></td><td></td><td></td><td></td></t<>		No	NCL														
% CE Place Holder 107,935 107,935 -107,935 AT&T-D No UAF - - - - - - - - - - - - - - - - - - - - - - - - - - - - - - - - - - - - - - - - - - - - - - - - - - - - - - - - - - - - - - - - - - - - - - - - - - - - - - - - - - - - - - - - - - - - - - - - - - - - - - - - - - - - <t< td=""><td>164 - HARRISON R</td><td></td><td>WALK (TWO</td><td></td><td></td><td></td><td></td><td></td><td></td><td></td><td></td><td></td><td></td><td></td><td></td><td></td><td></td></t<>	164 - HARRISON R		WALK (TWO														
AT&T-D NCL AT&T-D No UAF Charter/TWC/ Spectrum No NCL City of Columbia Sewer No NCL City of Columbia Sewer No NCL SE&G - Yes UAF					AD TO FORE	,,,,,,,,,,,,,,,,,,,,,,,,,,,,,,,,,,,,,,,				107.935		107.935					-107.935
AT&T-D No UAF Charter/TWC/ Spectrum No NCL Image: Spectrum Image: Spec			NCL							. ,		. ,					- ,
Charter/TWC/ Spectrum No NCL No NCL No NCL No Sewer S		No															
City of Columbia - Sewer No NCL 02/14/18 City of Columbia - Water No NCL SCE&G - Yes UAF 155,210 155,210 155,210	Charter/ TWC/																
City of Columbia - Water No NCL SCE&G - Yes UAF 155,210 155,210 155,210	City of Columbia	No	NCL		02/14/18												
SCE&G - Yes UAF 155,210 155,210 155,210	City of Columbia	No	NCL														
		Yes	UAF											155,210		155,210	155,210

MONTHLY PROGRESS REPORT

NAME	PRIOR RIGHT	FORM TYPE*	FORM	VI/LETTER ST	ATUS	RELOCA	TION STATUS		BASELINE C	OST ESTIMATI			FORECASE/A	CTUAL COST	VARIA
	NGIII		TO UTILITY	FINAL FORM UTILITY	FORM TO COUNTY	START	COMPLETE	DOT	COUNTY	UTILITY	TOTAL	DOT	COUNTY	COUNTY TOTAL	
CE&G Gas	No	NCL													
									107,935		107,935		155,210	155,210	47,2
21 - INNOVISTA	TRANSPOR	TATION REL	ATED PROJEC	CTS 2 - GREE	NE STREET PH	ASE 2									
AT&T-D	No	UAF							40,000		40,000				-40,0
Charter/ TWC/	No	NCL							40,000		40,000				-40,0
Spectrum City of Columbia - Fraffic Signal	- Yes	UAF							350,000		350,000				-350,0
City of Columbia	No	UAF							150,000		150,000				-150,0
evel 3/ CenturyLink	No	NCL							40,000		40,000				-40,0
VICI	Yes	NCF													
CE&G - Distribution	No	UAF							700,000		700,000		811,327	811,327	111,3
CE&G Gas	No	NCL													
pirit Communications	No	NCL							40,000		40,000				-40,0
Street Lighting	Yes	UAF							150,000		150,000				-150,0
Jniversity of outh Carolina	No	UAF							60,000		60,000				-60,0
									1,570,000		1,570,000		811,327	811,327	-758,
								1							
6 CE Place Holder		D WIDENIN	IG						300,000			300,000			-300,0
City of Columbia	No	NCL							300,000			300,000			-300,0
Water	No	NCL													
Distribution															
									300,000			300,000			-300,0
80 - NORTH MAI	IN STREET	WIDENING													
.T&T-D	No	NCL	01/25/16		03/20/17	08/15/17									
ity of Columbia - raffic Signal	- No	NCL			07/01/17	11/30/18			3,151,061			3,151,061			-3,151,0
ity of Columbia Water	No	NCL			04/11/17	04/25/19				5,784,706		5,784,706			-5,784,
ukeNet (Time Varner Cable)	No	NCL			02/01/17	06/01/17									
evel 3/ enturyLink	No	NCL			06/01/17	11/30/18			1,050,354			1,050,354			-1,050,3
CE&G - Vistribution	No	NCL			07/01/16	08/15/17			8,268,929			8,268,929			-8,268,
CE&G - ransmission	Yes	NCF													
CE&G Gas	No	NCL	02/11/16		05/15/17	08/15/17									
treet Lighting	No	UAF			02/16/18	09/18/19			3,137,003			3,137,003			-3,137,0
WC/Spectrum Now Charter)	No	NCL			06/15/17	11/30/18			1,050,354			1,050,354			-1,050,3
									16,657,701	5,784,706	22,442,407				-22,442,
															1
01 - NORTH SPRI 6 CE Place Holder		AND HARRI	NGTON ROAI	D INTERSECT	ION				48,920		48,920				-48,9

NMMPMMPMMPMMPMMPMMPMMPMMPMMPMMPMMPMMPMMPMMPMMPMMPMMPMMPMMPMMPMMPMMPMMPMMPMMPMMPMMPMMPMMPMMPMMPMMPMMPMMPMMPMMPMMPMMPMMPMMPMMPMMPMMPMMPMMPMMPMMPMMPMMPMMPMMPMMPMMPMMPMMPMMPMMPMMPMMPMMPMMPMMPMMPMMPMMPMMPMMPMMPMMPMMPMMPMMPMMPMMPMMPMMPMMPMMPMMPMMPMMPMMPMMPMMPMMPMMPMMPMMPMMPMMPMMPMMPMMPMMPMMPMMPMMPMMPMMPMMPMMPMMPMMPMMPMMPMMPMMPMMPMMPMMPMMPMMPMMPMMPMMPMMPMMPMMPMMPMMPMMPMMPMMPMMPMMPMMPMMPMMPMMPMMPMMPMMPMMPMMPMMPMMPMMPMMPMMPMMPMMPMMPMMPMMPMMPMMPMMPMMPMMPMMPMMPMMPMMPMMPMMPMMPMMPMMPMMPMMPMMPMMPMMPMMPMMPMMPMMPMMPMMP														
RestNo.No.No.No.No.No.No.No.No.No.No.No.No.No.No.No.No.No.No.No.No.No.No.No.No.No.No.No.No.No.No.No.No.No.No.No.No.No.No.No.No.No.No.No.No.No.No.No.No.No.No.No.No.No.No.No.No.No.No.No.No.No.No.No.No.No.No.No.No.No.No.No.No.No.No.No.No.No.No.No.No.No.No.No.No.No.No.No.No.No.No.No.No.No.No.No.No.No.No.No.No.No.No.No.No.No.No.No.No.No.No.No.No.No.No.No.No.No.No.No.No.No.No.No.No.No.No.No.No.No.No.No.No.No.No.No.No.No.No.No.No.No.No.No.No.No.No.No.No.No.No.No.No.No.No.No.No.No.No.No.No.No.No.No.No.No.No.No.N	NAME			FORM	M/LETTER S	TATUS	RELOCA	TION STATUS		BASELINE C	OST ESTIMATI		FORECASE/ACTUAL COST	VARIANCE
- Note: Set is the set is t		NGIII		TO UTILITY	FORM		START	COMPLETE	DOT	COUNTY	UTILITY	TOTAL	DOT COUNTY COUNTY TOTAL	
Partner: Weight														
Baland Coord No Schäch Too		s)												
National state in the second state in	Richland School		NCF											
H300 H300 H300 H300 H400 H31-PHRCNAL KOMET DA TO NORTHONION DADA, PHYVOUSLY DECKH BLVO) 200,80 200,80 200,80 200,80 H31-PHRCNAL KOMET DA TO NORTHONION DADA, PHYVOUSLY DECKH BLVO) 200,80 200,80 200,80 200,80 H31-PHRCNAL KOMET DA TO NORTHONION DADA, PHYVOUSLY DECKH BLVO) 200,80 200,80 200,80 200,80 Grig Arc Landania No No 100- 100- 100- Grig Arc Landania No No 100- 100- Grig Arc Landania No 100- 100- 100- Grig Arc Landania No 100- 200,80 200,80 Grig Arc Landania No 200,80 200,80 200,80 Grig Arc Landania No 100- 200,80 200,80 200,80 Grig Arc Landania No 100- 200,80 200,80 200,80 Grig Arc Landania No 100- 100- 200,80 200,80 Grin Arc Landania		1												
19 "HICK MARK DOWN IN DOWN IN TO NOT DIN TO	SCE&G Gas													
N. CZ. Proce Honderi 220,680 220,680 220,680 Affa To No. User User User Sover										48,920		48,920		-48,920
N. CZ. Proce Honderi 220,680 220,680 220,680 Affa To No. User User User Sover	178 - PERCIVAL R	OAD SIDEV	VALK (FORES	ST DR TO NO	RTHSHORE	ROAD. PREVIO	USLY DECK	ER BLVD)						
Chyloryddiaddiaddiaddiaddiaddiaddiaddiaddiaddi								,		220,680		220,680		-220,680
-swar-swar-swar-swar-swar-swar-swar-swar-swar-swar-swar-swar-swar-swar-swar-swar-swar-swar-swar-swar-swar-swar-swar-swar-swar-swar-swar-swar-swar-swar-swar-swar-swar-swar-swar-swar-swar-swar-swar-swar-swar-swar-swar-swar-swar-swar-swar-swar-swar-swar-swar-swar-swar-swar-swar-swar-swar-swar-swar-swar-swar-swar-swar-swar-swar-swar-swar-swar-swar-swar-swar-swar-swar-swar-swar-swar-swar-swar-swar-swar-swar-swar-swar-swar-swar-swar-swar-swar-swar-swar-swar-swar-swar-swar-swar-swar-swar-swar-swar-swar-swar-swar-swar-swar-swar-swar-swar-swar-swar-swar-swar-swar-swar-swar-swar-swar-swar-swar-swar-swar-swar-swar-swar-swar-swar-swar-swar-swar-swar-swar-swar-swar-swar-swar-swar-swar-swar-swar-swar-swar-swar-swar-swar-swar-swar	AT&T-D	No	UAF											
-WaterBeiland CongNoNo.Sträfer BerstholmNoNoSträfer BerstholmNoNoSträfer BerstholmNoNoSträfer 		No	UAF											
Utilize-service service se		No	UAF											
Bather Unit Section of the section of		No	NCL											
Spint Communications No NCL UVS/Spectrum (Nov Charter) No NCL 281 - PIN-VEW NOAD IMPROVEMUS 220,680 -220,680 281 - PIN-VEW NOAD IMPROVEMUS 220,680 -220,680 281 - PIN-VEW NOAD IMPROVEMUS 100 NCL 281 - PIN-VEW NOAD IMPROVEMUS 100 NCL 281 - PIN-VEW NOAD IMPROVEMUS 100 NCL Century/Ink No NCL 100 A18.1-7 No NCL 114,669 114,669 229,338 -228,338 Charter/ INV/ Spectrum No NCL 114,669 114,669 229,338 -228,338 City of Columbia - Severer 1,780,447 3,860,895 -3,560,895 -3,560,895 City of Columbia - Water No NCL - - -3,560,895 MCI No NCL - - - -3,560,895 MCI No NCL - - -3,560,895 -3,560,895 MCI No NCL - - </td <td></td> <td>No</td> <td>UAF</td> <td></td>		No	UAF											
Communications No. No. No. No. No. S20,680 220,680 220,680 281-PINVEW NOTUCE 220,680 220,680 220,680 220,680 281-PINVEW NOTUCE VIC 220,680 220,680 220,680 220,680 281-PINVEW NOTUCE No. NCL VIC VI	SCE&G Gas	No	UAF											
(Nox Charter) 20,680 20,680 -220,680 Star-Prive Versource 20,680 220,680 -220,680 Star-Prive Versource Star-Prive Versource Star-Prive Versource Star-Prive Versource Star-Prive Versource No NC Star-Prive Versource Star-Priversource Star-Prive Versource S			NCL											
220,680 220,680 -220,680 21 - PNEVIEW ROAD IMPROVEMENTS AT&T-0 No NCL AT&T-7 No NCL Centuryluk No NCF Charter/TWC/ No NCL Sector 114,669 114,669 City of Columbia - - -Sever 1,780,447 1,780,447 Of Up of Columbia - - -Sever 1,780,447 1,780,447 Of Up of Columbia No NCL City of Columbia No NCL Sever 1,780,447 1,780,447 Of Up of Columbia No NCL Sever 1,780,447 1,780,447 No NCL - Sever 1,780,447 1,780,447 No NCL - Sever 1,780,447 1,780,447 Sever 0,04 - Sever 1,780,447 1,780,447 Sever 0,04 -		No	NCL											
AT&T-0 No NCL AT&T-T No NCL Centru/LINK No NCF Centru/LINK No NCF Charter/TWC/ No NCL Sepetium No NCL City of Columbia - 114,669 114,669 229,338 -229,338 City of Columbia - - 1,780,447 1,780,447 3,560,995 -3,560,995 - Water No NCL - - - - - - - -229,338 -229,338 -229,338 -229,338 -229,338 -229,338 - -229,338 - -229,338 - -229,338 - -229,338 - -229,338 - -229,338 - - - - - - - - - - - - - - - - - - - - - - - - - - - - - - - - - - - - -	(non enarcer)									220,680		220,680		-220,680
AT&T-0 No NCL AT&T-T No NCL Centru/LINK No NCF Centru/LINK No NCF Charter/TWC/ No NCL Sepetium No NCL City of Columbia - 114,669 114,669 229,338 -229,338 City of Columbia - - 1,780,447 1,780,447 3,560,995 -3,560,995 - Water No NCL - - - - - - - -229,338 -229,338 -229,338 -229,338 -229,338 -229,338 - -229,338 - -229,338 - -229,338 - -229,338 - -229,338 - -229,338 - - - - - - - - - - - - - - - - - - - - - - - - - - - - - - - - - - - - -														
AT&T-T No NCL CenturyLink No NCF Charet/TWC/ No NCL City of Columbia NCL 229,338 -229,338 Sewer 114,669 114,669 229,000 -259,000 City of Columbia Ves UAF 1780,447 1,780,447 3,560,895 -3,560,895 City of Columbia Ves UAF 1,780,447 1,780,447 3,560,895 -3,560,895 City of Columbia Ves UAF 1,780,447 1,780,447 3,560,895 -3,560,895 CenturyLink No NCL Ves Ves 0,47 -2,550,000 -2,550,000 -2,550,000 -2,550,000 -2,550,000 -2,550,000 -2,550,000 -2,550,000 -2,550,000 -2,550,000 -2,550,000 -2,550,000 -2,550,000 -2,550,000 -2,550,000 -2,550,000 -2,550,000 -2,550,000 -2,550,000 -2,550,000 -2,550,000 -2,550,000 -2,550,000 -2,550,000 -2,550,000 -2,550,000 -2,550,000														
CenturyLink No NCF Chriter/TWC/ Spectrum No NCL City of Columbia -Sewer 114,669 114,669 229,338 -229,338 City of Columbia -Sewer 114,669 114,669 229,338 -229,338 City of Columbia -Sewer No NG 3,560,895 -3,560,895 Live 43 // CenturyLink No NCL SEE - MCI No NCL - - SEE&G - Distribution Yes UAF 2,550,000 -2,550,000 SEE&G - Distribution Yes UAF 2,550,000 -2,550,000 SEE&G - Distribution Yes UAF 2,550,000 -2,550,000 SEE&G - Transmission Yes UAF - - SEE&G - Seif G - Son No No NCL - - Star Polito Rood Journal Columbia - Seif Polito Rood Journal Columbia - Water - 131,418 6,340,233 Star Polito Rood Journal Columbia - Water Yes NCL - 131,418 - Star Polito Rood Journal Columbia - Water Yes No - -														
Charter/TWC/ Spectrum No NCL City of Columbia - Sawer 114,669 114,669 229,338 -229,338 - Sawer 1,780,447 1,780,447 3,560,895 -3,560,895 - Water 1,780,447 1,780,447 1,780,447 3,560,895 -3,560,895 - Water 1,780,447 1,780,447 1,780,447 3,560,895 -3,560,895 - Water No NCL - - - - MCI No NCL - - - - -2,550,000 -2,550,000 -2,550,000 -2,550,000 -2,550,000 -2,550,000 -2,550,000 -2,550,000 -2,550,000 -2,550,000 -2,550,000 -2,550,000 -2,550,000 -2,550,000 -2,550,000 -2,550,000 -2,550,000 -2,550,000 -2,550,000 -2,550,000 -2,550,000 -2,550,000 -2,550,000 -2,550,000 -2,550,000 -2,550,000 -2,550,000 -2,550,000 -2,550,000 -2,550,000 -2,550,000 -2,550,000 -2,550,000 -2,550,000 <t< td=""><td></td><td></td><td></td><td></td><td></td><td></td><td></td><td></td><td></td><td></td><td></td><td></td><td></td><td></td></t<>														
City of Columbia - Sewer 114,669 114,669 229,338 -229,338 City of Columbia - Sewer 1/8 1/80,447 1,780,447 3,560,895 -3,560,895 City of Columbia - Water No NCL 3,560,895 -3,560,895 -3,560,895 Level 3/ CentryLink No NCL VE VE VE VE MCI No NCL 2,550,000 2,550,000 -2,550,000 Distribution Yes UAF 2,550,000 2,550,000 -2,550,000 SCE&G Gas No NCL VE VE VE VE SCE&G Gas No NCL VE VE Sepirit Sepi	Charter/ TWC/													
City of Columbia - Water Yes UAF 1,780,447 1,780,447 3,560,895 -3,560,895 Level J/ CenturyLink No NCL Sceace	City of Columbia									114,669	114,669	229,338		-229,338
Level 3/ CenturyLink No NCL MCI No NCL SCER G- Distribution Yes UAF 2,550,000 -2,550,000 SCER G- Distribution Yes UAF -2,550,000 -2,550,000 SCER G- Distribution Yes UAF - - SCER G- SCER G- Communications No NCL - - Spirit Communications No NCL - - - Store Polo Road Start - - - - - Store Polo Road Start - - - - - Store Polo Road Start - - - - - Store Polo Road Start - - - - - Ci Vad re	City of Columbia	Yes	UAF							1,780,447	1,780,447	3,560,895		-3,560,895
SCE&G - Distribution Yes UAF 2,550,000 -2,550,000 -2,550,000 SCE&G - Transmission Yes UAF Ves -2,550,000 -2,550,000 -2,550,000 Ves	Level 3/	No	NCL											
Distribution SCE&G - Transmission Yes UAF SCE&G Gas No NCL Spirit Communications No NCL Stebe Gas No NCL Stebe Gas No NCL Spirit Communications No NCL Stebe Gas No Stebe Gas Stebe Gas No NCL Stebe Gas No Stebe Gas Stebe Folder 131,418 131,418 AT&T-D Yes NCL City of Columbia -Water Yes UAF East Richland Stebe	MCI	No	NCL											
Transmission SCE&G Gas No NCL Spirit Communications No NCL Spirit Communications Spirit Communications <ths< td=""><td></td><td>Yes</td><td>UAF</td><td></td><td></td><td></td><td></td><td></td><td></td><td>2,550,000</td><td></td><td>2,550,000</td><td></td><td>-2,550,000</td></ths<>		Yes	UAF							2,550,000		2,550,000		-2,550,000
Spirit Communications No NCL 4,445,116 1,895,116 6,340,233 -6,340,233 4,445,116 1,895,116 6,340,233 -6,340,233 180 - POLO ROAD SIDEWALK (MALLET HILL ROAD TO ALPINE ROAD) Yes NCL City of Columbia - Water Yes UAF East Richland		Yes	UAF											
Communications 4,445,116 1,895,116 6,340,233 -6,340,233 4,445,116 1,895,116 6,340,233 Image: State		No	NCL											
4,445,116 1,895,116 6,340,233 -6,340,233 Image: Second Subset (Malter Hill ROAD TO ALPINE ROAD) Second Subset (Malter Hill ROAD TO ALPINE ROAD) % CE Place Holder 131,418 131,418 -131,418 AT&T-D Yes NCL -131,418 -131,418 City of Columbia Yes UAF - East Richland - - -			NCL											
% CE Place Holder 131,418 131,418 -131,418 AT&T-D Yes NCL - City of Columbia - Water Yes UAF East Richland										4,445,116	1,895,116	6,340,233		-6,340,233
% CE Place Holder 131,418 131,418 -131,418 AT&T-D Yes NCL - City of Columbia - Water Yes UAF East Richland		SIDEMAN	(MANIET											
AT&T-D Yes NCL City of Columbia - Water Yes UAF East Richland Verse Verse			UVIALLET H	ILL RUAD 10	ALPINE RO	עא				121 /12		131 //19		-131 /19
City of Columbia Yes UAF - Water East Richland			NCI							131,410		131,410		-131,410
East Richland	City of Columbia													
	East Richland													

	PRIOR	FORM	FORM	1/LETTER ST	ATUS	RELOCAT	TION STATUS		BASELINE C	OST ESTIMATE			FORECASE/A		VARIANO
	RIGHT	TYPE*	TO UTILITY	FINAL FORM UTILITY	FORM TO COUNTY	START	COMPLETE	DOT	COUNTY	UTILITY	TOTAL	DOT	COUNTY	COUNTY TOTAL	
Servce District		NCF													
ERCPSD)															
.evel 3/ CenturyLink	No	NCF													
Richland School District Two	No	UAF													
SCE&G -	Yes	UAF												8,556 8,556	8,556
Distribution		UAI											_	6,556 6,556	
CE&G Gas	No	NCL													
pirit Communications															
TWC/Spectrum Now Charter)	No	NCL													
									131,418		131,418			8,556 8,556	-122,862
282 - POLO ROAD	WIDENING														
% CE Place Holder									800,000		800,000				-800,000
AT&T-D	Yes	UAF													
Charter/ TWC/ Spectrum															
City of Columbia Water	Yes	UAF													
SCE&G - Distribution	Yes	UAF													
									800,000		800,000				-800,000
303 - SCREAMING				NTERCECTIC											
	EAGLE KOA	D AND PER		NIERSECTIC					115,903		115,903				-115,903
% CF Place Holder									115,505		115,505				115,505
% CE Place Holder	No	NCL													
AT&T-D SCE&G -	No	NCL													
AT&T-D SCE&G -	No	NCL							115,903		115,903				-115,903
AT&T-D SCE&G - Distribution		NCL							115,903		115,903				-115,903
AT&T-D SCE&G - Distribution 283 - SHOP ROAD	WIDENING	NCL							115,903		115,903				-115,903
AT&T-D SCE&G - Distribution	WIDENING	NCL							115,903		115,903 495,000				-115,903
AT&T-D SCE&G - Distribution 283 - SHOP ROAD % CE Place Holder	WIDENING														
AT&T-D SCE&G - Distribution 283 - SHOP ROAD % CE Place Holden AT&T-D AT&T-T	WIDENING	NCL													
AT&T-D SCE&G - Distribution 283 - SHOP ROAD % CE Place Holder AT&T-D AT&T-T CenturyLink Charter/ TWC/	WIDENING No	NCL													
AT&T-D SCE&G - Distribution 283 - SHOP ROAD % CE Place Holder AT&T-D AT&T-T CenturyLink Charter/ TWC/ Spectrum City of Columbia	WIDENING No	NCL							495,000	1,045,000					-495,000
AT&T-D SCE&G - Distribution 283 - SHOP ROAD % CE Place Holden AT&T-D AT&T-T CenturyLink Charter/ TWC/ Spectrum City of Columbia - Sewer City of Columbia	WIDENING No	NCL							495,000		495,000				
AT&T-D SCE&G - Distribution 283 - SHOP ROAD % CE Place Holder AT&T-D	WIDENING No No	NCL NCL NCL							495,000		495,000				-495,000
AT&T-D SCE&G - Distribution 283 - SHOP ROAD % CE Place Holder AT&T-D AT&T-T CenturyLink Charter/TWC/ Spectrum City of Columbia - Sewer City of Columbia - Sewer City of Columbia - Sewer City of Columbia - Service District (ERCPSD) Level 3/	WIDENING No No Yes	NCL NCL NCL UAF							495,000		495,000				-495,000
AT&T-D SCE&G - Distribution 283 - SHOP ROAD % CE Place Holden AT&T-D AT&T-T CenturyLink Charter/TWC/ Spectrum City of Columbia - Sewer City of Columbia - Sewer City of Columbia - Water East Richland County Public Service District	WIDENING No No Yes No	NCL NCL NCL UAF UAF							495,000		495,000				-495,000
AT&T-D SCE&G - Distribution 283 - SHOP ROAD % CE Place Holder AT&T-D AT&T-T CenturyLink Charter/ TWC/ Spectrum City of Columbia - Sewer City of Columbia - Sewer City of Columbia - Sever City of Co	WIDENING No No Yes No	NCL NCL UAF UAF NCL							495,000		495,000				-495,000

SCE&G - Transmission				
SCE&G Gas	No	NCL	515,650 1,749,000 2,264,650 -2,2	264,650
SCE&G Gas High Pressure	No	NCL		

MONTHLY PROGRESS REPORT

	PRIOR RIGHT	FORM TYPE*		M/LETTER ST			ION STATUS			OST ESTIMAT		FORECASE/ACTUAL COST	VARIANCE
			TO UTILITY	FINAL FORM UTILITY	FORM TO COUNTY	START	COMPLETE	DOT	COUNTY	UTILITY	TOTAL	DOT COUNTY COUNTY TOTAL	
pirit ommunications	No	NCL											
Iniversity of	No	NCL											
outh Carolina													
									7,833,400	8,076,750	15,910,150		-15,910,150
90 - SHOP ROAD	EXTENSIO	ON PHASE 1											
T&T-D	No	NCL		07/24/15		02/01/16	03/01/16						
AT&T-D	No	NCL		08/27/15	08/27/15	12/28/16	02/15/17						
City of Columbia Water	Yes	UAF				02/15/17	05/31/17		212,654	281,890	494,544		-494,544
evel 3/ CenturyLink GCE&G -	No	NCL	08/14/15			01/25/17	02/15/17		142 094	17 476	159 570		-159,570
Distribution	Yes	UAF	08/14/15	08/13/15		11/16/16	01/25/17		3,400	17,476	159,570 3,400		-159,570 -3,400
Transmission CE&G Gas	No	NCF		08/13/13					3,400		3,400		-3,400
	No	Nei							358,148	299,366	657,514		-657,514
24 - SHOP ROAD	EXTENSIC	N PHASE 2											
T&T-D													
enturyLink													
harter/ TWC/ pectrum													
ity of Columbia Sewer													
ity of Columbia Water													
SX Traffic Fiber													
ominion Carolina													
ransmission													
evel 3/ enturyLink 1CI													
ichland County tilities - Sewer												· · · · · · · · · · · · · · · · · · ·	
CE&G - istribution													
CE&G Gas													
CE&G Gas High ressure													
pirit ommunications													
89 - SIDEWALK PA	ACKAGE "S	6"											
CE&G - istribution	Yes	UAF							6,015		6,015		-6,015
									6,015		6,015		-6,015
8 - SOUTHEAST F	RICHLAND	NEIGHBORH	100D IMPRO	VEMENTS									
r&T-D	No	UAF NCL											
enturyLink	No												

NAME	PRIOR	FORM	FORM	//LETTER ST	ATUS	RELOCA	TION STATUS		BASELINE C	OST ESTIMATE		FORECASE/#		VARIAN
	RIGHT	TYPE*	TO UTILITY	FINAL FORM UTILITY	FORM TO COUNTY	START	COMPLETE	DOT	COUNTY	UTILITY	TOTAL	DOT COUNTY COU	NTY TOTAL	
City of Columbia Sewer		UAF		UNLIN					59,200	35,200	94,400			-94,400
City of Columbia Sewer		NCL												
City of Columbia Water	No	UAF							1,650	1,650	3,300			-3,300
evel 3/ CenturyLink	No	UAF												
almetto Net - pirit	No	UAF												
CE&G - Distribution	Yes	UAF	06/23/17						144,480	48,160	192,640			-192,640
SCE&G - Fransmission	No	UAF												
CE&G Gas	No	UAF												
pirit Communications														
									292,230	85,010	377,240		86,900 86,900	-290,340
284 - SPEARS CRE		H ROAD W	/IDENING											
6 CE Place Holder									2,400,000		2,400,000	3,225,000	3,225,000	825,00
T&T-D		UAF							,,			150,000	150,000	150,00
AT&T-D		-											,	
Charter/ TWC/ Spectrum														
City of Columbia - Traffic Signal														
City of Columbia Water														
airfield/Truvista														
Communications														
MCI														
NI America Palmetto Utilities	s)													
Richland School District Two														
SCE&G - Distribution														
SCE&G Gas														
ressure														
									2,400,000		2,400,000	3,375,000	3,375,000	975,00
87 - SUNSET SIDI	EWALK (EL	MHURST RC	OAD TO RIVER	DRIVE)										
CE Place Holder									114,965		114,965			-114,96
T&T-D	No	NCL								1,000	1,000			-1,00
ity of Columbia Sewer	No	NCL												
ity of Columbia Water	No	NCL								85,000	85,000			-85,00
CE&G - Vistribution	No	NCL								15,000	15,000			-15,00
CE&G Gas	No	NCL								25,000	25,000			-25,00
pirit Communications	No	NCL												
WC/Spectrum Now Charter)	No	NCL												
									114,965	126,000	240,965			-240,96

NAME	PRIOR	FORM	FOR	M/LETTER S	TATUS	RELOCA	TION STATUS		BASELINE C	OST ESTIMAT	E		FORECASE	ACTUAL CO	ST	VARIANCE
	RIGHT	TYPE*	TO UTILITY	FINAL FORM UTILITY	FORM TO COUNTY	START	COMPLETE	DOT	COUNTY	UTILITY	TOTAL	DOT	COUNTY	COUNTY	TOTAL	
144 - THREE RI	VERS GREEN	WAY EXTEN	ISION PH. 1												1	
% CE Place Hol	der								5,000		5,000					-5,000
City of Columb - Sewer	ia Yes	NCF														
City of Columb - Water	ia Yes	NCF														
Level 3/ CenturyLink	Yes	NCF														
Santee Cooper Transmission	- Yes	UAF														
SCE&G - Distribution																
SCE&G - Transmission	Yes	NCF														
									5.000		5.000					-5.000

CONSTRUCTION PROCUREMENT SUMMARY

PROJECT NAME	PROJECT TYPE	PROCUREMENT AD DATE	CONTRACTOR	ESTIMATE	NOTICE-TO- PROCEED DATE	CONSTRUCTION STATUS
¹ 2014 Dirt Road Paving Package "A"	Dirt Road	13-Mar-2014	-	-	-	No Award
¹ 2014 Dirt Road Paving Package "B"	Dirt Road	31-Mar-2014	Lane Construction	1,066,720.61	10-Jun-2014	Complete
¹ 2014 Dirt Road Paving Package "C"	Dirt Road	1-May-2014 E	agle Construction	1,079,265.46	27-Jun-2014	Complete
¹ 2014 Dirt Road Paving Package "D"	Dirt Road	19-Jun-2014	Lane Construction	760,547.74	13-Aug-2014	Complete
2014 Dirt Road Paving Package "E"	Dirt Road	2-Oct-2014	C.R. Jackson, Inc.	494,521.47	22-Jan-2015	Complete
2014 Resurfacing Package "A"	Resurfacing	23-Oct-2014	Sloan Construction Company	966,171.65	23-Feb-2015	Complete
2014 Resurfacing Package "B"	Resurfacing	23-Oct-2014	Sloan Construction Company	1,204,393.90	12-Mar-2015	Complete
2014 Resurfacing Package "C"	Resurfacing	18-Dec-2014	Carolina Bridge Company, Inc.	1,182,876.63	1-Jun-2015	Complete
Innovista - Greene Street Ph 1	Special	18-Dec-2014	LAD Corp.	13,014,182.98	11-May-2015	Complete
Broad River Road and Rushmore Road Intersection	Intersection	8-May-2015	C.R. Jackson, Inc.	879,200.00	28-Sep-2015	Complete
Clemson Road and Rhame Road/ North Springs Road	Intersection	8-May-2015	C.R. Jackson, Inc.	2,660,860.00	28-Sep-2015	Complete
Farrow Road and Pisgah Church Road Intersection	Intersection	8-May-2015	C.R. Jackson, Inc.	1,469,740.00	28-Sep-2015	Complete
Kennerly Road and Coogler Road/ Steeple Ridge Road	Intersection	8-May-2015	C.R. Jackson, Inc.	1,971,536.50	28-Sep-2015	Complete
North Springs Road and Risdon Way Intersection	Intersection	8-May-2015	C.R. Jackson, Inc.	1,370,700.00	28-Sep-2015	Complete
Summit Pkwy and Summit Ridge Dr Intersection	Intersection	8-May-2015	C.R. Jackson, Inc.	1,049,104.94	28-Sep-2015	Complete
Lincoln Tunnel Greenway	Greenway	31-Jul-2015	AOS Specialty Contractors, Inc.	1,177,129.96	23-Nov-2015	Complete
2015 Dirt Road Paving Package "F" (Jouster St.)	Dirt Road	21-Oct-2015	Armstrong Contractors, LLC	127,504.15	21-Mar-2016	Complete
2015 Sidewalk Package "S1"	Sidewalk	23-Oct-2015	Armstrong Contractors, LLC	98,548.72	29-Feb-2016	Complete

PROJECT NAME	PROJECT TYPE	PROCUREMENT AD DATE	CONTRACTOR	ESTIMATE	NOTICE-TO- PROCEED DATE	CONSTRUCTION STATUS
2015 Sidewalk Package "S2"	Sidewalk	18-Nov-2015	CBD Inc.	148,257.31	28-Apr-2016	Complete
2016 Resurfacing Package "D"	Resurfacing	18-Nov-2015	-	-	-	No Award
2015 Sidewalk Package "S4"	Sidewalk	15-Dec-2015	Orion Construction Co.	69,797.69	2-May-2016	Complete
2016 Resurfacing Package "E"	Resurfacing	22-Jan-2016	-	-	-	No Award
2016 Resurfacing Package "F"	Resurfacing	22-Jan-2016	-	-	-	No Award
2016 Resurfacing Package "G"	Resurfacing	1-Mar-2016	-	-	-	No Award
2016 Resurfacing Package "H"	Resurfacing	1-Mar-2016	Lane Construction	\$5,730,297.39	13-Oct-2016	Complete
² Riverbanks Zoo Transportation- Related Projects 1	Special	-	Rodgers Builders, Inc.	2,976,495.00	-	Complete
³ Hardscrabble Road Widening	Widening	-	Palmetto Corp. of Conway, Inc.	29,860,800.00	-	Underway
North Main Street Widening	Widening	3-Jun-2016	-	-	-	No Award
Sidewalk Package "S5"	Sidewalk	19-Jul-2016	Armstrong Contractors, LLC	104,789.76	16-Jan-2017	Complete
Shop Road Extension Phase 1	Special	20-Jul-2016	McClam and Associates	25,963,674.40	12-Feb-2017	Complete
Bluff Road Widening Phase 1	Widening	8-Aug-2016	Cherokee, Inc.	5,594,406.93	5-Dec-2016	Complete
Sidewalk Package "S3"	Sidewalk	15-Aug-2016	Orion Construction Co.	252,931.80	30-Jan-2017	Complete
North Main Street Widening (re- advertise)	Widening	26-Sep-2016	L-J Incorporated	36,772,698.57	9-Feb-2017	Underway
Three Rivers Greenway	Greenway	13-Jan-2017	AOS Specialty Contractors, Inc.	\$6,208,832.86	24-Jul-2017	Underway
Resurfacing Package "I"	Resurfacing	8-Feb-2017	LCI-Lineberger Construction,	855,329.74	31-Jul-2017	Complete
Resurfacing Package "J"	Resurfacing	8-Feb-2017	LCI-Lineberger Construction,	452,081.83	31-Jul-2017	Complete
Resurfacing Package "K"	Resurfacing	8-Feb-2017	LCI-Lineberger Construction,	460,472.72	31-Jul-2017	Complete
Resurfacing Package "L"	Resurfacing	8-Feb-2017	LCI-Lineberger Construction,	-	-	No Award
Resurfacing Package "M"	Resurfacing	15-Feb-2017	C.R. Jackson, Inc.	2,758,180.42	24-Jul-2017	Complete
Transportation Improvement Contract 1	Multi	5-May-2017	Palmetto Corp. of Conway, Inc.	5,762,753.75	28-Aug-2017	Complete
Sidewalk Package "S7"	Sidewalk	13-Oct-2017	AOS Specialty Contractors, Inc.	179,688.91	15-Jun-2018	Complete
Resurfacing Package "N"	Resurfacing	14-Nov-2017	-	-	-	No Award
Candlewood Neighborhood Improvements Ph. 2	Neighborhood	15-Dec-2017	AOS Specialty Contractors, Inc.	403,880.48	15-Jun-2018	Complete
Pedestrian Intersection Improvements Projects	Ped Improvement	11-Apr-2018	-	-	-	No Award
Sidewalk Package "S6"	Sidewalk	11-Apr-2018	Armstrong Contractors, LLC	605,926.70	1-Oct-2018	Underway
Dirt Road Package "H"	Dirt Road	18-Apr-2018	McClam and Associates	897,491.25	1-Oct-2018	Underway
Dirt Road Package "G"	Dirt Road	19-Apr-2018	McClam and Associates	723,696.15	1-Oct-2018	Underway

PROJECT NAME	PROJECT TYPE	PROCUREMENT AD DATE	CONTRACTOR	ESTIMATE	NOTICE-TO- PROCEED DATE	CONSTRUCTION STATUS
Sidewalk Package "S8"	Sidewalk	9-May-2018	Corley Construction	102,040.62	1-Oct-2018	Complete
Resurfacing Package "O"	Resurfacing	11-May-2018	C.R. Jackson, Inc.	1,161,605.36	5-Sep-2018	Complete
Resurfacing Package "P"	Resurfacing	4-Jun-2018	Palmetto Corp. of Conway, Inc.	3,477,238.39	19-Nov-2018	Complete
Sidewalk Package "S9"	Sidewalk	1-Aug-2018	Orion Construction Co.	201,405.00	18-Mar-2019	Complete
Pedestrian Intersection Improvements (re-advertise)	Ped Improvement	29-Aug-2018	AOS Specialty Contractors, Inc.	697,886.48	15-Feb-2019	Complete
Candlewood Neighborhood Improvements Ph. 3	Neighborhood	17-Oct-2018	Corley Construction	\$719,845.00	18-Mar-2019	Underway
Clemson Road Widening	Widening	5-Nov-2018	C.R. Jackson, Inc.	\$10,265,200.30	28-Jan-2019	Underway
Broad River Neighborhood Improvements	Neighborhood	12-Dec-2018	Cherokee, Inc.	858,063.50	6-May-2019	Underway
Dirt Road Package "I"	Dirt Road	19-Dec-2018	R&T Grading, Inc.	952,811.84	1-May-2019	Complete
Southeast Richland Neighborhood Improvements	Neighborhood	18-Jan-2019	McClam and Associates	3,660,326.82	6-May-2019	Underway
Dirt Road Package "J"	Dirt Road	5-Mar-2019	Cherokee, Inc.	829,941.57	12-Aug-2019	Complete
Sidewalk Package "S11" (Harrison Road and Polo Road)	Sidewalk	16-Apr-2019	-	-	-	No Award
Resurfacing Package "Q"	Resurfacing	24-May-2019	Palmetto Corp. of Conway, Inc.	4,294,813.87	pending	Complete
North Springs Road and Harrington Road Intersection	Intersection	12-Jun-2019	Palmetto Corp. of Conway, Inc.	960,931.00	pending	Complete
Greene Street Phase II	Special	7-Aug-2019	Crowder Construction Company	16,046,190.35	pending	Underway
Polo Road Sidewalk (Mallet Hill Road to Alpine Road)	Sidewalk	tentative	pending	3,000,000.00	pending	Underway
⁴ Harrison Road Sidewalk (Two Notch to Forest Drive)	Sidewalk	tentative	pending	2,000,000.00	pending	Underway
⁴ Garners Ferry Road and Harmon Road Intersection	Intersection	tentative	pending	700,000.00	pending	pending
⁴ Screaming Eagle Road and Percival	Intersection	tentative	pending	2,000,000.00	pending	pending
Road Intersection		tentative	Perror	_)000)000000	perioria	p
⁴ Clemson Road Sidewalk (Longtown	Sidewalk	tentative	pending	250,000.00	pending	pending
Road to Two Notch)						
⁴ Atlas Road Widening	Widening	tentative	pending	25,000,000.00	pending	pending
⁴ Blythewood Road Widening (Syrup Mill Road to I-77)	Widening	tentative	pending	8,000,000.00	pending	pending
^{4,5} Dirt Road Paving Package "K" (4 roads)	Dirt Road	tentative	pending	2,000,000.00	pending	pending
^{4,5} Resurfacing Package "R" (45 roads)	Resurfacing	tentative	pending	5,100,000.00	pending	pending
⁴ Decker/Woodfield Neighborhood ^{- Faraway}	Neighborhood	tentative	pending	400,000.00	pending	pending

Total Contract To-Date 250,033,788.47

1 | Project procured by Richland County.

2 | Project procured and managed by Riverbanks Zoo. Value in Contract Amount column is Richland Penny funding commitment to-date.

3 | Project procured and managed by South Carolina Department of Transportation (SCDOT). Value in Contract Amount column is Richland Penny funding commitment to-date.

4 | Projects prepared for advertisement prior to November 2019 have been included and shown as tentative awaiting County staff and/or County Council decision to advertise.

5 | The number of roads in this Package are tentative. Estimated cost pending final package determination.

A STATE OF THE STA

RICHLAND COUNTY TRANSPORTATION COPYRIGHT 2021