


INNOVISTA - GREENE ST. PHASE 2





FEBRUARY 2022

FEBRUARY 2022

TABLE OF CONTENTS

PROGRAM OVERVIEW	4
PROGRAM MANAGEMENT SUMMARY	4
PROGRAM FINANCIAL SUMMARY	6
WIDENINGS	7
ATLAS ROAD WIDENING	8
BLUFF ROAD PHASE 2 IMPROVEMENT	9
BLYTHEWOOD ROAD WIDENING (SYRUP MILL ROAD TO I-77)	10
BLYTHEWOOD ROAD AREA IMPROVEMENTS	11
BROAD RIVER ROAD WIDENING	12
HARDSCRABBLE ROAD WIDENING	13
LEESBURG ROAD WIDENING	14
LOWER RICHLAND BLVD. WIDENING	15
N. MAIN ST. WIDENING	16
PINEVIEW ROAD WIDENING	17
POLO ROAD WIDENING	18
SHOP ROAD WIDENING	19
SPEARS CREEK CHURCH ROAD WIDENING	20
INTERSECTIONS	21
BULL ST. AND ELMWOOD AVE. INTERSECTION	22
CLEMSON ROAD AND SPARKLEBERRY LANE INTERSECTION	23
GARNERS FERRY ROAD. AND HARMON ROAD INTERSECTION	24
NORTH SPRINGS ROAD AND HARRINGTON ROAD INTERSECTION	25
SCREAMING EAGLE ROAD AND PERCIVAL ROAD INTERSECTION	26
SPECIAL	27
SHOP ROAD EXTENSION PHASE 2	28
INNOVISTA – GREENE ST. PHASE 2	29
BROAD RIVER CORRIDOR NIP	30
CRANE CREEK NIP	31
DECKER\WOODFIELD NIP	32
SERN NIP	33
TRENHOLM ACRES\NEWCASTLE NIP	34
GREENWAYS	35
COLUMBIA MALL GREENWAY	36
CRANE CREEK GREENWAY	37
GILLS CREEK GREENWAY	38
POLO ROAD \WINDSOR LAKE GREENWAY	39
SMITH ROCKY BRANCH GREENWAY	40

MONTHLY PROGRESS REPORT

THREE RIVERS GREENWAY	40
SIDEWALKS	41
ALPINE ROAD SIDEWALK (TWO NOTCH ROAD TO PERCIVAL ROAD	42
PERCIVAL ROAD SIDEWALK (FOREST DRIVE TO DECKER BLVD)	43
SIDEWALK PACKAGE S-10 CLEMSON ROAD PH. 1 SIDEWALK	44
SIDEWALK PROGRAM	45
SUNSET DRIVE SIDEWALK (ELMHURST ROAD TO RIVER DRIVE)	47
BIKEWAYS	49
BIKEWAY PROGRAM – ROAD DIETS	50 51
BIKEWAY PROGRAM – RESTRIPING	52
BIKEWAY PROGRAM – SHARED USE PATHS	52
PEDESTRIAN IMPROVEMENT PROJECTS	55
DIRT ROADS	57
DIRT ROAD PAVING PACKAGE "K"	58
DIRT ROAD PAVING PACKAGE "L"	59
DIRT ROAD PAVING PACKAGE "M"	60
DIRT ROAD PAVING PROJECTS YEARS 1 & 2	61
DIRT ROAD PAVING PROJECTS YEARS 3 & 4	62
RESURFACING	63
RESURFACING PACKAGE "R"	64
RESURFACING PACKAGE "S"	66
RESURFACING PACKAGE "T"	67
COMPLETED PROJECTS	69
RIGHT-OF-WAY ACQUISITION SUMMARY	88
UTILITY SUMMARY (active projects)	92
CONSTRUCTION PROCUREMENT SUMMARY	102

PROGRAM OVERVIEW

MILESTONES	DATE
Referendum approving sales tax approved by voters	6-Nov-12
Transportation Penny Advisory Committee (TPAC) appointed by Council	9-Apr-13
Sales tax collections begin	1-May-13
Cooperative Intergovernmental Agreement (IGA) between County and SCDOT approved	7-Feb-14
Program Development Team Notice of Intent to Award issued	2-Jul-14
Richland Penny Office established	11-Aug-14
Project rankings approved by Council	7-Oct-14
Program Development Team full contract approved	3-Nov-14
2015 CTIP approved by County Council	9-Dec-14
Dirt road paving LNTP	23-Dec-14
"State of the Penny" for CY 2014 address by TPAC presented to public	26-Jan-15
Five On-Call Engineering Teams (OETs) under contract	2-Mar-15
Contract and service agreement process and procedure for OETs approved by Council	21-Apr-15
Richland Penny Program releases 2015 Annual Report	27-Jan-16
2016 CTIP approved by County Council	15-Mar-16
Richland County Council votes to transition program in-house	5-Mar-19
Program Development Team's joint venture contract ends	3-Nov-19
Greenway Re-alignment Ordinance Passed by Council, 056-19HR	7-Jan-20
Penny Project De-scope Plan Approved by Council	5-May-2020

PROGRAM MANAGEMENT SUMMARY

Program Planning and Project Development:

On March 5, 2019, Richland County Council voted to permit staff to begin the implementation of its transition of the Penny Program in-house. The Program Development Team's Joint Venture contract ended Nov. 3, 2019. Effective Nov. 4, 2019, Richland County Transportation staff has assumed full management of the program. This includes individual project management, Right-Of-Way (ROW), Utility Coordination and coordinating with stakeholders to ensure an inclusive approach to the planning and development of Richland Penny projects. These stakeholders include community leaders, other government entities, and special-interest groups and organizations. The team is currently coordinating on active projects with the following: Central Midlands Transit (COMET), the River Alliance, the University of South Carolina, the Gills Creek Watershed Association, the City of Columbia, Sustainable Midland, Town of Blythewood, and the South Carolina Department of Transportation (SCDOT).

Pre-Construction:

Design continues on the following projects:

- Widenings: Blythewood Area Improvements, Blythewood Widening, Atlas Rd, Polo Rd, Spears Creek Church Rd, Shop Rd, Bluff Rd, Pineview Rd, Broad River Rd, Lower Richland Blvd.
- Intersections: Bull\Elmwood, , Screaming Eagle\Percival
- Neighborhood Improvements: Crane Creek, Decker Blvd\Woodfield Park, Trenholm\Newcastle
- Special: None
- Greenways: Gills Creek, Crane Creek, Rocky Branch
- Sidewalks: Alpine Road, Sunset Drive, Percival Road
- Dirt Roads: Year 1-2 roads and Year 3-4 roads
- Resurfacing: Packages S and T

Right-of-Way:

The Department now has a ROW Manager lined up to assist with our projects through the staff augmentation contract.

- Blythewood Road Widening three ROWs still to be obtained.
- Atlas Road Widening ROW from several parcels is still needed and will most likely proceed to condemnation; however, a condemnation action has been filed for these parcels which enables the project to go ahead and move to construction.

Procurement:

1. The Garners Ferry\Harmon Intersection Project was advertised on January 26th, and bids are due on February 28th.

Construction:

Construction continues on the following projects:

- 1. Three Rivers Greenway
- 2. North Main Street Widening
- 3. Hardscrabble Road Widening
- 4. Innovista Greene St. Ph. II
- 5. Dirt Road Package K
- 6. Dirt Road Package L
- 7. Dirt Road Package M Construction to begin mid-March
- 8. Resurfacing Package R

Financial Management:

A bonding model was received from the County financial advisors in July 2019. Based on the data provided, the PDT finalized the draft 2019 CTIP and quarterly financial cost estimates, cash flow plans and expenditure summaries and submitted to the County in August 2019.


A partial payback bonding model was developed between County Staff and the County financial advisors in the Fall of 2019. The partial payback option was approved by County Council and a Bond Anticipation Note (BAN) was sold by the County in the amount of \$125,000,000 in February 2020. \$55,250,000 of the BAN was used to pay back the previous BAN and interest. The remaining money is available for program costs.

FEBRUARY 2022

PROGRAM FINANCIAL SUMMARY

REVENUES	PREVIOUS PERIOD	CURRENT PERIOD	TO DATE
Sales Tax Collections	\$501,075,656.02	\$0.00	\$501,075,656.02
Other Sources	\$6,079,458.03	\$18,615.85	\$6,098,073.88
Interest earned	\$4,670.963.28	\$0.00	\$4,670,963.28
Total Revenue	\$511,826,077.33	\$18,615.85	\$511,844,693.18

EXPENSES	PREVIOUS PERIOD	CURRENT PERIOD	TO DATE
CMRTA (COMET)	\$152,280,798.04	\$5,994,406.68	\$158,275,204.72
Mitigation Bank	\$16,254,346.02	\$0.00	\$16,254,346.42
County Transportation	\$7,244,348.09	\$81,949.04	\$7,326,297.13
Planning and Delivery	\$24,644,922.79	\$44,193.53	\$24,689,116.32
Design	\$55,188,570.17	\$132,218.27	\$55,320,788.44
Right-Of-Way	\$10,721,930.11	\$0.00	\$10,721,930.11
Utilities	\$22,219,554.85	\$0.00	\$22,219,554.85
Construction	\$189,945,941.27	\$422,715.71	\$190,368,656.98
Total Expenses	\$478,500,411.74	\$6,675,483.23	\$485,175,894.97



ATLAS ROAD WIDENING

Project 271 | Districts 10, 11

SCOPE

The revised descope recommends a widening Atlas Road from 2 lanes to 5 lanes between Shop Road and Garners Ferry Road and to include pedestrian improvements only between Bluff Road and Shop Road.



SCDOT PIN: P029310 Project Length: 2.80 mi

District: 10,11 **PM:** Jeff McNesby

Design: Cox & Dinkins, Inc.

SCHEDULE

ACTIVITY NAME	BASELINE START	FORECAST/ ACTUAL START	BASELINE FINISH	FORECAST/ ACTUAL FINISH
Design	12-Jan-2015	12-Jan-2015	27Apr-2017	10-May-2019
Right of Way	01-Aug-2016	09-Sept-2016	28-Apr-2017	07-May-2019
Utilities	01-Aug-2016	09-Sept-2016	09-Sept-2018	30-Oct-2020
Construction	03-Oct-2017	01-Sept-2022	30-Mar-2020	01-Sept-2025

COST STATUS

PHASE	*2021 Q2 ESTIMATE	EXPENDED TO DATE
Personnel	\$1,100,000.00	\$1,012,130.41
Professional Srvs	\$2,301,635.53	\$2,159,641.57
Right of Way	\$3,500,000.00	\$3,307,665.22
Construction	\$29,398,364.47	\$1,697,676.24

PUBLIC STATUS – Design is 99% complete. Transportation finalizing resubmittal per SCDOT review comments.

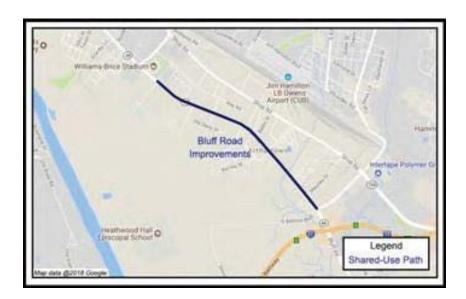
Activities since last period: Transportation coordination with CSX/STV to ensure that Transportation develops a service order modification that allows our consultant to meet the railroads design requirements **Activities for next period**: Transportation to finalize service order modification per CSX standards and requirements

272 BLUFF ROAD PHASE 2 IMPROVEMENT

Project 272 | Districts 10

SCOPE

The proposed descope for this project includes installing a traffic signal at Bluff\Bluff Industrial, perform intersection improvements as needed, and then resurface the road.



SCDOT PIN: P028861 Project Length: 2.00 mi

District: 10,11 PM: Kim Toney

Design: Parrish & Partners, LLC

SCHEDULE

ACTIVITY NAME	BASELINE START	FORECAST/ ACTUAL START	BASELINE FINISH	FORECAST/ ACTUAL FINISH
Design				
Right of Way				
Utilities				
Construction				

COST STATUS

PHASE	*2021 Q2 ESTIMATE	EXPENDED TO DATE
Personnel	\$250,000.00	\$185,355.52
Professional Srvs	\$2,098,652.45	\$1,465,511.33
Right of Way	\$150,175.77	\$4,500.00
Construction	\$1,001,171.78	\$0

PUBLIC STATUS - Project design is underway; preliminary plans submitted for review

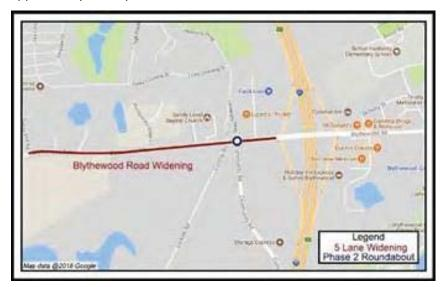
Activities since last period: OET addressing preliminary design plan comments and cost estimate revisions. Activities for next period: Project preliminary design plans approval based on revision to design scope. Issues and resolutions:

BLYTHEWOOD ROAD WIDENING (SYRUP MILL ROAD TO 1-77)

Project 273 | Districts 2

SCOPE

The proposed scope recommends a 5-lane (4 travel lanes with a center turn lane) improvement from I-77 west to Syrup Mill Road. Provisions for bicycle and pedestrian accommodation are proposed through construction of offset, shared-use paths. This project also includes a double-lane roundabout at the intersection of Community Road and Cobblestone. Leftover funds from Blythewood Area Improvements will be moved over to cover the shortage on this project once approved by County Council.



SCDOT PIN: P030152
Project Length: 0.80 mi

District: 2

PM: Michael Green

Design: Parrish & Partners, LLC

SCHEDULE

ACTIVITY NAME	BASELINE START	FORECAST/ ACTUAL START	BASELINE FINISH	FORECAST/ ACTUAL FINISH
Design	05-Jul-2016	05-Jul-2016	18-Mar-2019	07-Aug-2019
Right of Way	03-Aug-2018	22-Oct-2018	28-May-2019	29-Oct-2019
Utilities	03-Aug-2018	22-Oct-2018	10-Mar-2020	21-Jul-2020
Construction	10-Sep-2019	21-Jan-2020	13-Mar-2021	24-Jul-2021

COST STATUS

PHASE	*2021 Q2 ESTIMATE	EXPENDED TO DATE
Personnel	\$316,630.32	\$245,548.69
Professional Srvs	\$969,419.36	\$836,614.63
Right of Way	\$1,128,490.39	\$758,161.14
Construction	\$13,208,127.44	\$643,516.14

PUBLIC STATUS – Design is 100% complete and ROW Acquisition is 95% complete. Right of way negotiations are ongoing for the remaining properties. A service order modification for bidding and construction phase services is now being processed.

Activities since last period: Right of way negotiations for the remaining properties. Richland County has reached out to the Town of Winnsboro engineer regarding their waterline conflict. The Town of Winnsboro has agreed to pay for the design of the waterline and RCT has agreed to pay for the construction. The OET submitted the wetland application to the County MS4 team review.

Activities for next period: Continue negotiations on the ROW for remaining properties. Discuss fund transfer from Blythewood Area Improvement to this project.

Issues and resolutions: All acquisitions have been completed, pending four (4) parcels that are under negotiation. Town of Blythewood Council approved a resolution to give the County flexibility to transfer fund from other Blythewood projects to this one. Waterline conflict with the Town of Winnsboro.

BLYTHEWOOD ROAD AREA IMPROVEMENTS

Project 274 | Districts 2

SCOPE

The proposed scope recommends roadway improvements in the Blythewood Road area specific to a prioritized listing as provided by the Town of Blythewood.

- Priority #1- Widen and improve McNulty Street from Main Street to Blythewood Road;
- Priority #2- Widen, extend and improve Creech Road from Blythewood Road to Main Street;
- Priority #3- Widen and improve Blythewood Road from I-77 to Main Street;
- Priority #4- Widen and improve Blythewood Road from Syrup Mill to Fulmer Road.



SCDOT PIN: P038205
Project Length: 2.00 mi

District: 2

PM: Rasheed Muwwakkil, Sr. Design: Parrish & Partners, LLC

SCHEDULE

ACTIVITY NAME	BASELINE START	FORECAST/ ACTUAL START	BASELINE FINISH	FORECAST/ ACTUAL FINISH
Design	21-Aug-2018	21-Aug-2018	27-Jun-2019	14-Jun-2019
Right of Way				
Utilities				

Construction COST STATUS

PHASE	*2020 Q4 ESTIMATE	EXPENDED TO DATE
Personnel	\$44,263.59	\$5,262.23
Professional Srvs	\$1,164,763.77	\$842,414.18
Right of Way	\$1,258,842.14	\$3,968.50
Construction	\$8,630,312.11	\$0

PUBLIC STATUS – Creech Rd: Preliminary plans 100%, ROW plans 99%, construction plans 90%.

McNulty St: Preliminary plans 100%, ROW plans 99%, construction plans 90%

Activities since last period: For McNulty Street, Parrish & Partners has completed the review and implementation of the comments received from a review of R/W plans by SCDOT. We will be submitting those plans to Richland County in late January. Documents for the NPDES permit will be uploaded to the county's eTRAKiT website for review within the next week. For Creech Rd, P&P has completed the review and implementation of the comments received from a review of R/W plans by SCDOT. Those Final R/W plans are scheduled to be submitted to the county by early February to begin R/W acquisition. The plans are currently in the final QA/QC of construction design stage and we anticipate submitting them along with the necessary encroachment permit documentation by late February. Documents for the NPDES permit will be uploaded to the county's eTRAKiT website for review within the next week.

Activities for next period: For McNulty Street, Completion of R/W plans for submittal to Richland County for review and acquisition of necessary right of way. Completion of construction plans for review by county will be submitted by late February. For Creech Road, Completion of Final R/W plans for submittal to Richland County for review and acquisition of necessary right of way. Completion of construction plans for the submittal of the encroachment permit will be ready by mid February.

BROAD RIVER ROAD WIDENING

Project 275 | Districts 1

SCOPE

The proposed scope recommends a 5-lane section (4 travel lanes and a center turn lane) between Royal Tower Drive and Dutch Fork Road. Bicycle and pedestrian accommodations shall include on-street bike lanes and sidewalks.



SCDOT PIN: P029344 Project Length: 2.50 mi

District: 1

PM: Jeff McNesby Design: CECS, Inc.

SCHEDULE

ACTIVITY NAME	BASELINE START	FORECAST/ ACTUAL START	BASELINE FINISH	FORECAST/ ACTUAL FINISH
Design	05-Jul-2016	05-Jul-2016	28-Jun-2021	28-Jun-2021
Right of Way	10-Jul-2020	10-Jul-2020	08-Jul-2022	08-Jul-2022
Utilities	10-Jul-2020	10-Jul-2020	15-Oct-2023	15-Oct-2023
Construction	16-Oct-2022	16-Oct-2022	15-Oct-2025	15-Oct-2025

COST STATUS

PHASE	*2021 Q2 ESTIMATE	EXPENDED TO DATE
Personnel	\$350,000.00	\$220,776.98
Professional Srvs	\$2,944,071.99	\$1,411,021.93
Right of Way	\$5,220,601.75	\$0
Construction	\$21,579,771.33	\$0

PUBLIC STATUS – Based on Council's approval, this project will be descoped to widen the road to 3 lanes (2 driving lanes and a median) and also provide turning lanes at the intersections that are missing them at this time.

Activities since last period: Council approved descopes. **Activities for next period**: Reach out to OET to finalize design

HARDSCRABBLE ROAD WIDENING

Project 277 | Districts 2, 7, 8, 9

SCOPE

The proposed scope includes widening Hard Scrabble Road to four travel lanes and adding a center merge/turn lane. The project will extend from Farrow Road to Kelly Mill Road. Sidewalks, bicycle lanes, and intersection improvements are included. The Richland Penny Program is funding \$29.86 million towards this \$90 million construction contract. SCDOT/ COATS is funding the remaining costs. This project is being managed by the South Carolina Department of Transportation (SCDOT) and the Richland Penny Program is providing limited CEI services.



Project Length: 7.20 mi **District:** 2, 7, 8, 9

PM: SCDOT

Design: Palmetto Corp.

SCHEDULE

ACTIVITY NAME	BASELINE START	FORECAST/ ACTUAL START	BASELINE FINISH	FORECAST/ ACTUAL FINISH
Design				
Right of Way				
Utilities				
Construction				

COST STATUS

PHASE	*2020 Q4 ESTIMATE	EXPENDED TO DATE
Personnel	\$29,860,000.00	
Professional Srvs		\$94,489.00
Right of Way		
Construction		\$28,240,529.00

PUBLIC STATUS – The South Carolina Department of Transportation (SCDOT) is managing this project and it is currently 60% complete. Anticipated completion is September 2023.

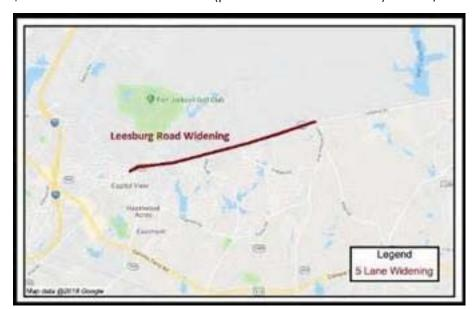
Activities since last period: Activities for next period: Issues and resolutions:

LEESBURG ROAD WIDENING

Project 278 | Districts 10, 11

SCOPE

This project is being managed by the South Carolina Department of Transportation (SCDOT). The proposed improvements consist of widening Leesburg Road from a two-lane section to a five- lane section from Fairmont Road to Lower Richland Boulevard and to include sidewalks along a portion of the project. The proposed project includes two travel lanes in each direction, a two-way left turn lane, a bridge replacement over Mill Creek, intersection realignments, sidewalks, widened outside lanes, and curb and gutters. The Richland Transportation Program is funding \$4 million towards this estimated \$49 million construction contract (per the current SCDOT STIP). SCDOT/COATS will fund all remaining costs.



Project Length: 3.70 mi

District: 10, 11 PM: SCDOT

COST STATUS

PHASE	*2020 Q4 ESTIMATE	EXPENDED TO DATE
Personnel	\$4,000,000.00	\$0
Professional Srvs		\$1,535,216.25
Right of Way		
Construction		\$5,980.66

PUBLIC STATUS – Project was awarded to Eagle Construction Company in December 2021. Construction has begun and anticipated to be complete in the fall of 2025.

Activities since last period: This project was awarded to Eagle Construction Company in December 2021. Work began at the beginning of February clearing trees around Fort Jackson.

Activities for next period:

LOWER RICHLAND BLVD. WIDENING

Project 279 | Districts 11

SCOPE

The proposed scope recommends a 5-lane section (4 travel lanes and a center turn lane) between Rabbit Run and Garners Ferry Road and will include bicycle and pedestrian accommodations.



SCDOT PIN: P038202 Project Length: 0.60 mi

District: 11

PM: Ali Eliadorani Design: Mead & Hunt

SCHEDULE

ACTIVITY NAME	BASELINE START	FORECAST/ ACTUAL START	BASELINE FINISH	FORECAST/ ACTUAL FINISH
Design	17-Sept-2018	17-Sept-2018	23-Jul-2019	
Right of Way				
Utilities				
Construction				

COST STATUS

PHASE	*2020 Q4 ESTIMATE	EXPENDED TO DATE
Personnel	\$47,713.61	\$16,282.60
Professional Srvs	\$1,122,239.83	\$347,875.31
Right of Way	\$291,860.00	\$0
Construction	\$3,538,186.56	\$0

PUBLIC STATUS – Based on Council's approval, this project will be descoped to perform intersection improvements by installing dedicated left-turn lanes at Garners Ferry and to install 5' sidewalks on both sides of the road from Rabbit Run to Garners Ferry.

Activities since last period: Service Order Modification #2 was approved by County Administrator. OET received Notice to Proceed.

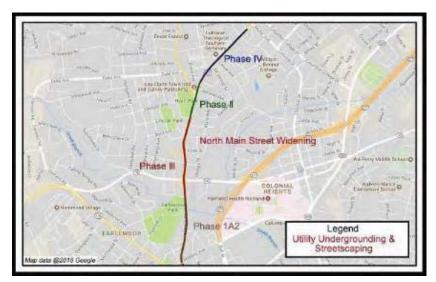
Activities for next period: Subsurface Utility Engineering & Survey Verification. **Issues and resolutions:**

N. MAIN ST. WIDENING

Project 280 | Districts 4

SCOPE

The proposed scope recommends improving the existing deteriorating roadway surface by repaving, improving roadway aesthetics by using imprinted and textured pavement stamping for designated crosswalks and landscape improvements where appropriate, improving night safety with street lighting, and improving pedestrian routes and crosswalks. Other proposed improvements include relocating overhead utilities to underground. In addition to \$35.4M in funding from the Richland Transportation Penny program (\$5.4M from Intersections), this project is also being funded with a \$16.7M Tiger Grant, a \$1.3M Federal Earmark and \$5.8M from the City of Columbia for water and sewer work.



Project Length: 1.70 mi

District: 4 **PM:** Kim Toney

Design: City of Columbia

Construction: L-J Construction, Inc.

SCHEDULE

ACTIVITY NAME	BASELINE START	FORECAST/ ACTUAL START	BASELINE FINISH	FORECAST/ ACTUAL FINISH
Construction				

COST STATUS

PHASE	*2021 Q2 ESTIMATE	EXPENDED TO DATE
Personnel	\$85,000.00	\$4,216,725.97
Professional Srvs	\$6,110,736.96	\$1,275,744.18
Right of Way	\$2,120,914.09	\$1,854,704.14
Construction	\$53,686,257.62	\$49,539,617.35

* Note: Additional funding for this project includes a \$16.7M Tiger Grant, a \$1.3M Earmark, \$5.8M from City of Columbia for water and sewer work, and \$5.4M from Richland Penny Intersections.

PUBLIC STATUS – Overall the project is 95% complete.

Activities since last period: Change order #6 pending approval. Completion of final inspection punch list items of North Main Street Phases II and III.

Activities for next period: Roadway improvements with removal of existing concrete pavement, milling of existing asphalt pavement and asphalt placement along North Main Street in Phases II between Monticello Road and Hyatt Avenue. Completion of Phases II and IV pending Change Order #06 approval. Completion of final inspection punch list items of North Main Street Phases II and III.

Issues and resolutions: Change Order #06 pending SCDOT and FHWA approval to include North Main Street @ Monticello Rd pavement repair and replace and time extension. R/W determination needed from SCDOT concerning SCDOT property in Phase 1A2. RFIs resolution needed. Phase 1A2 Tract #53 drainage issue at the Trestle Building. Asphalt and Concrete base pavement work from Monticello Avenue to Jackson and Fuller Avenues. TIGER Grant Agreement Addendum #2 pending. TIGER Grant funds expended. Federal Earmark funds are requested for reimbursement approximately 50% of the \$1.3M amount.

PINEVIEW ROAD WIDENING

Project 281 | Districts 10, 11

SCOPE

This project will consist of widening the existing roadway to three lanes between Shop Road (SC 768) and Garners Ferry Road (US 76/US 378). The addition of a two-way left turn lane along the length of the roadway with exclusive left turn lanes at certain locations.



SCDOT PIN: P029306 **Project Length:** 2.90 mi

District: 10, 11

PM: Rasheed Muwwakkil, Sr.

Design: TBD

SCHEDULE

1	ACTIVITY NAME	BASELINE START	FORECAST/ ACTUAL	BASELINE FINISH	FORECAST/ ACTUAL
			START		FINISH
De	sign				

COST STATUS

PHASE	*2020 Q4 ESTIMATE	EXPENDED TO DATE
Personnel	\$221,741.76	\$311,754.57
Professional Srvs	\$2,187,333.23	\$1,535,216.25
Right of Way	\$954,220.50	\$0
Construction	\$4,636,704.51	\$5,980.66

PUBLIC STATUS – The OET is currently working on the alignment for the conceptual road design.

Activities since last period:The County Administrator approved the Service Order Modification and the OET was issued the notice to proceed.

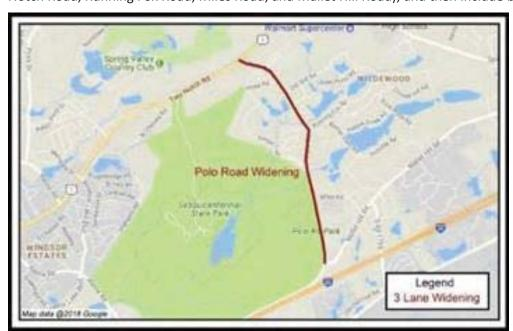
Activities for next period: The OET will continue working on the alignment for the conceptual road design. **Issues and resolutions**:

POLO ROAD WIDENING

Project 282 | Districts 8, 9, 10

SCOPE

The proposed scope recommends a three-lane (two lanes with center turn lane) widened roadway from Two Notch Road to Mallet Hill Road with bicycle and pedestrian accommodations. Based on Council's approval, the scope will be revised to only provide intersection improvements (turning lanes) at the locations of the four intersections (Polo Road with Two Notch Road, Running Fox Road, Miles Road, and Mallet Hill Road), and then include bikeways and 5' sidewalks.



SCDOT PIN: P038201 Project Length: 1.90 mi District: 8, 9, 10

PM: Allison Steele

Design: Cox & Dinkins, Inc.

SCHEDULE

ACTIVITY NAME	BASELINE START	FORECAST/ ACTUAL START	BASELINE FINISH	FORECAST/ ACTUAL FINISH	
Design		December 2020		August 2022	
Right of Way		January 2022		June 2022	
Utilities		January 2022		June 2022	
Construction	_	November 2022	_	November 2023	

COST STATUS

PHASE	*2020 Q4 ESTIMATE	EXPENDED TO DATE
Personnel	\$50,000.00	\$23,264.92
Professional Srvs	\$1,729,230.92	\$573,388.87
Right of Way	\$1,740,987.06	\$0
Construction	\$7,666,759.02	\$0

PUBLIC STATUS - Design is approximately 25% complete.OET plans to have the 30% plans complete and submitted to SCDOT by mid-April.

Activities since last period: OET has continued working on the 30% preliminary plans.

Activities for next period: Finalize the preliminary plans.

SHOP ROAD WIDENING

Project 283 | Districts 10

SCOPE

The proposed scope recommends a 5-lane (4 travel lanes with a center turn lane) widened roadway with offset, shared use paths along both sides of the road (for bicycle and pedestrian accommodations) on Shop Road from George Rogers Boulevard to Mauney Drive. Based on Council's approval, the scope will be revised to widen the road to a 3-lane (2 travel lanes and one median) and include the bike lanes and sidewalks.



SCDOT PIN: P028862 Project Length: 2.50 mi

District: 2

PM: Ali Eliadorani Design: Mead & Hunt

SCHEDULE

JCHEDOLL				
ACTIVITY NAME	BASELINE START	FORECAST/ ACTUAL START	BASELINE FINISH	FORECAST/ ACTUAL FINISH
Design	12-Jan-2015	12-Jan-2015	20-May-2020	07-Aug-2020
Right of Way	09-Jan-2019	11-Jan-2019	09-Apr-2021	08-Jun-2021
Utilities	09-Jan-2019	11-Jan-2019	28-Jun-2022	27-Aug-2022
Construction	02-Jul-2021	31-Aug-2021	03-Jul-2024	01-Sep-2024

COST STATUS

PHASE	*2020 Q4 ESTIMATE	EXPENDED TO DATE
Personnel	\$336,048.45	\$597,478.78
Professional Srvs	\$2,670,089.57	\$1,999,363.26
Right of Way	\$6,689,668.88	\$128,665.00
Construction	\$22,050,941.35	\$6.864.15

PUBLIC STATUS –Awaiting SCDOT personnel for a meeting on drainage issue at the intersection of Shop Rd and George Rogers Blvd. SCDOT provided Limited Right-of-Way Authorization on January 11, 2019 and Right-of-Way Acquisition services should begin once the drainage issue is resolved.

Activities since last period: OET submitted the drainage report on the existing drainage system that begins near the intersection with George Rogers Blvd and Rosewood Drive and ends at the box culverts that cross under S Assembly St as part of the Richland County project to widen Shop Road.

Activities for next period: Still waiting to receive comments and schedule a meeting with SCDOT and OET on the drainage study.

SPEARS CREEK CHURCH ROAD WIDENING

Project 284 | Districts 9, 10

SCOPE

The proposed descope is to widen the road to a 3-lane in order to provide a median from Two Notch Road to Jacobs Mill Pond Road.



SCDOT PIN: P031471
Project Length: 2.20 mi

District: 9, 10 **PM:** Allison Steele

Design: Holt Consulting, Inc.

SCHEDULE

ACTIVITY NAME	BASELINE START	FORECAST/ ACTUAL START	BASELINE FINISH	FORECAST/ ACTUAL FINISH
Design		January 2021		December 2023
Right of Way				
Utilities				
Construction			_	

COST STATUS

0001 01/1100		
PHASE	*2021 Q2 ESTIMATE	EXPENDED TO DATE
Personnel	\$150,000.00	\$73,397.33
Professional Srvs	\$2,744,372.79	\$1,058,920.86
Right of Way	\$3,375,000.00	\$0
Construction	\$19,555,500.00	\$0

PUBLIC STATUS —Preliminary plans have been completed.

Activities since last period: A preliminary utility coordination meeting was held January 12, 2022, and the OET has started gathering preliminary utility location data. OET is currently working on 30% ROW plans. **Activities for next period**: Waiting on 30% plan approval from SCDOT.

INTERSECTIONS

BULL ST. AND ELMWOOD AVE. INTERSECTION

Project 293 | Districts 4

SCOPE

The proposed scope recommends that Elmwood Avenue have an additional lane constructed on the south side of Elmwood Avenue beginning at Marion Street and ending at the Bull Street intersection to provide eight lanes and a raised concrete median. The existing southbound right- turn lane from Bull Street to Elmwood Avenue is proposed to be converted to a channelized free flow movement. Bull Street is proposed to be restriped to add an additional northbound through lane and remove the southbound dedicated right turn onto Calhoun Street. The leg of Elmwood Avenue that is used as the entrance to the old Department of Mental Health Facility will retain the existing lane configurations.



SCDOT PIN: P032047

District: 4

PM: Rasheed Muwwakkil, Sr.

Design: CECS, Inc.

SCHEDULE

SCHEDOLE				
ACTIVITY NAME	BASELINE START	FORECAST/ ACTUAL START	BASELINE FINISH	FORECAST/ ACTUAL FINISH
Design	18-Dec-2017	18-Dec-2017	15-Feb-2019	17-Oct-2019
Right of Way	19-Jul-2018	30-Aug-2018	15-Feb-2019	13-Dec-2019
Utilities	19-Jul-2018	30-Aug-2018	11-Oct-2019	30-May-2020
Construction	12-Aug-2019	31-Mar-2020	12-May-2020	30-Dec-2020

COST STATUS

PHASE	*2021 Q2 ESTIMATE	EXPENDED TO DATE
Personnel	\$76,060.75	\$67,696.08
Professional Srvs	\$703,814.37	\$477,144.47
Right of Way	\$185,885.00	\$211,733.59
Construction	\$3,141,378.46	\$142,258.95

PUBLIC STATUS - The County's utility coordinator is in the process of finalizing the utility plan with the other utility agencies. After the utility plan is completed, the County will complete the bid documents and prepare the project for advertisement.

Activities since last period: The County's utility coordinator is in the process of finalizing the utility plan with the other utility agencies. After this issue is completed, the project will be advertised.

Activities for next period: Advertise the project for construction.

CLEMSON ROAD AND SPARKLEBERRY LN. INTERSECTION

Project 295 | Districts 9, 10

SCOPE

The proposed scope recommends improvements to the Clemson Road and Sparkleberry Lane intersection to increase intersection capacity. The project limits along Clemson Road begin at the Corporate Park Drive/Frontage Road Intersection and end at Sparkleberry Crossing Road intersection and the limits along Sparkleberry Lane begin at Clemson Road and end at Mallet Hill Drive.



SCDOT PIN: P029311 District: 9, 10 PM: Allison Steele

Design: Cox & Dinkins, Inc.

SCHEDULE

ACTIVITY NAME	BASELINE START	FORECAST/	BASELINE FINISH	FORECAST/
		ACTUAL START		ACTUAL FINISH
Design		January 2022		June 2023
Right of Way		October 2022		June 2023
Utilities		October 2022		June 2023
Construction		September 2023		September 2024

COST STATUS

PHASE		*2020 Q4 ESTIMATE	EXPENDED TO DATE	
	Personnel	\$497,493.97	\$544,653.84	
	Professional Srvs	\$1,414,864.15	\$628,557.26	
	Right of Way	\$3,917,888.00	\$3,229,910.40	
	Construction	\$6,669,753.88	\$0	

PUBLIC STATUS – This project was placed on hold while staff was going through the descoping process in 2020. The descoping plan was approved by Council in May 2020 so the design will be picked back up in 2022.

Activities since last period:

Activities for next period: This project will start again in 2022.

GARNERS FERRY ROAD AND HARMON ROAD INTERSECTION

Project 297 | Districts 11

SCOPE

The proposed scope recommends that Garners Ferry Road be widened to provide a dedicated right turn lane onto Harmon Road. It is also proposed to provide widening along Harmon Road to provide turn lanes. No modifications to Horrell Hill Road are proposed with this project. A new traffic signal is to be installed with the proposed project.



SCDOT PIN: P030839

District: 11

PM: Allison Steele

Design: Cox & Dinkins, Inc.

SCHEDULE

ACTIVITY NAME	BASELINE START	FORECAST/ ACTUAL START	BASELINE FINISH	FORECAST/ ACTUAL FINISH
Design				

COST STATUS

PHASE	*2021 Q2 ESTIMATE	EXPENDED TO DATE
Personnel	\$50,000.00	\$34,871.58
Professional Srvs	\$450,000.00	\$211,462.70
Right of Way	\$69,663.00	\$69,663.00
Construction	\$1,287,033.98	\$64,695.22

PUBLIC STATUS — This project was advertised for construction in January 2022, bids were due February 28th. No bids were received for this solicitation.

Activities since last period: Project was re-advertised.

Activities for next period: Hold pre-bid on March 24th, receive bids on April 13th, and review bids to make a recommendation to award.

NORTH SPRINGS ROAD AND HARRINGTON ROAD INTERSECTION

Project 301 | Districts 8, 9

SCOPE

The proposed scope recommends that North Springs Road be widened to provide a left turn lane for both the northbound and southbound directions while providing additional widening along Harrington Road to increase turning storage.



SCDOT PIN: P030841

District: 8, 9 **PM:** Jeff McNesby

Design: Cox & Dinkins, Inc.

Construction: Palmetto Corp. of Conway

SCHEDULE

ACTIVITY NAME	BASELINE START	FORECAST/ ACTUAL START	BASELINE FINISH	FORECAST/ ACTUAL FINISH
Design	12-Jan-2017	12-Jan-2017	22-Jun-2018	11-Jan-2019
Right of Way	08-Dec-2017	09-Jul-2018	03-Aug-2018	15-Jan-2019
Utilities	06-Dec-2017	09-Jul-2018	08-Mar-2019	29-Jan-2020
Construction	07-Nov-2018	14-Oct-2019	07-Nov-2019	01-Oct-2020

COST STATUS

PHASE	*2020 Q4 ESTIMATE	EXPENDED TO DATE
Personnel	\$120,000.00	\$103,952.44
Professional Srvs	\$225,750.17	\$225,750.17
Right of Way	\$48,348.00	\$48,348.00
Construction	\$939,038.00	\$855,632.54

PUBLIC STATUS – Construction is now 100% complete.

Activities since last period: Punchlist items completed. Close-Out documents under development. As-Built assigned to Earthworks Group Engineering Consultants.

Activities for next period: Finalize As-Built Change Order. Direct contractor to complete work. **Issues and resolutions**:

SCREAMING EAGLE ROAD AND PERCIVAL ROAD INTERSECTION

Project 303 | Districts 9, 10

SCOPE

The proposed scope recommends realigning Screaming Eagle Road to bring the angle of the intersection closer to 90 degrees which will improve safety as well as widening Screaming Eagle Road to provide left and right turn lanes to improve capacity. Percival Road will also be widened to provide a left turn lane onto Screaming Eagle Road.



SCDOT PIN: P030840

District: 9, 10 **PM:** Michael Green

Design: Cox & Dinkins, Inc

SCHEDULE

ACTIVITY NAME	BASELINE START	FORECAST/ ACTUAL START	BASELINE FINISH	FORECAST/ ACTUAL FINISH
Design	12-Jan-2017	12-Jan-2017	22-Jun-2018	08-Mar-2019
Right of Way	08-Dec-2017	18-Apr-2018	03-Aug-2018	06-Feb-2019
Utilities	06-Dec-2017	18-Apr-2018	08-Mar-2019	11-May-2020
Construction	07-Nov-2018	11-Jan-2020	07-Nov-2019	10-Jan-2021

COST STATUS

PHASE	*2020 Q4 ESTIMATE	EXPENDED TO DATE
Personnel	\$64,284.54	\$63,812.88
Professional Srvs	\$307,217.50	\$226,136.19
Right of Way	\$22,525.00	\$22,525.00
Construction	\$1,205,972.96	\$106,488.39

PUBLIC STATUS – On July 20, 2021, Council approved to rescope this project to its original design. Signed Utility Agreement with Dominion Energy and AT&T to relocate their lines. Our OET is working on roadway design and bid documents.

Activities since last period:

Activities for next period: Reach out to OET to restart work on this project.

SPECIAL

SHOP ROAD EXTENSION PHASE 1 & 2

Project 324 | Districts 10, 11

SCOPE

The proposed descope includes proceeding with Alternate 4 from Shop Road Ext. Ph. 1 to Montgomery Ln. and then allow traffic to continue on Montgomery. Also, perform any needed intersection improvements along Montgomery\Old Hopkins, and add improve safety at existing railroad crossing.



SCDOT PIN: P038204

District: 10, 11 PM: Kim Toney Design: TBA

SCHEDULE

ACTIVITY NAME	BASELINE START	FORECAST/ ACTUAL START	BASELINE FINISH	FORECAST/ ACTUAL FINISH
Design				
Right of Way				
Utilities				
Construction				

COST STATUS

PHASE	*2021 Q2 ESTIMATE	EXPENDED TO DATE
Personnel	\$100,000.00	\$70,774.20
Professional Srvs	\$2,916,524.00	\$904,283.65
Right of Way	\$4,155,000.00	\$2,623.67
Construction	\$19,841,281.90	\$0

PUBLIC STATUS –

Activities since last period:

Activities for next period: Phase 2: Project preliminary design plans to begin.

INNOVISTA – GREENE ST. PHASE 2

Project 321 | Districts 5

SCOPE

This project consists of converting Greene Street from a 4-lane and 2-lane roadway to a 3-lane curb and gutter roadway with sidewalks and dedicated bike lanes from Huger Street to Gadsden Street. Additionally, this project includes a new bridge over the Norfolk Southern and CSX railroads to reconnect Greene Street. The project also includes permanently closing Devine Street between Pulaski Street and Gadsden Street and Gadsden Street behind the USC Greek Village at the Norfolk Southern crossings once the Greene Street roadway and bridge are open to traffic.



SCDOT PIN: P038231

District: 5

PM: Allison Steele
Design: HDR

Construction: Crowder

SCHEDULE

ACTIVITY NAME	BASELINE START	FORECAST/ ACTUAL START	BASELINE FINISH	FORECAST/ ACTUAL FINISH
Design	16-Feb-2015	16-Feb-2015	18-Nov-2016	15-May-2019
Right of Way	21-Apr-2016	14-Apr-2016	26-Oct-2016	23-Jul-2019
Utilities	21-Apr-2016	14-Apr-2017	16-Nov-2017	09-Jul-2020
Construction	22-Mar-2017	18-Nov-2019	11-Mar-2019	09-Mar-2022

COST STATUS

PHASE	*2021 Q2 ESTIMATE	EXPENDED TO DATE
Personnel	\$800,000.00	\$773,070.42
Professional Srvs	\$1,700,000.00	\$1,786,375.89
Right of Way	\$2,098,821.00	\$1,847,032.59
Construction	\$20,238,521.91	\$14,886,814.26

PUBLIC STATUS – Construction is approximately 85% complete.

Activities since last period: 95% of all landscaping and street lighting has been installed.

Activities for next period: Finalize all landscaping, street lighting, and paving. A preliminary walkthrough is scheduled for March 23rd. All punchlist items for the traffic signal at Huger\Greene have been addressed. Once the final asphalt lift and pavement markings have been installed on Greene St. this signal will be placed in flash mode to prepare for final activation.

Issues and resolutions: Shade Structure continues to be reviewed and finalized between contractor and HDR. Final stamped shop and erection plans are expected by March 25. Then the structure can be fabricated. The material for the structure has been ordered.

BROAD RIVER CORRIDOR NIP

Project 330 | Districts 2, 4, 5

SCOPE

The scope of the proposed neighborhood improvement project(s) will be determined in Phase 1 (concept phase) of this project. Project(s) and scope options will be selected directly from the approved Richland County Neighborhood Master Plan and refined based upon public and stakeholder input and available funding.



District: 2, 4, 5 **PM:** Michael Green

Design: Parrish & Partners, LLC

SCHEDULE

ACTIVITY NAME	BASELINE START	FORECAST/ ACTUAL START	BASELINE FINISH	FORECAST/ ACTUAL FINISH
Design		December 2021		July 2022
Right of Way				
Utilities				
Construction				

COST STATUS

PHASE	*2020 Q4 ESTIMATE	EXPENDED TO DATE
Personnel	\$17,659.29	\$214,353.66
Professional Srvs	\$2,000,000.00	\$1,411,021.93
Right of Way	\$5,600,000.00	\$0
Construction	\$14,200,397.71	\$0

PUBLIC STATUS – The Concept Report was completed on April 8, 2019 and approved by County Council on May 7, 2019. The plan proposes intersection improvements at Bush River Rd., St. Andrews Rd., and Greystone Blvd. SCDOT also currently has a proposed safety improvement project along this corridor, with improvements broken up into short, mid and long-term solutions. The County will add some of their solutions to our project since they do not currently have enough funding to complete all of them.

Activities since last period: Met with the OET to discuss a fee proposal for design. **Activities for next period**: A service order is being processed to cover the fee for design services. **Issues and resolutions**:

CRANE CREEK NIP

Project 328 | Districts 4, 7

SCOPE

The scope of this project was determined in Phase 1 (concept phase) and was selected directly from the approved Richland County Neighborhood Master Plan and refined based public and stakeholder input and available funding. The project will be further broken down into two phases. Phase 2 will include (1) new sidewalk and streetscape improvements along Blue Ridge Terrace, Heyward Brockington Road, and Crane Church Road; and (2) streetscape improvements along Monticello Road. Phase 3 will include new sidewalks along Dakota Drive, Seagull Lane, Roberson Street, and Lincolnshire North Drive.



Project Length: 11.14 mi

District: 4, 7

PM: Rasheed Muwwakkil, Sr. **Design:** Cox & Dinkins, Inc.

SCHEDULE

SCHEDOLL				
ACTIVITY NAME	BASELINE START	FORECAST/ ACTUAL START	BASELINE FINISH	FORECAST/ ACTUAL FINISH
Design	02-Jan-2018	22-Oct-2018	01-Jun-2018	06-Mar-2020
Right of Way	30-Oct-2019	01-Oct-2019	30-Jun-2020	20-Jul-2020
Utilities	30-Oct-2019	01-Oct-2019	11-Feb-2021	08-Mar-2021
Construction	13-Oct-2020	07-Nov-2020	13-Oct-2021	07-Nov-2021

Cost Status

PHASE	*2020 Q4 ESTIMATE	EXPENDED TO DATE
Personnel	\$84,886.07	\$41,319.99
Professional Srvs	\$1,645,297.88	\$942,208.54
Right of Way	\$71,500.00	\$0
Construction	\$4,735,315.94	\$0

PUBLIC STATUS – The OET provided comments and comparison for the 30% design for phase 2 SCDOT comments to the County for review. The comments are in response to the SCDOT last comments. Phase 2 design includes new sidewalks for along Blue Ridge Terrace, Heyward Brockington Road, and Crane Church Road. The contractor continues to work on the design for phase 3. Phase 3 design includes Dakota Drive, Seagull Lane, Roberson Street and Lincolnshire North Drive.

Activities since last period: For Dakota Drive, the survey is completed and thethe County provided the OET with direction for easement versus obtaining actual ROW prior to revising the plans. Secondly, for Seagull Lane, the survey control set and the research is almost complete on the individual tracts. The right-of-way data is almost completed. Survey fieldwork is complete and the drafting is almost complete. The design began, but direction is required on obtaining easements versus right of way. Thirdly, for Roberson Street, the survey control set, and research is almost complete on the individual tracts. The right-of-way data is almost complete. Lastly, for Lincolnshire North Drive, the fieldwork is completed. The preliminary plans were reviewed and the County returned the plans to the OET to address comments and proceed with the 90% plans.

Activities for next period: For Phase 2, the OET is working on a scope modification to revise Blue Ridge Terrace. The County provided direction as to what revisions are required for Crane Church Road and Heyward Brockington Road. The contractor will continue with the design for phase 3. The County provided comments to the OET on the preliminary plan set for Lincolnshire North Drive. The Contractor continues to work on the preliminary set for Dakota Drive, Roberson Street and Seagull Lane.

DECKER\WOODFIELD NIP

Project 326 | Districts 3, 8, 10

SCOPE

The scope of the proposed neighborhood improvement project was determined in Phase 1 (concept phase) of this project. The project scope was selected directly from the approved Richland County Neighborhood Master Plan and refined based on public and stakeholder input and available funding. The project will be further broken down into two phases. Phase 2 will include design and plan development for Brookfield Sidewalk, Faraway Sidewalk and the Chatsworth Pedestrian Connector. Phase 3 will include Decker Blvd Streetscape improvements including intersection improvements along Decker Blvd.



Project Length: 4.00 mi

District: 3, 8, 10 **PM:** Michael Green

Design: Holt Consulting, Inc.

SCHEDULE

ACTIVITY NAME	BASELINE START	FORECAST/ ACTUAL START	BASELINE FINISH	FORECAST/ ACTUAL FINISH
Design	21-Mar-2018	21-Mar-2018	26-Sept-2019	18-Apr-2020
Right of Way	09-Jul-2018	02-Apr-2019	10-Sept-2019	13-Aug-2020
Utilities	09-Jul-2018	02-Apr-2019	07-May-2020	08-Mar-2021
Construction	18-Jun-2019	24-Mar-2020	07-Jan-2021	01-Apr-2021

COST STATUS

PHASE	*2021 Q2 ESTIMATE	EXPENDED TO DATE
Personnel	\$178,103.35	\$98,113.73
Professional Srvs	\$1,028,296.80	\$733,575.92
Right of Way	\$970,020.00	\$8,520.00
Construction	\$5,824,007.25	\$237,602.89

PUBLIC STATUS – Faraway Dr Sidewalk is completed. Utility coordination and maintenance discussions are ongoing among County, SCDOT, and OET for Brookfield Sidewalk, and maintenance discussion is ongoing with Richland County Recreation Commission for Chatsworth Connector. A scope for Hunt Club sidewalk is under County review and discussion.

Activities since last period: Construction of Faraway Dr Sidewalk is completed. Awaiting SCDOT encroachment permit for Brookfield Sidewalk.

Activities for next period: Follow up with the SCDOT regarding encroachment permits for Brookfield Sidewalk. Follow up with RC School District 2 on the responsibility of Chatsworth Connector. Discuss options for Phase 3 of this project. Phase 3 construction plans are 90% complete; will submit them to SCDOT for approval.

Issues and resolutions: Phase 3 including Decker Blvd Streetscape and Decker Blvd Intersection Improvements. County Council directed that no landscaped medians be constructed. This will affect the sub-project selection within this project. Maintenance responsibility of Chadsworth Connector. Encroachment permit needed from the SCDOT.

SERN NIP

Project 318 | Districts 11

SCOPE

The Southeast Richland Neighborhood Master Plan includes three projects that are included in the Transportation Penny Program. The three projects are: (1) Multi-use path on Rabbit Run from Garners Park Road to Lower Richland Blvd; (2) Multi-use path on Lower Richland Blvd from Rabbit Run to the High School; (3) Garners Park Road: 2-lane road on new location from US 76/378 (Garners Ferry Road)/Garners Ferry Sports Complex to S-2089 (Rabbit Run), approximately 0.5 miles. A fourth project was included to correct an existing drainage problem with Rabbit Run.



SCDOT PIN: P029379

District: 11
PM: Kim Toney
Design: PDT

Construction: McClam and Associates

SCHEDULE

ACTIVITY NAME	BASELINE START	FORECAST/ ACTUAL START	BASELINE FINISH	FORECAST/ ACTUAL FINISH
Design	12-Jan-2015	12-Jan-2015	16-Nov-2016	17-Oct-2018
Right of Way	27-Apr-2016	06-Sept-2016	04-Nov-2016	03-Apr-2018
Utilities	17-Nov-2016	06-Sept-2016	08-Jul-2017	27-Oct-2019
Construction	08-Mar-2017	06-May-2019	07-Mar-2018	

COST STATUS

PHASE	*2020 Q4 ESTIMATE	EXPENDED TO DATE
Personnel	\$227,089.54	\$273,951.34
Professional Srvs	\$591,370.04	\$534,996.22
Right of Way	\$263,856.43	\$263,856.43
Construction	\$ 5,613,684.00	\$4,041,979.28

PUBLIC STATUS – Rabbit Run Connector Road Shared Use Path construction nearly complete. Lower Richland Blvd Shared Use Path construction is complete.

Activities since last period:

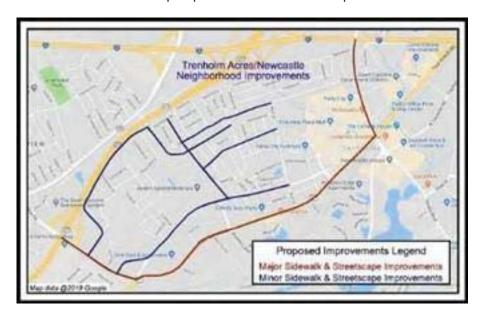
Activities for next period: Completion of Final As-Built plans. Placement of Right-of-Way markers. Final Closeout; retainage release and acceptance.

TRENHOLM ACRES\NEWCASTLE NIP

Project 329 | Districts 3

SCOPE

The scope of the proposed neighborhood improvement project(s) will be determined in Phase 1 (concept phase) of this project. Project(s) and scope options will be selected directly from the approved Richland County Neighborhood Master Plan and refined based upon public and stakeholder input and available funding.



Project Length: 8.83 mi

District: 3 **PM:** Kim Toney **Design**: TBD

NAME	DISTRICT(S)	STATUS
Claudia Drive Sidewalk (Humphrey Dr to Roof St)	3	Design
Humphrey Drive Sidewalk (Shakespeare Road to Parkingson Dr)	3	Design
Nancy Avenue Sidewalk (Humphrey Dr to Roof St)	3	Design
Shakespeare Road Sidewalk (Fontaine Road to Roof St)	3	Design
Sprott Street Sidewalk (Humphrey Dr to Hearn Dr)	3	Design
Warner Drive Sidewalk (Fontaine Road to Westmore Dr)	3	Design
Westmore Drive Sidewalk (Frontage Rd to Humphrey Dr)	3	Design

SCHEDULE

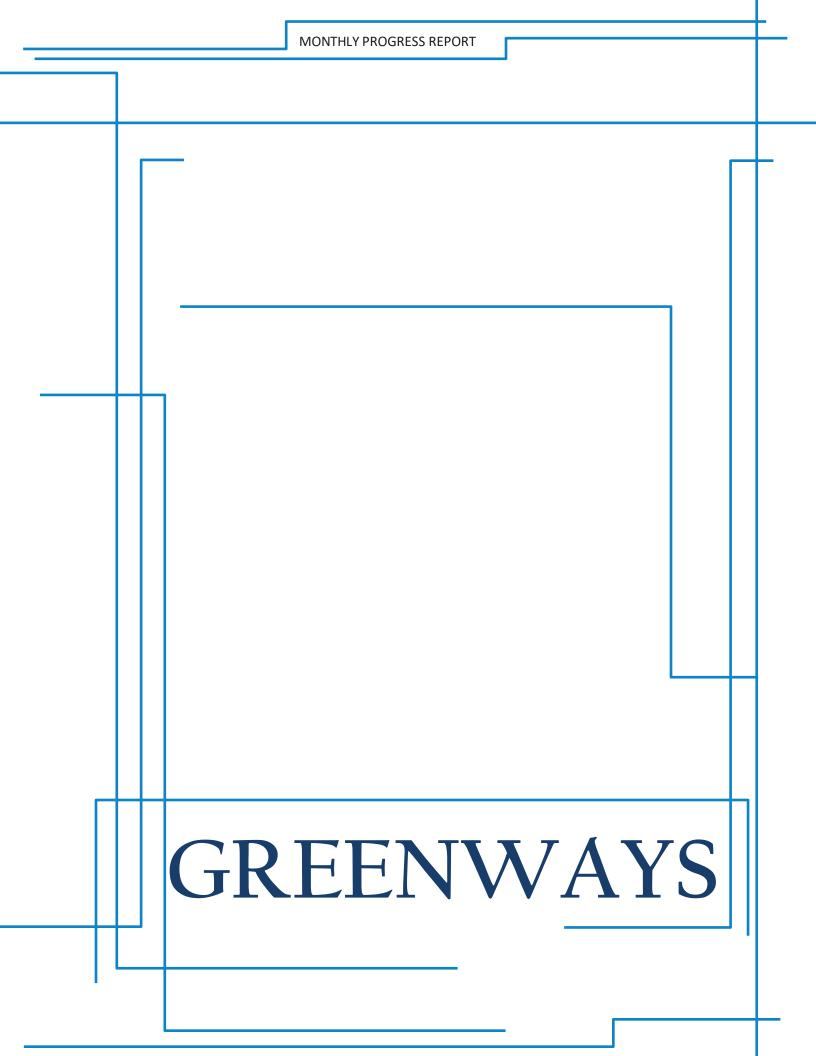
ACTIVITY NAME	BASELINE START	FORECAST/ ACTUAL START	BASELINE FINISH	FORECAST/ ACTUAL FINISH
Design	21-Aug-2018	21-Aug-2018	12-Jan-2019	

COST STATUS

PHASE	*2020 Q4 ESTIMATE	EXPENDED TO DATE
Personnel	\$71,541.37	\$2,028.77
Professional Srvs	\$2,424,509.39	\$119,062.35
Right of Way	\$3,375,000	\$0
Construction	\$19,555,500.00	\$0

PUBLIC STATUS – Project preliminary design plans are underway.

Activities since last period: Project preliminary plans submitted for review.
Activities for next period: Project preliminary design plans address preliminary review comments; OET to provide a project cost estimate.
Issues & Resolutions: Design issues concerning Claudia Drive beyond Hearn Street with steep grades and structures. R/W Acquisition may be acquired on Westmore - no decision has been made.

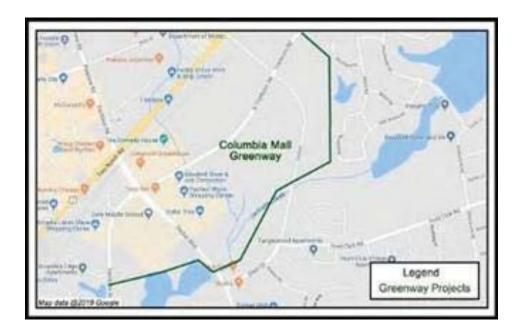


COLUMBIA MALL GREENWAY

Project 131 | Districts 3, 4

SCOPE

The proposed project is a greenway which bypasses the congested areas around Columbia Mall, beginning at Trenholm Road North of O'Neil Ct. to Trenholm Road South of Dent Middle School.



Project Length: 1.2 mi

District: 3, 4
PM: Allison Steele
Design: TBD

SCHEDULE

ACTIVITY NAME	BASELINE START	FORECAST/ ACTUAL START	BASELINE FINISH	FORECAST/ ACTUAL FINISH
Design		October 2021		
Right of Way				
Utilities				
Construction				

COST STATUS

PHASE	*2020 Q4 ESTIMATE	EXPENDED TO DATE
Personnel	\$50,000.00	\$2,021.15
Professional Srvs	\$100,000.00	\$0
Right of Way	\$25,000.00	\$0
Construction	\$520,591.76	\$0

PUBLIC STATUS – Staff has reached out to property owner (Kahn) upstream of the old Zorba's property to see if he will allow the greenway to be built on his property. He is considering granting a conservation easement to the County for this. The Planning Dept. is going to install a natural area on the old Zorba's which will tie nicely into this greenway.

Activities since last period: Waiting on property owner responses on the donation of a conservation easement behind the old Zorba's.

Activities for next period: Reach back out to this property owner.

Issues and resolutions: There may be an inability to obtain any ROW or easements to build this project.

CRANE CREEK GREENWAY

Project 133 | Districts 4

SCOPE

The scope of the proposed Greenway(s) will be determined in Phase 1 (concept phase) of this project and refined based on public and stakeholder input and available funding. Proposed project sections include: 1) Section A: Canal Riverwalk to Monticello Road; 2) Section B: Canal Riverwalk to Mountain Drive; 3) Section C: Canal Riverwalk to CIU campus. Council has approved changes to this greenway. Only Section B will be constructed and funding from Sections A and C will be transferred to this phase.



Project Length: 0.76 mi

District: 4

PM: Ali Eliadorani

Design: Cox & Dinkins, Inc.

SCHEDULE

SCHEDOLL				
ACTIVITY NAME	BASELINE START	FORECAST/ ACTUAL START	BASELINE FINISH	FORECAST/ ACTUAL FINISH
Design	30-Aug-2018	30-Aug-2018	31-Jan-2019	
Right of Way				
Utilities				

Construction COST STATUS

PHASE	*2021 Q2 ESTIMATE	EXPENDED TO DATE
Personnel	\$50,000.00	\$14,758.58
Professional Srvs	\$313,820.51	\$150,298.01
Right of Way	\$176,000.00	\$0
Construction	\$1,760,997.02	\$0

PUBLIC STATUS – The Concept Report was completed on February 15, 2019 and approved by County Council on April 2, 2019. County Council held a Greenway Work Session on July 23, 2019 regarding reallocation of funds within the Greenway Program. Council approved the Greenway Committee recommendations regarding reallocation of funds within the Greenway program. Richland County Transportation Department held an informational public meeting on March 11, 2020 to update the public on the proposed changes. Section B of this project will be moved forward and fund from Sections A and C will be reallocated to Section B.

Activities since last period: Held meeting with City of Columbia and their consultants as well as OET for the issues with railroad crossing. For now, the phase One of this project is from the headworks to near the railroad under bridge.

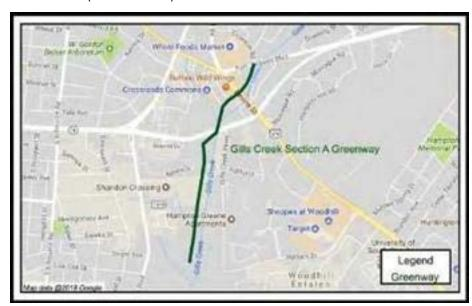
Activities for next period: To schedule a meeting with the Norfolk Southern and City of Columbia. **Issues and resolutions:** Norfolk Southern Railroad does not give permission for the greenway under their bridge.

GILLS CREEK GREENWAY

Project 136 | Districts 6

SCOPE

The scope of this project was identified in Phase 1 (concept phase) of this project, and was based on public and stakeholder input, impact studies, and costs. Phase 2 scope includes approximately two thousand five hundred (2,500) linear feet of a greenway and trail with boardwalks and supporting facilities that extend along Gills Creek from S-2205 (Beecliff Drive) to S-407 (Mikell Lane). Phase 3 scope includes approximately two thousand four hundred fifty (2,450) linear feet of a greenway and trail with boardwalks and supporting facilities that extend along Gills Creek from SC 760 (Fort Jackson Boulevard) to S-2205 (Beecliff Drive). Phase 4 includes approximately 2,600' of greenway and boardwalks from S-2205 (Beecliff Drive) down to Timberlane Drive.



Project Length: 1.0 mi

District: 6

PM: Jeff McNesby

Design: Holt Consulting Company, LLC

SCHEDULE

JCHEDOLL				
ACTIVITY NAME	BASELINE START	FORECAST/ ACTUAL START	BASELINE FINISH	FORECAST/ ACTUAL FINISH
Design	14-June-2018	14-June-2018	1-September-2021	1-September-2021
Right of Way	1-February-2021	1-February-2021	1-February-2022	1-August-2022
Utilities	1-February-2021	1-February-2021	1-January-2022	1-August-2022
Construction	1-September-2022	1-September-2022	1-August-2023	1-August-2023

COST STATUS

PHASE	*2020 Q4 ESTIMATE	EXPENDED TO DATE
Personnel	\$77,373.51	\$37,861.25
Professional Srvs	\$1,546,136.98	\$478,489.03
Right of Way	\$0	\$0
Construction	\$4,392,688.96	\$0

PUBLIC STATUS – Phase 2 design is 70% complete, and Phase 3 design is 70%.

Activities since last period: City of Columbia approved reducing pathway from 14' to 12'. Dropped previous plan to construction starting in north and heading south. Construction Cost Estimate confirmed limiting termini from Timberlane Dr to Bright Ave.

Activities for next period: Direct consultant to relaunch design.

POLO ROAD\WINDSOR LAKE GREENWAY

Project 140 | Districts 8

SCOPE

The scope of the proposed Greenway(s) will be a new 4,000 LF greenway from Windsor Lake Boulevard to the intersection of Alpine Road and Polo Road.



Project Length: 0.76 mi

District: 8

PM: Ali Eliadorani Design: TBD

SCHEDULE

ACTIVITY NAME	BASELINE START	FORECAST/ ACTUAL START	BASELINE FINISH	FORECAST/ ACTUAL FINISH
Design				
Right of Way				
Utilities				
Construction				

COST STATUS

PHASE	*2020 Q4 ESTIMATE	EXPENDED TO DATE
Personnel	\$4,596.64	\$0
Design	\$196,308.96	\$0
Right of Way	\$35,000.00	\$0
Construction	\$371,052.40	\$0

PUBLIC STATUS – Council held a Greenway Work Session on July 23, 2019 regarding reallocation of funds within the Greenway Program. Council has approved changes at all three readings. This project did not have changes to the scope; however, Council did approve to not proceed with the Dutchman Blvd. and the Old Leesburg Greenways so their funding will be added to this project.

Activities since last period: Greenway Information Meeting was held on March 11, 2020. This project is on-hold. Activities for next period: Assign the project to an OET. This project is on-hold. Issues and resolutions:

SMITH\ROCKY BRANCH GREENWAY

Project 143 | Districts 4

SCOPE

The scope of the proposed Greenway(s) will be determined in Phase 1 (concept phase) of this project and refined based on public and stakeholder input and available funding. Proposed project sections include: 1) Section A: Northern Three Rivers to Clement Road; 2) Section B: Clement Road to Colonial Drive; 3) Section C: Granby Park to Gervais Street. Council held a Greenway Work Session on July 23, 2019 regarding reallocation of funds within the Greenway Program. Council has approved changes at all three readings. Only Section C will be constructed and funding from Sections A and B will be transferred to this phase.



Project Length: 1.7 mi

District: 4

PM: Rasheed Muwwakkil, Sr. **Design:** Holt Consulting, Inc.

SCHEDULE

JCHEDOLL				
ACTIVITY NAME	BASELINE START	FORECAST/ ACTUAL START	BASELINE FINISH	FORECAST/ ACTUAL FINISH
Design	05-Sept-2018	05-Sept-2018	14-Mar-2019	14-Mar-2019
Right of Way		_	_	
Utilities				

Construction

COST STATUS		
PHASE	*2020 Q4 ESTIMATE	EXPENDED TO DATE
Personnel	\$33,031.85	\$10,047.77
Professional Srvs	\$630,844.57	\$366,926.32
Right of Way	\$320,000.00	\$0
Construction	\$1,815,997.15	\$0

PUBLIC STATUS – The County finally received permissions from Vulcan to collect the three boring samples in order to continue the design process.

Activities since last period: The County received permissions from Vulcan to collect the three boring samples in order to continue the design process. The OET scheduled a date with Vulcan and was able to obtain the three samples that are required in order to continue the design process. The OET sent the samples to the lab to begin the lab work.

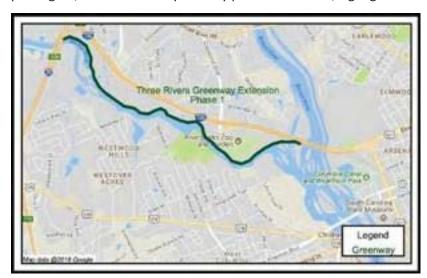
Activities for next period: The On-call Engineer Team (OET) will complete the Final Geotechnical Report by the end of March or the first week of April. The OET plans to update the County on when they will be able to complete the hydraulic report and the 30% Structural Boardwalk plans and the 30% foundation design.

THREE RIVERS GREENWAY

Project 144 | Districts 5

SCOPE

The proposed Three Rivers Greenway Extension Ph. 1 project incorporates an 8-foot-wide concrete trail that undulates from I-26 along the Saluda River, and continues past Riverbanks Zoo to the confluence of the Saluda and Broad Rivers. Features of the greenway will include boardwalks, a maintenance building, security lighting, renovated boat ramp, parking lot, environmentally friendly public restrooms, signage and information kiosks.



Project Length: 3.20 mi

District: 5 **PM:** Kim Toney

Design: Ken Simmons **Construction:** AOS Specialty

SCHEDULE

00				
ACTIVITY NAME	BASELINE START	FORECAST/ ACTUAL START	BASELINE FINISH	FORECAST/ ACTUAL FINISH
Design	12-Jan-2015	12-Jan-2015	05-Jan-2016	06-May-2016
Right of Way	12-Jul-2015	22-Apr-2016	07-Apr-2016	18-Oct-2016
Utilities	12-Jul-2015	06-May-2016	07-Aug-2016	22-Oct-2017
Construction	08-Apr-2016	24-Jul-2017	10-Apr-2019	30-Sept-2021

COST STATUS

PHASE	*2020 Q4 ESTIMATE	EXPENDED TO DATE
Personnel	\$746,120.11	\$586,229.02
Professional Srvs	\$120,000.00	\$109,327.76
Right of Way	\$192,040.00	\$89,355.00
Construction	\$6,864,887.89	\$6,979,058.93

PUBLIC STATUS – Final acceptance and approval of as-built survey and drawings.

Activities since last period: Completion of Three Rivers Greenway Phase 1 As-Built surveys and drawings. Three Rivers Greenway Phase 1B Boyd Island Connection resumed work on greenway connection to Boyd Island. The scope of work included a riprap/stone block base.

Activities for next period: Final walk-through of Boyd Island Connection

Issues and resolutions: Final walk-through of Boyd Island Connection

ALPINE ROAD SIDEWALK (TWO NOTCH ROAD TO PERCIVAL ROAD)

Project 146 | Districts 3, 8, 10

SCOPE

Scope includes resurfacing of Alpine Road from Two Notch Road to Percival Road and a sidewalk will be constructed on one side. Project includes SCDOT resurfacing funds.



Project Length: 2.4 mi District: 3, 8, 10 PM: Ali Eliadorani Design: Mead & Hunt

SCHEDULE

ACTIVITY NAME	BASELINE START	FORECAST/ ACTUAL START	BASELINE FINISH	FORECAST/ ACTUAL FINISH
Design	28-Jul-2015	28-Jul-2015	13-Feb-2019	17-May-2019
Right of Way	26-Jul-2018	30-Oct-2018	24-Jan-2019	10-Sept-2019
Utilities	26-Jul-2018	30-Oct-2018	11-Sept-2019	15-Jun-2020
Construction	11-Jul-2019	18-Mar-2020	11-Jan-2021	18-Sept-2021

COST STATUS

PI	HASE	*2020 Q4 ESTIMATE	EXPENDED TO DATE
Pe	ersonnel	\$100,000.00	\$60,606.64
Pı	rofessional Srvs	\$620,000.00	\$345,769.89
Ri	ight of Way	\$29,176.80	\$20,730.00
C	onstruction	\$4,604,864.33	\$180,006.68

^{*} Note: Funding includes \$803K in Federal Resurfacing funds and a \$180K Federal TAP Grant. Note: Referendum amount includes Sidewalk and Bikeway project funds.

PUBLIC STATUS – The County is in the process of putting the necessary documents together to prepare the project for advertisement. The final design has been approved, and signed\sealed plans have been received by the County.

Activities since last period: DBE LPA form sent to SCDOT for their review. In the coordination meeting with SCDOT, ATP for construction to be sent to the County. SCDOT sent their comments on the design. Utility relocation/coordination scope and fee were approved via Work Authorization. OET submitted Response to SCDOT comments. SCDOT provided comments from their review group.

Activities for next period: After receiving ATP for construction from SCDOT, MS4 issue should be resolved. OET to respond to SCDOT's comments. Receive SCDOT comments on final plan set.

Issues and resolutions: Complication on getting the ATP for construction from SCDOT. In September 2020, OET received "no further comments" on construction plans, however due to miscommunication, the construction plans were not sent to all divisions within SCDOT. In the coordination meeting with SCDOT on 10/14/2021, it was mentioned that an expedited review is required.

PERCIVAL ROAD SIDEWALK (FOREST DR TO DECKER BLVD)

Project 178 | Districts 6, 8, 10

SCOPE

Project consists of a 5 ft. wide concrete sidewalk on one side along Percival Road from Forest Drive to Decker Boulevard.



Project Length: 1.5 mi District: 6, 8, 10 PM: Jeff McNesby Design: Holt Consulting

SCHEDULE

ACTIVITY NAME	BASELINE START	FORECAST/ ACTUAL START	BASELINE FINISH	FORECAST/ ACTUAL FINISH
Design	20-Oct-2016	20-Oct-2016	04-Jan-2018	27-Mar-2020
Right of Way	07-Jun-2017	24-Oct-2019	22-Feb-2018	03-Dec-2019
Utilities	07-Jun-2017	24-Oct-2019	22-Aug-2018	16-Oct-2020
Construction	22-Jun-2018	14-Aug-2020	18-Dec-2018	02-Mar-2021

COST STATUS

PHASE	*2020 Q4 ESTIMATE	EXPENDED TO DATE
Personnel	\$40,960.87	\$156,935.17
Professional Srvs	\$500,000.00	\$364,592.89
Right of Way	\$7,140.00	\$1,350.00
Construction	\$2,076,995.18	\$0

Note: Funding for this project includes \$2.5M in CTC funds.

PUBLIC STATUS – Construction design plans at 70% completion.

Activities since last period: Consultant completed soil borings near Station 77+00.

Activities for next period: Geotechnical technical report to be submitted to Transportation.

SIDEWALK PACKAGE S-10 CLEMSON ROAD PH. 1 SIDEWALK

Project 769 | Districts 9, 10

SCOPE

Project scope includes the design and construction of 5-foot concrete sidewalks along the following road: Clemson Road Phase 1 (Frontage Road to Percival).



Project Length: 0.41 mi

District: 9, 10

PM: Rasheed Muwwakkil, Sr.

Design: PDT

SCHEDULE

ACTIVITY NAME	BASELINE START	FORECAST/ ACTUAL START	BASELINE FINISH	FORECAST/ ACTUAL FINISH
Design	14-Mar-2019	04-Jan-2020	17-Jul-2019	08-May-2020
Right of Way				
Utilities				

COST STATUS

Construction

PHASE	*2020 Q4 ESTIMATE	EXPENDED TO DATE
Personnel	\$50,000.00	\$43,085.38
Professional Srvs	\$36,593.20	\$0
Right of Way	\$2,859.18	\$0
Construction	\$396,234.31	\$311,864.54

PUBLIC STATUS - The contractor has substantially completed this project. The Contractor completed all of the Punchlist items, but the 70% permanent grassing has to be achieved before the project can be completely closed out.

Activities since last period: The contractor completed all punchlist items except for the 70% permanent grassing. **Activities for next period**: The County will close this project out after SCDOT signs off on the project.

SIDEWALK PROGRAM

Project 41

SCOPE

Scope includes the planning, design and construction of sidewalks in Richland County as identified in the 2012 Transportation Sales Tax Referendum.

10 Shandon St Sidewalk (Rosewood Dr to Heyward St) 5 Council deferred based on public input	#	PROJECT	DISTRICT	STATUS
Road) Percival Road Sidewalk (Forest Dr to Decker Blvd) 6 2021 Construction Polo Road Sidewalk (Mallet Hill Road to Alpine Road) 8, 9, 10 Under Construction Clemson Road Sidewalk (Two Notch Road to Percival Road) 9, 10 Under Construction Harrison Road Sidewalk (Two Notch Road to Forest Dr) 3 Project Complete Road) Atlas Road Sidewalk (Longtown Road to Two Notch 7, 8, 9 Project Complete Road) Atlas Road Sidewalk (Fountain Lake Way to Garners Ferry Road) Prospect Road Sidewalk (Wilmot Ave to Yale St) 5 Council deferred based on public input Shandon St Sidewalk (Rosewood Dr to Heyward St) 5 Council deferred based on public input Shandon St Sidewalk (Rosewood Dr to Beltline Blvd) 10 In Design. Construct with Widening. Broad River Road Sidewalk (Rosewood Dr to Beltline Blvd) 10 In Design. Construct with Widening. In Design. Construct with Widening. Lower Richland Sidewalk (Rabbit Run Road to Garners 11 In Design. Construct with Widening. Lower Richland Sidewalk (Rabbit Run Road to Garners 11 In Design. Construct with Widening. Perry Road) Lower Richland Sidewalk (Rabbit Run Road to Garners 11 In Design. Construct with Widening. Perry Road) Polo Road Sidewalk (Two Notch Road to Mallet Hill Road) 8, 9, 10 In Design. Construct with Widening. Magnolia St Sidewalk (Two Notch Road to Pinehurst Road) 3 Project Complete Noon Road Sidewalk (Two Notch Road to Farmview St) 3 Project Complete Noon Road Sidewalk (Malinda Road to Farmview St) 3 Project Complete Noon Road Sidewalk (Whaley St to Beltline Blvd) 5, 10 Dropped By Council Provent Magnolia St Sidewalk (Whaley St to Beltline Blvd) 2 Dropped By Council Provent Magnolia St Sidewalk (Whaley St to Beltline Blvd) 2 Dropped By Council Provent Magnolia St Sidewalk (Whaley St to Beltline Blvd) 3 Project Complete Road) 2 Dropped By Council Provent Magnolia St Sidewalk (Blossom St to Gervais St) 5 Dropped By Council	1	Alpine Road Sidewalk (Two Notch Road to Percival Road)	3, 8, 10	2021 Construction
4 Polo Road Sidewalk (Mallet Hill Road to Alpine Road) 8, 9, 10 Under Construction 5 Clemson Road Sidewalk (Two Notch Road to Percival Road) 9, 10 Under Construction 6 Harrison Road Sidewalk (Two Notch Road to Forest Dr) 3 Project Complete 7 Clemson Road Sidewalk (Longtown Road to Two Notch Road) 7, 8, 9 Project Complete 8 Atlas Road Sidewalk (Fountain Lake Way to Garners Ferry Road) 8 Atlas Road Sidewalk (Fountain Lake Way to Garners Ferry Road) 9 Prospect Road Sidewalk (Wilmot Ave to Yale St) 5 Council deferred based on public input 10 Shandon St Sidewalk (Rosewood Dr to Heyward St) 5 Council deferred based on public input 11 Shandon St Sidewalk (Rosewood Dr to Heyward St) 5 Council deferred based on public input 12 Bluff Road Sidewalk (Rosewood Dr to Beltline Blvd) 10 In Design. Construct with Widening. 13 Broad River Road Sidewalk (Royal Tower Road to Woodrow St) In Design. Construct with Widening. 14 Lower Richland Sidewalk (Rabbit Run Road to Garners 11 In Design. Construct with Widening. Ferry Road) 15 Polo Road Sidewalk (Two Notch Road to Mallet Hill Road) 8, 9, 10 In Design. Construct with Widening. 16 Sunset Dr Sidewalk (Elmhurst Road to River Dr) 4 2021 Construct with Widening. 17 Magnolia St Sidewalk (Two Notch Road to Pinehurst Road) 3 Project Complete 18 School House Road Sidewalk (Two Notch Road to Farmview St) 3 Project Complete 19 Koon Road Sidewalk (Malinda Road to Farmview St) 3 Project Complete 20 Assembly St Sidewalk (Malinda Road to Farmview St) 3 Project Complete 21 Broad River Road Sidewalk (Harbison Blvd to Bush River 2, 4, 5 Dropped By Council 22 Broad River/LMB Sidewalk (Wildcat Road to I-77) 6 Dropped By Council 23 Fort Jackson Blvd Sidewalk (Wildcat Road to I-77) 6 Dropped By Council	2		11	2021 Construction
5 Clemson Road Sidewalk (Two Notch Road to Percival Road) 9, 10 Under Construction 6 Harrison Road Sidewalk (Two Notch Road to Forest Dr) 3 Project Complete 7 Clemson Road Sidewalk (Longtown Road to Two Notch Road) 8 Atlas Road Sidewalk (Fountain Lake Way to Garners Ferry Road) 9 Prospect Road Sidewalk (Wilmot Ave to Yale St) 5 Council deferred based on public input 10 Shandon St Sidewalk (Rosewood Dr to Heyward St) 5 Council deferred based on public input 11 Shandon St Sidewalk (Rosewood Dr to Heyward St) 5 Council deferred based on public input 12 Bluff Road Sidewalk (Rosewood Dr to Beltline Blvd) 10 In Design. Construct with Widening. 13 Broad River Road Sidewalk (Royal Tower Road to Woodrow St) In Design. Construct with Widening. 14 Lower Richland Sidewalk (Rabbit Run Road to Garners Ferry Road) 15 Polo Road Sidewalk (Two Notch Road to Mallet Hill Road) 8, 9, 10 In Design. Construct with Widening. 16 Sunset Dr Sidewalk (Elmhurst Road to River Dr) 4 2021 Construct with Widening. 17 Magnolia St Sidewalk (Two Notch Road to Pinehurst Road) 3 Project Complete 18 School House Road Sidewalk (Two Notch Road to Ferrin St) 3 Project Complete 19 Koon Road Sidewalk (Malinda Road to Farmview St) 3 Project Complete 20 Assembly St Sidewalk (Malinda Road to Farmview St) 5, 10 Dropped By Council 21 Broad River Road Sidewalk (Harbison Blvd to Bush River Road) 2 Dropped By Council 22 Broad River/LMB Sidewalk (Wildcat Road to I-77) 6 Dropped By Council 24 Huger St Sidewalk (Blossom St to Gervais St) 5 Dropped By Council	3	Percival Road Sidewalk (Forest Dr to Decker Blvd)	6	2021 Construction
6 Harrison Road Sidewalk (Two Notch Road to Forest Dr) 7 Clemson Road Sidewalk (Longtown Road to Two Notch Road) 8 Atlas Road Sidewalk (Fountain Lake Way to Garners Ferry Road) 9 Prospect Road Sidewalk (Wilmot Ave to Yale St) 10 Shandon St Sidewalk (Rosewood Dr to Heyward St) 11 Shandon St Sidewalk (Wilmot Ave to Wheat St) 12 Bluff Road Sidewalk (Rosewood Dr to Beltline Blvd) 13 Broad River Road Sidewalk (Royal Tower Road to Woodrow St) 14 Lower Richland Sidewalk (Royal Tower Road to Garners Ferry Road) 15 Polo Road Sidewalk (Two Notch Road to Mallet Hill Road) 16 Sunset Dr Sidewalk (Elmhurst Road to River Dr) 17 Magnolia St Sidewalk (Two Notch Road to Friend Driver Road) 18 School House Road Sidewalk (Two Notch Road to Friend Driver Road) 19 Koon Road Sidewalk (Malled Road to Farmview St) 20 Assembly St Sidewalk (Walley St to Beltline Blvd) 21 Broad River Road Sidewalk (Malled Road to Farmview St) 22 Broad River Road Sidewalk (Harbison Blvd to Bush River Road) 23 Fort Jackson Blvd Sidewalk (Wildcat Road to I-77) 3 Dropped By Council 24 Huger St Sidewalk (Blossom St to Gervais St) 5 Dropped By Council	4	Polo Road Sidewalk (Mallet Hill Road to Alpine Road)	8, 9, 10	Under Construction
7 Clemson Road Sidewalk (Longtown Road to Two Notch Road) 8 Atlas Road Sidewalk (Fountain Lake Way to Garners Ferry Road) 9 Prospect Road Sidewalk (Wilmot Ave to Yale St) 10 Shandon St Sidewalk (Rosewood Dr to Heyward St) 11 Shandon St Sidewalk (Rosewood Dr to Heyward St) 12 Bluff Road Sidewalk (Rosewood Dr to Beltline Blvd) 13 Broad River Road Sidewalk (Royal Tower Road to Woodrow St) 14 Lower Richland Sidewalk (Rabbit Run Road to Garners Ferry Road) 15 Polo Road Sidewalk (Two Notch Road to Mallet Hill Road) 16 Sunset Dr Sidewalk (Elmhurst Road to River Dr) 17 Magnolia St Sidewalk (Two Notch Road to Pinehurst Road) 18 School House Road Sidewalk (Two Notch Road to Farmview St) 19 Koon Road Sidewalk (Malinda Road to Farmview St) 20 Assembly St Sidewalk (Whaley St to Beltline Blvd) 21 Broad River Road Sidewalk (Harbison Blvd to Bush River Road) 22 Broad River/LMB Sidewalk (Wildcat Road to I-77) 23 Dropped By Council 24 Huger St Sidewalk (Blossom St to Gervais St) 5 Council deferred based on public input 10 Construct with Widening 11 Construct with Widening Input 12 Council deferred based on public input 13 Dropped By Council 14 Lower Richland Sidewalk (Rosewood Dr to Beltline Blvd) 15 In Design. Construct with Widening. 16 Sunset Dr Sidewalk (Two Notch Road to Pinehurst Road) 3 Project Complete 18 School House Road Sidewalk (Two Notch Road to Ervin St) 3 Project Complete 20 Assembly St Sidewalk (Malinda Road to Farmview St) 3 Project Complete 20 Assembly St Sidewalk (Whaley St to Beltline Blvd) 5, 10 Dropped By Council 21 Broad River/LMB Sidewalk (Harbison Blvd to Bush River Road) 22 Broad River/LMB Sidewalk (Wildcat Road to I-77) 3 Dropped By Council 24 Huger St Sidewalk (Blossom St to Gervais St) 5 Dropped By Council	5	Clemson Road Sidewalk (Two Notch Road to Percival Road)	9, 10	Under Construction
Road) 8 Atlas Road Sidewalk (Fountain Lake Way to Garners Ferry Road) 9 Prospect Road Sidewalk (Wilmot Ave to Yale St) 10 Shandon St Sidewalk (Rosewood Dr to Heyward St) 11 Shandon St Sidewalk (Rosewood Dr to Heyward St) 12 Bluff Road Sidewalk (Rosewood Dr to Beltline Blvd) 13 Broad River Road Sidewalk (Royal Tower Road to Woodrow St) 14 Lower Richland Sidewalk (Rabbit Run Road to Garners Ferry Road) 15 Polo Road Sidewalk (Two Notch Road to Mallet Hill Road) 16 Sunset Dr Sidewalk (Elmhurst Road to River Dr) 17 Magnolia St Sidewalk (Two Notch Road to Pinehurst Road) 18 School House Road Sidewalk (Two Notch Road to Farmview St) 19 Koon Road Sidewalk (Malinda Road to Farmview St) 10 In Design. Construct with Widening. 11 In Design. Construct with Widening. 12 Polo Road Sidewalk (Two Notch Road to Mallet Hill Road) 13 Project Complete 14 2021 Construction 15 Magnolia St Sidewalk (Two Notch Road to Pinehurst Road) 16 Sunset Dr Sidewalk (Two Notch Road to Farmview St) 17 Magnolia St Sidewalk (Malinda Road to Farmview St) 18 School House Road Sidewalk (Two Notch Road to Bush River Road) 19 Koon Road Sidewalk (Malinda Road to Farmview St) 20 Assembly St Sidewalk (Whaley St to Beltline Blvd) 21 Broad River Road Sidewalk (Harbison Blvd to Bush River Road) 22 Broad River/LMB Sidewalk (I-26 to Harbison Blvd) 23 Fort Jackson Blvd Sidewalk (Wildcat Road to I-77) 24 Huger St Sidewalk (Blossom St to Gervais St) 5 Dropped By Council	6	Harrison Road Sidewalk (Two Notch Road to Forest Dr)	3	Project Complete
Road) 9 Prospect Road Sidewalk (Wilmot Ave to Yale St) 5 Council deferred based on public input 10 Shandon St Sidewalk (Rosewood Dr to Heyward St) 5 Council deferred based on public input 11 Shandon St Sidewalk (Wilmot Ave to Wheat St) 5 Council deferred based on public input 12 Bluff Road Sidewalk (Rosewood Dr to Beltline Blvd) 13 Broad River Road Sidewalk (Rosewood Dr to Beltline Blvd) 14 Lower Richland Sidewalk (Royal Tower Road to Woodrow St) 15 Polo Road Sidewalk (Rabbit Run Road to Garners Ferry Road) 16 Sunset Dr Sidewalk (Two Notch Road to Mallet Hill Road) 17 Magnolia St Sidewalk (Two Notch Road to Pinehurst Road) 18 School House Road Sidewalk (Two Notch Road to Frin St) 19 Koon Road Sidewalk (Malinda Road to Farmview St) 10 Dropped By Council 20 Assembly St Sidewalk (Malinda Road to Bush River Road) 21 Broad River Road Sidewalk (Harbison Blvd to Bush River Road) 22 Broad River/LMB Sidewalk (Wildcat Road to I-77) 6 Dropped By Council 24 Huger St Sidewalk (Blossom St to Gervais St) 5 Council deferred based on public input 10 In Design. Construct with Widening. 11 In Design. Construct with Widening. 12 Broad River Noad Sidewalk (Two Notch Road to Pinehurst Road) 3 Project Complete 3 Project Complete 2 A, 5 Dropped By Council 2 Broad River/LMB Sidewalk (Harbison Blvd) 2 Dropped By Council 2 Broad River/LMB Sidewalk (Wildcat Road to I-77) 6 Dropped By Council	7	· -	7, 8, 9	Project Complete
10 Shandon St Sidewalk (Rosewood Dr to Heyward St) 11 Shandon St Sidewalk (Wilmot Ave to Wheat St) 12 Bluff Road Sidewalk (Rosewood Dr to Beltline Blvd) 13 Broad River Road Sidewalk (Rosewood Dr to Beltline Blvd) 14 Lower Richland Sidewalk (Rabbit Run Road to Garners Ferry Road) 15 Polo Road Sidewalk (Two Notch Road to Mallet Hill Road) 16 Sunset Dr Sidewalk (Elmhurst Road to River Dr) 17 Magnolia St Sidewalk (Two Notch Road to Pinehurst Road) 18 School House Road Sidewalk (Two Notch Road to Ervin St) 19 Koon Road Sidewalk (Malinda Road to Farmview St) 20 Assembly St Sidewalk (Whaley St to Beltline Blvd) 21 Broad River Road Sidewalk (Harbison Blvd to Bush River Road) 22 Broad River/LMB Sidewalk (Wildcat Road to I-77) 24 Huger St Sidewalk (Blossom St to Gervais St) 5 Council deferred based on public input 10 Louncil deferred based on public input 11 In Design. Construct with Widening. 11 In Design. Construct with Widening. 12 Broad Sidewalk (Elmhurst Road to River Dr) 13	8	•	11	Construct with Widening
11 Shandon St Sidewalk (Wilmot Ave to Wheat St) 12 Bluff Road Sidewalk (Rosewood Dr to Beltline Blvd) 13 Broad River Road Sidewalk (Royal Tower Road to Woodrow St) 14 Lower Richland Sidewalk (Rabbit Run Road to Garners Ferry Road) 15 Polo Road Sidewalk (Two Notch Road to Mallet Hill Road) 16 Sunset Dr Sidewalk (Elmhurst Road to River Dr) 17 Magnolia St Sidewalk (Two Notch Road to Pinehurst Road) 18 School House Road Sidewalk (Two Notch Road to Ervin St) 19 Koon Road Sidewalk (Malinda Road to Farmview St) 20 Assembly St Sidewalk (Whaley St to Beltline Blvd) 21 Broad River Road Sidewalk (Harbison Blvd to Bush River Road) 22 Broad River/LMB Sidewalk (Wildcat Road to I-77) 24 Huger St Sidewalk (Blossom St to Gervais St) 5 Council deferred based on public input 10 In Design. Construct with Widening. 11 In Design. Construct with Widening. 12 Broad River Construct with Widening. 13 Project Complete 14 2021 Construction 15 Project Complete 16 School House Road Sidewalk (Two Notch Road to Ervin St) 17 Project Complete 18 School House Road Sidewalk (Malinda Road to Farmview St) 18 Project Complete 19 Koon Road Sidewalk (Malinda Road to Farmview St) 29 Propped By Council 20 Dropped By Council 21 Broad River/LMB Sidewalk (Harbison Blvd to Bush River Road) 20 Dropped By Council 21 Dropped By Council 22 Dropped By Council	9	Prospect Road Sidewalk (Wilmot Ave to Yale St)	5	Council deferred based on public input
12 Bluff Road Sidewalk (Rosewood Dr to Beltline Blvd) 13 Broad River Road Sidewalk (Royal Tower Road to Woodrow St) 14 Lower Richland Sidewalk (Rabbit Run Road to Garners Ferry Road) 15 Polo Road Sidewalk (Two Notch Road to Mallet Hill Road) 16 Sunset Dr Sidewalk (Elmhurst Road to River Dr) 17 Magnolia St Sidewalk (Two Notch Road to Pinehurst Road) 18 School House Road Sidewalk (Two Notch Road to Ervin St) 19 Koon Road Sidewalk (Malinda Road to Farmview St) 20 Assembly St Sidewalk (Whaley St to Beltline Blvd) 21 Broad River Road Sidewalk (Harbison Blvd to Bush River Road) 22 Broad River/LMB Sidewalk (Wildcat Road to I-77) 24 Huger St Sidewalk (Blossom St to Gervais St) 5 Dropped By Council 24 Huger St Sidewalk (Blossom St to Gervais St) 5 Dropped By Council	10	Shandon St Sidewalk (Rosewood Dr to Heyward St)	5	Council deferred based on public input
13 Broad River Road Sidewalk (Royal Tower Road to Woodrow St) 14 Lower Richland Sidewalk (Rabbit Run Road to Garners Ferry Road) 15 Polo Road Sidewalk (Two Notch Road to Mallet Hill Road) 16 Sunset Dr Sidewalk (Elmhurst Road to River Dr) 17 Magnolia St Sidewalk (Two Notch Road to Pinehurst Road) 18 School House Road Sidewalk (Two Notch Road to Farmview St) 19 Koon Road Sidewalk (Malinda Road to Farmview St) 20 Assembly St Sidewalk (Whaley St to Beltline Blvd) 21 Broad River Road Sidewalk (Harbison Blvd to Bush River Road) 22 Broad River/LMB Sidewalk (Wildcat Road to I-77) 3 Dropped By Council 24 Huger St Sidewalk (Blossom St to Gervais St) 5 Dropped By Council	11	Shandon St Sidewalk (Wilmot Ave to Wheat St)	5	Council deferred based on public input
St) 14 Lower Richland Sidewalk (Rabbit Run Road to Garners Ferry Road) 15 Polo Road Sidewalk (Two Notch Road to Mallet Hill Road) 16 Sunset Dr Sidewalk (Elmhurst Road to River Dr) 17 Magnolia St Sidewalk (Two Notch Road to Pinehurst Road) 18 School House Road Sidewalk (Two Notch Road to Ervin St) 19 Koon Road Sidewalk (Malinda Road to Farmview St) 20 Assembly St Sidewalk (Whaley St to Beltline Blvd) 21 Broad River Road Sidewalk (Harbison Blvd to Bush River Road) 22 Broad River/LMB Sidewalk (Wildcat Road to I-77) 3 Dropped By Council 24 Huger St Sidewalk (Blossom St to Gervais St) 5 Dropped By Council	12	Bluff Road Sidewalk (Rosewood Dr to Beltline Blvd)	10	In Design. Construct with Widening.
Ferry Road) 15 Polo Road Sidewalk (Two Notch Road to Mallet Hill Road) 8, 9, 10 In Design. Construct with Widening. 16 Sunset Dr Sidewalk (Elmhurst Road to River Dr) 4 2021 Construction 17 Magnolia St Sidewalk (Two Notch Road to Pinehurst Road) 3 Project Complete 18 School House Road Sidewalk (Two Notch Road to Ervin St) 3 Project Complete 19 Koon Road Sidewalk (Malinda Road to Farmview St) 3 Project Complete 20 Assembly St Sidewalk (Whaley St to Beltline Blvd) 5, 10 Dropped By Council 21 Broad River Road Sidewalk (Harbison Blvd to Bush River Road) 22 Broad River/LMB Sidewalk (I-26 to Harbison Blvd) 2 Dropped By Council 23 Fort Jackson Blvd Sidewalk (Wildcat Road to I-77) 6 Dropped By Council 24 Huger St Sidewalk (Blossom St to Gervais St) 5 Dropped By Council	13	· ·	1	In Design. Construct with Widening.
16 Sunset Dr Sidewalk (Elmhurst Road to River Dr) 17 Magnolia St Sidewalk (Two Notch Road to Pinehurst Road) 18 School House Road Sidewalk (Two Notch Road to Ervin St) 19 Koon Road Sidewalk (Malinda Road to Farmview St) 20 Assembly St Sidewalk (Whaley St to Beltline Blvd) 21 Broad River Road Sidewalk (Harbison Blvd to Bush River Road) 22 Broad River/LMB Sidewalk (I-26 to Harbison Blvd) 23 Fort Jackson Blvd Sidewalk (Wildcat Road to I-77) 24 Huger St Sidewalk (Blossom St to Gervais St) 5 Dropped By Council	14		11	In Design. Construct with Widening.
17 Magnolia St Sidewalk (Two Notch Road to Pinehurst Road) 18 School House Road Sidewalk (Two Notch Road to Ervin St) 19 Koon Road Sidewalk (Malinda Road to Farmview St) 20 Assembly St Sidewalk (Whaley St to Beltline Blvd) 21 Broad River Road Sidewalk (Harbison Blvd to Bush River Road) 22 Broad River/LMB Sidewalk (I-26 to Harbison Blvd) 23 Fort Jackson Blvd Sidewalk (Wildcat Road to I-77) 24 Huger St Sidewalk (Blossom St to Gervais St) 3 Project Complete 3 Project Complete 3 Project Complete 3 Project Complete 4 Project Complete 5 Project Complete 5 Project Complete 5 Project Complete 5 Project Complete 6 Dropped By Council	15	Polo Road Sidewalk (Two Notch Road to Mallet Hill Road)	8, 9, 10	In Design. Construct with Widening.
18 School House Road Sidewalk (Two Notch Road to Ervin St) 19 Koon Road Sidewalk (Malinda Road to Farmview St) 20 Assembly St Sidewalk (Whaley St to Beltline Blvd) 21 Broad River Road Sidewalk (Harbison Blvd to Bush River Road) 22 Broad River/LMB Sidewalk (I-26 to Harbison Blvd) 23 Fort Jackson Blvd Sidewalk (Wildcat Road to I-77) 24 Huger St Sidewalk (Blossom St to Gervais St) 3 Project Complete 5, 10 Dropped By Council 2, 4, 5 Dropped By Council 2 Dropped By Council 5 Dropped By Council	16	Sunset Dr Sidewalk (Elmhurst Road to River Dr)	4	2021 Construction
19Koon Road Sidewalk (Malinda Road to Farmview St)3Project Complete20Assembly St Sidewalk (Whaley St to Beltline Blvd)5, 10Dropped By Council21Broad River Road Sidewalk (Harbison Blvd to Bush River Road)2, 4, 5Dropped By Council22Broad River/LMB Sidewalk (I-26 to Harbison Blvd)2Dropped By Council23Fort Jackson Blvd Sidewalk (Wildcat Road to I-77)6Dropped By Council24Huger St Sidewalk (Blossom St to Gervais St)5Dropped By Council	17	Magnolia St Sidewalk (Two Notch Road to Pinehurst Road)	3	Project Complete
20 Assembly St Sidewalk (Whaley St to Beltline Blvd) 21 Broad River Road Sidewalk (Harbison Blvd to Bush River Road) 22 Broad River/LMB Sidewalk (I-26 to Harbison Blvd) 23 Fort Jackson Blvd Sidewalk (Wildcat Road to I-77) 24 Huger St Sidewalk (Blossom St to Gervais St) 5 Dropped By Council	18	School House Road Sidewalk (Two Notch Road to Ervin St)	3	Project Complete
21 Broad River Road Sidewalk (Harbison Blvd to Bush River Road) 22 Broad River/LMB Sidewalk (I-26 to Harbison Blvd) 23 Fort Jackson Blvd Sidewalk (Wildcat Road to I-77) 24 Huger St Sidewalk (Blossom St to Gervais St) 27 Dropped By Council 28 Dropped By Council	19	Koon Road Sidewalk (Malinda Road to Farmview St)	3	Project Complete
Road) 22 Broad River/LMB Sidewalk (I-26 to Harbison Blvd) 23 Fort Jackson Blvd Sidewalk (Wildcat Road to I-77) 24 Huger St Sidewalk (Blossom St to Gervais St) 5 Dropped By Council	20	Assembly St Sidewalk (Whaley St to Beltline Blvd)	5, 10	Dropped By Council
23 Fort Jackson Blvd Sidewalk (Wildcat Road to I-77) 6 Dropped By Council 24 Huger St Sidewalk (Blossom St to Gervais St) 5 Dropped By Council	21		2, 4, 5	Dropped By Council
24 Huger St Sidewalk (Blossom St to Gervais St) 5 Dropped By Council	22	Broad River/LMB Sidewalk (I-26 to Harbison Blvd)	2	Dropped By Council
	23	Fort Jackson Blvd Sidewalk (Wildcat Road to I-77)	6	Dropped By Council
25 Two Notch Road Sidewalk (Alpine Road to Spears Creek 3, 7, 8, 9 Dropped By Council	24	Huger St Sidewalk (Blossom St to Gervais St)	5	Dropped By Council
Church)	25		3, 7, 8, 9	Dropped By Council
26 Blossom St. Sidewalk (Williams St to Huger St) 5 Project Complete	26	Blossom St. Sidewalk (Williams St to Huger St)	5	Project Complete
27 Blythewood Road Sidewalk (I-77 to Main St) 2 Project Complete	27	Blythewood Road Sidewalk (I-77 to Main St)	2	Project Complete
28 Bratton St Sidewalk (King St to Maple St) 5 Project Complete	28	Bratton St Sidewalk (King St to Maple St)	5	Project Complete

#	PROJECT	DISTRICT	STATUS
29	Broad River Road Sidewalk (Greystone Blvd to Broad River	4, 5	Project Complete
30	Calhoun St Sidewalk (Gadsden St to Wayne St)	4	Project Complete
31	Colonial Dr Sidewalk (Harden St to Academy St)	4	Project Complete
32	Columbiana Dr Sidewalk (Lex. Co. Line to Lake Murray Blvd)	2	Project Complete
33	Franklin St Sidewalk (Sumter St. to Bull St)	4	Project Complete
34	Gervais St. Sidewalk (Gist St. to 450' w Gist)	5	Project Complete
35	Gervais St. Sidewalk (Gist St. to Huger St.)	5	Project Complete
36	Grand St Sidewalk (Shealy St to Hydrick St)	4	Project Complete
37	Jefferson St Sidewalk (Sumter St. to Bull St)	4	Project Complete
38	Laurel St Sidewalk (Gadsden St to Pulaski St)	4, 5	Project Complete
39	Lincoln St Sidewalk (Heyward St to Whaley St)	5	Project Complete
40	Lyon St Sidewalk (Gervais St. to Washington St)	5	Project Complete
41	Maple St Sidewalk (Kirby St to Gervais St)	6	Project Complete
42	Mildred Ave Sidewalk (Westwood Ave to Duke Ave)	4	Project Complete
43	Pelham Dr Sidewalk (Gills Creek Pkwy to Garners Ferry Road)	6	Project Complete
44	Pinehurst Road Sidewalk (Harrison Road to Forest Dr)	3	Project Complete
45	Royster St Sidewalk (Capers Avenue))	10	Project Complete
46	Senate St Sidewalk (Gladden St to King St)	5, 6	Project Complete
47	Superior St Sidewalk (Marion Street)	5,10	Project Complete
48	Tryon St Sidewalk (Catawba Ave to Heyward St)	5	Project Complete
49	Veterans Road Sidewalk (Garners Ferry Road to Wormwood Dr)	11	Project Complete
50	Veterans Road Sidewalk (Coachmaker Road to Coatsdale Road)	6, 11	Project Complete
51	Wayne St Sidewalk (Calhoun St to Laurel St)	4, 5	Project Complete
52	Wildwood Ave Sidewalk (Monticello Road to Ridgewood Ave)	4	Project Complete
53	Wiley St Sidewalk (Superior St to Edisto Ave)	10	Project Complete
54	Windover St Sidewalk (Two Notch Rd to Belvedere Dr)	3	Project Complete
55	Broad River Road Sidewalk (Lake Murray Blvd to Western Ln)	1	Unfunded in Referendum
56	Park St Sidewalk (Gervais St to Senate St)	5	Assigned to City

Issues and resolutions:

On August 1, 2019, County Council approved continuing project development, including construction, of all except for six sidewalks (currently with status of "Planning") within the Sidewalk Category. After construction begins on all other sidewalks, County will need to determine remaining available funding within the Sidewalk Category and make decisions regarding the remaining six.

SUNSET DRIVE SIDEWALK (ELMHURST ROAD TO RIVER DR)

Project 187 | Districts 4

SCOPE

Project consists of a 5 ft. wide sidewalk along the north side of Sunset Drive from River Drive to Elmhurst Road.



SCDOT: P029406 Project Length: 0.75 mi

District: 4

PM: Michael Green Design: Mead & Hunt

SCHEDULE

ACTIVITY NAME	BASELINE START	FORECAST/ ACTUAL START	BASELINE FINISH	FORECAST/ ACTUAL FINISH
Design	28-Jul-2015	28-Jul-2015	02-Apr-2018	27-Feb-2020
Right of Way	09-Oct-2017	02-May-2019	09-Apr-2018	27-Dec-2019
Utilities	09-Oct-2017	02-May-2019	04-Oct-2018	10-Feb-2021
Construction	04-Aug-2018	12-Aug-2020	04-Feb-2020	12-Feb-2022

COST STATUS

PHASE	*2020 Q4 ESTIMATE	EXPENDED TO DATE
Personnel	\$75,000.00	\$57,825.97
Professional Srvs	\$346,155.83	\$500,917.11
Right of Way	\$82,613.00	\$60,080.00
Construction	\$1,965,510.35	\$107,191.09

PUBLIC STATUS – Right-of-Way acquisition services are nearly complete. 95% Construction Plans were submitted to SCDOT on May 24, 2019. Awaiting SCDOT District Maintenance response regarding sanitary sewer outfall relocation.

Activities since last period: OET is in the process of finalizing 100% construction plans.

Activities for next period: Get with OET to address remaining issues with water-line relocation.

Issues and resolutions: Need to address attaining remaining ROW needed for construction; ROW is 99% finalized.

BIKEWAYS

BIKEWAY PROGRAM - ROAD DIETS

Project 785 | Districts 2, 4, 5

SCOPE

Road Diets are projects where a four-lane road is restriped to create a two-lane road with a center turn lane; and sharrows, where vehicle and bike traffic share the road when there is not enough room for a bike lane. Originally, this project had six identified roads, but two were removed due to safety concerns and coordination with USC's bikeway planning program.

#	PROJECT	DISTRICT	STATUS
1	Calhoun St Bikeways (Wayne St to Harden St)	4	Included in the City of Columbia Bikeway IGA
2	Columbiana Dr Bikeways (Lake Murray Blvd to Lexington County Line)	2	Removed from Program due to SCDOT design restrictions
3	Hampton St Bikeways (Pickens St to Harden St)	4	Deferred at 3/19/2019 Council Meeting
4	Pendleton St Bikeways (Lincoln St to Marion St)	4, 5	Funding provided to USC
5	Pickens St Bikeways (Washington St to Rosewood Dr)	4, 5	
6	Pickens St/Washington St/Wayne St Bikeways (Hampton St (west) to Hampton St (east))	4, 5	Included in the City of Columbia Bikeway IGA

BIKEWAY PROGRAM - RESTRIPING

Project 787 | Districts 2, 3, 4, 5, 6, 7, 8, 10, 11

PROJECT	STATUS
Alpine Road Bike Lanes (Two Notch Road to Percival Road)	Included in project 146- Alpine Road Sidewalk.
Beltline Blvd Bikeways (Forest Dr to Valley Road)	Removed from program by SCDOT due to design restrictions.
Beltline Blvd Bikeways (Rosewood Dr to Devine St)	Combine with future SCDOT Resurfacing Project. SCDOT to construct.
Beltline Blvd/Colonial Dr/Farrow Road Bikeways (Harden St to Academy St)	Removed from program by SCDOT due to design restrictions.
Beltline Blvd/Devine St Bikeways (Rosewood Dr to Chateau Dr)	Combine with future SCDOT Resurfacing Project. SCDOT to construct.
Blossom St Bikeways (Assembly St to Sumter St)	Removed from program by SCDOT due to design restrictions.
Blossom St Bikeways (Huger St to Assembly St)	SCDOT to replace Blossom St. bridge over RR. SCDOT to construct.
Blythewood Road Bikeways (Winnsboro Road to Main St)	A segment is included as a part of project 273- Blythewood Road Widening.
Broad River Road Bikeways (Bush River Road to Greystone Blvd)	Removed from program by SCDOT due to design restrictions.
Broad River Road Bike Lanes (Greystone Blvd to Broad River Bridge)	Removed from program by SCDOT due to design restrictions.
Bull St Bikeways (Elmwood Ave to Victoria St)	Removed from program by SCDOT due to design restrictions.
Clemson Road Bikeways (Brook Hollow Dr to Summit Pky)	Combine with future SCDOT Resurfacing Project. SCDOT to construct.
Clemson Road Bikeways (Longtown Road to Brook Hollow Dr)	Combine with future SCDOT Resurfacing Project. SCDOT to construct.
College St Bikeways (Lincoln St to Sumter St)	Funding provided to USC
Decker Blvd/Parklane Road/Two Notch Road Bikeways (Two Notch Road to Percival Road)	Removed from program by SCDOT due to design restrictions
Garners Ferry Road Bikeways (Rosewood Dr to True St)	Removed from program by SCDOT due to design restrictions.
Huger St Bikeways (Blossom St to Gervais St)	Removed from program by SCDOT due to design restrictions.
Leesburg Road Bikeways (Garners Ferry Road to Semmes Road	SCDOT widening with bike lanes from Fairmont to Semmes.
Lincoln St Bikeways (Blossom St to Lady St)	Removed from program by SCDOT due to design restrictions.
Main St Bikeways (Pendleton St to Whaley St)	Funding provided to USC
Oneil Ct Bikeways (Decker Blvd to Parklane Road)	Completed by SCDOT
Rosewood Dr Bikeways (Bluff Road to Garners Ferry Road)	Removed from program by SCDOT due to design restrictions.

PROJECT	STATUS
Shop Road Bikeways (Beltline Blvd to Pineview Dr)	Removed from program by SCDOT due to design restrictions.
Sumter St Bikeways (Washington St to Senate St)	Removed from program by SCDOT due to design restrictions.
Whaley St Bike Lanes (Lincoln St to Pickens St)	Restripe from Main to Pickens.
Wheat St Bikeways (Harden St to King St)	Removed from program by SCDOT due to design restrictions.

BIKEWAY PROGRAM – SHARED USE PATHS

Project 786 | Districts 2, 3, 4, 5, 7, 8, 9, 10

SCOPE

Shared Use Paths are paths over 5 feet wide used for bicyclists and pedestrians. Eight projects were identified in the 2012 Referendum. In 2019, Council voted to remove SUPs from future projects, so these projects listed below will focus on bikeway installation.

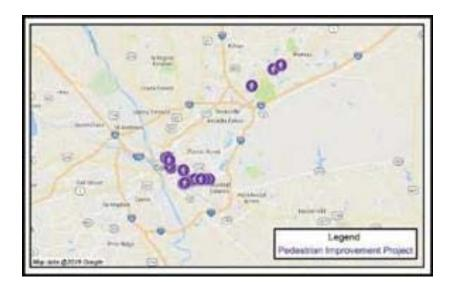
PROJECT	DISTRICT	STATUS
Assembly St Bikeways (Blossom to Rosewood)	10	Concept Report Prepared
Assembly St Bikeways (Blossom to Rosewood)	5, 10	Concept Report Prepared
Broad River Road Bikeways (Harbison to Bush River)	2, 4, 5	Planning Phase
Broad River\Lake Murray Blvd (I-26 to Harbison)	2	Planning Phase
Clemson Road Bikeways (Summit Pkwy to Percival)	8, 9, 10	Portion incl. in Clemson Widening
Colonial Drive Bikeways (Bull to Slighs)	4	Planning Phase
Dutchman Blvd Bikeways (Broad River to Lake Murray)	2	Rem. Due to Development
Polo Road Bikeways (Two Notch to 640' S. of Mallet Hill)	8, 9, 10	Incl. in Polo Road Widening
Two Notch Road Bikeways (Alpine to Spears Creek Church)	3, 7, 8, 9	Planning Phase

PEDESTRIAN IMPROVEMENT PROJECTS

Project 767 | District 3, 4, 5, 6, 8, 9, 10

SCOPE

The following improvements are proposed to be made to these intersections: (1) Installation of ADA compliant handicap ramps where none currently exist and replacement of existing handicap ramps which are in a state of disrepair and/or do not meet standards; (2) Installation of pedestrian signal appurtenances with push buttons; (3) Installation or replacement of detectable warning surfaces; and (4) Installation or replacement of crosswalks.



PM: Kim Toney
Design: Mead & Hunt
Construction: AOS Specialty

PROJECT	DISTRICT	STATUS
Assembly St and Calhoun St Pedestrian Improvements	4	Construction Complete
Assembly St and Gervais St Pedestrian Improvements	4, 5	Construction Complete
Assembly St and Laurel St Pedestrian Improvements	4	Construction Complete
Assembly St and Washington St Pedestrian Improvements	4, 5	Construction Complete
Blossom St and Saluda Ave Pedestrian Improvements	5	Construction Complete
Elmwood Ave and Park St Pedestrian Improvements	4	Construction Complete
Main St and Calhoun St Pedestrian Improvements	4	Construction Complete
Rosewood Dr and Beltline Blvd Pedestrian Improvements	5, 6	Construction Complete
Rosewood Dr and Harden St Pedestrian Improvements	5	Construction Complete
Rosewood Dr and Holly St Pedestrian Improvements	5	Construction Complete
Rosewood Dr and Marion St Pedestrian Improvements	5, 10	Construction Complete
Rosewood Dr and Ott Road Pedestrian Improvements	5	Construction Complete
Rosewood Dr and Pickens St Pedestrian Improvements	5, 10	Construction Complete
Two Notch Road and Brickyard Road Pedestrian Improvements	8, 9	Construction Complete
Two Notch Road and Maingate Dr/Windsor Lake Blvd Pedestrian Improvements	3	Construction Complete
Two Notch Road and Sparkleberry Ln Pedestrian Improvements	9	Construction Complete

PEDESTRIAN IMPROVEMENT PROJECTS

Project 767 | District 3, 4, 5, 6, 8, 9, 10

SCOPE

The following improvements are proposed to be made to these intersections: (1) Installation of ADA compliant handicap ramps where none currently exist and replacement of existing handicap ramps which are in a state of disrepair and/or do not meet standards; (2) Installation of pedestrian signal appurtenances with push buttons; (3) Installation or replacement of detectable warning surfaces; and (4) Installation or replacement of crosswalks.

COST STATUS

PHASE	*2020 Q4 ESTIMATE	EXPENDED TO DATE
Personnel	\$57,655.76	\$30,860.24
Design	\$38,282.87	\$28,282.87
Construction	\$1,040,141.43	\$711,015.25

PUBLIC STATUS – Final inspection complete.

DIRT ROADS

DIRT ROAD PAVING PACKAGE "K"

Project 788 | Districts 10, 11

SCOPE

The work consists of complete sitework and traffic control including, but not limited to: clearing and grubbing, demolition, unclassified excavation, borrow excavation, sub-base, earth base and aggregate base courses, hot mix asphalt, pavement markings, signage, storm drainage piping and structures, grassing and erosion control measures located within Richland County.



Project Length: 0.952 mi

District: 10, 11 **PM:** Jeff McNesby

PROJECT	DISTRICT	STATUS
Robert James Road	10	Construction
Rocky Road	11	Construction
Barkley Road	11	Construction
South Dr	10	Construction

PUBLIC STATUS – Design is 100% complete, Construction is 90% completed.

Activities since last period: Paving has been completed for all 4 roads.

Activities for next period: Complete change order item to redirect stormwater runoff along South Drive. Complete minor items on all four roads

DIRT ROAD PAVING PACKAGE "L"

Project | Districts

SCOPE

The work includes the paving of Dogwood Shores Lane, Lake Dogwood Circle S and Wider Road. These roads include 9 foot wide lanes and total 3,598 feet in length. Other improvements includes upgrades to stormwater drainage other safety measures.

Project Length: 3,598 ft

District: 11

PM: Jeff McNesby

SCHEDULE

ACTIVITY NAME	BASELINE START	FORECAST/ ACTUAL START	BASELINE FINISH	FORECAST/ ACTUAL FINISH
Design				
Right of Way				
Utilities				
Construction		10-Jan-2022		

COST STATUS

PHASE	*2020 Q4 ESTIMATE	EXPENDED TO DATE
Personnel		
Professional Srvs		
Right of Way		
Construction		

PUBLIC STATUS – Construction started on Wider Road.

Activities since last period: Construction underway on Wider Road.

Activities for next period: Complete construction on Wider Road and move to next road.

DIRT ROAD PAVING PACKAGE "M"

Project

SCOPE

Dirt Road Paving Package "M" covers the paving of four Richland County dirt roads.

- Bow String Road- District #9 (1,819LF)
- Maggie Hipp Road- District #2 (433LF)
- Rosa Dowdy Road- District #10 (632LF)
- Tall Oaks Drive- District #1 (951LF)

Project Length: 3,835 LF Districts: 1, 2, 9, 10 PM: Jeff McNesby

SCHEDULE

ACTIVITY NAME	BASELINE START	FORECAST/ ACTUAL START	BASELINE FINISH	FORECAST/ ACTUAL FINISH
Design				
Right of Way				
Utilities				
Construction		01-Oct-2021		

COST STATUS

PHASE	*2020 Q4 ESTIMATE	EXPENDED TO DATE
Personnel		
Professional Srvs		
Right of Way		
6		

Construction

PUBLIC STATUS – McClam & Assoc issued Notice to Proceed starting on March 14, 2022 and ending November 24, 2022.

Activities since last period: Contractor confirmed scheduling work on Bow String Road.

Activities for next period: Start work on Bow String Road. **Issues and resolutions**:

DIRT ROAD PAVING PROJECTS YEARS 1 & 2

Project 331 | Districts 1, 2, 7, 8, 9, 10, 11

SCOPE

The work consists of complete sitework and traffic control including, but not limited to: clearing and grubbing, demolition, unclassified excavation, borrow excavation, sub-base, earth base and aggregate base courses, hot mix asphalt, pavement markings, signage, storm drainage piping and structures, grassing and erosion control measures located within Richland County.

Project Length: 8.47 mi **District:** 1, 2, 7, 8, 9, 10, 11

PM: Jeff McNesby Design: TBD

PROJECT	DISTRICT
Ashbury St	7
Country Place Ln	10
Dry Branch Way	10
Entzminger Road	2
Goodwin Way	10
Grant Road	11
Jackson Road	10
Ken Webber Road	1
Lacaya Road	2
Larger St	7
Nathan Ridge Ln	10
Old Palmetto Cir	10
Ollie Daily Road	7

PROJECT	DISTRICT
Ravenbrook Road	1
Robert McKenzie Road	10
Rockerfella Ln	10
Sandhill Estates Road	7
Sassafras Road	10
Smith Myers Road	7
Smithcreek Road	10
South Scott Road	10
Spring Creek Road	10
Taylor Arch Road	10
Twin Ponds Road	2
Sara Matthews Road	7

PUBLIC STATUS – Bid package under development for Larger Street, Sarah Matthews Rd, and Nathan Ridge Lane. Design underway for Summer Haven Dr.

Activities since last period: *Summer Haven*: Waterline and sewer force main relocation design completed. *Larger Street, Sarah Matthews Rd*: Public Works surveyed road to confirm design accuracy. *Nathan Ridge Lane*: Assistant Director direction to use pave in place.

Activities for next period: Summer Haven: Updated waterline/sewer force main relocation design.

Sarah Matthews Rd, Larger St: Develop plan to update design. Nathan Ridge Lane: Develop pave in place plan.

Issues and resolutions:

DIRT ROAD PAVING PROJECTS YEARS 3 & 4

Project 417 | Districts 1, 2, 7, 8, 9, 10, 11

SCOPE

The work consists of complete sitework and traffic control including, but not limited to: clearing and grubbing, demolition, unclassified excavation, borrow excavation, sub-base, earth base and aggregate base courses, hot mix asphalt, pavement markings, signage, storm drainage piping and structures, grassing and erosion control measures located within Richland County.

Project Length: 10.72 mi **District:** 1, 2, 7, 8, 9, 10, 11

PM: Jeff McNesby Design: TBD

PROJECT	DISTRICT
Bow String Road	9
Cornell Adams Run	11
Davis Smith Road	7
Dogwood Shores Ln	11
Faust St	3
Governor Pond Road	7
H L Clarkson Road	10
High Valley Trl	7
Lake Dogwood Cir S	11
Maggie Hipp Road	2
Melton Road	9
Pilgrim Church Road	7
Rosa Dowdy Ln	10

PROJECT	DISTRICT
Sam Dubard Road	7
Sandy St	9
Snow Road	7
Stone House Road	1
Tall Oaks Dr	1
Vallenga Road	9
Wessinger Ln	7
Wider Road	11
Wilson McCoy Road	10

PUBLIC STATUS – Council directed staff to relaunch projects.

Activities since last period: Developing bid packages for Tall Oaks Dr, Maggie Hipp Rd, Rosa Dowdy Ln, Bow String Rd, and Vallenga Rd. Completed designs for Lake Dogwood Circle, Dogwood Shores Lane, and Wider Rd.

Activities for next period: Finalize bid package.

RESURFACING

RESURFACING PACKAGE "R"

Project 783 | Districts 1, 2, 7, 8, 9, 10, 11

SCOPE

Milling, full depth patching, and/or resurfacing of approximately 18.22 miles of roadway located within Richland County.



Project Length: 18.22 mi **District:** 1, 2, 7, 8, 9, 10, 11

PM: Ali Eliadorani

PROJECT	DISTRICT
Ashley Place	11
Averill Lane	1
Bedford Way	11
Belk Court	2
Bent Oak Court	7
Berkeley Forest Court	11
Berkeley Forest Drive	11
Bombing Range Road	9
Briercliff Drive	7
Bucktail Way	1
Candlewood Drive	11
Cardington Drive	11
Carolina Pines Drive	2
Columbia Club Drive E	9
Exton Shore Drive	11
Flowerwood Drive	11
Garner Lane	4
Greys Court	11
Harper Park Road	2

PROJECT	DISTRICT
Jadetree Court	11
Jadetree Drive	11
Kildare Drive	11
Kip Court	1
Little Hamilton Road	1
Longtown Road W	7, 9
Mountainbrook Drive	11
Muirfield Court W	9
Northpoint Blvd	2
Oak Knoll Drive	2
Olde Springs Road	3
Osbourne Lane	1
Padgett Woods Blvd	11
Pear Tree Circle	11
Prince Charles Ct	11
Radcot Court	8
Ragsdale Court	11
Raintree Ct	11
Raintree Lane	11

PROJECT	DISTRICT
Ramblewood Dr	<u>11</u>
Redington Way	_1
Regents Court	11
Rosewood Drive	8
Salusbury Lane	8
Staffwood Court	1
Staffwood Drive	1
S. Royal Tower Drive	1
Stonemeade Drive	1
Ventura Court	8
W. Royal Tower Drive	1
Winding Creek Lane	8

COST STATUS

PHASE	*2020 Q4 ESTIMATE	EXPENDED TO DATE
Personnel	\$10,000.00	
Util\Const.	\$5,493,804.00	\$0.00

PUBLIC STATUS – The Resurfacing Package R Project (RC-389-IFB-2021) bid opening was on December 16, 2020@ 3:00 PM. The Richland County Procurement and Contracting Office has reviewed four (4) submitted bids for Resurfacing Package R, submitted via Bonfire and found no discrepancies.

Activities since last period: Contractor began work on September 20, 2021. Project's substantial completion date is February 21, 2022. Received Pay App #6 (for February 20222). Change Order #1 was approved and the contractor was notified.

Activities for next period: Pavement markings and any remaining items to be completed/installed. Process Pay App #6. **Issues and resolutions**:

RESURFACING PACKAGE "S"

SCOPE

Milling, full depth patching, and/or resurfacing of approximately 6.6 miles of roadway located within Richland County.

Project Length: 6.6 mi **District:** 1, 2, 3, 4, 7, 8, 9, 11

PM: Ali Eliadorani Design: TBD

PROJECT	DISTRICT
Acme Street	10
Alcott Dr	4
Arbor Oaks Ct	2
Bamboo Grove Ct	1
Beaver Creek Cir	7
Bedford Dr	7
Bennie Dr	2
Cape Flattery Ct	2
Carlow Dr	11
Charlwood Ct	1
Chatteris Rd	1
Cockspur Cir	1
Cordova Dr	7
Crayford Rd	1
Crooked Stick Ct	7
Deer Tract Dr	1
Doncaster Ct	1
E Creek Ct	1
Ellafair Ln	1
Freestone Dr	7
Harrington Ct	1
Hawks Ridge Rd	8
Hever Ct	1
Hunter Hill Rd	1
Jarrod Ct	2

PROJECT	DISTRICT
Jim Koon Rd	2
Kirton Ct	1
Lakewood Ct	2
Lee Ridge Ct	7
Nevamar Dr	3
Newcastle Dr	3
North Hunters Ct	3
Pelican Cir	7
Rock Hampton Rd	1
Rushing Wind Dr	1
South Mercer Ct	2
Saxonbury Dr	3
Sesqui Trl	8,9
Springcrest Dr	7
Stonewall Ct	1
Stoney Point Ln	1
Sun Meadow Dr	7
Tapp Pt	1
<u>Timberlake Ct</u>	1
Top Flight Ct	1
Treyburn Rd	1
Wenlock Cir	1
Whitmell Ave	3
Woodglen Ln	1
Woodhouse Ct	1

PUBLIC STATUS –Milling, full depth patching, and/or resurfacing of approximately 6.6 miles of roadway located within Richland County.

Activities since last period: Consultant performing the quantity takeoff and cost estimate. Encroachment Permits initiated.

Activities for next period: Receive Fee on Quantity Takeoff and Cost Estimate. Receive Encroachment Permits. **Issues and resolutions:**

RESURFACING PACKAGE "T"

SCOPE

Milling, full depth patching, and/or resurfacing of approximately 4.2 miles of roadway located within Richland County.

Project Length: 4.2 mi District: 1, 3, 6, 8, 9, 11 PM: Ali Eliadorani Design: TBD

PROJECT	DISTRICT
Auburncrest Ct	8
Berry Ridge Cir	8
Brassie Ct	9
Briar Ln	1
Brookmist	8
Cambride Oaks Ct	8
Cambride Oaks Ct	8
Chillingham Rd	1
Cobblestone Ct	8
Dovecreek	8
Flowerwood Ct	11
Harleston Rd	1
Hunt Cup Ln	9

PROJECT	DISTRICT
Innis Ct	8
Old Still Rd W	9
Pisgah Dr	11
Ridge Pond Dr	8
South Hunter Ct	3
Saxon Shore Rd	11
Shallow Brook Dr	9
Signal Ln	1
Silver Lake Cir	1
Walden Oak Ct	9
Waterton Way	9
Woodbranch Rd	8
Woodglen Ln	1

PUBLIC STATUS – Milling, full depth patching, and/or resurfacing of approximately 4.2 miles of roadway located within Richland County.

Activities since last period: Consultant performing the quantity takeoff and cost estimate. Encroachment Permits initiated.

Activities for next period: Receive Fee on Quantity Takeoff and Cost Estimate. Receive Encroachment Permits. **Issues and resolutions:**

COMPLETED PROJECTS

	WIDENING	PROJECT COUNT	LENGTH (MILES)	DISTRICT	REFERENDUM	EXPENDED ¹	SUBSTANTIAL COMPLETION ²
425	Bluff Rd Widening Phase 1		0.50	10	\$7,752,371.79	\$9,724,497.79	Aug-2017
276	Clemson Rd Widening		1.96	9, 10	\$15,918,446.55	\$15,106,856.33	Nov-2021
	Widening Total	2	2.46		\$23,670,818.34	\$24,831,454.12	_

	INTERSECTION	PROJECT COUNT	LENGTH (MILES)	DISTRICT	REFERENDUM	EXPENDED ¹	SUBSTANTIAL COMPLETION ²
292	Broad River Road and Rushmore Road Intersection	1		2	\$3,700,000.00	\$1,196,893.20	Jul-2016
294	Clemson Road and Rhame Road/North Springs Road Intersection	1		8, 9	\$3,500,000.00	\$3,852,225.29	Aug-2017
296	Farrow Road and Pisgah Church Road Intersection	1		7	\$3,600,000.00	\$2,068,722.09	Jul-2018
299	Kennerly Road and Coogler Road/Steeple Ridge Road Intersection	1		1	\$1,900,000.00	\$2,598,628.78	Dec-2016
302	North Springs Road and Risdon Way Intersection	1		8, 9	\$1,800,000.00	\$1,883,942.69	Dec-2016
304	Summit Pkwy and Summit Ridge Dr Intersection	1		8, 9	\$500,000.00	\$1,407,818.76	Jul-2016
305	Wilson Blvd. and Killian Road Intersection	1		7	\$2,600,000.00	\$404.80	
306	Wilson Blvd. and Pisgah Church Road Intersection	1		7			
	Intersection Total	8			\$21,200,000.00	\$13,009,040.42	

	SPECIAL	PROJECT COUNT	LENGTH (MILES)	DISTRICT	REFERENDUM	EXPENDED ¹	SUBSTANTIAL COMPLETION ²
289	Riverbanks Zoo Transportation-Related Projects 1	1		5	\$4,000,000.00	\$3,345,525.21	Aug-2016
290	Shop Road Extension Phase 1	1	1.00	10	\$71,800,000.00	\$32,446,865.66	Jul-2019
658	Transportation Improvement Contract 1	1	8.50	1,2,3,5,6, 7,9,10,11	\$7,249,245.33	\$5,178,316.16	Aug-2021
	Special Total	3	9.50		\$83,049,245.33	\$40,970,707.03	

	INNOVISTA	PROJECT COUNT	LENGTH (MILES)	DISTRICT	REFERENDUM	EXPENDED ¹	SUBSTANTIAL COMPLETION ²
319	Innovista Transportation Related Projects 1 - Greene Street	1	0.70	5	\$18,200,000.00	\$17,897,970.34	Dec-2016
	Innovista Total	1	0.70		\$18,200,000.00	\$17,897,970.34	

GREENWAY	PROJECT COUNT	LENGTH (MILES)	DISTRICT	REFERENDUM	EXPENDED ¹	SUBSTANTIAL COMPLETION ²
139 Lincoln Tunnel Greenway	1	0.60	4, 5	\$892,739.00	\$1,512,060.93	Jul-2016
Lincoln Tunnel Greenway	1	0.60		\$892,739.00	\$1,512,060.93	_

	SIDEWALK	PROJECT COUNT	LENGTH (MILES)	DISTRICT	REFERENDUM	EXPENDED ¹	SUBSTANTIAL COMPLETION ²
413	2015 Sidewalk Package "S1"	2	0.24		\$452,391.00	\$143,492.06	May-2016
194	Wildwood Ave Sidewalk (Monticello Rd to Ridgewood Ave)		0.14	04			
196	Windover St Sidewalk (Two Notch Rd to Belvedere Dr)		0.10	03			
414	2015 Sidewalk Package "S2"	2	0.14		\$284,038.00	\$194,348.71	Aug-2016
174	Maple St Sidewalk (Kirby St to Gervais St)		0.06	06			
175	Mildred Ave Sidewalk (Westwood Ave to Duke Ave)		0.08	04			
415	2015 Sidewalk Package "S3"	2	0.43		\$1,166,827.00	\$313,136.25	Jul-2017
160	Franklin St Sidewalk (Bull St to N. Main St)		0.30	04			
166	Jefferson St Sidewalk (Bull St to Marion St)		0.13	04			
441	2015 Sidewalk Package "S4"	1	0.16		\$280,896.00	\$97,372.71	Aug-2016
195	Wiley St Sidewalk (Superior St to Edisto Ave)		0.16	10			
420	Previously Completed Sidewalk Projects	15	4.63		\$4,840,750.00		
148	Blossom St Sidewalk (Williams St to Huger St)		0.10	05			
149	Blythewood Rd Sidewalk (I-77 to Main St)		0.54	02			

	SIDEWALK	PROJECT COUNT	LENGTH (MILES)	DISTRICT	REFERENDUM	EXPENDED ¹	SUBSTANTIAL COMPLETION ²
151	Broad River Rd Sidewalk (Greystone Blvd to Broad River Bridge)		0.48	4, 5			
154	Calhoun St Sidewalk (Gadsden St to Wayne St)		0.10	4			
157	Colonial Dr Sidewalk (Harden St to Academy St)		0.37	4			
158	Columbiana Dr Sidewalk (Lex. County Line to Lake Murray Blvd)		0.98	2			
161	Gervais St Sidewalk (450' west of Gist St to Gist St)		0.05	5			
162	Gervais St Sidewalk (Gist St to Huger St)		0.19	5			
168	Laurel St Sidewalk (Gadsden St to Pulaski St)		0.20	4, 5			
170	Lincoln St Sidewalk (Heyward St to Whaley St)		0.11	5			
172	Lyon St Sidewalk (Gervais St to Washington St)		0.21	5			
179	Pinehurst Sidewalk (Harrison Road to Forest Drive)		0.70	3			
191	Veterans Sidewalk (Coachmaker Road to Coatsdale Road)		0.06	6, 11			
192	Veterans Sidewalk (Garners Ferry Rd to Wormwood Dr)		0.34	11			
193	Wayne St Sidewalk (Calhoun St to Laurel St)		0.20	4, 5			
442	Sidewalk Package "S5"	1	0.26		\$476,230.00	\$133,538.98	Mar-2017
184	Senate St Sidewalk (Gladden St to Kings St)		0.26	5, 6			
718	Sidewalk Package "S7"	3	0.75		\$1,880,076.00	\$181,606.42	Nov-2018
150	Bratton St Sidewalk (King St to Fairview (previously to Maple))		0.15	5			
163	Grand St Sidewalk (Shealy St to Hydrick St)		0.46	4			

	SIDEWALK	PROJECT COUNT	LENGTH (MILES)	DISTRICT	REFERENDUM	EXPENDED ¹	SUBSTANTIAL COMPLETION ²
188	Marion St Sidewalk (Dreher to Crestwood - previously Heyward/Marion/Superior/ Holt)		0.14	5, 10			
745	Sidewalk Package "S8"	2	0.16		\$701,220.00	\$113,209.52	Feb-2019
177	Pelham Dr Sidewalk (Gills Creek Parkway to Garners Ferry Rd)		0.09	6			
189	Tryon St Sidewalk (Catawba St to Heyward St)		0.07	5			
766	Sidewalk Package "S9"	1	0.33		\$92,891.00	\$193,406.14	Jul-2019
167	Koon Road Sidewalk (Malinda Road to Farmview Street)		0.33	3			
182	Capers Ave Sidewalk (S. Ravenel to S. Ott)(previously Royster St)	1	0.11	5	\$95,357.00	\$58,038.81	Feb-2019
180	Polo Road Sidewalk	1	1.7		\$2,481,419.00	\$2,325,626.8	2
	Sidewalk Total	31	8.91		\$10,270,676.00	\$1,428,149.60	

	BIKEWAY	PROJECT COUNT	LENGTH (MILES)	DISTRICT	REFERENDUM	EXPENDED ¹	SUBSTANTIAL COMPLETION ²
266	Two Notch Rd Bikeways (Head St to Albritton Rd - previously Beltline to Parklane)	1	3.50	3	\$892,739.00	\$1,512,060.93	Jul-2016
252	O'Neil Court Bikeway	1	1.35	3, 8	\$85,675.00		
421	Previously Completed Bikeway Projects	5	1.93		\$393,706.00		
206	Blossom St Bikeways (Williams St to Huger St		0.10	5			
238	Greene St Bikeways (Assembly St to 350' west of Lincoln St		0.27	5			
250	Main St Bikeways (Elmwood Ave to Sunset Dr)		1.20	4			
270	Wheat St Bikeways (Sumter St to Assembly St)		0.19	5			
	Bikeway Total	7			\$892,739.00	\$1,512,060.93	

	PEDESTRIAN IMPROVEMENT	PROJECT COUNT	LENGTH (MILES)	DISTRICT	REFERENDUM	EXPENDED ¹	SUBSTANTIAL COMPLETION ²
106	Broad River Road and Bush River Road Pedestrian Improvements	1		4, 5	\$94,536.00		
107	Devine St and Harden St/ Santee Ave Pedestrian	1		5	\$94,536.00		
108	Elmwood Ave and Bull St Pedestrian Improvements	1		4	\$94,536.00		
110	Harden St and Gervais St Pedestrian Improvements	1		4, 5	\$94,536.00		
111	Huger St and Blossom St Pedestrian Improvements	1		5	\$94,536.00		
112	Huger St and Gervais St Pedestrian Improvements	1		5	\$94,536.00		
113	Huger St and Greene St Pedestrian Improvements	1		5	\$94,536.00		
114	Huger St and Lady St Pedestrian Improvements	1		5	\$94,536.00		
117	Main St and Elmwood Ave Pedestrian Improvements	1		5	\$94,536.00		
122	Rosewood Drive and Kilbourne Road Pedestrian Improvements	1		5, 6	\$94,536.00		
126	Two Notch Road and Alpine Road Pedestrian Improvements	1		3, 7	\$94,536.00		
767	Pedestrian Improvement Projects	16			\$1,512,576.00	\$580,894.52	Aug-2019
101	Assembly St and Calhoun St Pedestrian Improvements	1		4			
102	Assembly St and Gervais St Pedestrian Improvements	1		4, 5			
103	Assembly St and Laurel St Pedestrian Improvements	1		4			
104	Assembly St and Washington St Pedestrian Improvements	1		4, 5			
105	Blossom St and Saluda Ave Pedestrian Improvements	1		5			
109	Elmwood Ave and Park St Pedestrian Improvements	1		4			
116	Main St and Calhoun St Pedestrian Improvements	1		4			

	PEDESTRIAN IMPROVEMENT	PROJECT COUNT	LENGTH (MILES)	DISTRICT	REFERENDUM	EXPENDED ¹	SUBSTANTIAL COMPLETION ²
119	Rosewood Drive and Beltline Blvd Pedestrian Improvements	1		5, 6			
120	Rosewood Drive and Harden St Pedestrian Improvements	1		5			
121	Rosewood Drive and Holly St Pedestrian Improvements	1		5			
123	Rosewood Drive and Marion St Pedestrian Improvements	1		5, 10			
124	Rosewood Dr and Ott Road Pedestrian Improvements	1		5			
125	Rosewood Drive and Pickens St Pedestrian Improvements	1		5, 10			
127	Two Notch Road and Brickyard Road Pedestrian Improvements	1		8, 9			
129	Two Notch Road and Maingate Dr/Windsor Lake Blvd Pedestrian Improvements	1		3			
130	Two Notch Roadd and Sparkleberry Ln Pedestrian Improvements	1		9			
	Pedestrian Improvement Total	42			\$2,647,008.00	\$580,894.52	!

	DIRT ROAD	PROJECT COUNT	LENGTH (MILES)	DISTRICT	REFERENDUM	EXPENDED ¹	SUBSTANTIAL COMPLETION ²
	2014 Dirt Road Paving Package "B"	10	2.51			\$1,192,901.01	Jul-2016
333	Ethels Avenue		0.20	7	\$85,675.00		
334	Harold Street		0.26	7	\$393,706.00		
335	India Street		0.25	7			
337	Peafowl Road		0.19	7			
336	Pilgrim Road		0.47	7			
338	Prestley Drive		0.24	7			
339	Tammy Drive		0.09	7	\$892,739.00	\$1,512,060.93	
340	Ted Street		0.17	7			
341	Townsend Street		0.04	7			
342	William Duffie Road		0.60	7			
316	2014 Dirt Road Paving Package "C"	12	1.68			\$1,380,537.72	Jan-2015

	DIRT ROAD	PROJECT COUNT	LENGTH (MILES)	DISTRICT	REFERENDUM	EXPENDED ¹	SUBSTANTIAL COMPLETION ²
348	Annie Entzminger Court		0.13	2			
344	Cedar Grove Lane		0.30	1			
350	Cheek Street		0.07	9			
349	Christy Creek Court		0.15	11			
351	Clayton Street		0.14	9			
345	Cliff Anderson Road		0.05	2			
352	Griggs Street		0.07	9			
353	Polk Street		0.07	9			
354	Sarah Road		0.14	9			
343	Tiger Paw Lane		0.18	1			
347	Winterwood Court		0.25	2			
346	Zachary Lane		0.13	2			
	2014 Dirt Road Paving Package "D"	3	1.22			\$999,637.05	Jan-2015
360	Boylston Road		0.34	7			
358	Dunes Point		0.08	9			
359	Overlook Drive		0.80	7, 9			
	2014 Dirt Road Paving Package "E"	5	0.72		\$626,908.98	\$626,908.98	Jul-2015
432	Kirk Road		0.10	10			
361	Pleasant Grove Lane		0.14	10			
362	PR Webber Road		0.22	10			
363	Simon Weston Road		0.13	10			
364	Sumpter Road		0.13	10			
	2015 Dirt Road Paving Package "F" (Jouster St.)	1	0.12		\$166,004.01	\$166,004.01	Jun-2016
795	Jouster St		0.12	9			
	Transportation Improvement Contract 1	15	1.66		\$2,398,494.01	\$2,398,494.01	Feb-2019
659	Amenity Ct Dirt Road Paving		0.07	1			
660	Archer Ave Dirt Road Paving		0.38	9			
	Cabin Cove Rd Dirt Road Paving		0.04	1			
664	Deloach Dr Dirt Road Paving		0.07	11			
665	Hattie Rd Dirt Road Paving		0.08	7			
667	Miller Rd Dirt Road Paving		0.04	1			
669	Nassau Dr Dirt Road Paving		0.13	9			
	Normandy Rd Dirt Road Paving		0.04	5			
671	Paul Rd Dirt Road Paving		0.1	2			
672	Pringle Rd Dirt Road Paving		0.08	11			

	DIRT ROAD	PROJECT COUNT	LENGTH (MILES)	DISTRICT	REFERENDUM	EXPENDED ¹	SUBSTANTIAL COMPLETION ²
674	Shady Grove Church Rd Dirt Road Paving		0.08	1			
675	Tuck Ct Dirt Road Paving		0.23	9			
676	Tucker Town Ct Dirt Road Paving		0.06	10			
677	Westchester Ave Dirt Road Paving		0.21	9			
588	Dirt Road Paving Package "G"	2	0.32			\$672,041.00	pending
663	Della Mae Court		0.26	2			
849	La Brew Drive		0.06	2			
719	Dirt Road Paving Package "H"	3	0.47			\$552,757.86	pending
668	Minger Road		0.30	2			
852	W Miriam Avenue		0.02	4			
853	S Hask Jacobs Road		0.15	7			
719	Dirt Road Paving Package "I"	5	0.89			\$382,817.59	pending
699	Amick Dr		0.04	1			
704	Julian Addy Cir		0.10	1			
789	Howard Coogler Rd		0.54	1			
807	Manus Rd		0.08	1			
838	SE Sedgewood Rd		0.13	11			
853	S Hask Jacobs Road		0.15	7			
771	Dirt Road Paving Package "J"		0.81	1, 3, 5,	10		
	Ehrlich St.			10			
	Hall St.			3			
	Haven Circle			1			
	Mrs Mack's Rd			1			
	Summer Haven Dr			1			
	Youngs Chapel Church Rd.			5			

DIRT ROAD	PROJECT COUNT	LENGTH (MILES)	DISTRICT	REFERENDUM	EXPENDED ¹	SUBSTANTIAL COMPLETION ²

	RESURFACING	PROJECT COUNT	LENGTH (MILES)	DISTRICT	REFERENDUM	EXPENDED ¹	SUBSTANTIAL COMPLETION ²
313	2014 Resurfacing Package "A"	14	4.83			\$1,379,767.10	Jun-2015
370	Brookview Lane		0.20	1			
377	Chelveston Drive		0.11	2			
368	Cheryse Court		0.16	1			
374	Concord Place Road		0.76	1			
376	Market Hall Court		0.08	1			
369	Murray Point Lane		0.14	1			
366	Muskrat Run		0.52	01			
367	Silver Fox Lane		0.64	01			
365	South Royal Tower Drive		0.27	01			
378	Southern Drive		0.18	10			
371	St. Albans Road		0.60	01			
372	St. Stephens East		0.05	01			
373	St. Stephens West	·	0.06	01			

	RESURFACING	PROJECT COUNT	LENGTH (MILES)	DISTRICT	REFERENDUM	EXPENDED ¹	SUBSTANTIAL COMPLETION ²
375	Sweet Thorne Road		1.06	01			
315	2014 Resurfacing Package "B"	16	6.10			\$1,677,016.94	Jun-2015
389	American Italian Way		0.85	10			
384	Arcola Drive		0.56	8			
392	Beaver Dam Road		0.73	9			
386	Constable Lane		0.08	8			
382	Harrington Drive		0.44	8			
381	Harvest Hill Avenue		0.07	10			
387	Hibernia Street		0.07	8			
385	Inway Drive		0.43	8			
390	Quaker Road		0.24	10			
437	Roundtree Road		0.40	7			
391	Sagemont Drive		0.46	10			
383	Splendora Drive		0.13	8			
587	Valhalla Court		0.02	9			
379	Windmill Orchard Road		0.19	9			
380	Windridge Road		0.19	9			
388	Wotan Road		1.24	9			
320	2014 Resurfacing Package "C"	15	2.36			\$1,490,665.17	Dec-2015
407	Baker House Court		0.03	7			
401	Baker House Road		0.17	7			
404	Blakesmoor Road		0.17	7			
405	Calley Court		0.03	7			
398	Claey Court		0.02	7			
397	Finn Court		0.04	7			
395	Firebridge Road		0.21	7			
396	Gale River Road		0.14	7			
394	Great North Road		0.71	7			
402	Halton Court		0.11	7			
400	King Maker Court		0.06	7			
403	South Shields Road		0.20	7			
393	Trader Mill Road		0.43	7			
	Tweed Court		0.02	7			
	2016 Resurfacing Package "H"	125	23.41		\$6,650,809.28	Nov-2017	
470	Abberton Court		0.04	7			
471	Ashbourne Road		0.17	1			
	Baldur Court		0.10	9			

	RESURFACING	PROJECT COUNT	LENGTH (MILES)	DISTRICT	REFERENDUM	EXPENDED ¹	SUBSTANTIAL COMPLETION ²
473	Beckton Court		0.07	7			
474	Brookwood Drive		0.40	10			
475	Business Park Boulevard		0.37	7			
476	Camino Court		0.08	10			
477	Cape Lookout Court		0.08	2			
478	Chanwood Court		0.27	11			
479	Chanwood Drive		0.44	11			
480	Charles Towne Court		0.36	11			
481	Chimneyridge Drive		0.17	10			
482	Chukker Hill Court		0.02	9			
483	Cockspur Road		0.22	1			
484	Columbia Ave		0.21	2			
485	Commerce Drive NE		0.24	3			
486	Corby Court		0.03	7			
487	Cowdray Park		0.20	9			
488	Craigwood Drive		0.42	9			
489	Cranley Court		0.02	7			
490	Cranley Road		0.25	7			
491	Creekfield Court		0.06	7			
492	Crown Point Court		0.12	2			
493	Denbeck Road		0.24	1			
494	Doncaster Drive		0.56	1			
495	Durham Creek Court		0.14	7			
496	Esther Circle		0.02	7			
497	Fairfield Park Road		0.09	7			
498	Finley Road		0.21	7			
499	Flagbury Road		0.06	1			
500	Fontaine Center Drive		0.30	3			
501	Foxwood Knl		0.08	9			
502	Freya Court		0.03	9			
503	Green Rose Road		0.12	7			
504	Green Springs Circle		0.04	8			
505	Green Springs Court		0.18	8			
585	Greengate Court		0.02	3			
586	Greengate Drive		0.31	3			
506	Grinders Mill Road		0.25	7			
507	Gristmill Court		0.09	7			
508	Halling Court		0.04	9			
509	Halling Drive		0.34	9			

	RESURFACING	PROJECT COUNT	LENGTH (MILES)	DISTRICT	REFERENDUM	EXPENDED ¹	SUBSTANTIAL COMPLETION ²
510	Hamilton Drive		0.36	7			
511	Hexham Circle		0.17	1			
512	Hurlingham Drive		0.16	9			
513	Kelly Court		0.04	7			
514	Lansing Circle		0.26	7			
515	Lee Hills Drive		0.29	11			
516	Leila Lane		0.11	7			
517	Lindevon Lane		0.07	7			
518	Locklier Road		0.17	7			
590	Loki Court		0.05	9			
519	Lowescroft Circle		0.15	1			
587	Maingate Drive		0.25	3			
520	Midgard Court		0.02	9			
521	Millhouse Circle		0.02	7			
522	Millhouse Court		0.16	7			
523	Millstone Court		0.09	7			
524	Millwood Court		0.08	11			
525	Millwood Drive		0.62	11			
526	Moss Field Court		0.03	7			
527	Moss Field Road		0.23	7			
528	Mountain Laurel Court		0.13	8			
529	Mountain Laurel Lane.		0.16	8			
531	N Donar Court		0.05	9			
532	N Donar Drive		0.96	9			
533	N Highland Forest Drive		0.47	7			
534	Newworth Court		0.08	7			
591	Norse Drive		0.17	9			
535	Northbrown Court		0.03	10			
536	Northbrown Road		0.09	10			
537	Northfield Court		0.07	7			
538	Oak Brook Court		0.04	9			
539	Oak Brook Drive		0.66	9			
540	Oakleaf Road		0.24	8			
541	Odin Court		0.05	9			
542	Ola Street		0.05	7			
543	Ouida Street		0.10	3			
544	Paddock Place		0.03	9			
545	Penelope Lane		0.12	7			
546	Pioneers Point Court		0.09	2			
547	Pond Ridge Road E		0.21	9			

	RESURFACING	PROJECT COUNT	LENGTH (MILES)	DISTRICT	REFERENDUM	EXPENDED ¹	SUBSTANTIAL COMPLETION ²
548	Ralph Court		0.07	7			
549	Roxann Drive		0.05	3			
550	Runneymede Court		0.03	9			
551	Runneymede Drive		0.07	9			
552	Saddleback Ledge Court		0.09	2			
553	Saddletrail Road		0.32	7			
554	Saint Albans Court		0.07	1			
555	Settlers Way		0.10	2			
556	Sheridan Drive		0.34	8			
557	Shetford Road		0.25	1			
558	Smithfield Road		0.23	3			
559	Split Rock Court		0.08	2			
560	Springwoods Lake Drive		0.17	7			
561	Springwoods Lake Point		0.14	7			
562	Stanford Ridge Court		0.07	1			
563	Stockport Road		0.16	7			
588	Stonegate Drive		0.36	3			
564	Surfwood Drive		0.24	10			
565	Sweet Thorne Circle		0.48	1			
566	Sweet Thorne Court		0.09	1			
567	Tea Rose Court		0.06	8			
568	Thornfield Court		0.03	7			
569	Thornfield Road		0.35	7			
570	Thornridge Road		0.06	9			
571	Timber Knoll Drive		0.40	1			
572	Tomafield Court		0.04	7			
593	Valhalla Circle		0.25	9			
594	Valhalla Drive		1.66	9			
592	Valkyrie Blvd		0.27	9			
573	Valley End Court		0.03	7			
574	Wallbrook Court		0.06	1			
575	Watts Lane		0.23	7			
576	Wayland Court		0.05	9			
577	Whiteoak Ridge Road		0.17	7			
578	Wildewood Club Court		0.11	9			
579	Willow Bend Court		0.03	9			
580	Winslow Court		0.16	7			
581	Winslow Way		0.79	7			
589	Woodgate Drive		0.11	3			
582	Woodshore Circle		0.06	8			

	RESURFACING	PROJECT COUNT	LENGTH (MILES)	DISTRICT	REFERENDUM	EXPENDED ¹	SUBSTANTIAL COMPLETION ²
583	Woodshore Court		0.04	8			
584	Woodshore Drive		0.41	8			
408	Pavement Management System	1		ALL		\$473,079.92	Jul-2015
597	Resurfacing Package "I"	9	1.73			\$1,016,782.77	Nov-2017
444	Brickling Road		0.46	1			
446	Cotswold Court		0.04	1			
447	Cove Court		0.07	1			
448	Cove View Drive		0.16	1			
452	Hayburg Drive		0.14	1			
453	Headwater Circle		0.27	1			
465	Shell Cracker Court		0.04	1			
468	Wells Point Drive		0.19	1			
469	Wychwood Road		0.36	1			
443	Avocet Court		0.10	2			
449	Egret Court		0.06	2			
454	Heron Court		0.01	2			
455	Heron Drive		0.62	2			
460	Merganser Court		0.05	2			
463	Peregrine Court		0.06	2			
464	Plover Court		0.07	2			
467	Swallow Court		0.07	2			
599	Resurfacing Package "K"	8	0.98		\$549,839.64		Nov-2017
450	Golden Court		0.02	7			
451	Golden Oak Circle		0.03	7			
456	Leaf Circle		0.04	7			
457	Lincolnshire Boulevard		0.12	7			
458	Lincolnshire Court		0.07	7			
459	Meadowlake Drive		0.65	7			
462	Oak Timber Circle		0.03	7			
466	Silver Oak Circle		0.02	7			
596	Resurfacing Package "M"	57	10.28		\$2,805,724.19		Nov-2018
601	Addy Court		0.05	7			
602	Aiken Hunt Circle		0.98	9			
603	Avenel Court		0.03	9			
604	Balfour Court		0.06	7			
605	Brafield Place		0.21	1, 2			
606	Brookline Court		0.03	9			
607	Bucktail Drive		0.14	1			
608	Chasewood Court		0.07	7			

	RESURFACING	PROJECT COUNT	LENGTH (MILES)	DISTRICT	REFERENDUM	EXPENDED ¹	SUBSTANTIAL COMPLETION ²
609	Clay Court		0.03	1			
610	Clearidge Court		0.03	7			
611	Clearwell Court		0.04	7			
612	Darcy Court		0.03	2			
613	Den Hague Court		0.05	9			
614	Deuce Court		0.06	1			
615	Doral Court		0.03	9			
616	Elton Court		0.04	7			
617	Fawnwood Court		0.07	7			
618	Firestone Court		0.03	9			
619	Forty Love Point		0.55	1			
620	Glen Ridge Court		0.10	1			
621	Gleneagle Circle (NE section)		0.63	1			
622	Glenhawk Loop		0.26	1			
623	Green Rose Road		0.81	7			
624	Kenmure Court		0.03	9			
625	Lancer Court		0.07	7			
626	Lionburg Court		0.02	7			
627	Marway Court		0.02	1			
628	Match Point Drive		0.31	1			
629	Meadow Creek Drive		0.17	7			
630	Misty Glen Court		0.11	1			
631	Newcourt Place		0.04	7			
632	North Crossing Court		0.06	9			
633	North Crossing Drive		0.15	9			
634	Persimmon Wood Court		0.19	1			
635	Pintail Lane		0.11	9			
636	Pond Edge Lane		0.10	1			
637	Racket Road		0.29	1			
638	Riverwalk Way		0.26	1, 2			
639	Ruthberry Court		0.07	7			
640	Sagamare Road		0.20	7			
641	Sawgrass Court		0.03	9			
642	Set Point Court		0.04	1			
643	Spyglass Court		0.08	9			
644	Staffwood Drive		0.54	1			
645	Stamhope Court		0.14	7			
646	Teal Way		0.08	9			
647	Tennis Court		0.07	1			

	RESURFACING	PROJECT COUNT	LENGTH (MILES)	DISTRICT	REFERENDUM	EXPENDED ¹	SUBSTANTIAL COMPLETION ²
648	Tillbury Drive		0.10	7			
649	Tipton Circle		0.06	1			
650	Toms Chase Road		0.12	9			
651	Torwood Drive		1.02	7			
652	Touchfield Court		0.08	7			
653	Ultra Way		0.11	1			
655	Windward Court		0.03	7			
656	Woodlands Ridge Road		0.37	9			
657	Yorkton Court		0.08	7			
764	Resurfacing Package "O"	39	4.57			\$1,264,981.11	Nov-2019
822	Baying Hound Way		0.09	9			
823	Berry Ridge Court		0.05	8			
839	Brook Hollow Drive		0.40	8			
824	Carty Drive		0.22	7			
825	Charring Drive		0.06	7			
826	Coland Court		0.09	7			
827	Fair Oaks Drive		0.05	7			
828	Fenwick Court		0.06	8			
829	Firebrick Lane		0.10	10			
830	Fonthill Court		0.06	9			
831	Gateway Corporate Blvd		0.10	7			
832	Gyle Court		0.08	7			
833	Harwell Drive		0.29	9			
834	Joye Circle		0.04	8			
835	Larry Court		0.05	7			
836	Loblolly Drive		0.05	7			
837	Lost Trees Court		0.04	8			
838	Maple Ridge Road		0.45	7			
840	Muirfield Court West		0.18	9			
841	Oak Forest Circle		0.08	7			
842	Pembury Court		0.03	7			
843	Portchester Court		0.03	7			
844	Radcot Court		0.06	8			
845	Salusbury Lane		0.34	8			
846	Sly Fox Run		0.08	9			
847	Springtree Road		0.11	7			
848	Sprucewood Lane		0.03	7			
849	Staffort Court		0.03	10			
850	Summer Vale Drive		0.24	7			
851	Surrey Lane		0.06	8			

	RESURFACING	PROJECT COUNT	LENGTH (MILES)	DISTRICT	REFERENDUM	EXPENDED ¹	SUBSTANTIAL COMPLETION ²
852	Sutter Mills Court		0.06	10			
853	Twin Eagles Drive		0.32	7			
854	Ventura Court		0.13	8			
855	Ward Court		0.03	3			
856	Wheatridge Court		0.09	8			
857	Whiteoak Ridge Lane		0.04	7			
858	Whitfield Court		0.17	7			
859	Winding Creek Lane		0.11	8			
860	Woodlands Ridge Lane		0.07	9			
658	Transportation Improvement Contract 1	21	6.73			\$2,838,162.46	Feb-2019
678	Arborgate Circle Resurfacing		0.36	2			
679	Beatty Downs Road Resurfacing		0.13	2			
680	Bentwood Court Resurfacing		0.06	9			
681	Calico Circle Resurfacing		0.31	2			
682	Calico Lane Resurfacing		0.74	2			
445	Cedar Lake Road Resurfacing		0.19	7			
684	Frontier Road Resurfacing		0.32	2			
685	Gatlin Court Resurfacing		0.04	11			
686	Gatlin Drive Resurfacing		0.44	11			
687	Harwood Drive Resurfacing		0.20	11			
688	Hickory Ridge Drive Resurfacing		0.59	10			
689	Irish Court Resurfacing		0.04	7			
461	Montreat Court Resurfacing		0.06	11			
690	Old Well Road Resurfacing		0.91	1			
691	Padgett Road Resurfacing		0.23	11			
692	Parkingson Drive Resurfacing		0.18	3			
693	Powers Court Resurfacing		0.06	11			
694	Sherry Court Resurfacing		0.04	3			
695	Stoopwood Court Resurfacing		0.03	2			
696	Summit Parkway Resurfacing		1.24	8			
697	W Ashford Way Resurfacing		0.56	1			
765	Resurfacing Package "P"	81	12.47	1, 2, 7	, 8, 9, 10, 11		

	RESURFACING	DISTRICT	REFERENDUM	EXPENDED ¹	SUBSTANTIAL COMPLETION ²
765	Resurfacing Package P	1, 2, 7, 8, 9, 10			
	W Ashford Court	1			
	Billsdale Court	1			
	Billsdale Road	1			
	Bradford Lane	9			
	Chadford Road	1			
	Crossthron Road	1			
	Dowgate Hill Court	8			
	Falmouth Rise Road	8			
	Hampstead Court	8			
	Ixworth Green	8			
	Lambeth Walk	8			
	Lyne Cove Court	1			
	Newgate End	8			
	Oak Hampton Road	1			
	Polo Road Circle	8, 9			
	Rainsborough Way	8			
	Ramsbury Court	1			
	South Brick Road	8			
	Trinity Three Circle	1			
	Trinity Three Court	1			
	Trinity Three Road	1			
	Upton Grey Court	1			
	Upton Grey Road	1			
	Wells Garden Court	1			
	Arborland Court	2			
	Ashleys Place	11			
-	Azalea Circle	2			
	Ballentine Point Road	1			
	Battery Road	1			
	Bedford Way	11			
	Bent Oak Court	7			

	RESURFACING	DISTRICT	REFERENDUM	EXPENDED ¹	SUBSTANTIAL COMPLETION ²
765	Resurfacing Package P	1, 2, 7, 8, 9, 10			
	Berkeley Forest Ct	11			
	Birchbark Court	8			
	Blackburn Road	1			
	Blue Bird Trail	1			
	Bonbon Lane	7			
	Boulters Lock Road	1			
	Bronlow Drive	1			
	Brook Hollow Drive	8			
	Carolee Court	1			
	Cavendish Court	1			
	Clouser Drive	1			
	Craven Arms Court	1			
	Evelyn Court	2			
	Exton Shore Drive	11			
	Falbrook Court	10			
	Fincastle Avenue	10			
	Garland Street	10			
	Gidding Court	1			
	Gowham Court	1			
	Grantham Circle	7			
	Grayside Road	1			
	Grey Oak Lane	2			_
	Greys Court	11			
	Hawks Ridge Lane	1			
-	Jadetree Court	11			
	Key Road	10			
	Kristyben Court	1			
	Lely Court	1			
	Maid Lynn Court	1			_
	North Palace Court	1			
	Oak Knoll Drive	2			
	Oakleaf Circle	2			
	Old Garner's Ferry	11			
	Old Tree Court	2		-	
	Padgett Woods Blvd	11			
	Penningail Court	1			
	Raintree Drive	1			

	RESURFACING	DISTRICT	REFERENDUM	EXPENDED ¹	SUBSTANTIAL COMPLETION ²
765	Resurfacing Package P	1, 2, 7, 8, 9, 10			
	Ramblewood Drive	11			
	Regents Court	11			
	Ridgetop Court	9			
	Riverwalk Court	2			
	Southhampton Dr	1			
	Spring Hope Road	10			
	Sugar Pine Court	9			
	Sutton Way	1			
	Warly Court	7			
	Wheatstone	8			
770	Resurfacing Package Q	2, 3, 7, 8, 9, 10	, 11		
	Almeda Drive	8			
	Ashley Brook Court	8			
	Ashley Crest Dr	7			
	Athena Dr	8			
	Bombing Range Rd	9			
	Bradbury Dr	7			
	Brikingham Way	8			
	Briercliff Dr	7			
	Carriage House Rd	8			
	Centeridge Dr	10			
	Clover Bay Dr	7			
	Cokesbury Dr	3			
	Columbia Club Dr E	9			
	Decker Blvd	8			
	Decker Park Rd	8			
	Foxfield Lane	9			
	Glen Green Dr	7			
	Glenshire Dr	7			
	Hillvale Court	7			
	Holly Ridge Court	7			
	Holly Ridge Lane	7			
	Humble Drive	8			
	Huntcliff Court	9			
	Longtown Road W	7, 9			
	Lost Tree Drive	8			
	Meadowlake Ct	7			
	N Chateau Drive	8			
	Norse Way	9			

RESURFACING	DISTRICT	REFERENDUM	EXPENDED ¹	SUBSTANTIAL COMPLETION ²
770 Resurfacing Package Q	1, 2, 7, 8, 9, 10			
Oakmist Way	2			
Old Iron Road	10			
Olde Springs Road	7			
Petworth Court	7			
Petworth Drive	7			
Rockwood Road	11			
Rosewood Drive	10			
S Brighton Road	10			
Savannah Drive	7			
Shallow Brook Drive	9			
Shallow Pond Road	8			
Siegfried Lane	9			
Sprott Street	3			
Stafford Road	10			
Summer Vale Court	7			
Tea Olive Road	9			
Viking Drive	9			
Wales Road	3			
Watson Way	9			
Whitehurst Way	7			
Woodslands Village	9			
Transportation Contract 2: Old Garners Ferry	11			
Harrison Rd. Sidewalk Package S12	3			

	RESURFACING	PROJECT COUNT	LENGTH (MILES)	DISTRICT	REFERENDUM	EXPENDED ¹	SUBSTANTIAL COMPLETION ²
698	W Ashford Court		0.12				
765	Resurfacing Package Q	52	0.81	1, 3, 5, 10			
	Resurfacing Total	446	75.43		\$21,413,299.94		
	Completed Projects	584	102.79	_	\$141,527,214.79	\$110,602,020.92	

RIGHT-OF-WAY ACQUISTATION SUMMARY

	WIDENING	TOTAL TRACTS	OFFERS MADE	TRACTS ACQUIRED	CONDEM- NATIONS	RELOCATIONS	% COMPLETE
271	Atlas Road Widening	147	110	147	30	0	99%
425	Bluff Road Widening Phase 1	12	9	8	4	0	100%
273	Blythewood Road Widening (Syrup Mill Road to I-77)	22	22	15	7	0	95%
276	Clemson Road Widening	27	25	25	2	0	100%
280	North Main Street Widening	97	69	76	20	1	100%

	INTERSECTION	TOTAL TRACTS	OFFERS MADE	TRACTS ACQUIRED	CONDEM- NATIONS	RELOCATIONS	% COMPLETE
293	Bull Street and Elmwood Avenue Intersection	8	3	7	0	0	88%
297	Garners Ferry Road and Harmon Road Intersection	4	4	4	0	0	100%
301	N. Springs Road and Harrington Road Intersection	11	5	11	0	0	100%
303	Screaming Eagle Road and Percival Road Intersection	6	2	6	0	0	100%
295	Clemson Road/Sparkleberry Lane Intersection (early acquisition)	1	1	1	0	0	100%
292	Broad River Road and Rushmore Road Intersection	2	2	2	0	0	100%
296	Farrow Road and Pisgah Church Road Intersection	3	3	2	1	0	100%
299	Kennerly Road and Coogler Road/Steeple Ridge Road Intersection	7	7	4	3	0	100%

^{1&}quot;Expended" amounts are expenditures to date and may not indicate final cost at project close-out.

² The contractor may continue to finalize minor project details beyond the date of substantial completion

	WIDENING	TOTAL TRACTS	OFFERS MADE	TRACTS ACQUIRED	CONDEM- NATIONS	RELOCATIONS	% COMPLETE
283	Shop Road Widening (R/W stopped per County Direction)	39	39	5	0	0	13%

	INTERSECTION	TOTAL TRACTS	OFFERS MADE	TRACTS ACQUIRED	CONDEM- NATIONS	RELOCATIONS	% COMPLETE
302	North Springs Road and Risdon Way Intersection	8					
304	Summit Pkwy and Summit Ridge Dr Intersection						
294	Clemson Road and Rhame Road/North Springs Road Intersection	18				5	100%

	SPECIAL	TOTAL TRACTS	OFFERS MADE	TRACTS ACQUIRED	CONDEM- NATIONS	RELOCATIONS	% COMPLETE
290	Shop Road Extension Phase 1	10	8	9	1	0	100%

	INNOVISTA	TOTAL TRACTS	OFFERS MADE	TRACTS ACQUIRED	CONDEM- NATIONS	RELOCATIONS	% COMPLETE
321	Innovista Transportation Related Projects 2 - Greene Street Phase 2	20	8	20	(0 1	90%

	NEIGHBORHOOD IMPROVEMENT	TOTAL TRACTS	OFFERS MADE	TRACTS ACQUIRED	CONDEM- NATIONS	RELOCATIONS	% COMPLETE
325	Broad River Neighborhood Improvements	1	0	1	0	0	100%
326	Decker Blvd/Woodfield Park Neighborhood Improvements	5	0	5	0	0	100%
318	Southeast Richland Neighborhood Improvements	19	18	19	1	0	100%

GREENWAY	TOTAL TRACTS	OFFERS MADE	TRACTS ACQUIRED	CONDEM- NATIONS	RELOCATIONS	% COMPLETE
144 Three Rivers Greenway Extension Ph. 1	1	1	1	0	1	100%

	SIDEWAYS	TOTAL TRACTS	OFFERS MADE	TRACTS ACQUIRED	CONDEM- NATIONS	RELOCATIONS	% COMPLETE
178	Percival Road Sidewalk (Forest Drive to Northshore Road)	3	0	0	0	0	0%
164	Harrison Road Sidewalk (Two Notch Road to Forest Drive)	20	14	20	0	0	100%
180	Polo Road Sidewalk (Mallet Hill Road to Alpine Road)	7	7	7	0	0	100%
595	Clemson Road Sidewalk (Frontage Road to Percival Road)	1	0	1	0	0	100%
595	Two Notch Road Sidewalk (Lionsgate to Pine Springs)	5	0	5	0	0	100%
167	Koon Road Sidewalk (Malinda Road to Farmview Street)	2	0	2	0	0	100%
412	Alpine Road Sidewalk (Two Notch Road to Percival Road)	5	4	5	0	0	100%
160	Franklin Street Sidewalk						
187	Sunset Drive Sidewalk (Elmhurst Road to River Drive)	17	3	16	0	0	94%
183	School House Road Sidewalk	1	1	1	0	0	100%
	Total	524	362	426	73	2	

UTILITY SUMMARY (ACTIVE PROJECTS)

NAME	PRIOR	FORM	FORM	M/LETTER ST	TATUS	RELOCA	TION STATUS		BASELINE C	OST ESTIMAT	E	FORECASE/ACTUAL COST	VARIANCE
	RIGHT	TYPE*	TO UTILITY	FINAL FORM UTILITY	FORM TO COUNTY	START	COMPLETE	DOT	COUNTY	UTILITY	TOTAL	DOT COUNTY COUNTY TOTAL	
146 - ALPINE ROAD	SIDEWALK	TWO NOTO	H ROAD TO P	ERCIVAL RC	AD)								
% CE Place Holder									240,929		240,929		-240,929
AT&T-D													
Charter/ TWC/ Spectrum													
City of Columbia - Water													
East Richland County Public Servce District (ERCPSD)	No	NCL											
SCE&G - Distribution													
SCE&G Gas													
Spirit Communications													
									240,929		240,929		-240,929

NAME	PRIOR	FORM	FORM	//LETTER ST	ATUS	RELOCAT	ION STATUS		BASELINE C	OST ESTIMATE			FORECASE/A	CTUAL COST		VARIANCE
	RIGHT	TYPE*	TO UTILITY	FINAL FORM UTILITY	FORM TO COUNTY	START	COMPLETE	DOT	COUNTY	UTILITY	TOTAL	DOT	COUNTY	COUNTY	TOTAL	
271 - ATLAS ROA	AD WIDENII	NG														
AT&T-D	Yes	UAF			10/24/16				100,000		100,000					-100,000
AT&T-D	No	NCL								1,000,000	1,000,000					-1,000,000
AT&T-T	No	NCL														
CenturyLink	No	NCL														
Charter/ TWC/ Spectrum	No	NCL														
City of Columbia - Sewer									172,500	172,500	345,000					-345,000
City of Columbia - Water	Yes	UAF							2,657,938	2,657,938	5,315,876					-5,315,876
Level 3/ CenturyLink																
MCI	No	NCF														
SCDOT - Traffic Signal	No	NCL														
SCE&G - Distribution	Yes	UAF							2,769,293		2,769,293					-2,769,293
SCE&G - Transmission	Yes	NCF														
SCE&G Gas	No	NCL														
Spirit Communications	No	NCL														
TWC/Spectrum (Now Charter)	No	NCL														
									5,699,731	3,830,438	9,530,169					-9,530,169
272 - BLUFF ROAD	PHASE 2 IN	ИPROVEME	NTS													
AT&T-D	No	NCL														
AT&T-D	No	UAF														
Charter/ TWC/ Spectrum	No	UAF														
City of Columbia - Sewer	No	NCL							382,950	382,950	765,900					-765,900
City of Columbia - Water	Yes	UAF							1,293,146	1,293,146	2,586,293					-2,586,293
East Richland County Public																
Servce District (ERCPSD)	No	UAF														
Level 3/ CenturyLink	No	NCL														
SCDOT - Fiber	Yes	UAF														
SCDOT - Traffic Signal	Yes	UAF														
SCE&G - Distribution	No	UAF							1,200,000	300,000	1,500,000					-1,500,000
SCE&G - Transmission	No	UAF														
SCE&G Gas	No	NCL														
Spirit Communications	No	NCL														
University of South Carolina	No	UAF														
									2,876,096	1,976,096	4,852,193					-4,852,193
325 - BROAD RIVE	R NEIGHBO	RHOOD IM	PROVEMENTS	6												
% CE Place Holder									5,000		5,000					-5,000

NAME	PRIOR	FORM	FORI	M/LETTER ST	TATUS	RELOCA	TION STATUS		BASELINE C	OST ESTIMATI	E	FORECASE/ACTUAL COST	VARIANCE
	RIGHT	TYPE*	TO UTILITY	FINAL FORM UTILITY	FORM TO COUNTY	START	COMPLETE	DOT	COUNTY	UTILITY	TOTAL	DOT COUNTY COUNTY TOTAL	
Charter/ TWC/ Spectrum													
City of Columbia - Sewer													
City of Columbia - Water													
SCE&G - Distribution	No	NCL	07/01/16							5,000	5,000		-5,000
SCE&G Gas	No	UAF (07/01/16										
SCE&G Gas High Pressure													
275 - BROAD RIVE	R ROAD W	IDENING							5,000	5,000	10,000		-10,000
AT&T-D	Yes	UAF											
City of Columbia - Water	Yes	UAF							1,620,300	1,620,300	3,240,600		-3,240,600
Level 3/ CenturyLink	No	NCL											
Mid-Carolina Electric													
Cooperative	Yes	UAF							1,347,500	1,347,500	2,695,000		-2,695,000
PBTTelecom (Comporium)	No	NCL											
Richland County Utilities - Sewer	No	UAF							808,500	808,500	1,617,000		-1,617,000
SCE&G - Distribution	No	NCL											
SCE&G Gas	No	UAF							123,750	1,113,750	1,237,500		-1,237,500
Spirit Communications	No	UAF											
TWC/Spectrum (Now Charter)	No	UAF							577,500		577,500		-577,500
									4,477,550	4,890,050	9,367,600		-9,367,600
293 - BULL ST. AND	ELMWOO	D AVE. INTE	RSECTION										
AT&T-D													
Charter/TWC/ Spectrum													
City of Columbia - Sewer													
City of Columbia - Traffic Signal													
City of Columbia - Water													
SC State Government													
SCE&G - Distribution									350,000		350,000		-350,000
SCE&G Gas													
Spirit Communications	No	NCL											
									350,000		350,000		-350,000
327 - CANDLEWOO	DD NEIGHB	ORHOOD IN	 1PROVEMENT	TS									
% CE Place Holder									7,630		7,630		-7,630
AT&T-D	No	NCL											
Charter/TWC/ Spectrum	No	NCL											
City of Columbia	No	NCF						_	_				

	PRIOR	FORM	FORM	M/LETTER ST	ATUS	RELOCAT	ION STATUS		BASELINE C	OST ESTIMATE			FORECASE/A	CTUAL COST		VARIAN
	RIGHT	TYPE*	TO UTILITY	FINAL FORM UTILITY	FORM TO COUNTY	START	COMPLETE	DOT	COUNTY	UTILITY	TOTAL	DOT	COUNTY	COUNTY	TOTAL	
Ni America (Palmetto of																
Richland County)	No	UAF														
SCE&G - Distribution	No	UAF														
SCE&G Gas	No	UAF							7,630		7,630					-7,
									7,000		7,000					-,
276 - CLEMSON RO	DAD WIDE	NING														
AT&T-D	No	NCL				10/15/17	02/01/18									
Charter/ TWC/ Spectrum	No	NCL			12/02/16	03/01/18	04/01/18									
City of Columbia - Traffic Signal	No	UAF														
City of Columbia - Water	Yes	UAF				09/02/17	02/28/18		1,393,800		1,393,800					-1,393,
NI America (Palmetto Utilities)	Yes)	UAF				09/01/17	11/15/17		360,291		360,291					-360,
Richland School District Two	No	NCL		03/28/17		06/01/17	07/01/17									
SCE&G - Distribution	Yes	UAF				11/02/17	02/01/18		239,066		239,066					-239,
SCE&G Gas	No	NCL				05/15/17	06/15/17									
						02/01/18	03/01/18									
Communications	No DAD AND	NCL SPARKLEBEI	RRY LN. (TO N	/ALLET HILL	ROAD) INTER:				1,993,157		1,993,157					-1,993,
Communications 295 - CLEMSON RO			RRY LN. (TO N	MALLET HILL	ROAD) INTER:				1,993,157		1,993,157					-1,993,
Spirit Communications 295 - CLEMSON RC CE Place Holder AT&T-D			RRY LN. (TO N	//ALLET HILL	ROAD) INTER:				1,993,157		1,993,157					-1,993,
Communications 295 - CLEMSON RO % CE Place Holder AT&T-D City of Columbia	DAD AND	SPARKLEBE	RRY LN. (TO N	MALLET HILL	ROAD) INTER:				1,993,157		1,993,157					
295 - CLEMSON RO % CE Place Holder AT&T-D City of Columbia - Water East Richland	DAD AND	SPARKLEBE I NCL	RRY LN. (TO N	/ALLET HILL	ROAD) INTER:											
295 - CLEMSON RO % CE Place Holder AT&T-D City of Columbia Water East Richland County Public Servce District	DAD AND	SPARKLEBE I NCL	RRY LN. (TO N	AALLET HILL	ROAD) INTER:											
295 - CLEMSON RO % CE Place Holder AT&T-D City of Columbia - Water East Richland County Public Servce District (ERCPSD)	No No	SPARKLEBEI NCL NCL	RRY LN. (TO N	AALLET HILL	ROAD) INTER:											
295 - CLEMSON RO % CE Place Holder AT&T-D City of Columbia - Water East Richland County Public Servce District ERCPSD) SCDOT - Fiber SCE&G -	No No	NCL NCL	RRY LN. (TO N	AALLET HILL	ROAD) INTER:											
295 - CLEMSON RO % CE Place Holder AT&T-D City of Columbia - Water East Richland County Public Servce District (ERCPSD) SCDOT - Fiber SCE&G - Distribution SCE&G -	No No No No	NCL NCL NCL	RRY LN. (TO N	AALLET HILL	ROAD) INTER											-345,
295 - CLEMSON RO % CE Place Holder AT&T-D City of Columbia Water East Richland County Public Servce District (ERCPSD) SCDOT - Fiber SCE&G - Distribution SCE&G - Transmission	No No No No	NCL NCL NCL NCL	RRY LN. (TO N	AALLET HILL	ROAD) INTER				345,000		345,000					-345,
295 - CLEMSON RO % CE Place Holder AT&T-D City of Columbia - Water East Richland County Public Servce District (ERCPSD) SCDOT - Fiber SCE&G - Distribution SCE&G - Transmission SCE&G Gas	No No No No No No	NCL NCL NCL UAF	RRY LN. (TO N	ALLET HILL	ROAD) INTER				345,000		345,000					-345,
295 - CLEMSON RC 6 CE Place Holder AT&T-D City of Columbia Water East Richland County Public Servce District ERCPSD) SCDOT - Fiber SCE&G - City of Columbia CEE&G - Transmission SCE&G Gas FWC/Spectrum Now Charter)	No	NCL NCL NCL UAF NCL							345,000		345,000					-345
295 - CLEMSON RO % CE Place Holder AT&T-D City of Columbia - Water East Richland County Public Servce District (ERCPSD) SCDOT - Fiber SCE&G - Distribution SCE&G Gas TWC/Spectrum (Now Charter)	NO NO NO NO NO NO OAD SIDE	NCL NCL NCL UAF NCL							345,000		345,000					-345)
Communications 295 - CLEMSON RO CE Place Holder	NO NO NO NO NO NO OAD SIDE	NCL NCL NCL UAF NCL							345,000 150,000		345,000 150,000					-1,993, -345, -150,
295 - CLEMSON RC % CE Place Holder AT&T-D City of Columbia - Water East Richland County Public Servce District (ERCPSD) SCDOT - Fiber SCE&G - Distribution SCE&G - Transmission SCE&G Gas TWC/Spectrum (Now Charter)	NO NO NO NO NO NO OAD SIDE	NCL NCL NCL UAF NCL UAF							345,000 150,000		345,000 150,000					-345)
295 - CLEMSON RC % CE Place Holder AT&T-D City of Columbia - Water East Richland County Public Servce District (ERCPSD) SCDOT - Fiber SCE&G - Distribution SCE&G Gas TWC/Spectrum (Now Charter) % CE Place Holder AT&T-D	NO NO NO NO OAD SIDE	NCL							345,000 150,000		345,000 150,000					-345)
295 - CLEMSON RO % CE Place Holder AT&T-D Charter/TWC/	NO N	NCL NCL NCL NCL NCL NCL NCL UAF NCL NCL UAF							345,000 150,000		345,000 150,000					-345, -150,
295 - CLEMSON RC 6 CE Place Holder AT&T-D County Public County	NO N	NCL NCL NCL NCL NCL NCL NCL UAF NCL NCL UAF NCL NCL		.D TO FORES					345,000 150,000		345,000 150,000					-345, -150,

NAME	PRIOR RIGHT	FORM TYPE*	FORM/LET	TER STATUS	RELOC	ATION STATUS	BAS	LINE CO	OST ESTIMAT	·		FORECASE/A	CTUAL COST	VARIAI
			UTILITY FO	NAL FORM T PRM COUNT ILITY		COMPLETE	DOT COU	NTY	UTILITY	TOTAL	DOT	COUNTY	COUNTY TOTAL	
CE&G Gas	No	NCL												
							10	7,935		107,935		155,210	155,210	47,2
321 - INNOVISTA 1	TRANSPOR	TATION REL	ATED PROJECTS 2	GREENE STREET	PHASE 2									
AT&T-D	No	UAF					4	0,000		40,000				-40,0
Charter/ TWC/ Spectrum	No	NCL					4	0,000		40,000				-40,0
City of Columbia - Traffic Signal	Yes	UAF					35	0,000		350,000				-350,0
City of Columbia Water	No	UAF					15	0,000		150,000				-150,0
Level 3/ CenturyLink	No	NCL					4	0,000		40,000				-40,0
ИСI	Yes	NCF												
SCE&G - Distribution	No	UAF					70	0,000		700,000		811,327	811,32	111,3
SCE&G Gas	No	NCL												
pirit Communications	No	NCL					4	0,000		40,000				-40,0
Street Lighting	Yes	UAF					15	0,000		150,000				-150,0
University of South Carolina	No	UAF					€	0,000		60,000				-60,0
							1,57	0,000		1,570,000		811,327	811,32	-758,
79 - LOWER RICH	HLAND BLV	D WIDENIN	IG											
% CE Place Holder							30	0,000			300,000			-300,0
City of Columbia Water	No	NCL												
SCE&G - Distribution	No	NCL												
							30	0,000			300,000			-300,0
80 - NORTH MAII	N STREET \	WIDENING												
T&T-D	No	NCL	01/25/16	03/20/1	7 08/15/1	7								
City of Columbia -	No	NCL		07/01/1	7 11/30/1	8	3,15	1,061			3,151,061			-3,151,0
ity of Columbia Water	No	NCL		04/11/1	.7 04/25/1	9			5,784,706		5,784,706			-5,784,
ukeNet (Time Varner Cable)	No	NCL		02/01/1	.7 06/01/1	7								
evel 3/ CenturyLink	No	NCL		06/01/1	7 11/30/1	8	1,05	0,354			1,050,354			-1,050,3
CE&G - Distribution	No	NCL		07/01/1	.6 08/15/1	7	8,26	8,929			8,268,929			-8,268,9
CE&G - ransmission	Yes	NCF												
CE&G Gas	No	NCL	02/11/16	05/15/1	.7 08/15/1	7								
treet Lighting	No	UAF		02/16/1	.8 09/18/1	9	3,13	7,003			3,137,003			-3,137,0
WC/Spectrum Now Charter)	No	NCL		06/15/1	7 11/30/1	8	1,05	0,354			1,050,354			-1,050,3
							16,65	7,701	5,784,706	22,442,407				-22,442,
01 - NORTH SPRIN	NGS ROAD	AND HARRII	NGTON ROAD INTI	ERSECTION										
6 CE Place Holder							4	3,920		48,920				-48,9
.T&T-D														

NAME	PRIOR	FORM	FORM	M/LETTER ST	ATUS	RELOCAT	ION STATUS		BASELINE C	OST ESTIMATI	E	FORECASE/ACTUAL COST	VARIANCE
	RIGHT	TYPE*	TO UTILITY	FINAL FORM UTILITY	FORM TO COUNTY	START	COMPLETE	DOT	COUNTY	UTILITY	TOTAL	DOT COUNTY COUNTY TOTAL	
City of Columbia - Water													
NI America (Palmetto Utilities	s)												
Richland School District Two		NCF											
SCE&G -													
Distribution SCE&G Gas													
									48,920		48,920		-48,920
178 - PERCIVAL R	OAD SIDEW	VALK (FORES	ST DR TO NO	RTHSHORE F	ROAD, PREVIO	USLY DECKE	R BLVD)						
% CE Place Holde	r								220,680		220,680		-220,680
AT&T-D	No	UAF											
City of Columbia - Sewer	No	UAF											
City of Columbia - Water	No	UAF											
Richland County Utilities - Sewer	No No	NCL UAF											
Distribution													
SCE&G Gas	No	UAF											
Spirit Communications FWC/Spectrum	No No	NCL NCL											
Now Charter)	140	NCL							220,680		220,680		-220,680
									220,000		220,000		220,000
281 - PINEVIEW R													
AT&T-D	No	NCL											
AT&T-T	No	NCL											
CenturyLink Charter/ TWC/ Spectrum	No No	NCF NCL											
City of Columbia									114,669	114,669	229,338		-229,338
City of Columbia Water	Yes	UAF							1,780,447	1,780,447	3,560,895		-3,560,895
Level 3/ CenturyLink	No	NCL											
MCI	No	NCL											
SCE&G - Distribution	Yes	UAF							2,550,000		2,550,000		-2,550,000
SCE&G - Transmission	Yes	UAF											
CE&G Gas	No	NCL											
Spirit Communications	No	NCL											
									4,445,116	1,895,116	6,340,233		-6,340,233
80 - POLO ROAD		(MALLET HI	LL ROAD TO	ALPINE ROA	AD)				404 :		424.4:5		ae
% CE Place Holder		NC							131,418		131,418		-131,418
AT&T-D City of Columbia Water	Yes	NCL UAF											
**atci													

March Marc	NAME	PRIOR	FORM	FORM	M/LETTER ST	ATUS	RELOCA	TION STATUS		BASELINE C	OST ESTIMATI	E		FORECASE/A	ACTUAL COST	VARIANC				
Service District No.									DOT				DOT		COUNTY TOTAL					
Internal Content Internal Co				UTILITY	FORM		SIARI	COMPLETE	DOT	COUNTY	OHLITT	IOIAL	БОТ	COUNTY	COUNTY TOTAL					
Richard Stood No UAF			NCF																	
Recitation No. List	13/	No	NCF																	
DESIGNATION Very UAF	uryLink																			
SCEREG Gas No NGL		No	UAF																	
Septem		Yes	UAF												8,556 8,556	8,556				
Communications	kG Gas	No	NCL																	
Rev 131,418																				
### PERCONORAD WIDENING ### CE Place Holder		No	NCL																	
March Marc										131,418		131,418			8,556 8,556	-122,862				
ATRITO	- POLO ROAD	WIDENING	G																	
The price of the	Place Holder									800,000		800,000				-800,000				
Stry of Columbia Ves	T-D	Yes	UAF																	
Marie Mari																				
Section Sect	ter																			
303 - SCREAMING EAGLE ROAD AND PERCIVAL ROAD INTERSECTION % CE Place Holder No NCL SCE&G - Distribution 283 - SHOP ROAD WIDENING ***CE Place Holder ***MET-D No NCL 284 - SHOP ROAD WIDENING ***MET-TO NO NCL 495,000 495,000 AT&T-T NO NCL CenturyLink No NCL CenturyLink No NCL CenturyLink No NCL Charter/ TWC/ Spectrum City of Columbia Yes UAF - Sewer City of Columbia No NCL - Sewer No NCL - Se		Yes	UAF							800 000		800.000				-800,000				
KE E Place Holder 115,903 115,903 AT&T-D No NCL 283-SHOP ROAD WIDER XF&T-D No NCL 495,000 495,000 AT&T-T No NCL 495,000 495,000 AT&T-T No NCL 495,000 495,000 AT&T-T No NCL 495,000 <th <="" colspan="4" td=""><td></td><td></td><td></td><td></td><td></td><td></td><td></td><td></td><td></td><td>300,000</td><td></td><td></td><td></td><td></td><td></td><td></td></th>	<td></td> <td></td> <td></td> <td></td> <td></td> <td></td> <td></td> <td></td> <td></td> <td>300,000</td> <td></td> <td></td> <td></td> <td></td> <td></td> <td></td>													300,000						
AT&T-D NO NCL SCE&G - Distribution TIS-903 115,903 115,903 TIS-903 115,903		AGLE ROA	AD AND PERO	CIVAL ROAD	INTERSECTION	ON														
SCERG - Distribution SCERG - Distribut										115,903		115,903				-115,903				
Distribution		No	NCL																	
283 - SHOP ROAD WIDENING % CEP Place Holder AT&T-D No NCL 495,000 495,000 AT&T-T No NCL CenturyLink No NCL Charter/ TWC/ Spectrum City of Columbia Sewice Bullet Sew										445.000		445.000				445.000				
% CE Place Holder AT&T-D No NCL 495,000 495,000 AT&T-T No NCL										115,903		115,903				-115,903				
AT&T-T No NCL CenturyLink No NCL Charter/ TWC/ Spectrum City of Columbia - Sewer City of Columbia - Water City of Columbia - Water Least Richland County Public Service District (ERCPSD) Level 3/ No NCL		WIDENING	i																	
CenturyLink No NCL	T-D	No	NCL							495,000		495,000				-495,000				
Clarater/ TWC/	Т-Т	No	NCL																	
Spectrum	turyLink	No	NCL																	
Sewer City of Columbia Yes UAF Water East Richland County Public Service District (ERCPSD) Level 3/ No NCL																				
- Water East Richland No UAF County Public Service District (ERCPSD) Level 3/ No NCL	wer															-2,090,000				
County Public Service District (ERCPSD) Level 3/ No NCL	iter									4,427,500	3,932,500	8,360,000				-8,360,000				
	nty Public rice District	No	UAF																	
Сениушк	l 3/ :uryLink	No	NCL																	
SC State No NCL Government	ernment																			
SCDOT - Fiber Yes UAF	OT - Fiber	Yes	UAF																	
SCE&G - Yes UAF 08/09/17 1,350,250 1,350,250 2,700,500 Distribution		Yes	UAF	08/09/17						1,350,250	1,350,250	2,700,500				-2,700,500				

SCE&G - Transmission				
SCE&G Gas	No	NCL	515,650 1,749,000 2,264,650	-2,264,650
SCE&G Gas High Pressure	No	NCL		

NAME	PRIOR	FORM	FOR	M/LETTER ST	ATUS	RELOCAT	ION STATUS		BASELINE C	OST ESTIMAT	E	FORECASE/ACTUAL COST	VARIANC
	RIGHT	TYPE*	TO UTILITY	FINAL FORM UTILITY	FORM TO COUNTY	START	COMPLETE	DOT	COUNTY	UTILITY	TOTAL	DOT COUNTY COUNTY TOTAL	
6													
Spirit Communications	No	NCL											
University of South Carolina	No	NCL											
									7,833,400	8,076,750	15,910,150		-15,910,150
290 - SHOP ROAD	EXTENSIO	ON PHASE 1											
AT&T-D	No	NCL		07/24/15		02/01/16	03/01/16						
AT&T-D	No	NCL		08/27/15	08/27/15	12/28/16	02/15/17						
City of Columbia - Water	Yes	UAF				02/15/17	05/31/17		212,654	281,890	494,544		-494,544
Level 3/ CenturyLink	No	NCL				01/25/17	02/15/17						
SCE&G - Distribution	Yes	UAF	08/14/15			11/16/16	01/25/17		142,094	17,476	159,570		-159,570
SCE&G - Transmission	Yes	UAF		08/13/15					3,400		3,400		-3,400
SCE&G Gas	No	NCF							358,148	299,366	657,514		-657,514
									338,148	299,300	057,514		-057,514
Charter/TWC/ ipectrum City of Columbia Sewer City of Columbia Water CSX Traffic Fiber Cominion Carolina Gas													
ransmission evel 3/													
CenturyLink MCI													
Richland County Utilities - Sewer													
CE&G - Distribution													
CE&G Gas													
CE&G Gas High Pressure													
Spirit Communications													
89 - SIDEWALK PA											6.045		
CE&G - Pistribution	Yes	UAF							6,015		6,015		-6,015 -6,015
									0,013		0,013		-0,01.
18 - SOUTHEAST I	RICHLAND		IOOD IMPRO	OVEMENTS									
T&T-D	No	UAF											
enturyLink	No	NCL											
Charter/ TWC/	No	NCL			02/07/18				86,900		86,900	86,900	86,900

NAME	PRIOR	FORM	FORM	л/LETTER ST	ATUS	RELOCA	TION STATUS		BASELINE CO	OST ESTIMATE		FORECASE/A	CTUAL COST	VARIAN
	RIGHT	TYPE*	TO UTILITY	FINAL FORM UTILITY	FORM TO COUNTY	START	COMPLETE	DOT	COUNTY	UTILITY	TOTAL	DOT COUNTY COU	NTY TOTAL	
City of Columbia - Sewer		UAF							59,200	35,200	94,400			-94,400
City of Columbia - Sewer		NCL												
City of Columbia - Water	No	UAF							1,650	1,650	3,300			-3,300
Level 3/ CenturyLink	No	UAF												
Palmetto Net - Spirit	No	UAF												
SCE&G - Distribution	Yes	UAF	06/23/17						144,480	48,160	192,640			-192,640
SCE&G - Transmission	No	UAF												
SCE&G Gas	No	UAF												
Spirit Communications									292,230	85,010	377,240		86,900 86,900	-290,340
										,	,			
284 - SPEARS CRE	EK CHURC	H ROAD W	/IDENING											
% CE Place Holde	r								2,400,000		2,400,000	3,225,000	3,225,000	825,000
AT&T-D		UAF										150,000	150,000	150,00
AT&T-D														
Charter/ TWC/ Spectrum														
City of Columbia - Traffic Signal	-													
City of Columbia - Water														
Fairfield/Truvista														
Communications														
MCI														
NI America (Palmetto Utilities	s)													
Richland School District Two														
SCE&G - Distribution														
SCE&G Gas														
SCE&G Gas High Pressure														
									2,400,000		2,400,000	3,375,000	3,375,000	975,00
187 - SUNSET SIDI	EWALK (EL	MHURST RO	OAD TO RIVER	DRIVE)										
% CE Place Holder									114,965		114,965			-114,96
AT&T-D	No	NCL								1,000	1,000			-1,00
City of Columbia - Sewer	No	NCL												
City of Columbia - Water	No	NCL								85,000	85,000			-85,00
SCE&G - Distribution	No	NCL								15,000	15,000			-15,00
SCE&G Gas	No	NCL								25,000	25,000			-25,00
Spirit Communications	No	NCL												
TWC/Spectrum	No	NCL												
(Now Charter)														

	PRIOR	FORM TYPE*	FORM/LETTER STATUS		RELOCATION STATUS		BASELINE COST ESTIMATE			FORECASE/ACTUAL COST			VARIANCE			
	RIGHT		TO UTILITY	FINAL FORM UTILITY	FORM TO COUNTY	START	COMPLETE	DOT	COUNTY	UTILITY	TOTAL	DOT	COUNTY	COUNTY	TOTAL	
144 - THREE RIVEI	RS GREEN	WAY EXTEN	SION PH. 1													
% CE Place Holder	r								5,000		5,000					-5,000
City of Columbia - Sewer	Yes	NCF														
City of Columbia - Water	Yes	NCF														
Level 3/ CenturyLink	Yes	NCF														
Santee Cooper - Transmission	Yes	UAF														
SCE&G - Distribution																
SCE&G - Transmission	Yes	NCF														
									5,000		5,000					-5,000

CONSTRUCTION PROCUREMENT SUMMARY

PROJECT NAME	PROJECT TYPE	PROCUREMENT AD DATE	CONTRACTOR	ESTIMATE	NOTICE-TO- PROCEED DATE	CONSTRUCTION STATUS
¹ 2014 Dirt Road Paving Package "A"	Dirt Road	13-Mar-2014	-	-	-	No Award
¹ 2014 Dirt Road Paving Package "B"	Dirt Road	31-Mar-2014	Lane Construction	1,066,720.61	10-Jun-2014	Complete
¹ 2014 Dirt Road Paving Package "C"	Dirt Road	1-May-2014	Eagle Construction	1,079,265.46	27-Jun-2014	Complete
¹ 2014 Dirt Road Paving Package "D"	Dirt Road	19-Jun-2014	Lane Construction	760,547.74	13-Aug-2014	Complete
2014 Dirt Road Paving Package "E"	Dirt Road	2-Oct-2014	C.R. Jackson, Inc.	494,521.47	22-Jan-2015	Complete
2014 Resurfacing Package "A"	Resurfacing	23-Oct-201	4 Sloan Construction Company	966,171.65	23-Feb-2015	Complete
2014 Resurfacing Package "B"	Resurfacing	23-Oct-201	4 Sloan Construction Company	1,204,393.90	12-Mar-2015	Complete
2014 Resurfacing Package "C"	Resurfacing	18-Dec-2014	Carolina Bridge Company, Inc.	1,182,876.63	1-Jun-2015	Complete
Innovista - Greene Street Ph 1	Special	18-Dec-2014	LAD Corp.	13,014,182.98	11-May-2015	Complete
Broad River Road and Rushmore Road Intersection	Intersection	8-May-2015	C.R. Jackson, Inc.	879,200.00	28-Sep-2015	Complete
Clemson Road and Rhame Road/ North Springs Road	Intersection	8-May-2015	C.R. Jackson, Inc.	2,660,860.00	28-Sep-2015	Complete
Farrow Road and Pisgah Church Road Intersection	Intersection	8-May-2015	C.R. Jackson, Inc.	1,469,740.00	28-Sep-2015	Complete
Kennerly Road and Coogler Road/ Steeple Ridge Road	Intersection	8-May-2015	C.R. Jackson, Inc.	1,971,536.50	28-Sep-2015	Complete
North Springs Road and Risdon Way Intersection	Intersection	8-May-2015	C.R. Jackson, Inc.	1,370,700.00	28-Sep-2015	Complete
Summit Pkwy and Summit Ridge Dr Intersection	Intersection	8-May-2015	C.R. Jackson, Inc.	1,049,104.94	28-Sep-2015	Complete
Lincoln Tunnel Greenway	Greenway	31-Jul-2015	AOS Specialty Contractors, Inc.	1,177,129.96	23-Nov-2015	Complete
2015 Dirt Road Paving Package "F" (Jouster St.)	Dirt Road	21-Oct-2015	Armstrong Contractors, LLC	127,504.15	21-Mar-2016	Complete
2015 Sidewalk Package "S1"	Sidewalk	23-Oct-2015	Armstrong Contractors, LLC	98,548.72	29-Feb-2016	Complete

PROJECT NAME	PROJECT TYPE	PROCUREMENT AD DATE	CONTRACTOR	ESTIMATE	NOTICE-TO- PROCEED DATE	CONSTRUCTION STATUS
2015 Sidewalk Package "S2"	Sidewalk	18-Nov-2015	CBD Inc.	148,257.31	28-Apr-2016	Complete
2016 Resurfacing Package "D"	Resurfacing	18-Nov-2015	-	-	-	No Award
2015 Sidewalk Package "S4"	Sidewalk	15-Dec-2015	Orion Construction Co.	69,797.69	2-May-2016	Complete
2016 Resurfacing Package "E"	Resurfacing	22-Jan-2016	-	-	-	No Award
2016 Resurfacing Package "F"	Resurfacing	22-Jan-2016	-	-	-	No Award
2016 Resurfacing Package "G"	Resurfacing	1-Mar-2016	-	-	-	No Award
2016 Resurfacing Package "H"	Resurfacing	1-Mar-2016	Lane Construction	\$5,730,297.39	13-Oct-2016	Complete
² Riverbanks Zoo Transportation- Related Projects 1	Special	-	Rodgers Builders, Inc.	2,976,495.00	-	Complete
³ Hardscrabble Road Widening	Widening	-	Palmetto Corp. of Conway, Inc.	29,860,800.00	-	Underway
North Main Street Widening	Widening	3-Jun-2016	-	-	-	No Award
Sidewalk Package "S5"	Sidewalk	19-Jul-2016	Armstrong Contractors, LLC	104,789.76	16-Jan-2017	Complete
Shop Road Extension Phase 1	Special	20-Jul-2016	McClam and Associates	25,963,674.40	12-Feb-2017	Complete
Bluff Road Widening Phase 1	Widening	8-Aug-2016	Cherokee, Inc.	5,594,406.93	5-Dec-2016	Complete
Sidewalk Package "S3"	Sidewalk	15-Aug-2016	Orion Construction Co.	252,931.80	30-Jan-2017	Complete
North Main Street Widening (readvertise)	Widening	26-Sep-2016	L-J Incorporated	36,772,698.57	9-Feb-2017	Underway
Three Rivers Greenway	Greenway	13-Jan-2017	AOS Specialty Contractors, Inc.	\$6,208,832.86	24-Jul-2017	Underway
Resurfacing Package "I"	Resurfacing	8-Feb-2017	LCI-Lineberger Construction,	855,329.74	31-Jul-2017	Complete
Resurfacing Package "J"	Resurfacing	8-Feb-2017	LCI-Lineberger Construction,	452,081.83	31-Jul-2017	Complete
Resurfacing Package "K"	Resurfacing	8-Feb-2017	LCI-Lineberger Construction,	460,472.72	31-Jul-2017	Complete
Resurfacing Package "L"	Resurfacing	8-Feb-2017	LCI-Lineberger Construction,	-	-	No Award
Resurfacing Package "M"	Resurfacing	15-Feb-2017	C.R. Jackson, Inc.	2,758,180.42	24-Jul-2017	Complete
Transportation Improvement Contract 1	Multi	5-May-2017	Palmetto Corp. of Conway, Inc.	5,762,753.75	28-Aug-2017	Complete
Sidewalk Package "S7"	Sidewalk	13-Oct-2017	AOS Specialty Contractors, Inc.	179,688.91	15-Jun-2018	Complete
Resurfacing Package "N"	Resurfacing	14-Nov-2017		-	-	No Award
Candlewood Neighborhood Improvements Ph. 2	Neighborhood	15-Dec-2017	AOS Specialty Contractors, Inc.	403,880.48	15-Jun-2018	Complete
Pedestrian Intersection Improvements Projects	Ped Improvement	11-Apr-2018	-	-	-	No Award
Sidewalk Package "S6"	Sidewalk	11-Apr-2018	Armstrong Contractors, LLC	605,926.70	1-Oct-2018	Underway
Dirt Road Package "H"	Dirt Road	18-Apr-2018	McClam and Associates	897,491.25	1-Oct-2018	Underway
Dirt Road Package "G"	Dirt Road	19-Apr-2018	McClam and Associates	723,696.15	1-Oct-2018	Underway

PROJECT NAME	PROJECT TYPE	PROCUREMENT AD DATE	CONTRACTOR	ESTIMATE	NOTICE-TO- PROCEED DATE	CONSTRUCTION STATUS
Sidewalk Package "S8"	Sidewalk	9-May-2018	Corley Construction	102,040.62	1-Oct-2018	Complete
Resurfacing Package "O"	Resurfacing	11-May-2018	C.R. Jackson, Inc.	1,161,605.36	5-Sep-2018	Complete
Resurfacing Package "P"	Resurfacing	4-Jun-2018	Palmetto Corp. of Conway, Inc.	3,477,238.39	19-Nov-2018	Complete
Sidewalk Package "S9"	Sidewalk	1-Aug-2018	Orion Construction Co.	201,405.00	18-Mar-2019	Complete
Pedestrian Intersection Improvements (re-advertise)	Ped Improvement	29-Aug-2018	AOS Specialty Contractors, Inc.	697,886.48	15-Feb-2019	Complete
Candlewood Neighborhood Improvements Ph. 3	Neighborhood	17-Oct-2018	Corley Construction	\$719,845.00	18-Mar-2019	Underway
Clemson Road Widening	Widening	5-Nov-2018	C.R. Jackson, Inc.	\$10,265,200.30	28-Jan-2019	Underway
Broad River Neighborhood Improvements	Neighborhood	12-Dec-2018	Cherokee, Inc.	858,063.50	6-May-2019	Underway
Dirt Road Package "I"	Dirt Road	19-Dec-2018	R&T Grading, Inc.	952,811.84	1-May-2019	Complete
Southeast Richland Neighborhood Improvements	Neighborhood	18-Jan-2019	McClam and Associates	3,660,326.82	6-May-2019	Underway
Dirt Road Package "J"	Dirt Road	5-Mar-2019	Cherokee, Inc.	829,941.57	12-Aug-2019	Complete
Sidewalk Package "S11" (Harrison Road and Polo Road)	Sidewalk	16-Apr-2019	-	-	-	No Award
Resurfacing Package "Q"	Resurfacing	24-May-2019	Palmetto Corp. of Conway, Inc.	4,294,813.87	pending	Complete
North Springs Road and Harrington Road Intersection	Intersection	12-Jun-2019	Palmetto Corp. of Conway, Inc.	960,931.00	pending	Complete
Greene Street Phase II	Special	7-Aug-2019	Crowder Construction Company	16,046,190.35	pending	Underway
Polo Road Sidewalk (Mallet Hill Road to Alpine Road)	Sidewalk	tentative	pending	3,000,000.00	pending	Underway
⁴ Harrison Road Sidewalk (Two Notch to Forest Drive)	Sidewalk	tentative	pending	2,000,000.00	pending	Underway
⁴ Garners Ferry Road and Harmon Road Intersection	Intersection	tentative	pending	700,000.00	pending	pending
⁴ Screaming Eagle Road and Percival Road Intersection	Intersection	tentative	pending	2,000,000.00	pending	pending
⁴ Clemson Road Sidewalk (Longtown Road to Two Notch)	Sidewalk	tentative	pending	250,000.00	pending	pending
⁴ Atlas Road Widening	Widening	tentative	pending	25,000,000.00	pending	pending
⁴ Blythewood Road Widening (Syrup Mill Road to I-77)	Widening	tentative	pending	8,000,000.00	pending	pending
4,5 Dirt Road Paving Package "K" (4 roads)	Dirt Road	tentative	pending	2,000,000.00	pending	pending
4,5 Resurfacing Package "R" (45 roads)	Resurfacing	tentative	pending	5,100,000.00	pending	pending
⁴ Decker/Woodfield Neighborhood ^{- Faraway}	Neighborhood	tentative	pending	400,000.00	pending	pending

Total Contract To-Date 250,033,788.47

DECEMBER 2021

- 1 | Project procured by Richland County.
- 2 | Project procured and managed by Riverbanks Zoo. Value in Contract Amount column is Richland Penny funding commitment to-date.
- 3 | Project procured and managed by South Carolina Department of Transportation (SCDOT). Value in Contract Amount column is Richland Penny funding commitment to-date.
- 4 | Projects prepared for advertisement prior to November 2019 have been included and shown as tentative awaiting County staff and/or County Council decision to advertise.
- 5 | The number of roads in this Package are tentative. Estimated cost pending final package determination.



RICHLAND COUNTY TRANSPORTATION COPYRIGHT 2022